

PHASE I ENVIRONMENTAL SITE ASSESSMENT

BAKER COMMONS

106 PACKARD STREET

ANN ARBOR, MICHIGAN 48104

ERG PROJECT 1125.001

PREPARED FOR: NORSTAR DEVELOPMENT USA, L.P. 733 BROADWAY ALBANY, NEW YORK 12207

JULY 26, 2013



July 26, 2013

Mr. Richard Higgins Norstar Development USA, L.P. 733 Broadway Albany, New York 12207

Re: Phase I Environmental Site Assessment Baker Commons 106 Packard Street, Ann Arbor, Michigan Environmental Resources Group, LLC Project 1125.001

Dear Mr. Higgins:

Environmental Resources Group, LLC (ERG) has completed the Phase I Environmental Site Assessment (ESA) of the Baker Commons Housing Development in Ann Arbor, Washtenaw County, Michigan. The results of the Phase I ESA are presented in the attached Report.

We are pleased to provide this service and hope that we can be of service in the future. Should you have any questions or require further information, please do not hesitate to call Ms. Dwoinen or Mr. Foerg at (248) 773-7986.

Sincerely, Environmental Resources Group, LLC

Penny MVDwoinen Project Engineer

whe T. For

Andrew J. Foerg, CPG Senior Project Manager

TABLE OF CONTENTS

MSHDA PHASE I SUMMARY COVER SHEET

SECT	ION 1.0: EXECUTIVE SUMMARY	1
	Section 1.1: Phase I ESA Summary and Conclusions	1
	Section 1.2: Identified Data Gaps	
	Section 1.3: Liens or Activity and Use Limitations	2
SECT	ION 2.0: INTRODUCTION	3
520.	Section 2.1: Purpose	
	Section 2.2: Detailed Scope of Services	
	Section 2.3: Significant Assumptions	
	Section 2.4: Limitations and Exceptions	
	Section 2.5: Special Terms and Conditions	
	Section 2.6: User Reliance	
SECT	ION 3.0: SUBJECT PROPERTY DESCRIPTION	5
	Section 3.1: Location and Legal Description	
	Section 3.2: Subject Property and Vicinity Characteristics	
	Section 3.3: Current Use of the Property	
	Section 3.4: Descriptions of Structures, Roads and Other Improvements on the Propert	
	Section 3.5: Current Uses of Adjoining Properties	
SECT	ION 4.0: USER PROVIDED INFORMATION	7
	Section 4.1: Title Records	
	Section 4.2: Environmental Liens or Activity and Use Limitations	7
	Section 4.3: Specialized Knowledge of the User	7
	Section 4.4: Commonly Known or Reasonably Ascertainable Information	7
	Section 4.5: Valuation Reduction for Environmental Issues	7
	Section 4.6: Owner, Property Manager, and Occupant Information	8
	Section 4.7: Reason for Performing this Phase I ESA	8
	Section 4.8: Other	8
SECT	ION 5.0: RECORDS REVIEW	9
	Section 5.1: Standard Environmental Record Sources	9
	Section 5.1.1: Subject Property and Occupant Listings	9
	Section 5.1.2: Adjoining and Nearby Sites	
	Section 5.2: Additional Environmental Records Sources	
	Section 5.2.1: Building Department/Assessing Records	10
	Section 5.2.2: Zoning Department Records	10
	Section 5.3: Physical Setting Source(s)	
	Section 5.4: Historical Use Information on the Property	11

Section 5.4.1: Aerial Photographs for the Subject Property	11
Section 5.4.2: Historical Sanborn Maps for the Subject Property	
Section 5.4.3: Local Street Directories for the Subject Property	12
Section 5.5: Historical Use Information on the Adjoining Properties	
Section 5.5.1: Aerial Photographs for the Adjoining Properties	
Section 5.5.2: Historical Sanborn Maps for the Adjoining Properties	
Section 5.5.3: Local Street Directories for the Adjoining Properties	
SECTION 6.0: SITE RECONNAISSANCE	16
Section 6.1: Methodology and Limiting Conditions	
Section 6.2: General Subject Property Setting	
Section 6.3: Exterior Observations	
Section 6.4: Interior Observations	1/
SECTION 7.0: INTERVIEWS	
Section 7.1: Interview with Owner	
Section 7.2: Interview with "Key Site Manager"	18
Section 7.3: Interview with Occupants	18
Section 7.4: Interview with Local Government Officials	18
Section 7.4.1: Local Fire Department	18
Section 7.4.2: Local Health Department	18
Section 7.5: Interview with Others	18
SECTION 8.0: EVALUATION AND REPORT PREPARATION	19
Section 8.1: Findings	
On-Site RECs	
Off-Site RECs	
Section 8.2: Opinion	
Section 8.3: Additional Investigation	
Section 8.4: Data Gaps	
Section 8.5: Conclusions	
5	
Section 8.6: Additional Services	
Section 8.7: Deviations	
Section 8.8: References	
Section 8.9: Signatures of Environmental Professionals	
Section 8.10: Qualifications of Environmental Professionals	22
SECTION 9.0: NON-SCOPE CONSIDERATIONS	23
Section 9.1: Friable and Non-friable Asbestos Containing Materials (ACMs)	23
Section 9.2: Lead-Based Paint	23
Section 9.3: Formaldehyde Insulation	
Section 9.4: Radon gas	
Section 9.5: 100-Year Floodplain	

Section 9.6: Wetlands	23
Section 9.7: Electromagnetic Fields	23
Section 9.8: High Pressure Buried Gas Lines	24
Section 9.9: Noise Analysis	
Section 9.10: Assessment of Potential Vapor Encroachment Conditions (VECs)	24
SECTION 10.0: APPENDICES	26
Section 10.1: Site Vicinity Map	
Section 10.2: Site Plan	26
Section 10.3: Site Photographs	
Section 10.4: Historical Research Documentation	
Section 10.5: Regulatory Records Documentation	
Section 10.6: Interview Documentation	26
Section 10.7: Special Contractual Conditions between User and EP	26
Section 10.8: Qualifications of the Environmental Professionals	
Section 10.9: MSHDA Phase I Letter of Reliance	27
Section 10.10: Environmental Professional Insurance Certificates	27
APPENDICES	
Section 10.1: Figure 1: Site Vicinity Map	
Section to a Figure a Site Plan	

- Section 10.2: Figure 2: Site Plan Figure 3: Site Features Diagram
- Section 10.3: Site Photographs
- Section 10.4: Aerial Photographs Historical Sanborn Maps City Directory Report
- Section 10.5: Environmental Database Report
- Section 10.6: User Disclosure Statement Owner Questionnaire Title Records MDEQ RRD Perfected Lien List 2010 Physical Needs Assessment Report FOIA Requests Legal Description
- Section 10.7: FEMA FIRMette Map MDEQ Wetland Map Noise Assessment Documentation Vapor Encroachment Screen Report NEPA Report
- Section 10.8: Environmental Professional(s) Profiles
- Section 10.9: MSHDA Phase I Letter of Reliance
- Section 10.10: Professional Liability Insurance Certificates Signed Proposal

SECTION IX 2013 MSHDA PHASE I SUMMARY COVER SHEET

Project Name:	Baker Commons					
Project Address:	:106 Packard Street, Ann Arbor, Michigan 48104					
Sponsors Name:	Norstar Development L	JSA, L.P. E-mail: lharris@norstarus.com				
Consulting Firm:	Environmental Resource	ces Group				
Consultant Phone:	(248)773-7986	E-mail: penny.dwoinen@ergrp.net				
	1125.001	Report Date: July 26, 2013				
	Additional Site Info	(please complete if known)				
Site area: 0.6	Site area: 0.66 acres # Units planned 64					
Vacant land:	Developed:	If developed, # existing buildings: one				
Date(s) of construction	for existing structures:	1980				
Single Site: 🕅	Scattered sites:	If scattered, # sites:				
ų						
Rehab of ex	visting	New Construction with planned				
	- X	demolition of existing structure(s):				
structu	are(s):					
Adaptive Re	-llse	New Construction without planned				
Auaptive Re		demolition of existing structure(s):				

Please answer all questions below, noting the appropriate page or appendix in your report that contains the supporting documentation. Summary Cover Sheets containing unknown or incomplete responses will not be processed and will be returned for correction.

 Report Findings The site contains Wetland area(s). 	(See requirements in Sec. IV, H.6)
b. The site or a portion of the site is in the Special Flood	
b. The site of a portion of the site is in the special risou	(See requirements in Sec. IV, H.5)
c. The site contains a UST(s) or AST(s).	∑Yes □No Section 6 pg 16 (See requirements in Sec. IV, I)
d. The Phase I ESA revealed a REC(s).	∑Yes □No Section 8 (See requirements in Sec. IV, D.5)
e. There are high power electrical transmission lines wit	hin 500 feet of the subject site. Yes No XNA Section 9 (See requirements in Sec. IV, H.7)

f. There are buried high-pressure gas transmission lines 1000 feet of the subject site.	s (4" in diameter and 400 psi or greater) within Yes No NAX Section 9 (See requirements in Sec. IV, H.8)
g. The subject site is near a busy roadway or within 100 a rail line, or within 15 miles of an airport.	20 feet of a limited access freeway or 3000 feet of Yes No Section 9 (See requirements in Sec. IV, H.9)
ASBESTOS	
h. For structures undergoing renovation/remodeling, a	n Asbestos survey was performed. X Yes No Section 9
i. An Asbestos inspection satisfying NESHAP, state, and activities as documented in the Sponsor's Comprehens Specifications for the project was performed.	
LEAD j. For structures undergoing renovation/remodeling, a	LBP assessment was performed. Yes XNO, based on building age.
k. The LBP Risk Assessment and/or Lead Inspection sati the proposed demolition/remodeling activities as docu Analysis or the Architect's Plans and Specifications for t	isfies HUD, state, and MSHDA requirements for Imented in the Sponsor's Comprehensive Needs
I. For developments located in Branch, Calhoun, Cass, H Joseph, and Washtenaw counties Radon mitigation me	Hillsdale, Jackson, Kalamazoo, Lenawee, St. easures are documented in the report. XI Yes No Report under Seperate Cover (See requirements in Sec. IV, H.5)
m. A "Recorded Land Records" search was performed.	Yes XNo Section 4 (See requirements in Sec. IV, C)
n. A Phase II investigation is required.	XYes □No Section 8 (See requirements in Sec. V)
o. A Tier I and non-invasive Tier II Vapor Encroachment	Screen were preformed? Yes No Section 9 (See requirements in Sec. IV, H.10)
p. A Vapor Encroachment Condition (VEC) was identifie	ed. An invasive Tier II investigation is
recommended.	∑ Yes No Section 9 (See requirements in Sec. IV, H.10)

•

•

1/17/13

•

.

•

2. Report Documentation Check List. If any of the responses below are "NO," do not submit report.

a. MSHDA Phase I Letter of Reliance completed?	🔀 Yes	No
b. User's Disclosure Statement completed?	🔀 Yes	No
c. Certificate of insurances included?	Yes	No
d. FEMA Flood Plain Map Included?	🔀 Yes	No
e. Fire Insurance Maps or N.C. Letter Included?	🔀 Yes	No
f. Development Site Plan Included?	🔀 Yes	No
g. Site boundaries indicated on all maps and photos?	🗹 Yes	No

.

I represent that this Summary Cover Sheet accurately reflects the environmental information contained in the above captioned document.

Professional

Verny M. Wainen 17/26/13 Penny M. Dwoinen, Project Engineer Signature of Environmental Date Print or Type Legal Name

SECTION 1.0: EXECUTIVE SUMMARY

Section 1.1: Phase I ESA Summary and Conclusions

Environmental Resources Group, LLC (ERG) has completed a Phase I Environmental Site Assessment (ESA) of the Baker Commons Housing Development located at 106 Packard Street, Ann Arbor, Washtenaw County, Michigan (hereafter referred to as the "Subject Property"). This Phase I ESA was conducted in general accordance with (1) the United States Environmental Protection Agency (USEPA) Standards and Practices for All Appropriate Inquiries {(AAI), 40 CFR Part 312}(2) guidelines established by the American Society for Testing and Materials (ASTM) in the *Standard Practice for Environmental Site Assessments: Phase I Environmental Site Assessment Process / Designation E 1527-05* (ASTM Standard Practice E 1527-05) (3) *ASTM Standard Practice for Vapor Encroachment Screening on Property involved in Real Estate Transactions / Designation E 2600-10* (ASTM Standard Practice E 2600-10) and (4) MSHDA's 2013 Environmental Review Requirements (dated 1/17/13).

The Report was prepared for the exclusive use of NORSTAR DEVELOPMENT USA, L.P., ANN ARBOR HOUSING COMMISSION, and the MICHIGAN STATE HOUSING DEVELOPMENT AUTHORITY, each of whom may rely on the Report's contents.

The subject property contains approximately 0.66 acres and is located south of Packard Street and east of Main Street in Ann Arbor, Michigan. The subject property is located in Section 29, Township 2 South, Range 6 East, Ann Arbor, Washtenaw County, Michigan.

The Subject Property is developed with a multi-tenant apartment building and associated parking area and landscaping. The adjoining properties are developed with commercial and residential properties.

Reasonably ascertainable records for the subject property extended back to approximately 1902. Data failure occurred prior to that date. However, no significant data gaps were identified during the completion of this Phase I ESA. Standard historical sources were able to document the first developed use of the subject property occurred prior to 1902. The property was used for residential purposes from at least 1902 to at least 1955. The property was used as a municipal parking lot from 1955 to 1979. The current multi-tenant apartment building was constructed in 1980.

In the professional opinion of ERG, an appropriate level of inquiry has been made into the previous ownership and uses of the property consistent with good commercial and customary practice in an effort to minimize liability, and no evidence or indication of <u>on-site</u> RECs has been revealed. The following off-Site RECs were identified:

- The historical resources indicated that a filling station and associated USTs were located on the north adjoining property.
- The historical resources indicated that two filling stations were located to the north northwest

Page 2 of 27

of the Subject Property.

- The historical resources indicated that a vulcanizing and auto repair operation with associated USTs were located on the west adjoining property.
- An auto repair business was observed on the south adjoining property.

Based on the close proximity of the use and storage of petroleum products, the former operations on the north, northwest, west, and south adjoining properties are considered RECs to the Subject Property.

Conclusions

ERG has performed an Environmental Site Assessment in conformance with the scope and limitations of ASTM Practice E-1527-05, ASTM Practice E 2600-10 and the Michigan State Housing Development Authority (MSHDA) Environmental Review Guidelines for 2013 of the Baker Commons Housing Development located at 106 Packard Street, Ann Arbor, Washtenaw County, Michigan. Any exceptions to or deletions from this practice are described in the Limitations section of this report.

ERG recommends additional investigation to address the REC identified in this Phase I ESA.

Section 1.2: Identified Data Gaps

ERG did not identify significant data gaps during the completion of this Phase I ESA.

Section 1.3: Liens or Activity and Use Limitations

The Client did not report any: (1) environmental cleanup liens against the subject property that are filed or recorded under federal, tribal, state, or local law; or (2) activity and use limitations (AULs), such as engineering controls, land use restrictions or institutional controls, that are in place at the subject property and/or have been filed or recorded in a registry under federal, tribal, state, or local law.

ERG obtained a copy of the current Michigan Department of Environmental Quality (MDEQ) <u>Remediation And Redevelopment Division Perfected Lien List</u> dated April 26, 2013. There was no information regarding environmental liens encumbering the subject property.

The summary presented above is general in nature and should not be considered apart from the entire text of the report, which contains the qualifications, considerations and subject property details mentioned herein. Details of findings and conclusions are elaborated upon in this report.

SECTION 2.0: INTRODUCTION

Environmental Resources Group, LLC (ERG) has completed a Phase I Environmental Site Assessment (ESA) of the Baker Commons Housing Development located at 106 Packard Street, Ann Arbor, Washtenaw County, Michigan (hereafter referred to as the "Subject Property"). This Phase I ESA was conducted in general accordance with (1) the United States Environmental Protection Agency (USEPA) Standards and Practices for All Appropriate Inquiries {(AAI), 40 CFR Part 312}(2) guidelines established by the American Society for Testing and Materials (ASTM) in the *Standard Practice for Environmental Site Assessments: Phase I Environmental Site Assessment Process / Designation E 1527-05* (ASTM Standard Practice E 1527-05) (3) *ASTM Standard Practice for Vapor Encroachment Screening on Property involved in Real Estate Transactions / Designation E 2600-10* (ASTM Standard Practice E 2600-10) and (4) MSHDA's 2013 Environmental Review Requirements (dated 1/17/13).

Section 2.1: Purpose

ERG was retained to conduct this Phase I ESA of the Subject Property to assist the owner in procuring financing for renovation activities. The ESA was designed to be consistent with the All Appropriate Inquiries regulations of USEPA and ASTM Standard E1527-05 and to provide the owner of the property an objective, professional opinion of environmental risks, if any, associated with the property through the identification of RECs, to the extent feasible pursuant to the process prescribed in the Standard.

Section 2.2:Detailed Scope of Services

ERG's scope-of-services is based on its proposal dated March 27, 2013, and the terms and conditions of that agreement. This Phase I ESA included the following:

- A visual survey of the property to identify areas of potential environmental concern. Color photographs taken to document the Subject Property conditions at the time of the reconnaissance are included in this Report.
- A visual observation of neighboring properties or facilities to assess whether surface conditions on these properties may have adverse environmental impact on the Subject Property.
- Historical land use review of the Subject Property back to 1940 or the first developed use, whichever occurred earlier.
- Collection and review of existing published information relating to general geology, hydrogeology, and topographical information for the Subject Property.
- A regulatory agency file search to identify federal and state listed sites of known or potential environmental concerns located within the minimum search distances from the Subject Property as specified in ASTM E1527-05 and EPA's All Appropriate Inquiry codified in federal regulation 40 CFR, Part 312.
- Interviews with the Subject Property owner, the owner's representative(s), representatives of the state, county, and local regulatory agencies, or other person's with knowledge of the site.

- Review of the potential for wetlands and floodplains in the area of the Subject Property.
- Evaluation of the potential for railroad/roadway/airport noise including a noise assessment conducted to the US Department of Housing and Urban Development (HUD) guidelines.
- Vapor Encroachment Screen (VES).
- Evaluation of compiled information and preparation of a report.

Section 2.3: Significant Assumptions

ERG assumes the information reviewed in this assessment (including government records and environmental databases, prior ESAs, and historical sources) are reliable and accurate. We also assume all interviewees have responded truthfully and to the extent of their knowledge.

Section 2.4: Limitations and Exceptions

The information gathered for this Phase I ESA is limited to information that is publicly available, obtainable within reasonable time and cost constraints, and is practically reviewable. It is also limited to conspicuous visual indicators encountered during the Subject Property reconnaissance. The ESA interpretations are made within the context of these limitations.

There were no deletions from the ASTM Standard.

The findings of this report are valid as of the July 26, 2013, subject to the Phase I ESA Limitations listed above. An updated Phase I ESA will be required for the Subject Property after a period of 180 days.

Section 2.5: Special Terms and Conditions

To the best of ERG's knowledge, no special terms or conditions apply to the preparation of this Phase I ESA.

Section2.6: User Reliance

The Report was prepared for the exclusive use of NORSTAR DEVELOPMENT USA, L.P., ANN ARBOR HOUSING COMMISSION, and the MICHIGAN STATE HOUSING DEVELOPMENT AUTHORITY, each of whom may rely on the Report's contents.

ERG acknowledges that these parties may rely on the contents and conclusions presented in this report. Unless stated otherwise in writing, ERG makes no other warranty, representation, or extension of reliance upon the findings of this report to any other entity or third party.

SECTION 3.0: SUBJECT PROPERTY DESCRIPTION

Section 3.1: Location and Legal Description

The subject property contains approximately 0.66 acres and is located south of Packard Street and east of Main Street in Ann Arbor, Michigan. The subject property is located in Section 29, Township 2 South, Range 6 East, Ann Arbor, Washtenaw County, Michigan. The legal description of the subject property is presented in Section 10.6. *Figure 1, Site Location Map* depicts the general location of the Subject Property.

Section 3.2: Subject Property and Vicinity Characteristics

Based on visual observations, the Subject Property is located in a densely developed area of downtown Ann Arbor. The Subject Property is developed with a multi-tenant apartment building and associated parking area and landscaping. The adjoining properties are developed with commercial and residential properties. *Figure 2, Site Development Plan and Figure 3, Site Features Diagram* depict the general layout of the Subject Property.

Section 3.3: Current Use of the Property

The subject property is currently occupied by Baker Commons a multi-tenant apartment building owned by the Ann Arbor Housing Commission.

Section 3.4: Descriptions of Structures, Roads and Other Improvements on the Property

The Subject Property is occupied by a five-story apartment building, which contains 64 apartment units, a lobby, small office, kitchen and lunchroom, laundry room and a second-floor balcony. A partial basement containing the mechanical units (furnaces, water heaters, hydraulic elevator equipment) was also observed.

The remainder of the Subject Property was developed with an asphalt parking lot and associated landscaping.

ERG did not observe any groundwater wells on the Subject Property during the site reconnaissance. The Subject Property area receives drinking water from the City of Ann Arbor.

ERG did not observe signs of septic systems or wastewater lagoons on the Subject Property during the site reconnaissance. Wastewater generated at the Subject Property is discharged to the City of Ann Arbor sanitary sewer. Additionally, surface run off from the Subject Property is collected by existing storm sewers and discharged to the City of Ann Arbor municipal storm sewers.

Section 3.5: Current Uses of Adjoining Properties

Adjoining properties were viewed from the subject property and/or public roadways. Current uses of the adjoining properties include:

- North: Packard Street with the Edison Center (425 S. Main Street), a commercial office building beyond
- South: Whitney's Collision Center (521 S. Main Street)
- East: Residential housing
- West: S. Main Street with the following commercial businesses beyond (from north to south):
 - 440-444 S. Main St. Rdo (office building)
 - 450 S. Main St. Multi-tenant office building
 - 500 S. Main St. office building
 - 504 S. Main St. Tom Thompson Flowers
 - 512 S. Main St. LA KYS Salon

SECTION 4.0: USER PROVIDED INFORMATION

ERG provided Ms. Lori Harris of Norstar Development USA, L.P. (i.e. the User) with a copy of MSHDA's User's Environmental Questionnaire and Disclosure Statement, which was completed and returned to ERG. None of the questions were answered in the affirmative or in a manner that would suggest the potential for RECs by Ms. Harris. No other specialized knowledge or experience of the subject property was provided to ERG by the User.

Section 4.1: Title Records

A chain of title search was provided to ERG for review. No indications of environmental liens were noted in the review of the title search.

Section 4.2: Environmental Liens or Activity and Use Limitations

The Client did not report any:

- Environmental cleanup liens against the subject property that are filed or recorded under federal, tribal, state, or local law
- Activity and use limitations (AULs), that are in place at the subject property and/or have been filed or recorded in a registry under federal, tribal, state, or local law.

ERG obtained a copy of the current Michigan Department of Environmental Quality (MDEQ) <u>Remediation And Redevelopment Division Perfected Lien List</u> dated April 26, 2013. There was no information regarding environmental liens encumbering the subject property. A copy of the MDEQ RRD Perfected Lien List is presented in Section 10.6.

Section 4.3: Specialized Knowledge of the User

Ms. Harris did not report any other specialized knowledge or experience, actual knowledge, or commonly known or reasonable ascertainable information that is material to identifying recognized environmental conditions in connection with the subject property.

Section 4.4: Commonly Known or Reasonably Ascertainable Information

Ms. Harris did not report knowledge of any commonly known or reasonably ascertainable information within the local community that is material to RECs in connection with the subject property.

Section 4.5: Valuation Reduction for Environmental Issues

Ms. Harris did not report knowledge of, or reason to anticipate, a reduction in the value of the subject property for environmental issues.

Section 4.6: Owner, Property Manager, and Occupant Information

Ms. Harris did not report knowledge relevant information from the owner, property manager, or occupants.

Section 4.7: Reason for Performing this Phase I ESA

According to Ms. Harris, this Phase I ESA was conducted to fulfill MSHDA's requirements as part of an application for a MSHDA tax credit.

Section4.8: Other

Ms. Harris did not provide ERG with any additional information pertaining to the subject property.

A copy of the completed MSHDA User's Environmental Questionnaire and Disclosure Statement, the title records, and the MDEQ RRD Perfected Lien List are presented in Section 10.6.

SECTION 5.0: RECORDS REVIEW

Section 5.1: Standard Environmental Record Sources

ERG retained Environmental Data Resources Inc. (EDR) to provide current environmental database information compiled by a variety of federal and state regulatory agencies. A copy of the database report is included in Section 10.5. The purpose of obtaining this data was to evaluate potential environmental risks associated with the subject property, adjoining sites, and other sites that are within varying distances of up to one mile from the subject property.

Section 5.1.1: Subject Property and Occupant Listings

The EDR Report does not identify the subject property on the referenced databases.

Section 5.1.2: Adjoining and Nearby Sites

The review of the referenced databases considered the potential or likelihood of contamination from adjoining and nearby sites. Only those sites that are judged to present a potential environmental risk to the subject property and/or warrant additional clarification are further evaluated. Using the referenced criteria, and based upon a review of readily available information contained within the EDR Report, ERG did not identify adjoining or nearby sites (properties within a ¼-mile radius) listed in the EDR Report that were judged to present a potential environmental risk to the subject property, with the exception of the following:

Main Street Gas Station (428 S. Main) – This site was formerly located approximately 400 feet north northwest of the Subject Property. The EDR report has identified this property as a closed UST site and a closed LUST site. The release was reported in 1991 and was granted closure in 1992. Although the LUST listing is closed, it is located directly up gradient on the north adjoining property. Based on the known contamination in close proximity to the Subject Property, the Main Street Gas Station property is considered an REC.

402 *S. Main Street* – This site was formerly located approximately 600 feet north northwest of the Subject Property. The EDR report has identified this property as a historic auto station and as EMRE Fuel Inc. The site was listed as a conditionally exempt small quantity generator (in 2001), a UST site and a closed LUST site. The releases were reported in 1991 and 2002 and were granted closure in 1995 and 2003. Although the site is closed, it is located directly up gradient of the Subject Property. Based on the known contamination in close proximity to the Subject Property, the 402 S. Main Street property is considered an REC.

Dusty's Collision Inc. (521 S. Main) – This site is located on the south adjoining property. The EDR report has identified this property as a historic auto station and as a conditionally exempt small

quantity generator (in 2010). Although the site is located down gradient of the Subject Property, based on the long history of known chemical use and storage and auto repair operations in close proximity to the Subject Property, the 521 S. Main Street property is considered an REC.

ERG eliminated the remaining properties listed in the EDR database from further consideration based the separation distance and down or cross gradient locations. Therefore, the remaining properties are unlikely to significantly impact the Subject Property.

Section 5.1.3: Orphan Sites

ERG used available mapping software and observations made during the Subject Property reconnaissance to eliminate the 24 identified orphan properties because they appear to be located outside the ASTM target radii for their respective databases.

Section 5.2: Additional Environmental Records Sources

Section5.2.1: Assessing Records

ERG attempted to review reasonably ascertainable assessment information provided by the City of Ann Arbor Assessing Department, however no file information was available. A representative of the City of Ann Arbor Assessing Department indicated since the Subject Property was city owned, no assessing records were maintained. ERG reviewed the online assessing records, which included a legal description of the Subject Property (Parcel 09-09-29-430-015). The online assessing record is provided in Section 10.6.

Section 5.2.2: Zoning Department Records

ERG reviewed the City of Ann Arbor zoning map. The subject property is currently zoned "PL, Public Land." The review of the Zoning Map did not identify potential environmental concerns associated with the subject property based on its current zoning.

Section 5.2.3: Previous Site Investigations

No previous environmental investigations were provided to ERG for review. The Ann Arbor Housing Commission provided a Physical Needs Assessment Report conducted at the Subject Property in 2009. ERG reviewed the Physical Needs Assessment Report and did not find indications of RECs in the report. The Physical Needs Assessment Report is provided in Section 10.6.

Section 5.3: Physical Setting Source(s)

The United States Geological Survey Division (U.S.G.S.) 7.5-Minute Topographic Map of the Ann Arbor East, Michigan Quadrangle, 1965 (photo revised in 1983) for the subject property was reviewed in accordance with the ASTM standards (Figure 1). Based on the topographic map, the subject property is located at an elevation of 840 feet above mean sea level. The immediate subject property area appears to slope to the south southwest.

The "Quaternary Geology of Southern Michigan", Department of Geological Sciences, University of Michigan, Ann Arbor, Michigan (1982); and "Bedrock Geology of Southern Michigan", Michigan Department of Natural Resources, Geological Survey Division (1987) were reviewed.

According to the aforementioned sources, in this area of Washtenaw County, quaternary deposits are underlain by bedrock composed of Coldwater Shale. Bedrock is covered by end moraines of medium textured till. The surface sediments in the area of the site generally consist of end moraines of medium-textured till, gray to reddish brown, non-sorted glacial debris. The matrix is dominantly loam and silty loam texture with variable amounts of cobbles and boulders. It occurs in narrow linear belts of hummocky relief marking former stillstands of ice-sheet margins and includes small areas of ground moraine as well as outwash. The drift thickness is approximately 20 to 30 meters

Section 5.4: Historical Use Information on the Property

Section 5.4.1: Aerial Photographs for the Subject Property

Aerial photographs of the Subject Property and surrounding area, provided by EDR from 1937-2012, were reviewed. The aerial photographs indicated the following:

- 1937: The Subject Property appeared to be developed with a house.
- 1940: No significant changes were observed from the 1937 aerial photograph.
- 1949: No significant changes were observed from the 1940 aerial photograph.
- 1955-1978: The Subject Property appeared to be developed with a parking lot.
- 1985-2012: The Subject Property was developed with the apartment building and associated parking lot.

Except as discussed, the scale and resolution of the aerial photographs limited observation of special Site features, such as relief, areas of staining, soil disturbances or areas of outdoor storage. The Site was developed in 1937 and redeveloped in the 1950s and again in 1979. No indications of RECs were identified on the aerial photographs reviewed. A copy of the aerial photographs is presented in Section 10.4.

Section 5.4.2: Historical Sanborn Maps for the Subject Property

Sanborn Fire Insurance Maps of the Subject Property and surrounding area, provided by EDR from 1908-1972, were reviewed. The Sanborn Fire Insurance Maps indicated the following:

1908-1948:The Subject Property was developed with a residential dwelling and a garage.1972:The Subject Property was developed with a parking lot covering the property.

No indications of RECs were identified on the Sanborn maps reviewed. A copy of the Sanborn Maps is presented in Section 10.4.

Section 5.4.3: Local Street Directories for the Subject Property

EDR researched City Directory Listings for the nearby properties from 1902 to 2012. Directories were researched in at least five-year increments, when available. It should not be construed that the earliest date represented is the initial date of occupancy. The City Directories listed private individuals (residential use) from 1902 to 1949. A municipal parking lot was listed from 1955 to 1979. The current Baker Commons Apartments were listed from 1984 to 2012. A copy of the EDR City Directory Report is presented in Section 10.4.

Section 5.5: Historical Use Information on the Adjoining Properties

Section 5.5.1: Aerial Photographs for the Adjoining Properties

Aerial photographs of the Subject Property and surrounding area, provided by EDR from 1937-2012, were reviewed. The aerial photographs indicated the following:

Year	North Adjoining Property	East Adjoining Property	South Adjoining Property	West Adjoining Properties
1937	The property appears to be developed with a commercial building.	The property appears to be developed with residential houses.	The property appears to be developed with a commercial building	The properties appear to be developed with commercial buildings.
1940	No significant changes from previous aerial.	No significant changes from previous aerial.	No significant changes from previous aerial.	No significant changes from previous aerial.
1949	A gas station was observed.	No significant changes from previous aerial.	No significant changes from previous aerial.	No significant changes from previous aerial.

Aerial Summary for the Adjoining Properties

Year	North Adjoining Property	East Adjoining Property	South Adjoining Property	West Adjoining Properties
1955- 1978	No significant changes from previous aerial.	No significant changes from previous aerial.	No significant changes from previous aerial.	No significant changes from previous aerial.
1985	The property appears to be developed with a large commercial building.	No significant changes from previous aerial.	No significant changes from previous aerial.	No significant changes from previous aerial.
1992- 2012	No significant changes from previous aerial.	No significant changes from previous aerial.	No significant changes from previous aerial.	No significant changes from previous aerial.

Except as discussed, the scale and resolution of the aerial photographs limited observation of special Site features, such as relief, areas of staining, soil disturbances or areas of outdoor storage. The adjoining properties were developed prior to 1937. A gas station was observed on the north adjoining property. The close proximity of the north adjoining gas station is considered an REC to the Subject Property. No other obvious indications of RECs were identified on the aerial photographs reviewed. A copy of the aerial photographs is presented in Section 10.4.

Section 5.5.2: Historical Sanborn Maps for the Adjoining Properties

Sanborn Fire Insurance Maps of the Subject Property and surrounding area, provided by EDR from 1940-2002, were reviewed. The Sanborn Fire Insurance Maps indicated the following:

Year	North Adjoining Property	East Adjoining Property	South Adjoining Property	West Adjoining Properties		
1908-1916	Two residential houses occupied the property.	One residential house occupies the property.	One residential house occupies the property.	Four residential houses occupy the properties.		
1925	No significant changes from previous Sanborn.	No significant changes from previous Sanborn.	The property is developed with a store and a garage (20 car capacity)	No significant changes from previous Sanborn.		
1931	The property is developed with a residential house and a filling station with associated USTs	No significant changes from previous Sanborn.	The store was expanded to the north (toward the Subject Property).	A vulcanizing and auto repair operation with associated USTs was observed.		

Sanborn Map Summary for the Adjoining Properties

Year	North Adjoining Property	East Adjoining Property	South Adjoining Property	West Adjoining Properties
1948	No significant changes from previous Sanborn.	No significant changes from previous Sanborn.	The garage was listed as an auto body repair and painting operation.	No significant changes from previous Sanborn.
1972	The filling station building had been removed and a new one was built in a different location.	No significant changes from previous Sanborn.	No significant changes from previous Sanborn.	The vulcanizing operation and associated USTs were no longer depicted. Several of the adjoining properties were developed with commercial businesses and offices.

A filling station and associated USTs was observed on the north adjoining property. A vulcanizing and auto repair operation with associated USTs was observed on the west adjoining property. An auto body repair and painting business was observed on the south adjoining property. Based on the close proximity of the use and storage of petroleum products in USTs, the former operations on the north, south, and west adjoining properties are considered RECs to the Subject Property. In addition, two filling stations were observed to the north northwest of the Subject Property. These filling stations also had USTs and petroleum storage within 500 feet of the Subject Property and are considered RECs. No other indications of RECs were identified on the Sanborn maps reviewed. A copy of the Sanborn Maps is presented in Section 10.4.

Section 5.5.3: Local Street Directories for the Adjoining Properties

EDR researched City Directory Listings for the nearby properties from 1902 to 2012. Directories were researched in at least five-year increments, when available. It should not be construed that the earliest date represented is the initial date of occupancy. The City Directories indicated the following:

Year	North Adjoining Property	East Adjoining Property	South Adjoining Property	West Adjoining Properties
1902-1918	Residential	Residential	Residential	Residential
<u> </u>	properties	properties	properties	properties
	No significant	No significant		No significant
1923	changes from	changes from	City Dairy	changes from
	previous directory.	previous directory.		previous directory.

City Directory Summary for the Adjoining Properties

Year	North Adjoining Property	East Adjoining Property	South Adjoining Property	West Adjoining Properties
1928	No significant changes from previous directory.	No significant changes from previous directory.	Auto Garage	No significant changes from previous directory.
1934	Northwest properties (402 and 424 S. Main) and north adjoining (431 S. Main) were developed with filling stations.	No significant changes from previous directory.	No significant changes from previous directory.	Tire Company (502 S. Main) and residential and/or commercial properties.
1939-1974	No significant changes from previous directory.	No significant changes from previous directory.	Ideal Auto Body Shop	Tire Company and auto repair (502 S. Main) and commercial properties.
1979-1996	North adjoining (413 and 425 S. Main) was listed as Detroit Edison	No significant changes from previous directory.	No significant changes from previous directory.	No significant changes from previous directory.
1996-2012	Detroit Edison with multi-tenant office building	No significant changes from previous directory.	No significant changes from previous directory.	Multi-tenant commercial businesses

As previously discussed, several filling stations were located on nearby properties to the north of the Subject Property. Auto repair operations were also observed to the west and south of the Subject Property. Based on the close proximity of the use and storage of petroleum products in USTs, these former operations on properties to the north, south, and west are considered RECs to the Subject Property are considered RECs to the Subject Property. A copy of the EDR City Directory Report is presented in Section 10.4.

SECTION 6.0: SITE RECONNAISSANCE

Section 6.1: Methodology and Limiting Conditions

The Subject Property reconnaissance was completed in a meander and search pattern and consisted of visual and/or physical observations of the Subject Property and improvements, adjoining properties as viewed from the Subject Property boundaries, and the surrounding area based on visual observations made from adjacent public thoroughfares.

Ms. Penny Dwoinen of ERG conducted the site reconnaissance on April 16, 2013. At the time of the reconnaissance, weather conditions were overcast and rainy with a temperature of approximately 60 degrees Fahrenheit. Site Photographs taken during the reconnaissance of the Subject Property are presented in Section 10.3.

No significant portions of the Subject Property were inaccessible or excluded from this survey. ERG physically observed all community areas, utility areas, and common rooms. ERG accessed seven individual tenant apartment spaces.

Section 6.2: General Subject Property Setting

The subject property contains approximately 0.66 acres and is located south of Packard Street and east of Main Street in Ann Arbor, Michigan. Based on visual observations, the Subject Property is located in a densely developed area of downtown Ann Arbor. The Subject Property is developed with a multi-tenant apartment building with associated parking area and landscaping. The adjoining properties are developed with commercial and residential properties.

Section 6.3: Exterior Observations

The Subject Property is developed with a 5-story apartment building and an asphalt parking lot. The parking lot was accessible from a driveway off Packard Street on the north side of the Subject Property. A small garden area was observed on the north side of the site building. Evergreen bushes were observed on the west side of the Site building.

No ponds, or lagoons were identified on the Subject Property during the site reconnaissance. ERG did not observe waste disposal containers or dumpsters on the exterior of the Subject Property.

ERG did not observe any evidence of USTs (i.e. fill ports, vent pipes, etc.) during the site reconnaissance and no records of USTs are on file with the MDEQ-RRD, Lansing, Michigan. ERG did not observe any evidence of 55-gallon drum storage on the subject property.

An outdoor mechanical area was observed on the west side of the building, outside the mechanical

room. The outdoor area was surrounded by a wall and covered with a slatted metal roof. The outdoor area held chillers, an emergency generator, and a 500-gallon above ground storage tank (AST). The AST is used to store diesel fuel for the emergency generator. The AST appeared to be in fair condition with rust observed surrounding the tank. The AST was located on concrete pavement with a small (3-inch) concrete curb. No leaks or stains were observed beneath the AST. Based on the observations during the site reconnaissance, the AST is not considered an REC to the Site.

A pad-mounted, liquid-cooled transformer was observed on the west side of the building. No labels indicating the PCB content were observed on the transformer. The transformer was observed to be in good condition and no evidence of spills or leaks was identified during the Site reconnaissance. Based on the observations, the transformer is not considered a REC to the Site.

Section 6.4: Interior Observations

The Site building was a five-story structure of concrete block and frame. The Site building was built on a slab on grade and had a partial basement. The Site building consisted of 64 apartments, common areas with a small kitchen and lunch room, and mechanical rooms.

Each apartment contained a one or two bedrooms, a bathroom, a kitchen, and living space. Each apartment was decorated individually, but each had vinyl tile and carpet, drywall walls, and aluminum-framed windows.

The kitchen and common rooms were located in the center of the building on the first floor. The kitchen was used to heat lunch on a daily basis. Lunch was served in the adjoining community room. A small manager's office was also observed.

The mechanical rooms were located in the basement beneath the central portion of the site building. The mechanical rooms contained a large furnace, water heaters, electrical boxes, recycling bins, and a trash compactor. No leaks or significant staining was observed on the concrete floor around the mechanical equipment in the basement.

The elevator mechanical room was also observed in the basement. The hydraulic elevator equipment is serviced by Schlindler Elevator. According to Mr. Lance Mitchell, with the Ann Arbor Housing Commission, there are no records of hydraulic leaks or spills in the elevator maintenance files for the Site.

A small maintenance area included spare building components (doors, ceiling tiles, light fixtures), maintenance chemicals (paint, caulk, oils), and tools. The maintenance chemicals were stored in small amounts (less than 30 1 and 5 gallon containers). No leaks or spills were observed in the maintenance area.

SECTION 7.0: INTERVIEWS

Section 7.1: Interview with Owner

ERG requested information from the Ann Arbor Housing Commission (AAHC), the owner of the Subject Property. ERG requested information from a representative of the AAHC. Ms. Jennifer Hall indicated the Subject Property was developed with a low-income public-housing development. Ms. Hall did not provide information that would indicate an REC. A copy of the owner questionnaire is presented in Section 10.6.

Section 7.2: Interview with "Key Site Manager"

The ASTM Standard identified the "key site manager" as a person with good knowledge of the uses and physical characteristics of the property. As discussed above, AAHC owns and operates the Subject Property. No other Key Site Manager was identified.

Section 7.3: Interview with Occupants

The Subject Property is owned and operated by the AAHC and occupied by private individuals. The interview with the AAHC is outlined in Section 7.1 above. Individual private residents were not interviewed as part of this assessment.

Section7.4: Interview with Local Government Officials

Section 7.4.1: Local Fire Department

ERG submitted a Freedom of Information Act (FOIA) request to the City of Ann Arbor Fire Department to review fire inspection records for the subject property. The Ann Arbor Fire Department provided a Construction Inspection notice for a fire alarm installation in 1999. There was no other information provided for the Subject Property. Correspondences with the local regulatory agencies are presented in Section 10.6.

Section 7.4.2: Local Health Department

ERG submitted a FOIA request to the Washtenaw County Health Department. The Washtenaw County Health Department indicated that there were no records for the Subject Property. Correspondences with the local regulatory agencies are presented in Section 10.6.

Section 7.5: Interview with Others

No other interviews were completed for the subject property.

SECTION 8.0: EVALUATION AND REPORT PREPARATION

Section 8.1: Findings

The following known or suspect environmental conditions associated with the subject property have been identified:

On-Site RECs

No REC were identified on the Subject Property.

Off-Site RECs

- The historical resources indicated that a filling station and associated USTs were located on the north adjoining property.
- The historical resources indicated that two filling stations were located to the north northwest of the Subject Property.
- The historical resources indicated that a vulcanizing and auto repair operation with associated USTs were located on the west adjoining property.
- An auto repair business was observed on the south adjoining property.

Based on the close proximity of the use and storage of petroleum products, the former operations on the north, northwest, west, and south adjoining properties are considered RECs to the Subject Property.

Section 8.2: Opinion

ERG has performed an Environmental Site Assessment in conformance with the scope and limitations of ASTM Practice E-1527-05, ASTM Practice E 2600-10 and the Michigan State Housing Development Authority (MSHDA) Environmental Review Guidelines for 2013 of the Baker Commons Housing Development located at 106 Packard Street, Ann Arbor, Washtenaw County, Michigan. Any exceptions to or deletions from this practice are described in the Limitations section of this report.

ERG recommends additional investigation to address the REC identified in this Phase I ESA.

Section 8.3: Additional Investigation

ERG recommends additional investigation to address the REC identified in this Phase I ESA.

Section 8.4: Data Gaps

ERG did not identify or encounter any instances of significant data gaps during the course of this ESA.

Section 8.5: Conclusions

ERG has performed an Environmental Site Assessment in conformance with the scope and limitations of ASTM Practice E-1527-05, ASTM Practice E 2600-10 and the Michigan State Housing Development Authority (MSHDA) Environmental Review Guidelines for 2013 of the Baker Commons Housing Development located at 106 Packard Street, Ann Arbor, Washtenaw County, Michigan. Any exceptions to, or deletions from, this practice are described in Section 1.4 of this report. This assessment has revealed no evidence of recognized environmental conditions connected with the property except as listed in Section 8.1 of this report.

Section 8.6: Additional Services

No additional services were included in the scope of work for this Phase I ESA.

Section 8.7: Deviations

ERG did not deviate from ASTM Standard Practice E 1527-05 or MSHDA's 2013 Environmental Review Requirements when performing this Phase I ESA.

Section 8.8: References

The information contained in this report reflects that obtained from the following sources:

- Reconnaissance/walk-through of the subject property conducted on February 7, 2013
- Interviews (or attempts to interview through written or verbal correspondence) with Ms. Lori Harris, a representative of Norstar Development USA, L.P., Ms. Jennifer Hall, Director of Ann Arbor Housing Commission, a representative of the City of Ann Arbor Fire Department; a representative of the City of Ann Arbor Assessing Department; a representative of the Washtenaw County Health Department
- Review of aerial photography obtained from Environmental Data Resources, Inc. (EDR)
- Review of Sanborn Fire Insurance maps obtained from EDR
- Review of City Directory Listings obtained from EDR
- Review of reasonably ascertainable records from the City of Ann Arbor Assessing Department

- Written FOIA request sent to the Washtenaw County Health Department
- The United States Geological Survey Division (U.S.G.S.) 7.5 Minute Topographic Map Ann Arbor East, Michigan Quadrangle, 1965 (photo revised in 1983)
- Review of the "Hydrogeologic Atlas of Michigan", produced by Western Michigan University and the United States Environmental Protection Agency, 1981
- Review of the "Bedrock Geology of Southern Michigan", Michigan Department of Natural Resources (MDNR), Geological Survey Division, 1987
- Review of the "Quaternary Geology of Southern Michigan", Department of Geological Sciences, University of Michigan, Ann Arbor, Michigan (1982)
- Review of federal and state regulatory records as part of the ASTM Standard Environmental Record Sources, provided by EDR, Milford, Connecticut
- Review of Vapor Encroachment as part of the services provided by EDR, Milford, Connecticut
- Review of MDEQ RRD Perfected Lien List, dated April 26, 2013, available from website at http://www.michigan.gov/documents/deq/deq-rrd-ce-PERFECTEDLIENLIST.100212_399835_7.pdf
- Review of MDEQ Wetland Map through the MDEQ online Wetland viewer website at www.mcgi.state.mi.us/wetlands/mapBasic.aspx
- Review of FEMA Floodplain Maps from the FEMA Map Service Center Website at http://map1.msc.fema.gov
- Review of Noise Assessment calculations with the HUD Site DNL Calculator at the HUD website: www.hud.gov/offices/cpd/environment/dnlcalculatortool.cfm

Section 8.9: Signature of Environmental Professional(s)

We declare that, to the best of our professional knowledge and belief, we meet the definition of *Environmental professional* as defined in §312.10 of 40 CFR 312 and we have the specific qualifications based on education, training, and experience to assess a property of the nature, history, and setting of the subject property. We have completed the all appropriate inquires in conformance with the standards and practices set forth in 40 CFR Part 312.

Benny M. Dwoinen

Penny M. Dwoinen Project Engineer

Lule J. For

Andrew J. Foerg, CPG Senior Project Manager

Section 8.10: Qualification(s) of Environmental Professional(s)

The qualifications of the environmental professionals are outlined on the profiles presented in Section 10.8.

SECTION 9.0: NON-SCOPE CONSIDERATIONS

Section 9.1: Friable and Non-friable Asbestos Containing Materials (ACMs)

An asbestos containing material survey was conducted at the Site in accordance with MSHDA requirements. The ACM report will be submitted under separate cover.

Section 9.2: Lead-Based Paint

Based on the issue date of the building permit (#14894, issued 10/10/1980), a lead based paint survey was not conducted.

Section 9.3: Formaldehyde Insulation

No obvious signs of formaldehyde insulation were observed during the site reconnaissance.

Section 9.4: Radon gas

A Radon survey was conducted at the Site in accordance with MSHDA requirements. The Radon report is submitted under separate cover.

Section 9.5: 100-Year Floodplain

According to a Federal Emergency Management Agency (FEMA) floodplain map, dated April 3, 2012 (Panel No. 26161C0263E), the subject property is not located within the 100-year flood zone. A copy of the floodplain map is included in Section 10.7.

Section 9.6: Wetlands

According to the MDEQ online Wetland viewer(www.mcgi.state.mi.us/wetlands/printMap.aspx), no wetlands are located on the subject property. In addition, no apparent wetland areas or wetland vegetation was observed on the Subject Property during the site reconnaissance. A printout from the MDEQ online Wetland viewer is presented in Section 10.7.

Section 9.7: Electromagnetic Fields

The Subject Property is being renovated and electromagnetic fields were not reviewed as part of this Phase I ESA.

Section 9.8: High Pressure Buried Gas Lines

The Subject Property is being renovated and high pressure gas lines were not reviewed as part of this Phase I ESA.

Section 9.9: Noise Analysis

MSHDA requires that a noise assessment be completed for all development sites that are located within 1,000 feet of a limited access highway, or near a busy roadway (4-lane or more roadway with posted speeds at or above 45 miles an hour), or 3,000 feet of a railroad track, or 15 miles of an airport.

The subject property is not located within 1,000 feet of a limited access highway or near a busy roadway.

The subject property is located 280 feet east of a railroad track. Railway Noise calculations for the Site were performed at a Noise Assessment Location (NAL) that is located closest to the railroad track. Railroad operations data from the Ann Arbor Railroad was used as input to the HUD Site DNL Calculator (www.hud.gov/offices/cpd/environment/dnlcalculatortool.cfm) to obtain a DNL for the potential noise from the railroad. The calculated railway DNL is 72.0272 decibels (dB).

The subject property is also located approximately 3.42 miles to the north of the Ann Arbor Municipal Airport and 10.8 miles to the west northwest of the Willow Run Airport. ERG reviewed noise contour maps from both of the airports. The subject property was located well outside the DNL noise contours for both airports, and the airport noise is not considered significant.

The calculated DNL is 72 dB, and a DNL of greater than 65dB but less than 75dB is within the "normally unacceptable" range and may require further consideration.

The noise assessment documentation is presented in Section 10.7.

Section 9.10: Assessment of Potential Vapor Encroachment Conditions (VECs)

ERG completed a Tier I and non-invasive Tier II Vapor Encroachment Screen (VES) of the target property. The Tier I and non-invasive Tier II VES was conducted in general accordance with the guidelines established by the American Society for Testing and Materials (ASTM) in the *Standard Practice for Assessment of Vapor Intrusion into Structures on Property Involved in Real Estate Transactions Designation E 2600-10* (ASTM Standard Practice E 2600-10).

The purpose of the VES was to determine if potential Vapor Encroachment Concerns (pVECs) or Vapor Encroachment Concerns (VECs) exist in association with the target property. ASTM's Standard Practice E 2600-10 defines the term VEC as the presence or likely presence of any contaminant of concern (COC)

in the indoor air environment of existing or planned structures on a property caused by the release of vapor from contaminated soil or groundwater either on the property or within close proximity to the property, at a concentration that presents or may present an unacceptable health risk to occupants. A VEC can be further defined as any COC within 100 feet for soil impacts or ground water impacts of an existing/planned structure or to the target property boundary if there are no planned structures.

The scope of this Tier I VES included a review of the geologic, hydrologic, hydrogeologic, topographic maps, aerial photography, city directories, Sanborn Fire Insurance Maps, a review of previous site investigations, regulatory databases and other pertinent data obtained during the preparation of the Phase I.

The Tier II component of this VES included the use of professional judgment for additional nearby properties outside of the scope of a typical Phase I records review. No subsurface investigation of the property was undertaken as part of this Tier I and non-invasive Tier II VES.

ERG utilized EDR's VEC App Software to assist in completion of the E 2600-10 Tier I VES. The VEC App software performs an initial search of all ASTM E 2600-10 standard government record databases and EDR proprietary historical records related to former dry cleaners, gas stations and manufactured gas plants within the 1/3 mile maximum distance defined in ASTM E 2600-10 for COC-contaminated sites.

The initial screen for pVECs within the default Area of Concern identified several pVECs. ERG then applied professional judgment to further evaluate the identified pVECs. ERG applied the inferred groundwater flow direction (towards the south southwest) based on area topography. ERG then used professional judgment to reduce the up-gradient screening distance to 1,000 feet. The VEC App software then adjusted the default up-gradient screening distances. Two pVECs were identified as follows:

- 428 S. Main Street A LUST and UST site located on the north adjoining property and directly up gradient of the Subject Property.
- 402 S. Main Street A LUST and UST site located to the north and up gradient of the Subject Property

In addition, ERG used professional judgment to determine that the south adjoining property (521 S. Main Street), a current and historical auto station, should be considered a pVEC. Based on the close proximity of the long term use and storage of COCs, the south adjoining property is considered a pVEC.

This Tier I and non-invasive Tier II VES did not reveal any further pVECs in association with the target property and/or nearby/adjoining properties. The EDR Vapor Encroachment Screen Report is presented in Section 10.7.

A copy of the NEPA Report, prepared by The Mannik &Smith Group, a MSHDA NEPA Qualified Consultant is provided in Section 10.7.

SECTION 10.0: APPENDICES

Section 10.1: Site Vicinity Map

The Site Vicinity Map is presented as Figure 1 in Section 10.1.

Section 10.2: Site Plan

The Site Plan is presented as Figure 2 and the Site Features Diagram is presented as Figure 3 in Section 10.2.

Section 10.3: Site Photographs

The Site Photographs are presented in Section 10.3.

Section 10.4: Historical Research Documentation

The following historical research documentation is presented in Section 10.4:

Aerial Photographs Historical Sanborn Maps City Directory Report

Section 10.5: Regulatory Records Documentation

The Environmental Database Report is presented in Section 10.5.

Section 10.6: Interview Documentation

The following non-scope documentation is presented in Section 10.6: The User Disclosure Statement Title Records MDEQ Perfected Lien List 2010 Physical Needs Assessment Report Correspondences with regulatory agencies Legal Description

Section 10.7: Special Contractual Conditions between User and EP

The following non-scope documentation is presented in Section 10.7: FEMA FIRMette Wetland Map Noise Assessment Documentation EDR Vapor Encroachment Screen Report

Section 10.8: Qualifications of the Environmental Professionals

The profiles of the EPs involved in this Phase I ESA are presented in Section 10.8.

Section 10.9: MSHDA Phase I Letter of Reliance

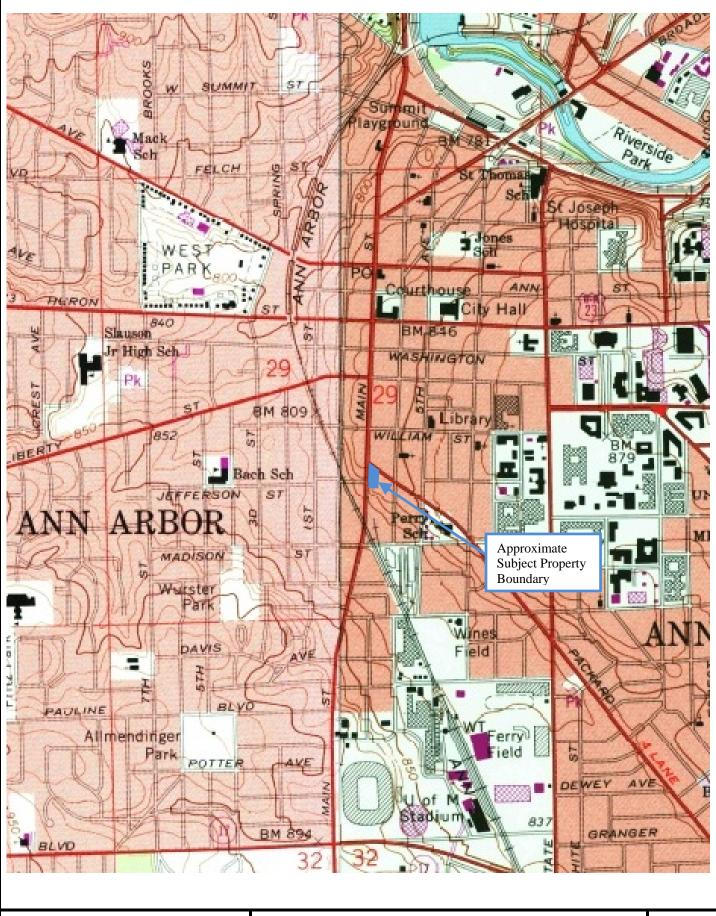
The MSHDA Phase I Letter of Reliance is presented at the beginning of this Report and in Section 10.9.

Section 10.10: Environmental Professional Insurance Certificates

The Professional Liability Insurance Certificates and signed proposal are presented in Section 10.10.

SECTION 10.1

Figure 1: Site Map



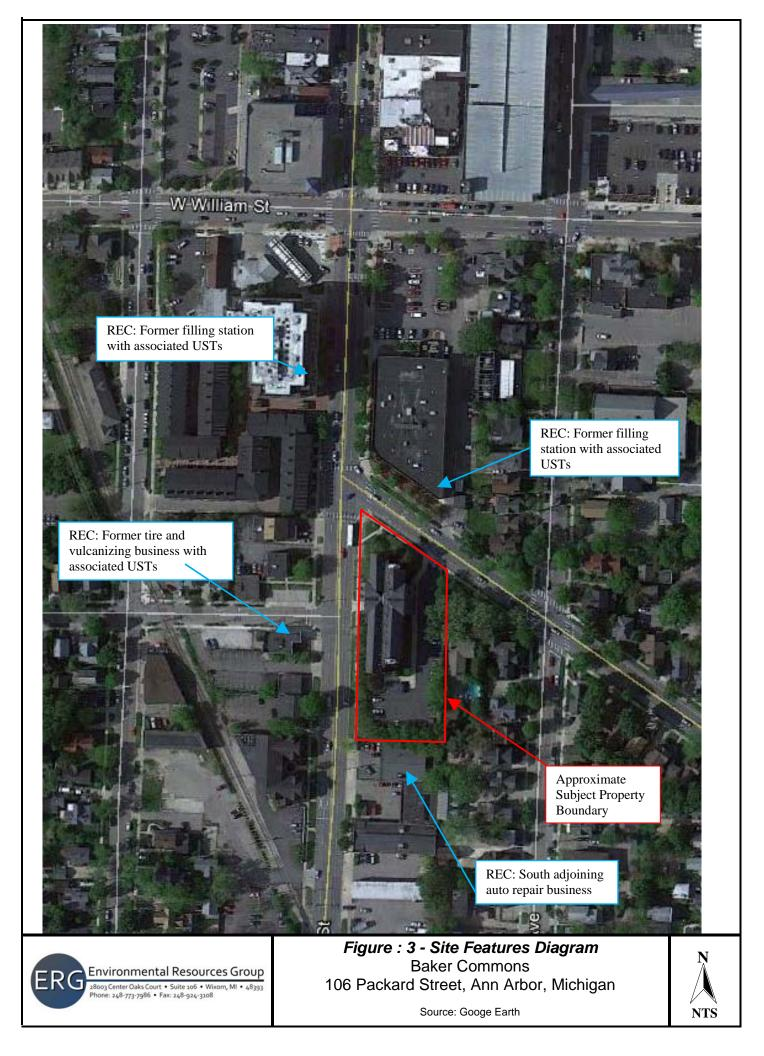
ERG Environmental Resources Group 28003 Center Oaks Court • Suite 106 • Wixom, MI • 48393 Phone: 248-773-7986 • Fax: 248-924-3108 *Figure : 1 - Site Vicinity Map* Baker Commons 106 Packard Street, Ann Arbor, Michigan

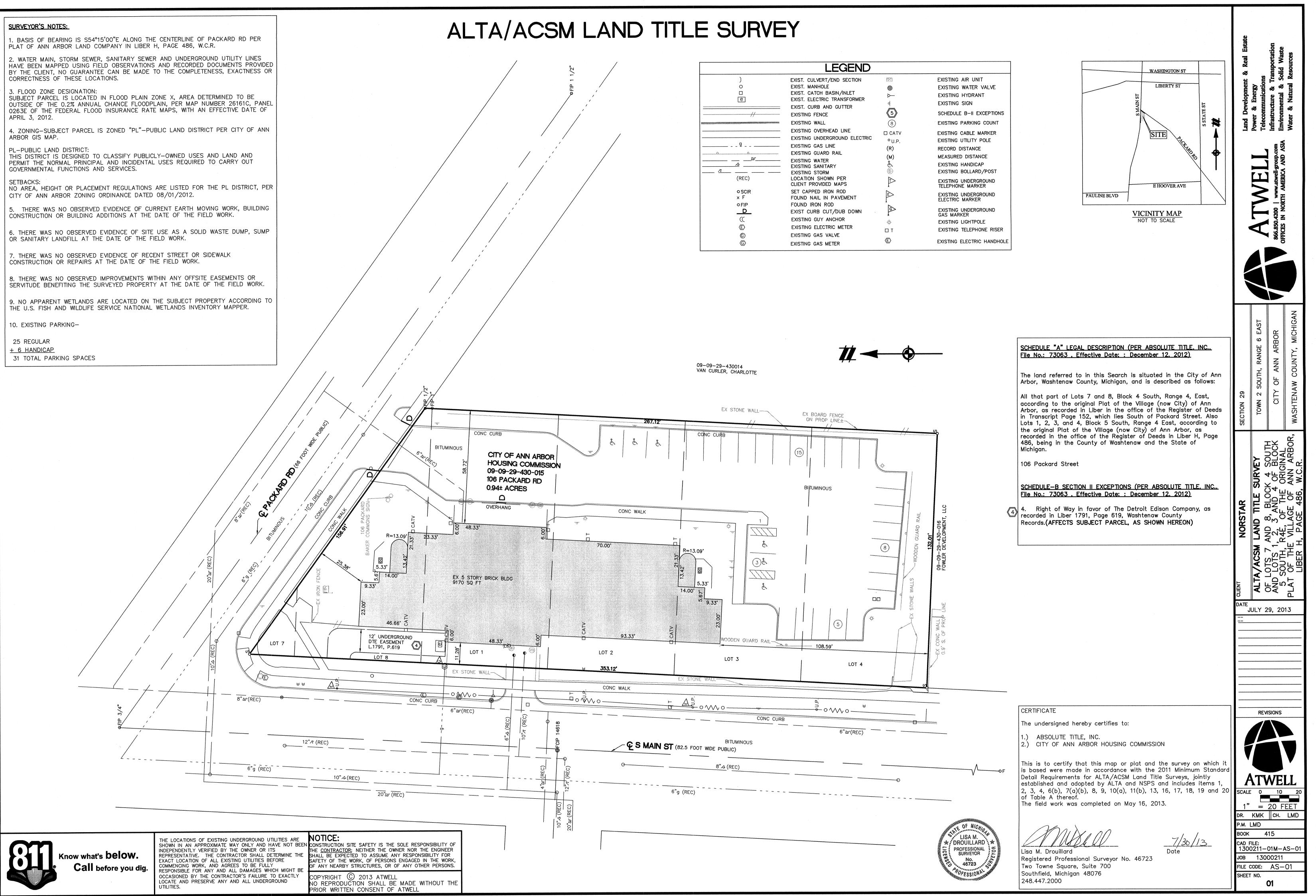


Source: USGS Ann Arbor East and Ann Arbor West 7.5 Minute Topographic Map

SECTION 10.2

Figure 2: Site Plan Figure 3: Site Features Diagram





	LEGEND	
) 0 [] [] [] 	EXIST. CULVERT/END SECTION EXIST. MANHOLE EXIST. CATCH BASIN/INLET EXIST. ELECTRIC TRANSFORMER EXIST. CURB AND GUTTER EXISTING FENCE	ि © २ - - - - - - - - - - - - - - - - - -
	EXISTING WALL EXISTING OVERHEAD LINE EXISTING UNDERGROUND ELECTRIC	
g A (REC)	EXISTING GAS LINE EXISTING GUARD RAIL EXISTING WATER EXISTING SANITARY EXISTING STORM LOCATION SHOWN PER	° U.P. (R) (M) ట్ర
o SCIR × F o FIP	CLIENT PROVIDED MAPS SET CAPPED IRON ROD FOUND NAIL IN PAVEMENT FOUND IRON ROD	
 ((©	EXIST CURB CUT/DUB DOWN EXISTING GUY ANCHOR EXISTING ELECTRIC METER EXISTING GAS VALVE	ф т
©	EXISTING GAS METER	Æ>

SECTION 10.3

Site Photographs



Photograph 1: Subject Property, Baker Commons Apartments, 106 Packard, Ann Arbor, Michigan.



Photograph 2: Parking lot on the east side of the Subject Property, view facing north.





Photograph 3: Parking lot on the east side of the Subject Property, view facing south.



Photograph 4: South side of the Subject Property, view facing north.





Photograph 5: Evergreen bushes on the slope on the west side of the building, view facing north.



Photograph 6: Air conditioning units observed on the north side of the building.





Photograph 7: Air conditioning units observed on the north side of the building.



Photograph 8: Pad mounted transformer and natural gas connection on the west side of the building.





Photograph 9: Overhead door from the basement on the west side of the building.



Photograph 10: Typical hallway in the building.





Photograph 11: Common room on the first floor of the building.



Photograph 12: Kitchen in the common area on the first floor of the building.





Photograph 13: Typical kitchen in the apartments in the building.



Photograph 14: Typical living room in the apartments in the building.





Photograph 15: Typical restroom in the apartments in the building.



Photograph 16: Electrical panels and overhead door observed on the west side of the basement of the building.



Environmental Resources Group 28003 Center Oaks Court • Suite 106 • Wixom, MI • 48393 Phone: 248-773-7986 • Fax: 248-924-3108



Photograph 17: Storage observed in the basement of the building.



Photograph 18: Mechanical equipment observed in the basement of the building.





Photograph 19: Maintenance material storage observed in the basement of the building.



Photograph 20: Paint storage observed in the basement of the building.





Photograph 21: Paint storage observed in the basement of the building.



Photograph 22: Emergency generator observed within a brick storage area (holding chillers and the emergency generator, and above ground storage tank) on the west side of the building.





Photograph 23: Above ground storage tank observed within a brick storage area (holding chillers and the emergency generator, and above ground storage tank) on the west side of the building.



Photograph 24: North adjoining residential houses, view facing north across Packard Street.





Photograph 25: North adjoining commercial building, view facing north across Packard Street.



Photograph 26: South adjoining auto repair, view facing south.





Photograph 27: South adjoining auto repair, view facing south.



Photograph 28: East adjoining residential property, view facing southeast.






Photograph 29: West adjoining commercial properties, view facing southwest across Packard and Main Streets.




Photograph 30: West adjoining commercial properties, view facing west across Main Street.





Photograph 31: West adjoining commercial properties, view facing west across Main Street.



Photograph 32: West adjoining commercial properties, view facing west across Main Street.



SECTION 10.4

Aerial Photographs Historical Sanborn Maps City Directory Report

Baker Commons

106 Packard Ann Arbor, MI 48104

Inquiry Number: 3594421.5 May 06, 2013

The EDR Aerial Photo Decade Package



440 Wheelers Farms Road Milford, CT 06461 800.352.0050 www.edrnet.com

EDR Aerial Photo Decade Package

Environmental Data Resources, Inc. (EDR) Aerial Photo Decade Package is a screening tool designed to assist environmental professionals in evaluating potential liability on a target property resulting from past activities. EDR's professional researchers provide digitally reproduced historical aerial photographs, and when available, provide one photo per decade.

When delivered electronically by EDR, the aerial photo images included with this report are for ONE TIME USE ONLY. Further reproduction of these aerial photo images is prohibited without permission from EDR. For more information contact your EDR Account Executive.

Thank you for your business. Please contact EDR at 1-800-352-0050 with any questions or comments.

Disclaimer - Copyright and Trademark Notice

This Report contains certain information obtained from a variety of public and other sources reasonably available to Environmental Data Resources, Inc. It cannot be concluded from this Report that coverage information for the target and surrounding properties does not exist from other sources. **NO WARRANTY EXPRESSED OR IMPLIED, IS MADE WHATSOEVER IN CONNECTION WITH THIS REPORT. ENVIRONMENTAL DATA RESOURCES, INC. SPECIFICALLY DISCLAIMS THE MAKING OF ANY SUCH WARRANTIES, INCLUDING WITHOUT LIMITATION, MERCHANTABILITY OR FITNESS FOR A PARTICULAR USE OR PURPOSE. ALL RISK IS ASSUMED BY THE USER. IN NO EVENT SHALL ENVIRONMENTAL DATA RESOURCES, INC. BE LIABLE TO ANYONE, WHETHER ARISING OUT OF ERRORS OR OMISSIONS, NEGLIGENCE, ACCIDENT OR ANY OTHER CAUSE, FOR ANY LOSS OF DAMAGE, INCLUDING, WITHOUT LIMITATION, SPECIAL, INCIDENTAL, CONSEQUENTIAL, OR EXEMPLARY DAMAGES. ANY LIABILITY ON THE PART OF ENVIRONMENTAL DATA RESOURCES, INC. IS STRICTLY LIMITED TO A REFUND OF THE AMOUNT PAID FOR THIS REPORT.** Purchaser accepts this Report AS IS. Any analyses, estimates, ratings, environmental risk levels or risk codes provided in this Report are provided for illustrative purposes only, and are not intended to provide, nor should they be interpreted as providing any facts regarding, or prediction or forecast of, any environmental risk for any property. Only a Phase I Environmental Site Assessment performed by an environmental professional can provide information regarding the environmental risk for any property. Additionally, the information provided in this Report is not to be construed as legal advice.

Copyright 2013 by Environmental Data Resources, Inc. All rights reserved. Reproduction in any media or format, in whole or in part, of any report or map of Environmental Data Resources, Inc., or its affiliates, is prohibited without prior written permission.

EDR and its logos (including Sanborn and Sanborn Map) are trademarks of Environmental Data Resources, Inc. or its affiliates. All other trademarks used herein are the property of their respective owners.


Date EDR Searched Historical Sources:

Aerial Photography May 06, 2013

Target Property:


106 Packard Ann Arbor, MI 48104

<u>Year</u>	Scale	<u>Details</u>	<u>Source</u>
1937	Aerial Photograph. Scale: 1"=500'	Flight Year: 1937	AAA
1940	Aerial Photograph. Scale: 1"=500'	Flight Year: 1940	AAA
1949	Aerial Photograph. Scale: 1"=500'	Flight Year: 1949	Detroit Edison
1955	Aerial Photograph. Scale: 1"=500'	Flight Year: 1955	CSS
1961	Aerial Photograph. Scale: 1"=500'	Flight Year: 1961	SEMCOG
1969	Aerial Photograph. Scale: 1"=500'	Flight Year: 1969	ASCS
1978	Aerial Photograph. Scale: 1"=600'	Flight Year: 1978	ASCS
1985	Aerial Photograph. Scale: 1"=500'	Flight Year: 1985	SEMCOG
1992	Aerial Photograph. Scale: 1"=500'	/DOQQ - acquisition dates: 1992	EDR
1992	Aerial Photograph. Scale: 1"=600'	Flight Year: 1992	NAPP
2000	Aerial Photograph. Scale: 1"=500'	Flight Year: 2000	SEMCOG
2005	Aerial Photograph. Scale: 1"=500'	Flight Year: 2005	EDR
2006	Aerial Photograph. Scale: 1"=500'	Flight Year: 2006	EDR
2009	Aerial Photograph. Scale: 1"=500'	Flight Year: 2009	EDR
2010	Aerial Photograph. Scale: 1"=500'	Flight Year: 2010	EDR
2012	Aerial Photograph. Scale: 1"=500'	Flight Year: 2012	EDR






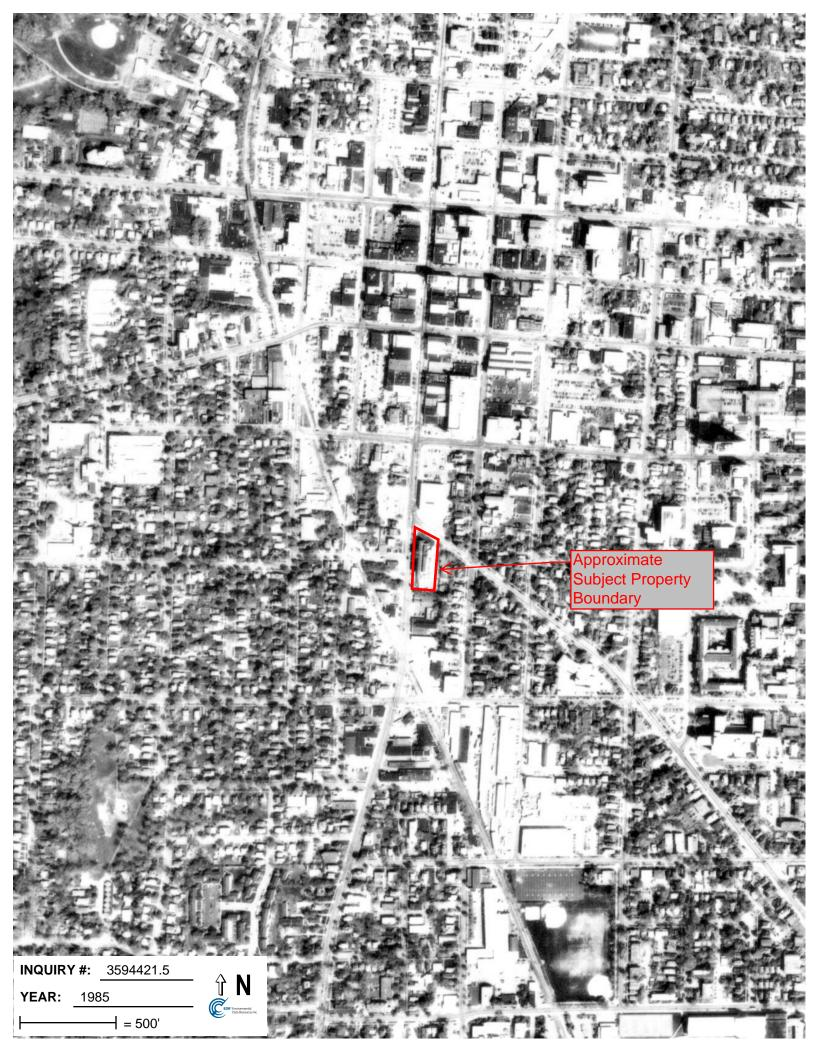


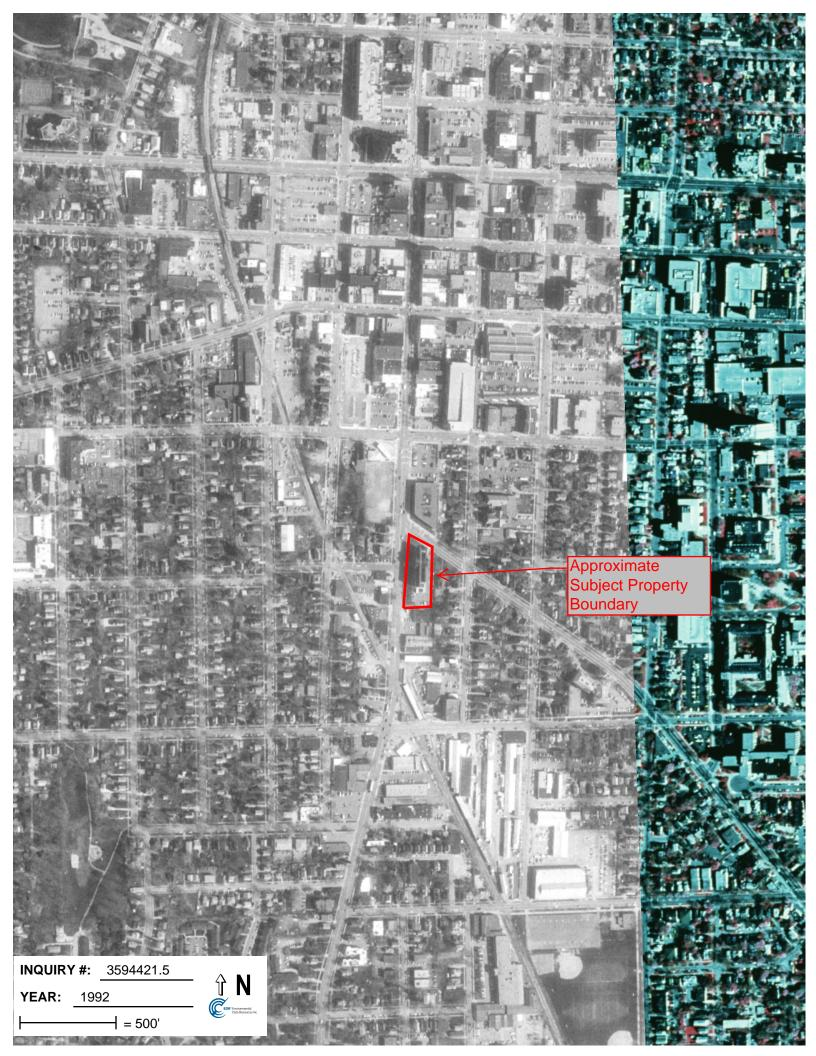






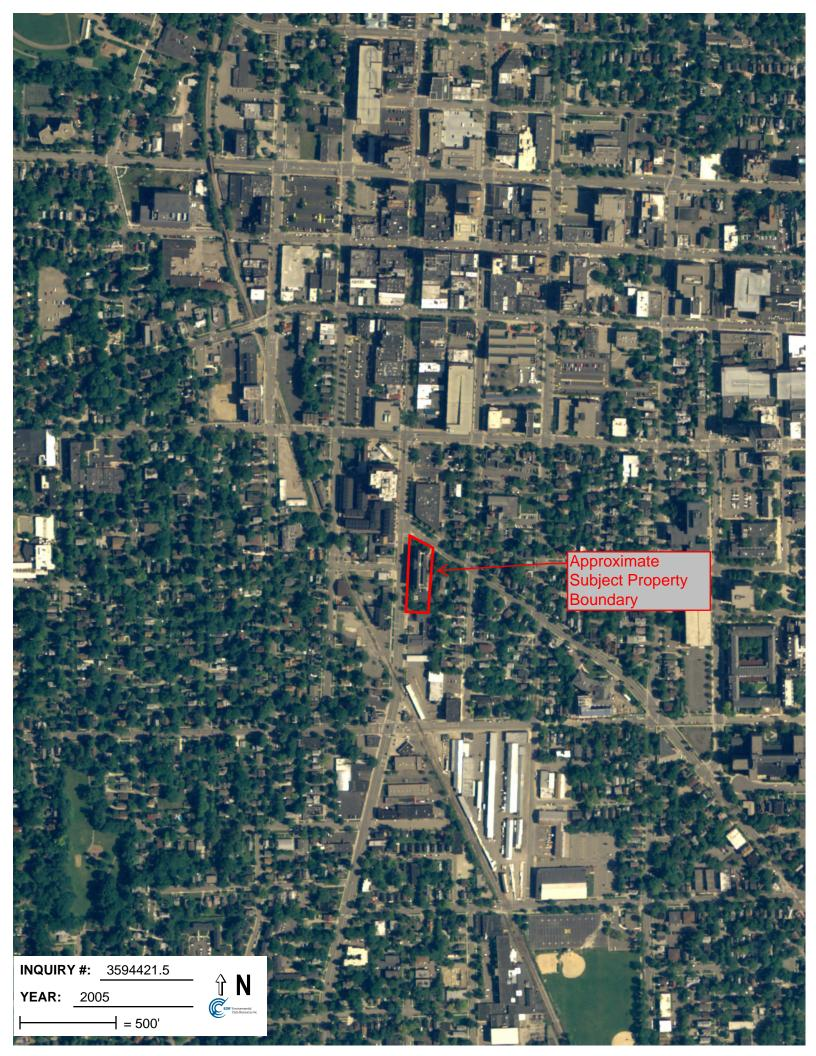




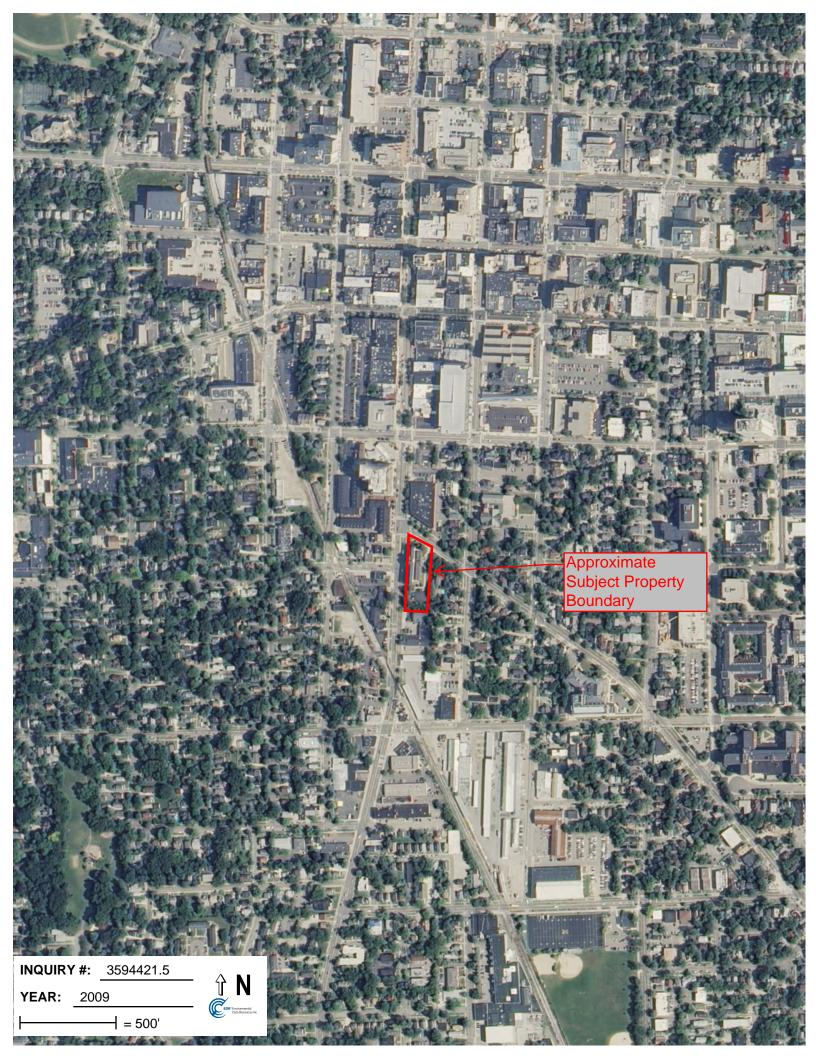


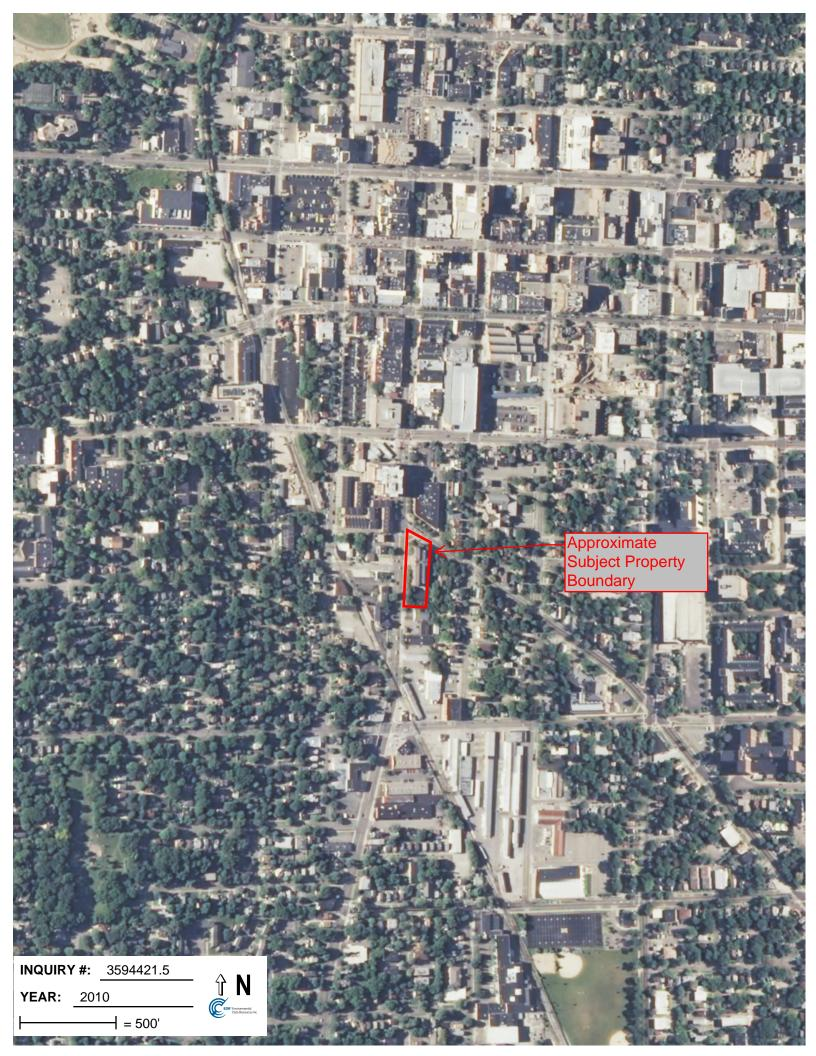


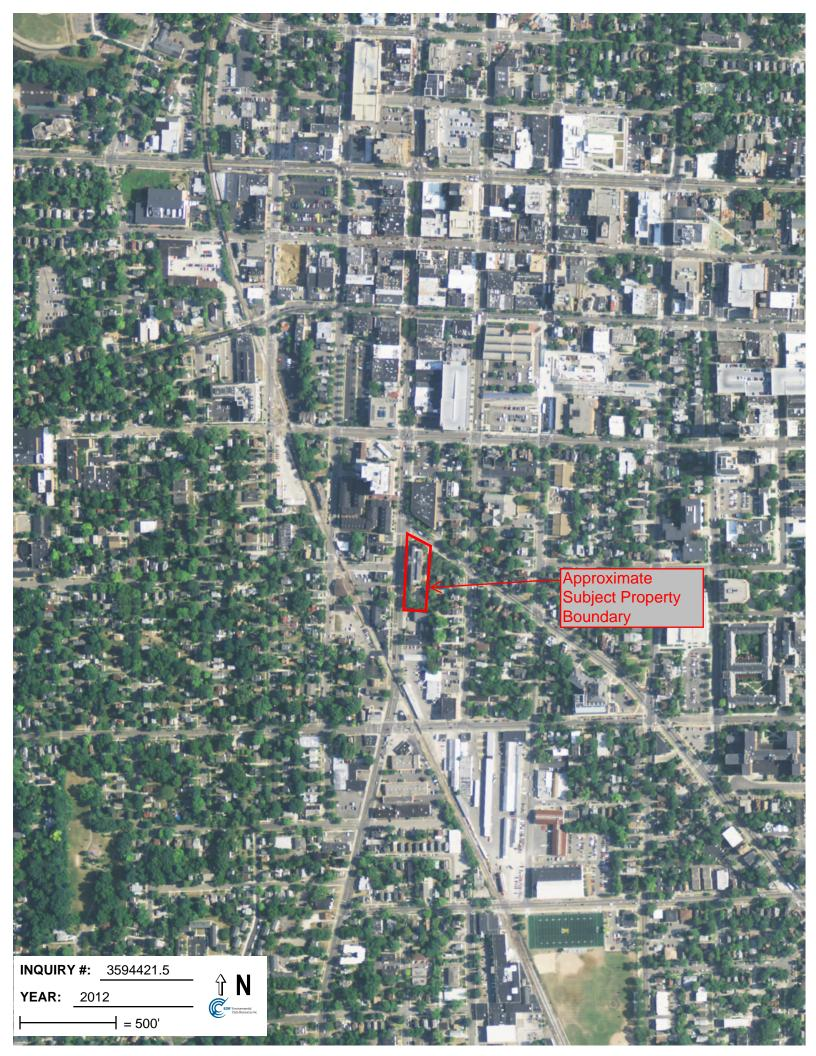












Baker Commons

106 Packard Ann Arbor, MI 48104

Inquiry Number: 3594421.3 May 01, 2013

Certified Sanborn® Map Report



440 Wheelers Farms Road Milford, CT 06461 800.352.0050 www.edrnet.com

Certified Sanborn® Map Report

Site Name: **Client Name: Baker Commons** 106 Packard PO Box 1172 Ann Arbor, MI 48104

EDR Inquiry # 3594421.3 Contact: Penny M. Dwoinen

Environmental Resources Union Lake, MI 48387

DR[®] Environmental Data Resources Inc

Sanborn® Library search results Certification # DAE3-4193-864E

The Sanborn Library LLC Since 1866™

5/01/13

The complete Sanborn Library collection has been searched by EDR, and fire insurance maps covering the target property location provided by Environmental Resources Group, Inc. were identified for the years listed below. The certified Sanborn Library search results in this report can be authenticated by visiting www.edrnet.com/sanborn and entering the certification number. Only Environmental Data Resources Inc. (EDR) is authorized to grant rights for commercial reproduction of maps by Sanborn Library LLC, the copyright holder for the collection.

Certified Sanborn Results:

Site Name:	Baker Commons
Address:	106 Packard
City, State, Zip:	Ann Arbor, MI 48104
Cross Street:	
P.O. #	1125.001
Project:	1125.001
Certification #	DAE3-4193-864E

Mans Provided

Maps Provided:	The Sanborn Library includes more than 1.2 million
1972	Sanborn fire insurance maps, which track historical property usage in approximately 12,000 American
1948	cities and towns. Collections searched:
1931	
1925	Library of Congress
1916	University Publications of America
1908	EDR Private Collection

Limited Permission To Make Copies

Environmental Resources Group, Inc. (the client) is permitted to make up to THREE photocopies of this Sanborn Map transmittal and each fire insurance map accompanying this report solely for the limited use of its customer. No one other than the client is authorized to make copies. Upon request made directly to an EDR Account Executive, the client may be permitted to make a limited number of additional photocopies. This permission is conditioned upon compliance by the client, its customer and their agents with EDR's copyright policy; a copy of which is available upon request.

Disclaimer - Copyright and Trademark notice

This Report contains certain information obtained from a variety of public and other sources reasonably available to Environmental Data Resources, Inc. It cannot be concluded from this Report that coverage information for the target and surrounding properties does not exist from other sources. NO WARRANTY EXPRESSED OR IMPLIED, IS MADE WHATSOEVER IN CONNECTION WITH THIS REPORT. ENVIRONMENTAL DATA RESOURCES, INC. SPECIFICALLY DISCLAIMS THE MAKING OF ANY SUCH WARRANTIES, INCLUDING WITHOUT LIMITATION, MERCHANTABILITY OR FITNESS FOR A PARTICULAR USE OR PURPOSE. ALL RISK IS ASSUMED BY THE USER. IN NO EVENT SHALL ENVIRONMENTAL DATA RESOURCES, INC. BE LIABLE TO ANYONE, WHETHER ARISING OUT OF ERRORS OR OMISSIONS, NEGLIGENCE, ACCIDENT OR ANY OTHER CAUSE, FOR ANY LOSS OF DAMAGE, INCLUDING, WITHOUT LIMITATION, SPECIAL, INCIDENTAL CONSEQUENTIAL, OR EXEMPLARY DAMAGES. ANY LIABILITY ON THE PART OF ENVIRONMENTAL DATA RESOURCES, INC. IS STRICTLY LIMITED TO A REFUND OF THE AMOUNT PAID FOR THIS REPORT. Purchaser accepts this Report "AS IS". Any analyses, estimates, ratings, environmental risk levels or risk codes provided in this Report are provided for illustrative purposes only, and are not intended to provide, nor should they be interpreted as providing any facts regarding, or prediction or forecast of, any environmental risk for any property. Only a Phase I Environmental Site Assessment performed by an environmental professional can provide information regarding the environmental risk for any property. Additionally, the information provided in this Report is not to be construed as legal advice.

Copyright 2013 by Environmental Data Resources, Inc. All rights reserved. Reproduction in any media or format, in whole or in part, of any report or map of Environmental Data Resources, Inc., or its affiliates, is prohibited without prior written permission.

EDR and its logos (including Sanborn and Sanborn Map) are trademarks of Environmental Data Resources, Inc. or its affiliates. All other trademarks used herein are the property of their respective owners.

Sanborn Sheet Thumbnails

This Certified Sanborn Map Report is based upon the following Sanborn Fire Insurance map sheets.



1972 Source Sheets





Volume 1, Sheet 25



Volume 1, Sheet 25

Volume 1, Sheet 26

1931 Source Sheets





Volume 1, Sheet 26

Volume





Volume 1, Sheet 23

Volume 1, Sheet 24

Volume 1, Sheet 25



1916 Source Sheets



Volume 1, Sheet 15

Volume 1, Sheet 16

-H

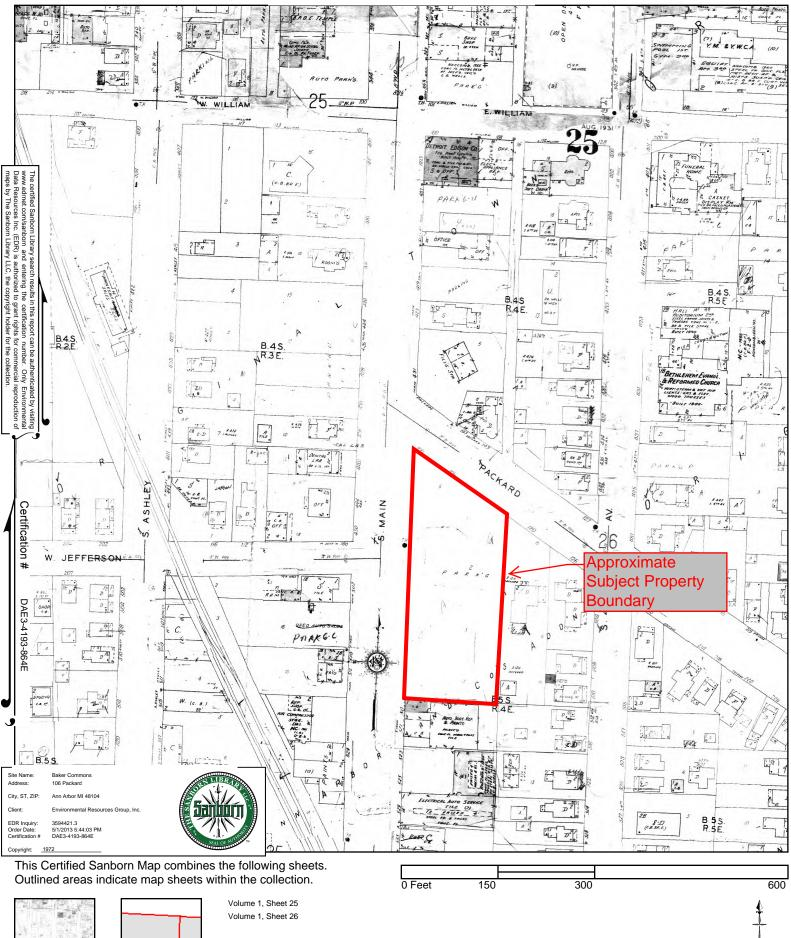
日間

1908 Source Sheets

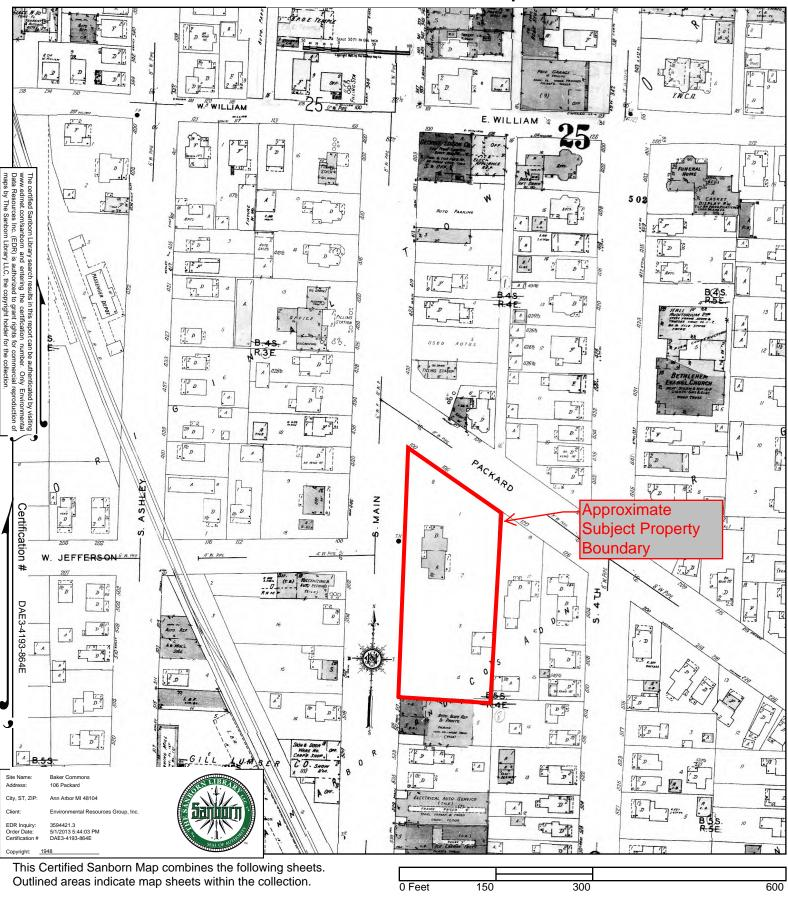


Volume 1, Sheet 13

Volume 1, Sheet 14



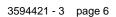
25



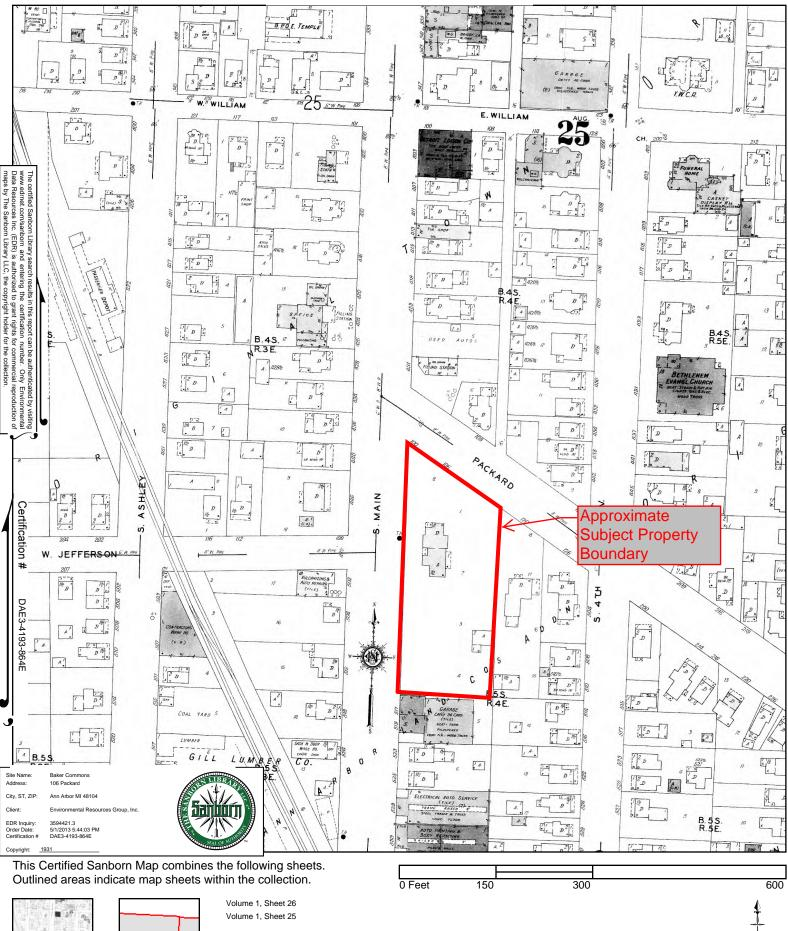


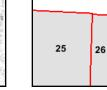




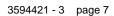


۰N

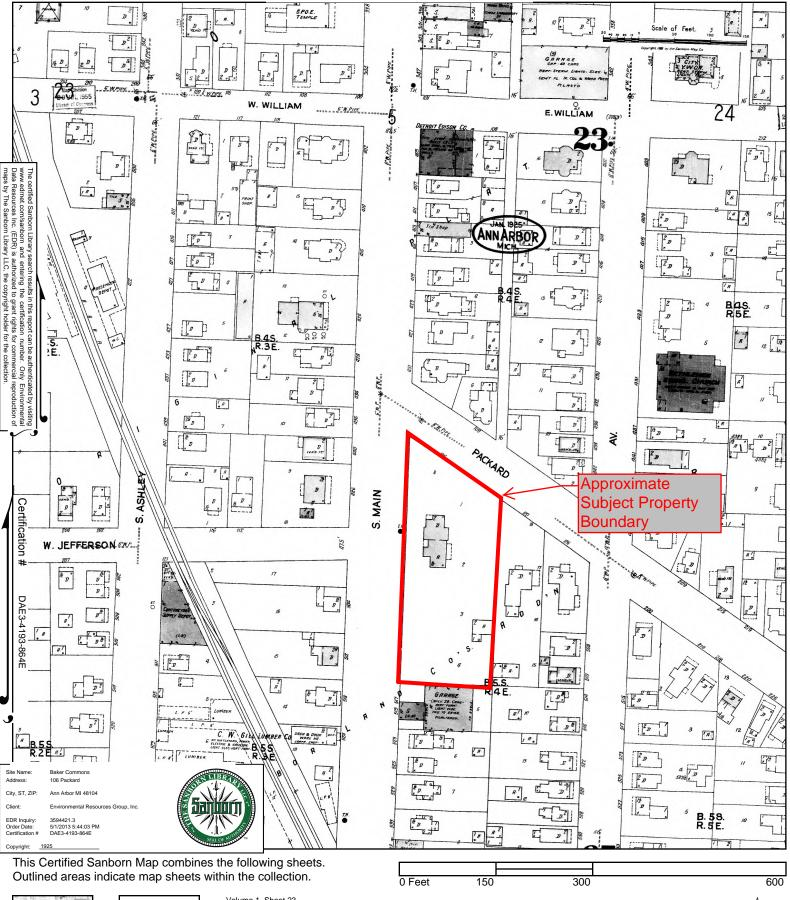








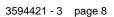
۰N









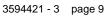




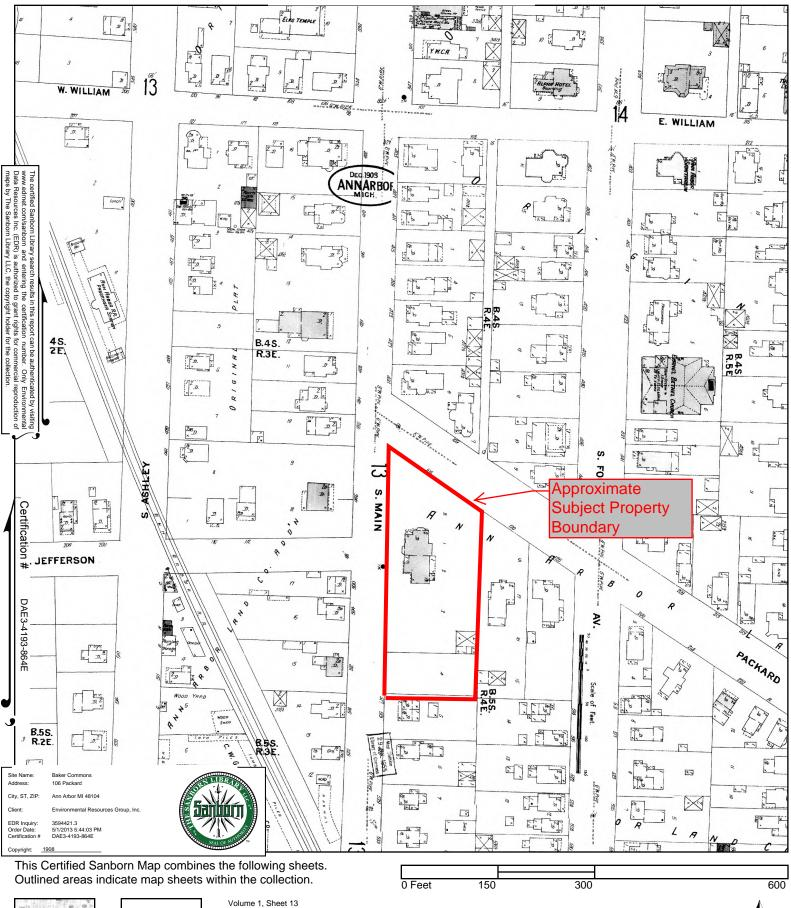


15

16



۰N







Volume 1, Sheet 14

۰N

Baker Commons

106 Packard Ann Arbor, MI 48104

Inquiry Number: 3594421.6 May 07, 2013

The EDR-City Directory Image Report



440 Wheelers Farms Road Milford, CT 06461 800.352.0050 www.edrnet.com

TABLE OF CONTENTS

SECTION

Executive Summary

Findings

City Directory Images

Thank you for your business. Please contact EDR at 1-800-352-0050 with any questions or comments.

Disclaimer - Copyright and Trademark Notice

This Report contains certain information obtained from a variety of public and other sources reasonably available to Environmental Data Resources, Inc. It cannot be concluded from this Report that coverage information for the target and surrounding properties does not exist from other sources. NO WARRANTY EXPRESSED OR IMPLIED, IS MADE WHATSOEVER IN CONNECTION WITH THIS REPORT. ENVIRONMENTAL DATA RESOURCES, INC. SPECIFICALLY DISCLAIMS THE MAKING OF ANY SUCH WARRANTIES, INCLUDING WITHOUT LIMITATION, MERCHANTABILITY OR FITNESS FOR A PARTICULAR USE OR PURPOSE. ALL RISK IS ASSUMED BY THE USER. IN NO EVENT SHALL ENVIRONMENTAL DATA RESOURCES, INC. BE LIABLE TO ANYONE, WHETHER ARISING OUT OF ERRORS OR OMISSIONS, NEGLIGENCE, ACCIDENT OR ANY OTHER CAUSE, FOR ANY LOSS OR DAMAGE, INCLUDING. WITHOUT LIMITATION, SPECIAL, INCIDENTAL, CONSEQUENTIAL, OR EXEMPLARY DAMAGES. ANY LIABILITY ON THE PART OF ENVIRONMENTAL DATA RESOURCES, INC. IS STRICTLY LIMITED TO A REFUND OF THE AMOUNT PAID FOR THIS REPORT. Purchaser accepts this Report "AS IS". Any analyses, estimates, ratings, environmental risk levels or risk codes provided in this Report are provided for illustrative purposes only, and are not intended to provide, nor should they be interpreted as providing any facts regarding, or prediction orforecast of, any environmental risk for any property. Only a Phase I Environmental Site Assessment performed by an environmental professional can provide information regarding the environmental risk for any property. Additionally, the information provided in this Report is not to be construed as legal advice.

Copyright 2013 by Environmental Data Resources, Inc. All rights reserved. Reproduction in any media or format, in whole or in part, of any report or map of Environmental Data Resources, Inc. or its affiliates is prohibited without prior written permission.

EDR and its logos (including Sanborn and Sanborn Map) are trademarks of Environmental Data Resources, Inc. or its affiliates. All other trademarks used herein are the property of their respective owners.

DESCRIPTION

Environmental Data Resources, Inc.'s (EDR) City Directory Report is a screening tool designed to assist environmental professionals in evaluating potential liability on a target property resulting from past activities. EDR's City Directory Report includes a search of available city directory data at 5 year intervals.

RESEARCH SUMMARY

The following research sources were consulted in the preparation of this report. A check mark indicates where information was identified in the source and provided in this report.

<u>Year</u>	Target Street	Cross Street	<u>Source</u>
2012	\checkmark	\checkmark	Polk's City Directory
2007	\checkmark	\checkmark	Polk's City Directory
2003	\checkmark	\checkmark	Polk's City Directory
2000	\checkmark	\checkmark	Polk's City Directory
1996	\checkmark	\checkmark	Polk's City Directory
1993	\checkmark	\checkmark	Polk's City Directory
1988	\checkmark	\checkmark	Polk's City Directory
1984	\checkmark	\checkmark	Polk's City Directory
1979	\checkmark	\checkmark	Polk's City Directory
1974	\checkmark	\checkmark	Polk's City Directory
1969	\checkmark	\checkmark	Polk's City Directory
1964	\checkmark	\checkmark	Polk's City Directory
1960	\checkmark	\checkmark	Polk's City Directory
1955	\checkmark	\checkmark	Polk's City Directory
1949	\checkmark	\checkmark	Polk's City Directory
1945	\checkmark	\checkmark	Polk's City Directory
1939	\checkmark	\checkmark	Polk's City Directory
1934	\checkmark	\checkmark	Polk's City Directory
1928	\checkmark	\checkmark	Polk's City Directory
1923	\checkmark	\checkmark	Polk's City Directory
1918	\checkmark	\checkmark	Polk's City Directory
1913	\checkmark	\checkmark	Polk's City Directory
1907	\checkmark	\checkmark	Polk's City Directory
1902	\checkmark	$\overline{\mathbf{A}}$	Polk's City Directory

RECORD SOURCES

EDR is licensed to reproduce certain City Directory works by the copyright holders of those works. The purchaser of this EDR City Directory Report may include it in report(s) delivered to a customer. Reproduction of City Directories without permission of the publisher or licensed vendor may be a violation of copyright.

FINDINGS

TARGET PROPERTY STREET

106 Packard Ann Arbor, MI 48104

<u>Year</u>	<u>CD Image</u>	<u>Source</u>
Packard S	<u>treet</u>	
2012	pg A1	Polk's City Directory
2007	pg A2	Polk's City Directory
2003	pg A3	Polk's City Directory
2003	pg A4	Polk's City Directory
2000	pg A5	Polk's City Directory
1996	pg A6	Polk's City Directory
1996	pg A7	Polk's City Directory
1993	pg A8	Polk's City Directory
1993	pg A9	Polk's City Directory
1988	pg A10	Polk's City Directory
1988	pg A11	Polk's City Directory
1984	pg A12	Polk's City Directory
1979	pg A13	Polk's City Directory
1979	pg A14	Polk's City Directory
1974	pg A15	Polk's City Directory
1974	pg A16	Polk's City Directory
1969	pg A17	Polk's City Directory
1964	pg A18	Polk's City Directory
1964	pg A19	Polk's City Directory
1960	pg A20	Polk's City Directory
1960	pg A21	Polk's City Directory
1955	pg A22	Polk's City Directory
1949	pg A23	Polk's City Directory
1945	pg A24	Polk's City Directory
1939	pg A25	Polk's City Directory
1934	pg A26	Polk's City Directory
1928	pg A27	Polk's City Directory
1923	pg A28	Polk's City Directory
1918	pg A29	Polk's City Directory
1913	pg A30	Polk's City Directory

FINDINGS

<u>Year</u>	<u>CD Image</u>	<u>Source</u>
1907	pg A31	Polk's City Directory
1902	pg A32	Polk's City Directory
1902	pg A33	Polk's City Directory

FINDINGS

<u>Source</u>

CROSS STREETS

<u>CD Image</u>

<u>Year</u>

South Ma	ain Street	
2012	pg. A34	Polk's City Directory
2007	pg. A35	Polk's City Directory
2007	pg. A36	Polk's City Directory
2003	pg. A37	Polk's City Directory
2000	pg. A38	Polk's City Directory
1996	pg. A39	Polk's City Directory
1993	pg. A40	Polk's City Directory
1988	pg. A41	Polk's City Directory
1984	pg. A42	Polk's City Directory
1984	pg. A43	Polk's City Directory
1979	pg. A44	Polk's City Directory
1974	pg. A45	Polk's City Directory
1969	pg. A46	Polk's City Directory
1964	pg. A47	Polk's City Directory
1964	pg. A48	Polk's City Directory
1960	pg. A49	Polk's City Directory
1955	pg. A50	Polk's City Directory
1955	pg. A51	Polk's City Directory
1949	pg. A52	Polk's City Directory
1945	pg. A53	Polk's City Directory
1939	pg. A54	Polk's City Directory
1934	pg. A55	Polk's City Directory
1928	pg. A56	Polk's City Directory
1928	pg. A57	Polk's City Directory
1923	pg. A58	Polk's City Directory
1918	pg. A59	Polk's City Directory
1913	pg. A60	Polk's City Directory
1907	pg. A61	Polk's City Directory
1902	pg. A62	Polk's City Directory
1902	pg. A63	Polk's City Directory

City Directory Images

Target Street ✓ Cross Street

<u>Source</u>

Polk's City Directory

Packard Street

-

-	ACKARD ST (ANN ARBOR)-FROM 899	
	MCKINLEY AVE SOUTHEAST	
•	ZIP CODE 48104 CAR-RT C090 106 BAKER COMMONS NUTRITION	-
	SITE government offices-county -/	
	@734-994-2902 Dennis Judah ✓ ③734-585-5783	
	Dennis Judah ✓ ③734-585-5783 ❹ Dotson Kalisha ✓734-213-7014 ❹ Douglas Jim ✓734-662-5496	
	101 Debord Ronald 🖌 6	
	102 Allard Roger L 6	
	109 Nee William D ✓ 4 110 Lachance Charles W ✓ 12	
	111 Harris Dale R @ 21 113 @ Hofstatter Karl E	1
	201 Gala Sandra J / 13	
		1
	208 Miller Carolyn D 4 209 Finch Aaron D 2	
	210 Moore David W 20	
	213 Robinson William M Jr ✓ 4 214 Fisher Sandra L ✓ 12	
	303 Moran Marilyn M ✓ 6 734-761-1616	
	304 Thomas Oscar R ✓ 4 	
	305 Cales David V @ 8	
	306 Moss Cynthia L ✓ 13 307 Palazzolo Joseph III ✓ @ 8	
	734-997-9163	
	308 Saunders Julius E ✓ ④ 	
	309 Collinson Barbara M € 310 Olsztyn Jeffrey K ✓ 5	
	312 Jones Curtis 2 313 Thomas Nehemiah A 24	
	402 Wilson George B ✓ 30 403 Jones Cornelius @ 7	
	404 Franklin Todd J / @ [10]	
)		
Ļ	400 Comman 201734-769-8224 407 Pierce Raymond ✔ @ 2	
	408 Scharbat Janice L 18	
L	410 Wolowitz Michael H ✓ 17 411 Tyson Larry W ✓ 9	
ì		
	412 Phillips Josephine V ✓ @ 37 	
8	412 Phillips Jo E734-222-9724 414 Vanloon Kirk W 13	
)	501 Lowe David H ✓ 12	
3	502 Small Dale P @ 4	
	503 Alhumaikani Ahmed 7 507 Singer Thomas D ✓ 28	
	508 Cummings Michael L 16	
2	513 Noel Jack R / 34	
5		
)		
	126 Weiss Jeff ✓ 20734-741-8233 5 @ Lister John ✓	
)	+ S 4TH AVE INTERSECTS 200 Hulyk Taylor K 2	
1	209 Anthony Jill A / 4	
	Stephenson David A ✓ @ 4 214 @ Szabo Amanda	
)	215 FLOYD BYRON C OD optometrists od ✔@734-663-2425	1
\$	216 @ Braddock Erin 🗸	
	Dehaan Cassidy ✓ 2	
1	217 - 220 No Current Listing (3 Hses) 221 Delamontaigne Alison ✓ 2	
1	226 @ Wurtzel Donald (1901)	
	1 Gold Hannah C ✓ 3 1 @ Perla Alicia ✓	
2	2 Cashin David B	
0	3 @ Ford Jessica M ✓ 228 @ Kloian J E ✓ ▲ (1939)	
0	+ S 5TH AVE INTERSECTS + S 5TH AVE CONTINUES	
	305 Kaplan Stephen P ✓ 14 (1901)	
6	Lewandowski Naomi J [2] 306 No Current Listing	
0	307 @ Zardus Brian ✓ 3 Connelly Priscilla A ✓ 2	
	and a second	
-	Credit Deports on line and other I	D

Target Street

Cross Street

Source

Polk's City Directory

Packard Street

2007
 KARD RD Cont'd
 PACIAL

 MICHAEL MCCORMICK ATTY AT
 214 @ Brod Andrew M

 LAW atomeys
734-434-3354

 Wheeler David W ③
 Wheeler David W ③

 Bitchie Clyde ②
734-971-7737

 Serbia Victoria C ⑨
 215 Floyd Byron C ②

 SERBIA VICTORIA C MD
 od

 Serbia Surgeons
 216 @ Doenitz Halle K
 PACKARD ST Cont'd PACKARD RD Cont'd 221 No Current Listing + PACKARD ST INTERSECTS
 S
 221 NO CUITERI LINERY

 HOUSEHOLDS 35
 226 Artifes Stephen J@

 228 Kelley Peter J & Cathania J T@

 244 Crider Corix K@

 1
 + S STH AVE INTERSECTS
 BUSINESSES 59 PACKARD ST (ANN ARBOR)-FROM 899 MCKINLEY AVE SOUTHEAST + S MAIN ST CONTINUES + S 5TH AVE CONTINUES 305 - 306 No Current Listing (2 Hses) 307 1 Notowidiedo Sarah W 6 Smars / Commozs
 STA 247 C321
 STA 247 C32
 STA 247 C321
 STA 247 C32
 STA 247
 • 7IP CODE 48104 CAR-RT C021 336 5 ❹ Segura Xavier A 520 Espinoza Jacob D 2 1C Ingram Alayne D 7 12
 Sharma Naalti
 Source S 411 Tyson Larry W 4
 Soft Singer Thomas D 23
 Soft 1124
 Soft 1 0 Mercer Emily P

 507 Singer Thomas D 23
 B Φ David Jeanny L
 B Φ David Jeanny L

 508 Cummings Michael L (11)
 528 101 Φ Magnesen Robert T
 528 101 Φ Magnesen Robert T

 509 Smith Christina O S
 302 Φ Tavakkoli Anna
 527 No Current Listing

 511 Kirkland Mary F 10
 532 Φ Koziol Margaret
 ...734-998-1089
 513 Noel Jack R 29 514 Krug Kenneth J 15 120 Van Curler Charlotte & Donald E 29 535 Clement Ryan K 6 2 Grimala George M 19 546 COTTAGE INN PIZZA pizza 549 Stapleton Jaye M 3 200 Alawi Zaki J S ⊕ Klotzek Danielle 209 ⊕ Orringer Julie E734-913-0963 Stapleton Alicia A

15 @ Wang John M734-998-1850 15 @ John M734-998-1850 16 @ Moon William J

3594421.6 Page: A2

	Target Street ✓	<u>Cross Street</u> -	Source Polk's City Directory	
	Pac	kard Street	2003	
MCKINL + S MAN • ZIP CC 106 @ H LOV	EY AVE SO N ST CONT DE 48104 C	NUES AR-RT C02	525 Control Mark	

Target Street ✓

Source

Polk's City Directory

Packard Street

-

a Street
A HOMEOWN
PACKARD ST Cont'd Rogers Ernie 13734-747-87
2 Hill Jerry 3
101 Finley Deboreh I
102 Campbell Lawrence 5734-669-82 108 Ardner Gretchen 6
109 Not Verified
110 Lachance Charles W 2734-327-59 111 - 114 Not Verified (4 Apts)
201 Gala Sandra J 4
202 Tulloch Jon A 5
205 Not Verified
207 Rasch Madelyn S 16734-761 (c. 208 - 209 Not Verified (2 Apts)
210 Pethoud Eric R 2
211 Rideout Richard T 20734-668-80 212 Clark Christie L 13
213 George Lisa A 3
301 Not Verified
302 Smith Christina O 7
303 - 305 Not Verified (2 Ants)
306 Moss Cynthia L 3
308 Johnson Viola H 15734-994-10
309 Richardson Steve J 5734-327-90 310 Berry Burrell Jr 12734-761-87
311 Not Verified
312 Pepper Jessica C 3734-741-00 312 Pepper David W734-741-003
314 Sheridan Dorothy J 5734-668-9 401 Gillespie Joseph D 4734-994-5
402 Wilson George B 20
403 - 404 Not Verified (2 Apts) 405 Julian Thomas 7
406 - 409 Not Verified (4 Ants)
410 Woldwitz Michael H //734-668-2
410 Wolowitz Michael H [7]
412 Printps Jovona L
501 Lowe David H 3 502 - 504 Not Verified (3 Apts)
505 Lovely Dennis J 16
506 Not Verified 507 Patrick David B 19734 662.10
508 Not Verified
509 @ Martin Jessica I 510 Not Verified
511 Longoria Hilario 20734-665-47
512 Tarala Mary E 2 513 Not Verified
514 Krug Kenneth J 10734-663-46
20 Vancurler Donald E 🔊 • 26 @ Zemgulys Andrea
1 Monnier John D 3
4 Carroll Janell A 6
S 4TH AVE INTERSECTS
00 Not Verified 09 @ Stratton Rick
14 O Ajlouny Delores Ajlouny Aneese C
15 Floyd Byron C 18
FLOYD BYRON C OD optometrists od
16 - 219 Not Verified (3 Hses)
20 @ Basa Nathaniel
A Mat Marified (A Ante)
26 Knecht-Sigal Kirsten 6 1 - 3 Not Verified (3 Apts)
28 Kelley Catharine J 13
S 5TH AVE INTERSECTS S 5TH AVE CONTINUES
05 Kaplan Stephan S Kramer Christopher A
106 Not Verified
06 Not Venfied 07 Cherrin Scott B E 20 Logie Hannah
C Lukow Hobyn
1 Not Verified 2 Ø Nichols Susanah
3 Not Verified
4 Gelabert Maria A 11 5 - 6 Not Verified (2 Apts)
5 - 6 Not Vernied (2 Aprs) 308 @ Herstek Michael
Mooradian V Moradian V Murphy Jillian E
308 @ Herstek Michael
1 - 6 Not Verified (5 Apts)
1 - 6 Not Vernied (5 40+3) 7 Ruthven Hugh E III @ 309 Wagner Jeff @
314 @ Ambridge Lindsay J
2 Gin June L 3
3 - 4 Not Verified (2 Apts)
@ Taubitz Enn A
1 - 3 Not Verified (3 Apts)
4 Good The back & [7]
@ Gonzales-Haiya Amoreena 724.222
© Howell Sheldon
Meyers Jamie
Get Mat

Target StreetCross Street ✓

<u>Source</u>

Polk's City Directory

Packard Street

-

64300 Aktro Kahleen 332-4216 310 Berry Bruce D., 761-37 90 Bates Gamm, 652-637 653-453 91 B. B. Checker W. 3. Apple Aktronomy J. 4. 1995-421 653-453 90 Depart Theoder J. 252-7114 665-453 90 Depart Ministry, 662-317 90 Bornin Part Will Med Departmental Med	ackard Stree	et 2000
488-S2027 Not Verlied (51 Aptis) 330 Lewis Lille (B	OXFORD RD	
6300 Addition 332-4216 3310 Berry Burcel 3310 Berry Burcel 3312 Net Warfied 3312	48B-S2027 Not Verified (51	307 Not Verified 309 Lewis Lillie 19+ 994-0294
Bit Are Glann 63-2097 Construction Construction Bit Are Glabors 668-92 Bit Are Glabors 668-92 Construction 668-92 </td <td>Apts) 630@Albro Kathleen</td> <td>310 Berry Burrell B. 761-8710</td>	Apts) 630@Albro Kathleen	310 Berry Burrell B. 761-8710
Gistone Toby 665-9936 6400 Berka Theodore J. 927-1114 With Charlam V & Argents 668-9265 With Marber. 74-74-741 With Marber. 74-77-741 With Marber. 74-77-74 With Marber. 669-9265 With Stampel Luke P 669-9265 <t< td=""><td>WBates Glenn</td><td>312 Not Verified</td></t<>	WBates Glenn	312 Not Verified
Contribution Contribution Contribution Oblemant Reth. 227-2042 Contribution Contribution Oblemant Reth. 227-2042 Contribution Contribution Contribution Oblemant Reth. 227-2042 Contribution	OStone Toby	314@Sheridan Dorothy J
Contribution Contribution Contribution Oblemant Reth. 227-2042 Contribution Contribution Oblemant Reth. 227-2042 Contribution Contribution Contribution Oblemant Reth. 227-2042 Contribution	3 663-4535 640@Berka Theodore J 827-1114	401-402 Not Verified (2 Apts)
Clowell Amber	Coner Jonathan 827-2089	406 Smith Pearl M (1) 998-4737
Workender 227-2442 With annee	@Dewill Amber	408-410 Not Verified (2 Apts)
4 @Musuluogu Sinan 996-852 706 506 Durder Douglas W Ell 7067-0000 508 Not Verfield 509 Not Verfield 7000Fair M. 213-1935 508 Not Verfield 7010Fair M. 223-2376 Witter Color J. B. 223-2376 Witter Social J. 23-2377 Witter Social J. 23-7181-0 Witter Social J. 23-7181-0 Witter Jack. (Color J. 23-7181	GJagtiani Keith	
647 2020(Lerino Andrew J +HLL ST INTERSECTS 7000(Fair M. 213-1935 000(Fair M. 213-1935 000(Fair M. 223-9375 001(Fair M. 223-9375 001(Fair M. 223-9375 0	4@Musulluoglu Sinan 996-8526	506 Dunder Douglas W [5]
1000Fair M. 213-193 211 213-273-283 211 214 2006 223-273-283 2010 214 2010 214 2010 214 2010 214 2010 214 2010 214 2010 214 2010 214 2010 214 2010 214 2010 214 2010 214 2010 214 2010 214 2010 214 2010 214 2010 214 215 214 216 214 217 214 216 214 217 214 216 214 217 214 217 214 217 214 217 214 217 214 217 214<	7@Greenley Luke P 647 202@Lehto Andrew J	508 Not Verified
Oklemptor Dan. 332-373 Utier Coin J B. 322-37496 Otherson Actew. 523-015 Otherson Actew. 523-015 Otherson Actew. 757-35 Otherson Braditoria. 757-36 Otherson Braditoria. 767-37 Otherson Braditoria. 663-121 Otherson Braditoria. <		511 Longoria Hilario (2)+
Weiterison Andrew. 213-277 Witching Standard 213-278 Witching Standard 213-27 Witching Standard 223-9455 Weiterison Andrew. 623-9455 Witching Standard 220-054 Weiterison Bractord 622-054 Weiterison Andrew. 623-9455 Witerison Andrew. 623-9455 Weiterison Andrew. 623-9455 Weiterison Andr	ØKlemptner Dan 332-3373 Littler Colin J [2] 327-9498	514 Krug James L 12+ 665-7795
0Poch Erk N	OMcCabe Jason 623-9015 OPeterson Andrew 213-2779	514 Krug Kenneth J 665-7795
assns 761-312 ØUgen Jon 622-9456 ØUgen Jon 622-9456 ØUgen Braderd 622-9656 ØVersinsky Tod 666-813 ØWeiss Janlei 622-9656 ØVersinsky Tod 666-813 ØWeiss Janlei 622-9666 ØVersinsky Tod 666-813 ØVersinsky Tod 666-813 ØVersinsky Tod 666-813 ØVersinsky Tod 662-823 ØVersinsky Tod 662-823 ØVersinsky Tod 662-823 ØVersinsky Tod 663-823 ØVersinsky Tod 663-824	OPoch Erik N	125@Welchans Rosharon O 623-2703
	assns 761-3127	126 Carroll Janelle A [2] 769-8547
	707@Bequillard Alfredo 827-1854	
Warmsky Todd 668-1311 97-84 Wikolost Mathew		@Weiss Jeff 741-8233
1E-148 Not Verified (3 Apts) 2000/Metra Aruna 623-2014 QH-oller Mathwe 827-1919 QSomos Neal. 669-263 QH-oller Mathwe 923-1919 QH-oller Mathwe 923-1919 QSomos Neal 92-191 QSomos Neal. 669-262 QSomos Neal 92-191 QH-oller Mathwe 923-273 QSomos Neal 663-2632 QH-oller Mathwe 923-273 QSomos Neal 92-191 QSomos Neal 92-273 QSomos Neal 92-274 QSomos Neal 92-274	@Kaminsky Todd 668-1311	913-9141
1E-148 Not Verified (3 Apts) 221 250 Griff Marina 227-121 00 Not Zek Christopher 227-114 00 Not Verified 23-027 00 Timm Craig 663-212 01 Not Verified 23-027 03 C0Mangona Geraid S 00 Not Verified 00 Pather Vera J 28 + 6 22-00% Kubersky Erica 69-62 01 Not Verified 23-273 00 Not Verified 623-273 00 Schafer Tod 623-273 00 Not Verified 623-273 01 Not Verified 23-273 00 Not Verified 623-273 01 Not Verified 24-183 623-273 01 Not Verified 22-17 Not Verified 22-17 02 Not Verified 22-17 Not Verified 22-17 02 Not Verified 22-17 00 Not Verified 22-17 02 Not Verified 22-17 00 Not Verified 22-17	Weiss Daniel	+S 4TH AVE INTERSECTS
WNedziek Christopher Waritas 995-32 Wilsoure Ham 623-902 653-24 Wilsoure Lack 623-902 701 Lukas Scott P (1) 663-20 201 Lukas Scott P (2) 303 Not Verlied 663-1219 303 Not Verlied 663-1219 663-1219 303 Wangona Geraid S 663-1219 664-89 90 Rotzenkick Timothy 623-273 664-89 Wilsong Dan 623-273 664-89 ØSchafer Todd 623-273 674-965 ØStarkweather Jaac 623-623 676-616 ØStarkweather Jaac 623-624	1E-148 Not Verified (3 Apts) 725@Griffin John R	@Somers Neal 669-2631
WNedziek Christopher Waritas 995-32 Wilsoure Ham 623-902 653-24 Wilsoure Lack 623-902 701 Lukas Scott P (1) 663-20 201 Lukas Scott P (2) 303 Not Verlied 663-1219 303 Not Verlied 663-1219 663-1219 303 Wangona Geraid S 663-1219 664-89 90 Rotzenkick Timothy 623-273 664-89 Wilsong Dan 623-273 664-89 ØSchafer Todd 623-273 674-965 ØStarkweather Jaac 623-623 676-616 ØStarkweather Jaac 623-624	@Heller Matthew 827-1919 @Longo Thomas 663-5073	1-2 Not Verified (2 Apts) 209@Vinter Jessica D 741-0062
		Vinter Natty
OTIME Craig. 669-492 OWOLFM Jack. 663-1219 301 Not Verified 663-1219 3020@Mangona Geraid S 600-Palmer Vera J BJ+ 6 3020@Mangona Geraid S 600-Palmer Vera J BJ+ 6 ORosenbaum Henry 623-2730 ORosenbaum Henry 623-2733 OSchafer Todd. 623-2737 OSchafer Todd. 623-2737 OSchafer Todd. 622-5648 B200 Not Verlied 623-2737 Otros Rayma Marke. 622-5648 B200 Not Verlied 623-2637 OWother Hark. 622-5648 B200 Not Verlied 623-2637 OWother Hark. 622-5648 B200 Not Verlied 623-424 OCosta Stephen.	ØNguyen Ha 623-9483	
301 Not Verified 663-1219 302@Mangona Gerald S 962-464 302@Mangona Gerald S 977 @Prosenbaum Henry 623-2728 971-24 Nat Hitled (2 Apts) @Singer Aaron 623-2723 211-24 Nat Hitled (2 Apts) @Singer Aaron 623-2723 211-24 Nat Hitled (2 Apts) @Singer Aaron 623-2723 211-24 Nat Hitled (2 Apts) @Singer Aaron 623-2723 28 Not Verified @Singer Aaron 623-2728 28 Not Verified @Sondyrass Jeremy 623-2728 28 Not Verified @Sondyrass Jeremy 623-2728 28 Not Verified @Othauptman Jeffrey L 4 200ancak R L 662-6248 @Data Minim 2B+ 4 662-5488 @Data Minim 2B+ 4 326-9174 @Othauge Steven 213-186 @Othauge Steven 213-186 @Othauge Steven 213-181 @Othauge Steven 213-192 @Wang Steven 213-192 @Wang Steven 232-951 @Othauge Steven 997-955 @Wang Steven 232-951 @Othauge Steven 997-955 @Wang Steven 232-951 </td <td>@Timm Craig 669-2832</td> <td>216@Bowen Gabriel J 997-0603 217@Leahy Richard J ▲ 668-4854 219 Not Verified</td>	@Timm Craig 669-2832	216@Bowen Gabriel J 997-0603 217@Leahy Richard J ▲ 668-4854 219 Not Verified
301 Not Verified 663-1219 302@Mangona Gerald S 962-464 302@Mangona Gerald S 977 @Prosenbaum Henry 623-2728 971-24 Nat Hitled (2 Apts) @Singer Aaron 623-2723 211-24 Nat Hitled (2 Apts) @Singer Aaron 623-2723 211-24 Nat Hitled (2 Apts) @Singer Aaron 623-2723 211-24 Nat Hitled (2 Apts) @Singer Aaron 623-2723 28 Not Verified @Singer Aaron 623-2728 28 Not Verified @Sondyrass Jeremy 623-2728 28 Not Verified @Sondyrass Jeremy 623-2728 28 Not Verified @Othauptman Jeffrey L 4 200ancak R L 662-6248 @Data Minim 2B+ 4 662-5488 @Data Minim 2B+ 4 326-9174 @Othauge Steven 213-186 @Othauge Steven 213-186 @Othauge Steven 213-181 @Othauge Steven 213-192 @Wang Steven 213-192 @Wang Steven 232-951 @Othauge Steven 997-955 @Wang Steven 232-951 @Othauge Steven 997-955 @Wang Steven 232-951 </td <td>201 Lukas Scott P 3</td> <td>220@Kkubersky Erica 669-8936</td>	201 Lukas Scott P 3	220@Kkubersky Erica 669-8936
302@Mangona Geraid S 800 Palmer Vera J (B)+ 900 Palmer Vera J (B)+ 900 Start Vera J (B)+		
	302@Mangona Gerald S	@Wenzel Tanja 332-1937
Winger Aaron 623 2733 Othoga Yourger Chauyang. 095 72 Bindo Not Verified (Apts) 30 Not Verified 30 Not Verified B05 ACACIA FRATERNITY civic 30 Not Verified 30 Not Verified B05 ACACIA FRATERNITY civic 30 Not Verified 23 Not Verified B06 Not Verified 4 Apts) 30 Not Verified 23 Not Verified B06 Not Verified 4 Apts) 30 Not Verified 23 Not Verified B07 Not Verified 4 Apts) 30 Not Verified 23 Not Verified B08 Not Verified 327 Portice QUancas R L	ORosenbaum Henry 623-2730 OSebates Todd Scalare Control	221 Not Verified
a 130 Not Verified 3 Not Verified B05 ACACIA FRATERINY Civic Social assns. 747.965 b05 ACACIA FRATERINY Civic 2-17. Not Verified (4 Apts) 55 Not Verified 200 Not Verified 623-10 B05 ACACIA FRATERINY Civic 2-17. Not Verified (4 Apts) 662-5468 50 Not Verified 200 Darczak R L	OSinger Aaron 623-2733	226@Enciso A E
Bockal assns //4/-992 305 Not Verified 623-10 OB-14 Jurnary Jeffrey L & 20 Not Verified 205 Not Verified 623-10 OB-14 Verified 623-10 OB/Starkweather J. 623-10 623-10 OB-14 Verified 623-102 OB/Starkweather J. 623-102 623-102 OB-14 Verified 625-668 OFfechtner David G. 622-06 OB/Starkweather J. 623-102 OW-14 Verified 327-017 OW thenry. 327-017 OW thenry. 327-017 OW thenry. 327-017 OW-14 Verified 623-868 OFfechtner Sara	Snodgrass Jeremy 623-2732	3 Not Verified
2.17 Not Verified 3060Niece Pyan. 623-24 2.10 Evans William J (2)+ 625-568 3070Burrdett Bill. 623-24 2.00 Fiz Mike 327.9702 QDanzak R L 662-568 2.00 Fiz Mike 327.9702 QWitherell Sara. 682-568 2.00 Fiz Mike 327.9702 QWitherell Sara. 682-568 2.00 Fiz Mike 327.9702 QWitherell Sara. 682-568 QUara Mich. 623-610 GBOAL 623-610 QUara Mike. 327.9702 QWitherell Sara. 682-668 QWara Mike. 221.7 Not Verified (2 Apts) 327.9502 QEInhorn Eric. 769-101 BUSINESSES 4 HOUSEHOLDS 189 27.7 Not Verified (2 Apts) 32090McPherson Melissa. 653-8824 QUara Mark Satoru. 663-8824 QUhanson Viola 941-191 32-955 QUara Mark Satoru. 623-682 QPrais Satoru. 623-682 QMark Kanes Apel 662-6052 QPrais Satoru. 623-682 QPrais Satoru. 623-682 QHearack Satoru. 665-6682 QPrais Satoru. 663-6682 QDoanin Carol J	8-130 Not Verified (4 Apts) 805 ACACIA FRATERNITY civic	228 Not Verified +S 5TH AVE INTERSECTS
810 Evans William J (B): 4 662-5468 Evans Adye B 662-5468 Evans Adye B 662-5468 Off-Conten David G. 622-069 Off-Conten David G. 622-069 Off-Conten Carlow Alter Scheman 682-6468 Off-Conten Carlow Alter Scheman 682-6468 Off-Conten Carlow Alter Scheman 682-6489 Off-Conten Carlow Alter Scheman 682-6489 Off-Conten Carlow Alter Scheman 789-113 PACKARD ST (ANN ARBOR)- FROM AST SMIN ST SOUTHEAST 271 NOt Verified (2 Apts) Off-Conten Carlow Alter Scheman 927-2953 Off-Conten Scheman 927-2953	@Hauptman Jeffrey L	306@Neice Ryan 623-1053
010 Evants William J. 324* 6 662-668 Example Memory 662-668 200 Fir. Mike Are B. 662-668 2010 Fir. Mike Are B. 662-668 Quartic Mark Are B. 662-668 Quartic Mark Are B. 662-667 Quartic Mark Are B. 662-6688 Quartic Mare B. 662-66882 <tr< td=""><td>2-17 Not Verified (4 Apts) 809 Not Verified</td><td>OStarkweather J 623-2452 307@Burdett Bill 623-2212</td></tr<>	2-17 Not Verified (4 Apts) 809 Not Verified	OStarkweather J 623-2452 307@Burdett Bill 623-2212
Wito Henry 327-017 Wito Ben		ØDanczak R L
	820@Fu Mike	OResendez Richard, 327-1277 OWitherell Sara 668-2632
Wixing Steven 213-158 2-12 Rot Verfield (5 Apts) 749-13 + WASHTENAW AVE INTERSECTS 749-13 DISINESSES 4 HOUSENCLOS 189 PACKARD ST (ANN ARBOR)- FROM 37 S MAIN ST SOUTHEAST 27 Not Verfied (2 Apts) SOUTHEAST 27 Not Verfied (2 Apts) OCarouthers Mainda 327-955 Quarouthers Mainda 327-957 Quarouthers Mainda 327-957 Quarouthers Mainda 327-957 Quarouthers Mainda 322-95 Quarouthers Mainda 322-95 Quarouthers Angelo 682-8824 Quarouthers Angelo 682-4632 QMerates Angelo 682-4632 QMerates Angelo 682-4632 QMerates Angelo 682-4632 QMeratic David B 682-6682 QPartick David B 682-6682 QPartick David B 682-6682 QPartick David B 683-4632 QPartick David B 682-6682 QPartick David B 682-6882 QPartick David B 682-6882 QPartick David B 683-4832	@Tong Ben	4@Costinew Alexis A
2-12 Not Verfied (5 Apts) Diarper Mark C	@Wang Steven	308@Alling S
BUSINESSES 4 HOUSEHOLDS 189 PACKARD ST (ANN ARBOR)- FROM A37 S MAIN ST SOUTHEAST 27. Not Verified (2 Apts) 270 Not Verified (2 Apts) 309@McFherson Melissa	2-12 Not Verified (5 Apts) +WASHTENAW AVE INTERSECTS	@Harper Mark C 327-1057
FROM 437 S MAIN ST SOUTHEAST @Thurner Jonaffer		2-7 Not Verified (2 Apts)
Dio Contraction Open and the second se		Thurner Jennifer 913-5378
OCarouthers Mainda OCarouthers Mainda OCarouthers Mainda Turgeon Catherins M OCross Lynne 997-725 Olachos Stephen 990-283 OLdinson Viola 994-109 Olutionson Viola 994-109 Okinoson Viola 994-109 Othewile William W 996-164 Othewile William W 996-164 OParick David B 662-1030 OParick David B 662-1030 OParick David B 662-1030 OParick David B 662-1030 OParick David B 665-6182 OParick Madeyn S (Bi- 665-6214 OTuloch Jon 7761-6021 091-525 OWolowitz Michael 665-6214 OWiliam D (Bi- 662-4014 <td></td> <td>@Hayasaka Satoru 623-9948</td>		@Hayasaka Satoru 623-9948
Ocaroutiners Maintoa 0Cross Lynne 663-8682 0Dionson Viola 994-1254 0Luionson Viola 994-1264 0Luisons Viola 994-1264 0Lovely Dennis 662-6650 0Mesor Kometh 663-4652 0Mesor Kometh 662-6650 0Mesor Kometh 665-6882 0Perry Otte R. 761-6735 0Dominguez Renata 622-969 0Pristication M 12 300-3234 0Dominguez Renata 622-969 0Pristication Steve 327-901 0Dominguez Renata 622-969 0Pristication Steve 327-901 0Dictore Magnit Caroly I2 665-6214 0Violicon Iris 622-4967 0Distant Heath 913-544 0Violowenar Richard 665-6214 0Violowenar Richard 665-6214 0Violicon Magrit Carolyn I2 106 Normon.		@Naik Sarita S
OUrcess Lynne 997-7257 OUrcess Stepten 993-72457 OUrcess Stepten 993-72457 OUrcess Stepten 994-1024 OUrcess Argelo 662-6050 OKrettes Angelo 662-6050 OMAcess Cynthia L. 327-1040 Othewell Laura 761-1673 OPerasition Stream 906-1040 ONewell Laura 761-1673 OPerarick David B. 665-6882 OPerarick David B. 665-6814 ODominguez Renata 622-983 OPerarick David B. 665-6214 OTulicoh Jon 761-6732 OTreutsch H. 665-6214 OTulicoh Jon 761-6742 OTulicoh Jon 761-6742 OWolowitz Michael. 665-6214 OTulicoh Jon 761-6742 OWolowitz Michael 665-6214 OWolowitz Michael. 665-6214		Turgeon Catherine M 332-9596
Outbinson Vibal 994-1091 Outbinson Vibal 994-1091 Outbinson Vibal 994-1091 Outbinson Vibal 994-1091 Otherson Vibal 994-1091 Otherson Vibal 994-1091 Otherson Vibal 994-1091 Otherson Vibal 914-497 Otherson Vibal 914-497 Otherson Vibal 914-497 Otherson Vibal 227-104 Otherson Vibal 227-104 Otherson Vibal 227-104 Otherson Vibal 227-104 Otherson Vibal 665-6824 Otherson Vibal 90-682-6138 Otherson Vibal 665-6824 Otherson Vibal 665-6214 Other Vibal Magrift C	@Jacobs Stephen 930-2843	1 Not Verified
Whereits Angelo 692-6027 Wegron Robert. 622-6027 Whereits Angelo 692-6027 Whereits Angelo 622-6027 Whats Cynthia L. 327-1068 Write Millar 227-84 Whereit Bura 761-6627 2320Amin Carol J. 300-2580 Whereit Bura 761-6627 2320Amin Carol J. 300-2580 Whereit Bura 761-6627 2320Amin Carol J. 300-2580 Whereit Bura 761-6627 200hingra Racha. 22-07 Wildeout Richard. 668-6810 Wildeout Richard. 669-093 Wildeout Richard. 668-6810 Wildeout Richard. 629-090 Wildeout Richard. 668-6810 Wildeout Richard. 622-071 Wildeout Richard. 668-6810 Wildeout Richard. 629-090 Wildeout Richard. 668-6210 Wildeout Richard. 629-090 Wildeout Richard. 668-6210 Wildeout Richard. 629-090 Wildeout Richard. 668-6210 Wildeout Richard. 629-090 Wildeout Richard. 668-6214 Wildeout Richard. 6	Diobason Viola 004.1001	30Hohman Amy K 3150Greimel Tim 214-9888
Whoss Cyntina L 327-1008 @Yte Julia	ØKentes Angelo 662-6037 ØKrug Kenneth	ONegron Robert 622-9971
Whoss Cyntina L 327-1008 @Yte Julia	@Lovely Dennis 662-0650 @Mayo K 013-4407	@Ruderman Seth 214-9888
Parks Elizabeth M 22 665-6882 00 Dominguz Renta 522-983 00 Parkick David B662-1038 00 Dominguz Renta 522-983 00 Dominguz Renta 522-983 00 Parkick David B662-1038 00 Dominguz Renta 522-983 00 Dominguz Renta 522-983 00 Parkick David B662-1038 00 Dominguz Renta 522-983 00 Dominguz Renta 522-983 00 Parkick David B662-1038 00 Dominguz Renta 522-983 00 Dominguz Renta 522-983 00 Picies Parkington Rest 100 Parkington Parkington Rest 100 Parkington	OMoss Cynthia L 327-1008	@Yeh Julia 213-1387
Parks Elizabeth M 22 665-6882 00 Dominguz Renta 522-983 00 Parkick David B662-1038 00 Dominguz Renta 522-983 00 Dominguz Renta 522-983 00 Parkick David B662-1038 00 Dominguz Renta 522-983 00 Dominguz Renta 522-983 00 Parkick David B662-1038 00 Dominguz Renta 522-983 00 Dominguz Renta 522-983 00 Parkick David B662-1038 00 Dominguz Renta 522-983 00 Dominguz Renta 522-983 00 Picies Parkick David Schwensar Filchard 00 Lee Rebeckal622-07 00 Lee Rebeckal622-07 00 Teutsch H665-6214 00 Stahl Heath	ONewell Laura	1-3 Not Verified (2 Apts) 323@Amin Carol J 930-2328
OPFatrick David B 662-1036 OPFatrick David B 663-4031 OPFatrick David B 665-6214 OPTeutsch H 665-6214 OPTulloch Jon 761-6621 OWiolowitz Michael 665-8214 OWiolowitz Michael 663-8431 OWiolowitz Michael 665-8214 OWiolowitz Michael	Parks Elizabeth M L	ODominguez Renata 622-9824
Wilchardson Steve. 327-901 Ølce Rebekah	@Patrick David B 662-1038 @Perry Ottie R 761-8735	ØGehringer Jeffrey 213-6743 ØJohnson Iris
Wildeouf Hichard	Quigley James 930-9589 Richardson Steve 327-9014	Whan Saban 2 009-0920
QTeutsch H	@Rideout Richard 668-8910	@McClemens Brian 327-9656
Williams Maxine		
Working Michael	@Tulloch Jon 761-6921	ØSun Su
101 Vandagriff Carolyn (2) 6 Paige Kathryn L (3) 108 Mein Barbara J (2) 994-5254 761-11 109 Nee William D (2)- 994-5254 761-11 205 Not Verified 905 S0 761-613 209@Askew Larry O 761-663 302@Darbino 332-37 214 Washington Maurice (3) 484-6943 764-614 214 Washington Essie O Washington Essie O 781-614 214 Washington Essie O Washington Lessie	WWOIOWILZ MICHAEL 005-2252	3-5 Not Verified (2 Apts)
	101 Vandagriff Carolyn [2] 108 Klein Barbara J [2]	6 Paige Kathryn L 3
207 Rasch Madelyn S I⊒+ 14-16 Not Verfied (3 Apts) 209@Askew Larry O 32-37. 214 Washington Maurice I⊒ Weshington Maurice I⊒ 214 Washington Essle Q Washington Essle Q 302@Mapie Jeffrey B 13-3 Not Verfied (3 Apts)		8 Not Verified
214 Washington Murice [J] 214 Washington Esis Q 302@Mapie Jeffrey B 214 Washington Esis Q 302@Mapie Jeffrey B	205 Not Verified 207 Basch Madelyn S III	100 Trombing Craig B
214 Washington Murice [J] 214 Washington Esis Q 302@Mapie Jeffrey B 214 Washington Esis Q 302@Mapie Jeffrey B		331@Barr Shannon
214 Washington Maurice [] 484-6943 214 Washington Essie Q 302@Mapie Jeffrey B 1-3 Not Verified (3 Apts)	210-213 Not Verified (2 Apts)	
484-6943 OSoranno Leslie	214 Washington Maurice 3	@Hayes Amy 327-4058
302@Maple Jeffrey B 1-3 Not Verified (3 Apts)	214 Washington Essie Q	@Katzan Rebecca 623-9490 @Soranno Loslin 000 1700
40Katzman Rebecca A	302@Maple Jeffrey B	1-3 Not Verified (3 Apts)
306 Petiet Adrian (2)+ 5 Not Verified 5761-6860 333@Brackett Nathaniel S 930-18	306 Petiet Adrian 12+	4@Katzman Rebecca A 5 Not Verified
761-6860 333@Brackett Nathaniel S 930-18		333@Brackett Nathaniel S 930-1813

Target Street Cross Street ✓ -	Source Polk's City Directory
Packard Street	1996
PACKARD ST (A)	48104
106 Berry Burrell	761-8710
Bostic Theoph	668-1487
Carouthers Malinda	
	663-8824
Cummings Michael	663-2628
Gallagher Kathleen	668-8067
Goldsmith Joelena.	994-6523
A REAL PROPERTY OF A READ PROPERTY OF A REAL PROPER	

Target Street ✓ Cross Street

Source Polk's City Directory

Packard Street

-

1996

PACKARD ST	cont'd
Address	Zip+4 CarrRte Phone
Hendricks C	769-5207 994-1091
Johnson Viola Johnston W J	663-3610
Kentes Angelo	662-6037
Kirk James	665-7795
Lewis Lillie	994-0294 665-4702
Lovely Dennis	662-0650
Mitchell H W	668-2439
Moessner Petra Mulson H A	913-5296
Newell Laura	668-8340 761-1672
Pantelides C	662-8540
Parks E M	665-6882
Parrish Lorraine Patrick David B	994-1007 662-1038
Perkins Tommie	662-5998
Perry Ottie R	761-8735
Petiet Adrian	769-5097
Rasch Madelyn Rideout Richard	761-6643 668-8910
Seres Michael	769-7472
Sheppard Carvel	995-3115
Smith Pearl M	998-4737
Stevenson Richard Strange M	663-3693 747-6767
Thomas Arrilla	994-4034
Walker Sandra	741-0186
Williams Maxine	663-8431
126 Hwang Edward Kremer lan	-2330 C021 668-7805 -2330 C021 994-4241
Niemi Wendy	-2330 C021 994-4241
Thompson Michael	-2330 C021 741-8064
Weiss Jeff	-2330 C021 741-8233
200 Thompson Frank	-2332 C021 913-8601
IV 209 Unverzagt C R	-2332 C021 913-8601 -2300 C021 995-5710
214 Cannell Susan	-2332 C021 741-0588
Fischhoff Marty	-2332 C021 741-0588
215 BYRON C FLOYD	-2300 C021 663-2425
216 Arcure Matthew	-2332 C021 213-5226
217 Hughson Charles.	-2300 C021 994-6134
219 Fixler Jeff	-2300 C021 913-4368
220 Fornes Alison	-2332 C021 994-0794
Fornes Julia Garza Amanda	-2332 C021 994-0794 -2332 C021 994-0794
Schwartz J	
221 Berent Alison	-2300 C021 663-0390
226 Berg Eric	-2332 C021 995-5076 -2332 C021 996-8728
Messmer J S	-2332 C021 668-1468
305 Ross R	-2909 C021 761-2178
306 Seder Elizabeth	-2910 C021 213-2340
307 Baleczak Kristi	-2942 C021 213-0801 -2942 C021 913-4952
Katada Yuri Pellerito S	-2042 C021 930-1653
Warner Julie	-2942 C021 913-5503
Williams Lisa	-2942 C021 665-9068
308 Blough Marcus E.	-2929 C021 913-2026 -2929 C021 930-6959
Einarson M Kelly Linda	-2020 CO21 006-0503
Milmon India C	2020 0021 013-2026
Poczik John	-2929 C021 913-4486 -2929 C021 913-4486 -2929 C021 994-0546
Reddy Suma	-2929 C021 994-0546
Stewart Lean	-2929 C021 300-9209
Korienek James	
Donnellan Paul Jishi Reem	-2930 C021 996-8450 -2930 C021 994-1428
Schwadron Nathan	
315 Beller Lindsay	-2941 C021 761-5918
Kerecman Kimberly	
	-2941 C021 913-4656 -2941 C021 930-6922
Larson E A Vancamp Jason	-2941 C021 930-6922 -2941 C021 761-6728
Yeh Julia	-2941 C021 213-2590
Yeh Julia	-2941 C021 213-2722
323 Dresner Michael E	-2990 C021 996-5797
Friesen Kimberly	-2990 C021 747-9638 -2990 C021 994-5635
Gordon Andrew S. Hodits Jennifer C	-2990 C021 994-5635 -2990 C021 913-4785
Hogan Kevin	-2990 C021 665-7995
Napolitano Daniel /	•
	-2990 C021 747-6518
Newhouse H	
Parker Jill Rodriguez M	-2990 C021 995-3819 -2990 C021 665-5302
331 Bahr Adam	
Barger James	-2939 C021 769-2631
Lemire Genevieve .	-2939 C021 663-7976

3594421.6 Page: A7



Target Street ✓

Cross Street

Source

Polk's City Directory

Packa

-

kard Street	1993
401 Not Verified	
402 Sebree O Helen 2 663-0436 403 Miller S 2	
404 Jessye Eva A 5 662-2339 405 Jones Rick 2	
405 Jones Rick (2) 406-407 Not Verified (2 Apts) 408 Dorn Bettyann (5) 662-3952	
408 Dorn Bettyann 5 662-3952 409 Kentes Angelo C 5 662-6037	
410 Not Verified	24
413 Vacant 414 Duncan Henry 9+	
501 Johnson William 2 502 Morgan Robt 5	
503 Bostic Theophilus 5 669,1497	
504 Makendonski Alex 5 505 Not Verified 506 Lavery Robt E 9+ 662-6596	
506 Lavery Robt E 9+ 662-6596	
507 Patrick David (5) 662-1038 508 Duchene M (2) 994-5884 509 Perry Ottie R (5) 761-8735 510 Rudolph M (9)+	
510 Rudolph M 9+	
511 Longoria Larry 9+ 665-4702 512 Parks Eliz M 9+ 665-6882	
513 Kirk James L 4 514 Burke G 2	
120 Van Curler Lotti 9	
126 STUDT HOUSING • S 4TH AV INTERSECTS	
214 Not Verified	
215 FLOYD BYRON C optom 663-2425 216 STUDT HOUSING	
217 Buckmaster James D 2 ★Makled David 665-3507	
219 STUDT HOUSING 220 STUDT HOUSING	
220 STUDT HOUSING 2220★Hershman William 994-9247	
221 STUDT HOUSING	
226★Johnson Fred 663-0517 228 Vacant	
• S 5TH INTERSECTS 305 Ross R E 2 761-2178	
306 Stallard David W 2 662-2782	
★Litzenberger Brian W 998-1876 307 STUDT HOUSING	
★Kim Robert 665-3551 1★Haga Sheri L 741-8072	
★Vesbit Eric 761-5562	
MIDWEST MORTGAGE 662-1900 *Hooks Andrew 663-7932	
309 STUDT HOUSING 6 Knapp L 2	
6 Neilson J	
308★Kelly B L 761-2732 314 Apartments	
1 Cayo Melisa F 2 2 Keller E 2 665-7537	1.1
3★Keller Philip S 769-2451	
4 Not Verified 315 STUDT HOUSING	
4 Conrad Thos 2 996-8629	
★Hardenburg L M 665-0962 ★Lieberman Laura B 955-9320	
★Rodriguez Daniel 663-3859 323 Apartments	
STUDT HOUSING 662-4446 #Erickson Cynthia 769-2179	
★Leiter Jacqueline	
 ★Rodriguez M 665-5302 ★Starr Greg 662-9102 	
*Thiry David 663-5762	DV.
330 UNIVERSITY OF MICHIGAN PERI BUILDING 764-1590	rt r
U OF M HUMAN PERFORMANCE CENTER 764-0192	
331 STUDT HOUSING	1.2
333 Apartments 1 Deploeys Wooter 2 747-8374	1
2 Not Verified 3 Ferrell Geo D 9+ 663-1230	
4 Not Verified 6★Chang Christine 761-1062	
206 Martin Melanie 995-3014	
206 Le Duc Amy 995-3014 335 Not Verified	
335 Not Verified City Hanover Square 7 Not Verified	
• S DIVISION INTERSECTS	
• E MADISON INTERSECTS 406 STUDT HOUSING	
★Kreta Jason 769-5805	
Mc Daniels Chad 769-5805 420 STUDT HOUSING	
420 STUDT HOUSING ★Walsh D 769-3528 422 STUDT HOUSING	
426 STUDT HOUSING	15.00

<u>Target</u>	Street

Cross Street Packard Street 1988 8 PACKARD ST -FROM 425 S MAIN SOUTHEAST ZIP CODE 48104 106 Baker Commons 996-8242 101 Goldsmith Joelena 994-6523 102 Stamp Walter 996-8242 103 Bailey Chas F 796-2287 108#Stevenson Richd 663-3693 109★Fly Wm 110 Miller Douglas 111 Jacobs Jessie 112 Mitchell Bertha 665-3081 113 Dilmar Lucy 662-3861 114 Sheppard Carvel 995-3115 201*Carouthers Malinda 663-8824 202★Pantelides C 203★Parrish Wm C 205 Ling Margt 668-6818 207*Rasch Madelyn 761-6643 208 Lewis Lilly 994-0294 209 Mulson Helen A 668-8340 210*Ross Bessie 662-4871 211 Rideout Richd 668-8910 212 Davis L 213★Cotton B 214**★**Brown C 301 Wilson Adeall 663-9421 302 Vacant 303 Bridges Durant 668-1354 304 Mansour Victor 305#Strange Margt 747-6767 306 Petiet Adrian 769-5097 307 Hendricks Cynthia 769-5207 308 Thomas Sally 662-7581 309★Murray Amy 310 Krichevsky Gavrill 665-8220 311**★**Ford D 312#Willams Maxine 663-8431 313#Jones L 314 Parker D 401 Vacant 402 Seebree Helen 665-4358

403 Berrey Harvey G 663-7723 404 Jessye Eva 662-2339 405*Jones Richd A 662-1868 406 Turner Mavis 994-0422 407 Ott Tom 662-0172 408*Dorn Betty 662-3952 409*Kentes Angelo 662-6037 410 Groomes Annette 995-9687 411 Vacant 412*Laroe Mary 769-7427



-

<u>Source</u> Polk's City Directory

Packard Street 1988

PACKARD ST-Contd
413*Ransey Lee H 996-4558
414 Duncan Henry
501 Vacant
502#Morgan J
503 Bostic Theophilus 668-1487
504★Makendonski T
505 Lovely Dennis 662-0550
506 Laverly Robt
507 Patrick David 662-1038
508 Vacant
509★Perry Otti 761-3595
510 Rudolph M
511 Longoria Hilario 665-4702
512 Parks Eliz M 665-6882
513*Phillips Wm W 665-6359
514 Vacant
120 Van Curler Donald E
126 Studt Housing
200 Packard House Apts
Studt Housing (200-09)
S 4TH AV INTERSECTS
Packard House Apartments
215 Floyd Byron C optom 663-2425
216 Studt Housing (216-26)
228 No Return
S 5TH INTERSECTS
305★Ross Richd E 306★Conrad Paul
307 Studt Housing (307-09)
314 Apartments
1 Grannis Mark A 995-1247
2*Turner V
3 Taylor Sylvia L
4 Vacant
315 Studt Housing
323 Apartments
1 Rodriguez M 668-5302
2 Berger Oleg
3 Mc Carthy John 761-4126
4 Burdgick Mark S 662-7614
5 Park Yoonsin 668-8190
6★Wesley T 7 Weiler Katie 996-4393
i wener Ratie 350-4555
8 Salifoglou Thanos S 994-6136
9★Masters Elaine 10 Grunawalt Robt 995-1772
11 Hartson M T 747-8390
12 Pyle Gary 662-3286
13 Gaspar Steven 747-8697
14 Farber L
15 Hadiikyriacou Anastasios I 995-8704
16 Chumley Mark 747-8368
330 U Of M Perry Building
U Of M Human Performance Center
764-0192
1 Studt Housing
333 Apartments
1 De Britto Ann M 769-4572
2★Reynolds Thos G
3 Ferrell Geo D 663-1230
4*Overmyer Kirk

Target Street ✓

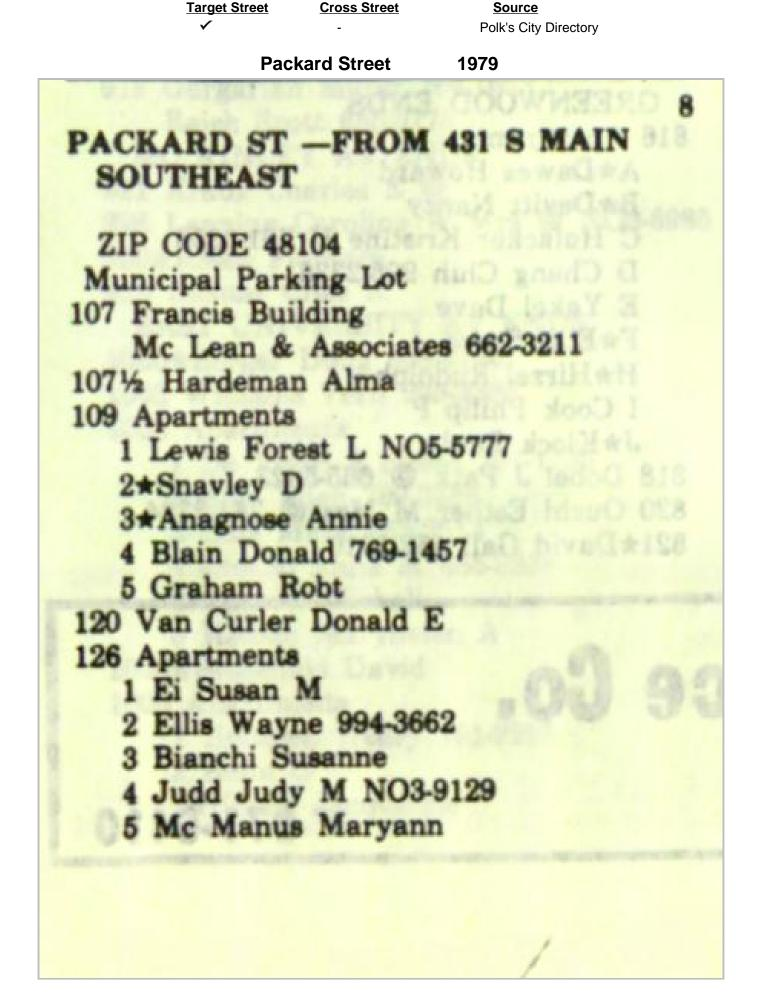
Cross Street

<u>Source</u> Polk's City Directory

Packard Street

-

Packard Street	1984
	104
0	000 American
PACKARD ST -FROM 425 S MAIN	220 Apartments 1*Bonneau Paulette M 662-6055
SOUTHEAST	2 Forester M
	3*Beller Jas L 995-7243
ZIP CODE 48104	221*Sheintoch Kenneth
106 Baker Commons 996-8242	226 Apartments
101 Goldsmith Joelena 994-6523 102 Wilson Edw 996-8242	1 Warner Elvira © 662-0342
102 Wilson Edw 550-0242 103 Bailey Chas	2 Christianson P 3 O'Keefe
108*Brenen Rose	228 No Return
109 Missler Lucille	S 5TH AV INTERSECTS
110 Miller Douglas	305 Ross Mary
111 Jacobs Jessie	306★Flynn Ann B
112 Brown Ben 996-0147	307 Apartments
113*Dilmar Lucy	1*Grant K
114 Sheppard Carvel 995-3115 201*Carouthers Malinda	2★Heffner Wm W 3★Tai Chang-Sheng 662-7149
202*Pantelides Margt	4+Womack Harold
203 Goldsmith Bennie 994-0477	5*Constan Torriava
205 Ling Margt 668-6818	6*Tworek Jos A 994-6136
207 Wixom Mary	308 Apartments
208 Lewis Lilly 994-0294	1 Gagnon
209 Mulson Helen	2 Voorheis G
210 Whitchurch Frank 662-8909	4★Finkel Eliz A 761-9084
211+Williams May	5*Ettinger M 6*Gonzales T
212★Wiley Richd 213★Walignt Fred	7 Hoag James 994-1490
214 Harper Mary 662-2777	309 Apartments
301 Wilson Adeall 663-9421	1 Cowherd Douglas M 662-0419
302 Jacob Viola	2*Green Kurt M 761-9636
303 Bridges Durant	314 Apartments
304 Mansour Victor	1 Vickerman John
305 Hansen Paul 662-4619	2*Gibson Scott M 995-8689
306 Grant Mae	3 Schwarz Roger M 761-5609 4 Abramis David J 769-0191
307 Hendricks Cynthia 769-5207 308 Thomas Sally 662-7581	315 Apartments
309 Bigham Musedora 662-6193	1*Edelstein Karin 761-1914
310 Krichevsky Gavill 665-8220	2 Elsoffer Andrew B 994-5725
311 Ford James	3*Evans Valerie A 662-8477
312 Williams Maxine 663-8431	4*Schnell Paul A
313 Duckering Lorena 662-7305	323 Apartments
314 Martinovich Nina	1*Lee Jas K 995-1384
401 Vacant	2*Schwartz Carla R 663-9850
402*Seebree Helen 665-4358 403 Berrey Harvey G 663-7723	3 Nranion 4★Liddell Cath A
404 Vinson John 761-3231	5 Vacant
405 Jackson Vicky 665-4026	6*Jo Chun Y 994-6528
406 Turner Mavis 994-0422	7*Solomon Danl I 662-4878
407 Ott Tom 662-0172	8*Salifoglou Athanasios 994-6136
408 Vacant	9*Phull Gautam D 665-6326
409★Kentes Angelo	10★Mast Lisa Ann
410★Groomes Addie 411 Merwin Dorothy 663-6761	11*Cahill L 12 Vacant
412 Barr Helen 663-4559	13*Dipple Annette L 668-6763
413 Griffin Mary	14 Hadjikyriacou Anastasio
414 Duncan Henry	15*Sufi Akkas T
501 Smith Eleanor 761-2766	16*Logan Dominique D
502 Reynolds Jewel 662-0139	330 U Of M Perry Building
503 Thomas Tom 662-9674 504 Buckles Elsie 668-4097	U Of M Human Performance Center 764-0192
505 Lovely Dennis 662-0550	
506 Laverly Robt	331 Apartments 1★Chaput Jas T 761-1283
507*Patrick David	2*Fakhri Ahmed
508*Barnes Kath	3*Azer Chas R
509*Robinson Marguerite	4*Dobler Curtis 663-8677
510 Rudolph Vlasta M	5*Sams Jas K 996-0239
511 Longoria Hilario 665-4702	333 Apartments
512 Parks Betty M 665-6884	1*De Britto Ann M 769-4572
513*Moran Margt 514 Kosmiski Dorothy 995-1062	2*Brohl Gerald G 769-0412 3 Ferrell Geo D 663-1230
120 Van Curler Donald E	4 Phipps Polly A
126 Apartments	335*Tobin Kent F 668-0597
1+Vollbach Michl	HANOVER SQ (SMALL CITY PARK)
5 Strain Dale	S DIVISION INTERSECTS
S 4TH AV INTERSECTS	E MADISON INTERSECTS
200 Apartments	Allo Sun Photo (Add) Spaceb atter
1±Evans J	S DIVISION INTERSECTS
2*Hanna-Hoth Cath E 3 Murphy J Shelton 665-2272	E MADISON INTERSECTS
209*Forrest Richd A 994-9207	406 Apartments
214 Wiese Johanna M	101*Mulligan Wm P II 662-0429
215 Floyd Byron C optometrist 663-2425	102*Zuyawski Douglas J
216*Bertolini Laura J 665-6460	103*Kim Jong-Seuk 761-8435
217*Handelson Jon E	104*Kitchin Kevin
219*Smith Jody	105*Curby Jerome H



Target Street \checkmark

Cross Street

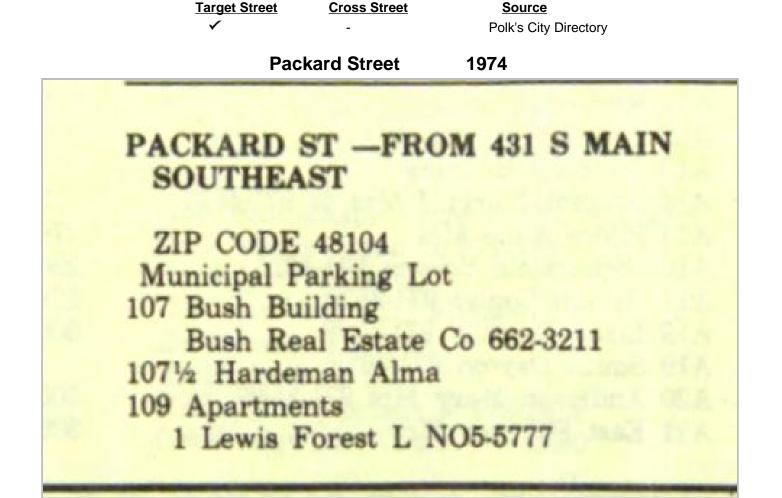
<u>Source</u>

Polk's City Directory

Packard Street

-

6 Howes C S 4TH AV INTERSECTS 2 Troisi Kathy 668-8434 3 Murphy Shelton J 665-2272 4 Gregg Gary S 663-5137 9*Olds Mike 4 Wiese Johanna M 668-8620 5 Floyd Byron C optometrist 663-2425 6*Rodigues Steve 994-0299 7*Baron Tony 663-9454 9*Prientice Paul 995-4865 0 Mavrellis Timotheos 761-0664 Eugene Dora Mrs 761-0664 1*Williams David 668-0358 6 Warner Elvira © 662-0342 *Stewart Robt Mc Cord Edw 80 OBrien Rose A © NO2-5269 S 6TH AV INTERSECTS 5*Frankel Edw 761-2178 6 No Return 7 Elsereno Apartments 1*Kaplin Benjie 2 Butler Marcia 994-3261 3*Smith Valerie 662-5372 4*Cole John 6 Losey Keith 665-5522 8 Hoag Apartments 1*Scano C 2 Vacant 5 Endres G 6 Arnold Jane 7*Vanpelt L 9*Silver Terri 665-0570 Freeman Star 994-6073 Colson David 4 Apartments 1 Ledford Gerald E Jr 662-9024 *Edwards Douglas 3*Mendelson Andrew D 4*Funk S 5 Apartments 1 Lack Jeffrey 994-9104 2*Rosenson Jane 995-1981 3 Rediess Brenda 665-4290 4*Ford Paul 768-6065 5*Marting Paul 0 U Of M Staff Parking Lot 3 Apartments 1*Law Carolyn E 662-6683 2*Lusher S 3 Apartments 1*Law Carolyn E 662-6725 16 Good Michelle 662-7224 30 U Of M (Human Performance Center) 764-0186 Center For Research On Social Organization 764-7487 Psychology Dept (U Of M) 764-9440 31 Apartments 1 Hunter Heidi 665-5012 2*Tripp Chuck 3 Apartments 1 Hunter Heidi 665-701 2*Tripp Chuck 3 Apartments 1 No Return 2*Stark Mary 996-0691 3*Clark Amos 4 Smith Bruce 761-3403 35*Meda Al 665-7371 MONROE BEGINS	kard	Street	197
S 4TH AV INTERSECTS 2 Troisi Kathy 668-8434 3 Murphy Shelton J 665-2272 4 Gregg Gary S 663-5137 9*Olds Mike 4 Wiese Johanna M 668-8620 5 Floyd Byron C optometrist 663-2425 6*Rodiguez Steve 994-0299 7*Baron Tony 663-9454 9*Prientice Paul 995-4865 10 Mavrellis Timotheos 761-0664 Eugene Dora Mrs 761-0664 11*Williams David 668-0358 6 Warner Elvira © 662-0342 *Stewart Robt Mc Cord Edw 8 O'Brien Rose A © NO2-5269 S 5TH AV INTERSECTS 5*Frankel Edw 761-2178 6 No Return 7 Elsereno Apartments 1*Kaplin Benjie 2 Butler Marcia 994-3261 3*Smith Valerie 662-5972 4*Cole John 6 Losey Keith 665-5522 8 Hoag Apartments 1*Kaplin Benjie 2 Vacant 5 Endres G 6 Armold Jane 7*Vapelt L 9*Silver Terri 665-0570 Freeman Star 994-6073 Colson David 4 Apartments 1 Ladford Gerald E Jr 662-9024 *Edwards Douglas 3*Mendelson Andrew D 4*Funk S 5 Apartments 1 Ladford Gerald E Jr 662-9024 *Edwards Douglas 3*Mendelson Andrew D 4*Funk S 5 Apartments 1 Ladford Gerald E Jr 662-9024 *Edwards Douglas 3*Mendelson Andrew D 4*Funk S 5 Apartments 1 Lack Jeffrey 994-9104 2*Rosenson Jane 995-1981 3 Rediess Brenda 665-4290 4*Ford Paul 768-6065 5*Marting Paul 0 U Of M Staff Parking Lot 3 Apartments 1*Law Carolyn E 662-6683 2*Lusher S 3*Seitz Jim 768-8414 4*Flanagan Robt 5*Wood Steve 6 Griffith Lori 663-2867 7 Vacant 8*Moriarty Pat 995-4732 9*Mill Steve 10 Vacant 11*Mierzwa Terry 12*Colenback Tim *Etz David 14*Beilke Steve 662-6725 16 Good Michelle 662-724 9 (W GM Human Performance Center) 764-0186 Center For Research On Social Organization 764-7487 Psychology Dept (U Of M) 764-9440 31 Apartments 1 Hunter Heidi 665-5012 2*Trip Chuck 3*Chawter J 4 Murphy Jean 973-2081 5*Potter Thos 662-2375 ZIP CODE 48104 33 Apartments 1 No Return 2*Stark Mary 996-0691 3*Clark Amos 4 Smith Bruce 761-3403 35*Mede Al 665-7371	6 11-1		Antonia Antonia
3 Murphy Shelton J 665-2272 4 Gregg Gary S 663-5137 9*Olda Mike 4 Wiese Johanna M 668-8620 5 Floyd Byron C optometrist 663-2425 6*Rodiguez Steve 994-0299 7*Baron Tony 663-9454 9*Prientice Paul 995-4865 0 Mavrellis Timotheos 761-0664 Eugene Dora Mrs 761-0664 1*Williams David 668-0358 6 Warner Elvira © 662-0342 *Stewart Robt Mc Cord Edw 8 O'Brien Rose A © NO2-5269 5 5TH AV INTERSECTS 5*Frankel Edw 761-2178 6 No Return 7 Elsereno Apartments 1*Kaplin Benjie 2 Butler Marcia 994-3261 3*Smith Valerie 662-5972 4*Cole John 6 Losey Keith 665-5522 8 Hoag Apartments 1*Scano C 2 Vacant 6 Arnoid Jane 7*Vanpelt L 9*Silver Terri 665-0570 Freeman Star 994-6073 Colson David 4 Apartments 1 Ledford Gerald E Jr 662-9024 *Edwards Douglas 3*Mendelson Andrew D 4*Funk S 5 Apartments 1 Zack Jeffrey 994-9104 2*Rosenson Jane 995-1981 3 Rediess Brenda 665-4290 4*Ford Paul 769-6065 5*Marting Paul 0 U Of M Staff Parking Lot 3 Apartments 1*Law Carolyn E 662-6683 2*Lusher S 3*Seitz Jim 769-8414 4*Flanagan Robt 5*Wood Steve 6 Griffith Lori 663-2867 7 Vacant 8*Moriarty Pat 995-4732 9*Mill Steve 10 Vacant 11*Mierzwa Terry 12*Colenback Tim *Etz David 14*Beilke Steve 662-6725 16 Good Michelle 662-724 90 U Of M (Human Performance Center) 764-0186 Center For Research On Social Organization 764-7487 Psychology Dept (U Of M) 764-9440 31 Apartments 1 No Return 2*Stark Mary 996-0691 3*Clark Amos 4 Smith Bruce 761-3403 35*Meda Al 665-7371	S 4TH	AV INTERSECTS	
4 Gregg Gary S 663-5137 9*Olds Mike 4 Wiese Johanna M 668-8620 5 Floyd Byron C optometrist 663-2425 6*Rodiguez Steve 994-0299 7*Baron Tony 663-9454 9*Prientice Paul 995-4865 0 Mavrellis Timotheos 761-0664 14*Williams David 668-0358 6 Warner Elvira © 662-0342 *Stewart Robt Mc Cord Edw 8 O'Brien Rose A © NO2-5269 S 5TH AV INTERSECTS 5*Frankel Edw 761-2178 6 No Return 7 Elsereno Apartments 1*Kaplin Benjie 2 Butler Marcia 994-3261 3*Smith Valerie 662-5972 4*Cole John 6 Losey Keith 665-5522 8 Hoag Apartments 1*Scano C 2 Vacant 5 Endres G 6 Arnold Jane 7*Vanpelt L 9*Silver Terri 665-0570 Freeman Star 994-6073 Colson David 4 Apartments 1 Ledford Gerald E Jr 662-9024 *Edwards Douglas 3*Mendelson Andrew D 4*Fonk S 5 Apartments 1 Zack Jeffrey 994-9104 2*Rosenson Jane 995-1981 3 Rediess Brenda 665-4290 4*Ford Paul 769-605 5*Marting Paul 0 U Of M Staff Parking Lot 3 Apartments 1*Law Carolyn E 662-6683 2*Lusher S 3*Seitz Jim 769-8414 4*Flanagan Robt 5*Moriarty Pat 995-4732 9*Mill Steve 10 Vacant 1*Law Carolyn E 662-6683 2*Lusher S 3*Seitz Jim 769-8414 4*Flanagan Robt 5*Moriarty Pat 995-4732 9*Mill Steve 10 Vacant 1*Lew Carolyn E 662-6683 2*Lusher S 3*Seitz Jim 769-8414 4*Flanagan Robt 5*Morting Paul 0 U Of M Staff Parking Lot 3 Apartments 1*Law Carolyn E 662-6683 2*Lusher S 3*Seitz Jim 769-8414 4*Flanagan Robt 5*Morting Paul 0 U Of M (Human Performance Center) 764-0186 Center For Research On Social Organization 764-7487 Paychology Dept (U Of M) 764-9440 31 Apartments 1 Hunter Heidi 665-5012 2*Tripp Chuck 3*Chawter J 4 Murphy Jean 973-2081 5*Port Thos 662-2375 ZIP CODE 48104 33 Apartments 1 No Return 2*Stark Mary 996-0691 3*Clark Amos 4 Smith Bruce 761-3403 35*Med Al 665-7371	2 Trois	i Kathy 668-8434	L braisist
4 Wiese Johanna M 668-8620 5 Floyd Byron C optometrist 663-2425 6*Rodiguez Steve 994-0299 7*Baron Tony 663-9454 9*Prientice Paul 995-4865 0 Mavrellis Timotheos 761-0664 Eugene Dora Mrs 761-0664 1*Williams David 668-0358 6 Warner Elvira © 662-0342 *Stewart Robt Mc Cord Edw 8 O'Brien Rose A © NO2-5269 5 5TH AV INTERSECTS 5*Frankel Edw 761-2178 6 No Return 7 Elsereno Apartments 1*Kaplin Benjie 2 Butler Marcia 994-3261 3*Smith Valerie 662-5972 4*Cole John 6 Losey Keith 665-5522 8 Hoag Apartments 1*Scano C 2 Vacant 5 Endres G 6 Arnold Jane 7*Vanpelt L 9*Silver Terri 665-0570 Freeman Star 994-6073 Colson David 4 Apartments 1 Lackford Gerald E Jr 662-9024 *Edwards Douglas 3*Mendelson Andrew D 4*Funk S 5 Apartments 1 Zack Jeffrey 994-9104 2*Rosenson Jane 995-1981 3 Rediess Brenda 665-4290 4*Ford Paul 769-6065 5*Marting Paul 0 U Of M Staff Parking Lot 3 Apartments 1 Kalo Steve 6 Griffith Lori 663-2867 7 Vacant 1*Lawe Carolyn E 662-6683 2*Lusher S 3*Seitz Jim 769-8414 4*Flanagan Robt 5*Wood Steve 6 Griffith Lori 663-2867 7 Vacant 1*Lawe Carolyn E 662-6725 16 Good Michelle 662-7224 30 U Of M (Human Performance Center) 764-0186 Center For Research On Social Organization 764-7487 Psychology Dept (U Of M) 764-9440 31 Apartments 1 Hunter Heidi 665-5012 2*Tripp Chuck 3*Chawter J 4 Murphy Jean 973-2081 5*Potter Thos 662-2375 ZIP CODE 48104 33 Apartments 1 No Return 2*Stark Mary 996-0691 3*Clark Amos 4 Smith Bruce 761-3403 35*Meda Al 665-7371	3 Mur	phy Shelton J 665-2	272
4 Wiese Johanna M 668-8620 5 Floyd Byron C optometrist 663-2425 6*Rodiguez Steve 994-0299 7*Baron Tony 663-9454 9*Prientice Paul 995-4865 0 Mavrellis Timotheos 761-0664 Eugene Dora Mrs 761-0664 1*Williams David 668-0358 6 Warner Elvira © 662-0342 *Stewart Robt Mc Cord Edw 8 O'Brien Rose A © NO2-5269 5 5TH AV INTERSECTS 5*Frankel Edw 761-2178 6 No Return 7 Elsereno Apartments 1*Kaplin Benjie 2 Butler Marcia 994-3261 3*Smith Valerie 662-5972 4*Cole John 6 Losey Keith 665-5522 8 Hoag Apartments 1*Scano C 2 Vacant 5 Endres G 6 Arnold Jane 7*Vanpelt L 9*Silver Terri 665-0570 Freeman Star 994-6073 Colson David 4 Apartments 1 Lackford Gerald E Jr 662-9024 *Edwards Douglas 3*Mendelson Andrew D 4*Funk S 5 Apartments 1 Zack Jeffrey 994-9104 2*Rosenson Jane 995-1981 3 Rediess Brenda 665-4290 4*Ford Paul 769-6065 5*Marting Paul 0 U Of M Staff Parking Lot 3 Apartments 1 Kalo Steve 6 Griffith Lori 663-2867 7 Vacant 1*Lawe Carolyn E 662-6683 2*Lusher S 3*Seitz Jim 769-8414 4*Flanagan Robt 5*Wood Steve 6 Griffith Lori 663-2867 7 Vacant 1*Lawe Carolyn E 662-6725 16 Good Michelle 662-7224 30 U Of M (Human Performance Center) 764-0186 Center For Research On Social Organization 764-7487 Psychology Dept (U Of M) 764-9440 31 Apartments 1 Hunter Heidi 665-5012 2*Tripp Chuck 3*Chawter J 4 Murphy Jean 973-2081 5*Potter Thos 662-2375 ZIP CODE 48104 33 Apartments 1 No Return 2*Stark Mary 996-0691 3*Clark Amos 4 Smith Bruce 761-3403 35*Meda Al 665-7371	4 Greg	g Gary S 663-5137	
5 Floyd Byron C optometrist 663-2425 6*Rodiguez Steve 994-0299 7*Baron Tony 663-9454 9*Prientice Paul 995-4865 0 Mavrellis Timotheos 761-0664 Eugene Dora Mrs 761-0664 14*Williams David 668-0358 6 Warner Elvira © 662-0342 *Stewart Robt Mc Cord Edw 8 O'Brien Rose A © NO2-5269 S 5TH AV INTERSECTS 5*Frankel Edw 761-2178 6 No Return 7 Elsereno Apartments 1*Kaplin Benjie 2 Butler Marcia 994-3261 3*Smith Valerie 662-5972 4*Cole John 6 Losey Keith 665-5522 8 Hoag Apartments 1*Scano C 2 Vacant 5 Endres G 6 Armoid Jane 7*Vanpelt L 9*Silver Terri 665-0570 Freeman Star 994-6073 Colson David 4 Apartments 1 Ledford Gerald E Jr 662-9024 *Edwards Douglas 3*Mendelson Andrew D 4*Funk S 5 Apartments 1 Zack Jeffrey 994-9104 2*Rosenson Jane 995-1981 3 Rediess Brenda 665-4290 4*Ford Paul 769-6065 5*Marting Paul 0 U Of M Staff Parking Lot 3 Apartments 1*Law Carolyn E 662-6683 2*Lusher S 3*Seitz Jim 769-8414 4*Flanagan Robt 5*Wood Steve 6 Griffith Lori 663-2867 7 Vacant 8*Moriarty Pat 995-4732 9*Mill Steve 10 Vacant 1*Mierzwa Terry 12*Colenback Tim *Etz David 14*Beilke Steve 662-6725 16 Good Michelle 662-7224 30 U Of M (Human Performance Center) 764-0186 Center For Research On Social Organization 764-7487 Psychology Dept (U Of M) 764-9440 31 Apartments 1 Hunter Heidi 665-5012 2*Tripp Chuck 3*Chawter J 4 Murph Jean 973-2081 5*Potter Thos 662-2375 ZIP CODE 48104 33 Apartments 1 No Return 2*Stark Mary 996-0691 3*Clark Amos 4 Smith Bruce 761-3403 35*Meda Al 665-7371	14 Wiese	Johanna M 668-869	A Dec Ape Os
6*Rodiguez Steve 994-0299 7*Baron Tony 663-9454 9*Prientice Paul 995-4865 0 Mavrellis Timotheos 761-0664 Eugene Dora Mrs 761-0664 1*Williams David 668-0358 6 Warner Elvira © 662-0342 *Stewart Robt Mc Cord Edw 8 O'Brien Rose A © NO2-5269 5 5TH AV INTERSECTS 5*Frankel Edw 761-2178 6 No Return 7 Elsereno Apartments 1*Kaplin Benjie 2 Butler Marcia 994-3261 3*Smith Valerie 662-5972 4*Cole John 6 Losey Keith 665-5522 8 Hoag Apartments 1*Scano C 2 Vacant 5 Endres G 6 Arnold Jane 7*Vanpelt L 9*Silver Terri 665-0570 Freeman Star 994-6073 Colson David 4 Apartments 1 Ledford Gerald E Jr 662-9024 *Edwards Douglas 3*Mendelson Andrew D 4*Funk S 5 Apartments 1 Zack Jeffrey 994-9104 2*Rosenson Jane 995-1981 3 Rediess Brenda 665-4290 4*Ford Paul 769-6065 5*Marting Paul 0 U Of M Staff Parking Lot 3 Apartments 1*Law Carolyn E 662-6683 2*Lusher S 3*Seitz Jim 769-8414 4*Flanagan Robt 5*Wood Steve 6 Griffith Lori 663-2867 7 Vacant 8*Moriarty Pat 995-4732 9*Mill Steve 10 Vacant 11*Mierzwa Terry 12*Colenback Tim *Etz David 14*Beilke Steve 662-6725 16 Good Michelle 662-7224 30 U Of M (Human Performance Center) 764-0186 Center For Research On Social Organization 764-7487 Psychology Dept (U Of M) 764-9440 31 Apartments 1 Hunter Heidi 665-5012 2*Tripp Chuck 3*Clark Amos 4 Smith Bruce 761-3403 35*Meda Al 665-7371	15 Floyd	Byron C optometris	t 663-2425
00 Mavrellis Timotheos 761-0664 Eugene Dora Mrs 761-0664 1*Williams David 668-0358 66 Warner Elvira © 662-0342 *Stewart Robt Mc Cord Edw 88 O'Brien Rose A © NO2-5269 S 5TH AV INTERSECTS 5*Frankel Edw 761-2178 66 No Return 7 Elsereno Apartments 1*Kaplin Benjie 2 Buler Marcia 994-3261 3*Smith Valerie 662-5972 4*Cole John 6 Losey Keith 665-5522 88 Hoag Apartments 1*Scano C 2 Vacant 6 Endres G 6 Arnold Jane 7*Vanpelt L 9*Silver Terri 665-0570 Freeman Star 994-6073 Colson David 4 Apartments 1 Ledford Gerald E Jr 662-9024 *Edwards Douglas 3*Mendelson Andrew D 4*Funk S 5 Apartments 1 Zack Jeffrey 994-9104 2*Rosenson Jane 995-1981 3 Rediess Brenda 665-4290 4*Ford Paul 769-6065 5*Marting Paul 0 U Of M Staff Parking Lot 3 Apartments 1*Law Carolyn E 662-6683 2*Lusher S 3*Seitz Jim 769-8414 4*Flanagan Robt 5*Wood Steve 6 G criffith Lori 663-2867 7 Vacant 8*Moriarty Pat 995-4732 9*Mill Steve 10 Vacant 11*Mierzwa Terry 12*Colenback Tim *Etz David 14*Beilke Steve 662-6725 16 Good Michelle 662-7224 90 U Of M (Human Performance Center) 764-0186 Center For Research On Social Organization 764-7487 Psychology Dept (U Of M) 764-9440 31 Apartments 1 Hunter Heidi 665-5012 2*Tripp Chuck 3*Clark Many 996-0691 3*Clark Amos 4 Smith Bruce 761-3403 35*Meda Al 665-7371	16*Rodig	ruez Steve 994-0299	
00 Mavrellis Timotheos 761-0664 Eugene Dora Mrs 761-0664 1*Williams David 668-0358 66 Warner Elvira © 662-0342 *Stewart Robt Mc Cord Edw 88 O'Brien Rose A © NO2-5269 S 5TH AV INTERSECTS 5*Frankel Edw 761-2178 66 No Return 7 Elsereno Apartments 1*Kaplin Benjie 2 Buler Marcia 994-3261 3*Smith Valerie 662-5972 4*Cole John 6 Losey Keith 665-5522 88 Hoag Apartments 1*Scano C 2 Vacant 6 Endres G 6 Arnold Jane 7*Vanpelt L 9*Silver Terri 665-0570 Freeman Star 994-6073 Colson David 4 Apartments 1 Ledford Gerald E Jr 662-9024 *Edwards Douglas 3*Mendelson Andrew D 4*Funk S 5 Apartments 1 Zack Jeffrey 994-9104 2*Rosenson Jane 995-1981 3 Rediess Brenda 665-4290 4*Ford Paul 769-6065 5*Marting Paul 0 U Of M Staff Parking Lot 3 Apartments 1*Law Carolyn E 662-6683 2*Lusher S 3*Seitz Jim 769-8414 4*Flanagan Robt 5*Wood Steve 6 G criffith Lori 663-2867 7 Vacant 8*Moriarty Pat 995-4732 9*Mill Steve 10 Vacant 11*Mierzwa Terry 12*Colenback Tim *Etz David 14*Beilke Steve 662-6725 16 Good Michelle 662-7224 90 U Of M (Human Performance Center) 764-0186 Center For Research On Social Organization 764-7487 Psychology Dept (U Of M) 764-9440 31 Apartments 1 Hunter Heidi 665-5012 2*Tripp Chuck 3*Clark Many 996-0691 3*Clark Amos 4 Smith Bruce 761-3403 35*Meda Al 665-7371	17*Baron	n Tony 663-9454	
Eugene Dora Mrs 761-0664 1*Williams David 668-0358 6 Warner Elvira © 662-0342 *Stewart Robt Mc Cord Edw 8 O'Brien Rose A © NO2-5269 8 5TH AV INTERSECTS 5*Frankel Edw 761-2178 6 No Return 7 Elsereno Apartments 1*Kaplin Benjie 2 Butler Marcia 994-3261 3*Smith Valerie 662-5972 4*Cole John 6 Losey Keith 665-5522 8 Hoag Apartments 1*Scano C 2 Vacant 5 Endres G 6 Armold Jane 7*Vanpelt L 9*Silver Terri 665-0570 Freeman Star 994-6073 Colson David 4 Apartments 1 Ledford Gerald E Jr 662-9024 *Edwards Douglas 3*Mendelson Andrew D 4*Funk S 5 Apartments 1 Zack Jeffrey 994-9104 2*Rosenson Jane 995-1981 3 Rediess Brenda 665-4290 4*Ford Paul 769-8065 5*Marting Paul 0 U Of M Staff Parking Lot 3 Apartments 1 ¥Law Carolyn E 662-6683 2*Lusher S 3*Seitz Jim 769-8414 4*Flanagan Robt 5*Wood Steve 6 Griffith Lori 663-2867 7 Vacant 8*Moriarty Pat 995-4732 9*Mill Steve 10 Vacant 11*Mierzwa Terry 12*Colenback Tim *Etz David 14*Beilke Steve 662-6725 16 Good Michelle 662-7224 30 U Of M (Human Performance Center) 764-0186 Center For Research On Social Organization 764-7487 Paychology Dept (U Of M) 764-9440 81 Apartments 1 Hunter Heidi 665-5012 2*Tripp Chuck 3*Clark Many 996-0691 3*Clark Amos 4 Smith Bruce 761-3403 35*Meda Al 665-7371	19*Prien	tice Paul 995-4865	49Brief L B
66 Warner Elvira ◎ 662-0342 *Stewart Robt Mc Cord Edw 88 O'Brien Rose A ◎ NO2-5269 S 5TH AV INTERSECTS 5*Frankel Edw 761-2178 66 No Return 7 Elsereno Apartments 1*Kaplin Benjie 2 Butler Marcia 994-3261 3*Smith Valerie 662-5972 4*Cole John 6 Losey Keith 665-5522 88 Hoag Apartments 1*Scano C 2 Vacant 5 Endres G 6 Armold Jane 7*Vanpelt L 9*Silver Terri 665-0570 Freeman Star 994-6073 Colson David 4 Apartments 1 Ledford Gerald E Jr 662-9024 *Edwards Douglas 3*Mendelson Andrew D 4*Funk S 5 Apartments 1 Zack Jeffrey 994-9104 2*Rosenson Jane 995-1981 3 Rediess Brenda 665-4290 4*Ford Paul 769-6065 5*Marting Paul 0 U Of M Staff Parking Lot 3 Apartments 1*Law Carolyn E 662-6683 2*Lusher S 3*Seitz Jim 769-8414 4*Flanagan Robt 5*Wood Steve 6 Griffith Lori 663-2867 7 Vacant 8*Moriarty Pat 995-4732 9*Mill Steve 10 V Of M (Human Performance Center) 764-0186 Center For Research On Social Organization 764-7487 Paychology Dept (U Of M) 764-9440 31 Apartments 1 Hunter Heidi 665-5012 2*Tripp Chuck 3*Clark Amos 4 Smith Bruce 761-3403 35*Meda Al 665-7371	20 Mayre	ellis Timotheos 761-0	664
66 Warner Elvira ◎ 662-0342 *Stewart Robt Mc Cord Edw 88 O'Brien Rose A ◎ NO2-5269 S 5TH AV INTERSECTS 5*Frankel Edw 761-2178 66 No Return 7 Elsereno Apartments 1*Kaplin Benjie 2 Butler Marcia 994-3261 3*Smith Valerie 662-5972 4*Cole John 6 Losey Keith 665-5522 88 Hoag Apartments 1*Scano C 2 Vacant 5 Endres G 6 Armold Jane 7*Vanpelt L 9*Silver Terri 665-0570 Freeman Star 994-6073 Colson David 4 Apartments 1 Ledford Gerald E Jr 662-9024 *Edwards Douglas 3*Mendelson Andrew D 4*Funk S 5 Apartments 1 Zack Jeffrey 994-9104 2*Rosenson Jane 995-1981 3 Rediess Brenda 665-4290 4*Ford Paul 769-6065 5*Marting Paul 0 U Of M Staff Parking Lot 3 Apartments 1*Law Carolyn E 662-6683 2*Lusher S 3*Seitz Jim 769-8414 4*Flanagan Robt 5*Wood Steve 6 Griffith Lori 663-2867 7 Vacant 8*Moriarty Pat 995-4732 9*Mill Steve 10 V Of M (Human Performance Center) 764-0186 Center For Research On Social Organization 764-7487 Paychology Dept (U Of M) 764-9440 31 Apartments 1 Hunter Heidi 665-5012 2*Tripp Chuck 3*Clark Amos 4 Smith Bruce 761-3403 35*Meda Al 665-7371	21 + Willia	Dora Mrs 761-066	a roung (
*Stewart Robt Mc Cord Edw 8 O'Brien Rose A © NO2-5269 S 5TH AV INTERSECTS 5*Frankel Edw 761-2178 6 No Return 7 Elsereno Apartments 1*Kaplin Benjie 2 Butler Marcia 994-3261 3*Smith Valerie 662-5972 4*Cole John 6 Losey Keith 665-5522 8 Hoag Apartments 1*Scano C 2 Vacant 5 Endres G 6 Arnold Jane 7*Vanpelt L 9*Silver Terri 665-0570 Freeman Star 994-6073 Colson David 4 Apartments 1 Ledford Gerald E Jr 662-9024 *Edwards Douglas 3*Mendelson Andrew D 4*Funk S 5 Apartments 1 Zack Jeffrey 994-9104 2*Rosenson Jane 995-1981 3 Rediess Brenda 665-4290 4*Ford Paul 769-6065 5*Marting Paul 00 U Of M Staff Parking Lot 3 Apartments 1*Law Carolyn E 662-6683 2*Lusher S 3*Seitz Jim 769-8414 4*Flanagan Robt 5*Wood Steve 6 Griffith Lori 663-2867 7 Vacant 1*Aw Carolyn E 662-6683 2*Lusher S 3*Seitz Jim 769-8414 1*Flanagan Robt 5*Wood Steve 6 Griffith Lori 663-2867 7 Vacant 8*Moriarty Pat 995-4732 9*Mill Steve 10 Vacant 11*Mierzwa Terry 12*Colenback Tim *Etz David 14*Beilke Steve 662-6725 16 Good Michelle 662-7224 00 U Of M (Human Performance Center) 764-0186 Center For Research On Social Organization 764-7487 Psychology Dept (U Of M) 764-9440 31 Apartments 1 Hunter Heidi 665-5012 2*Tripp Chuck 3*Clark Amos 4 Smith Bruce 761-3403 35*Meda Al 665-7371	26 Warne	er Elvira @ 662-034	2
 8 O'Brien Rose A © NO2-5269 8 5TH AV INTERSECTS 55*Frankel Edw 761-2178 6 No Return 7 Elsereno Apartments 1*Kaplin Benjie 2 Butler Marcia 994-3261 3*Smith Valerie 662-5972 4*Cole John 6 Losey Keith 665-5522 8 Hoag Apartments 1*Scano C 2 Vacant 5 Endres G 6 Arnold Jane 7*Vanpelt L 9*Silver Terri 665-0570 Freeman Star 994-6073 Colson David 4 Apartments 1 Ledford Gerald E Jr 662-9024 *Edwards Douglas 3*Mendelson Andrew D 4*Funk S 5 Apartments 1 Zack Jeffrey 994-9104 2*Rosenson Jane 995-1981 3 Rediess Brenda 665-4290 4*Ford Paul 769-8065 5*Marting Paul 0 U Of M Staff Parking Lot 3 Apartments 1*Law Carolyn E 662-6683 2*Lusher S 3*Seitz Jim 769-8414 4*Flanagan Robt 5*Wood Steve 6 Griffith Lori 663-2867 7 Vacant 8*Moriarty Pat 995-4732 9*Mill Steve 10 Vacant 11*Mierzwa Terry 12*Colenback Tim *Etz David 14*Beilke Steve 662-6725 16 Good Michelle 662-7224 00 U Of M (Human Performance Center) 764-0186 Center For Research On Social Organization 764-7487 Paychology Dept (U Of M) 764-9440 31 Apartments 1 Hunter Heidi 665-5012 2*Tripp Chuck 3*Clark Amos 4 Smith Bruce 761-3403 35*Meda Al 665-7371 	*Stew	vart Robt	Apartment
 8 O'Brien Rose A © NO2-5269 8 5TH AV INTERSECTS 55*Frankel Edw 761-2178 6 No Return 7 Elsereno Apartments 1*Kaplin Benjie 2 Butler Marcia 994-3261 3*Smith Valerie 662-5972 4*Cole John 6 Losey Keith 665-5522 8 Hoag Apartments 1*Scano C 2 Vacant 5 Endres G 6 Arnold Jane 7*Vanpelt L 9*Silver Terri 665-0570 Freeman Star 994-6073 Colson David 4 Apartments 1 Ledford Gerald E Jr 662-9024 *Edwards Douglas 3*Mendelson Andrew D 4*Funk S 5 Apartments 1 Zack Jeffrey 994-9104 2*Rosenson Jane 995-1981 3 Rediess Brenda 665-4290 4*Ford Paul 769-8065 5*Marting Paul 0 U Of M Staff Parking Lot 3 Apartments 1*Law Carolyn E 662-6683 2*Lusher S 3*Seitz Jim 769-8414 4*Flanagan Robt 5*Wood Steve 6 Griffith Lori 663-2867 7 Vacant 8*Moriarty Pat 995-4732 9*Mill Steve 10 Vacant 11*Mierzwa Terry 12*Colenback Tim *Etz David 14*Beilke Steve 662-6725 16 Good Michelle 662-7224 00 U Of M (Human Performance Center) 764-0186 Center For Research On Social Organization 764-7487 Paychology Dept (U Of M) 764-9440 31 Apartments 1 Hunter Heidi 665-5012 2*Tripp Chuck 3*Clark Amos 4 Smith Bruce 761-3403 35*Meda Al 665-7371 	Mc Co	ord Edw	I * Richmond
6 No Return 7 Elsereno Apartments 1*Kaplin Benjie 2 Butler Marcia 994-3261 3*Smith Valerie 662-5972 4*Cole John 6 Losey Keith 665-5522 8 Hoag Apartments 1*Scano C 2 Vacant 5 Endræ G 6 Arnold Jane 7*Vanpelt L 9*Silver Terri 665-0570 Freeman Star 994-6073 Colson David 4 Apartments 1 Ledford Gerald E Jr 662-9024 *Edwards Douglas 3*Mendelson Andrew D 4*Funk S 5 Apartments 1 Zack Jeffrey 994-9104 2*Rosenson Jane 995-1981 3 Rediess Brenda 665-4290 4*Ford Paul 769-6065 5*Marting Paul 0 U Of M Staff Parking Lot 3 Apartments 1*Law Carolyn E 662-6683 2*Lusher S 3*Seitz Jim 769-8414 4*Flanagan Robt 5*Wood Steve 6 Griffith Lori 663-2867 7 Vacant 8*Moriarty Pat 995-4732 9*Mill Steve 10 V acant 11*Mierwa Terry 12*Colenback Tim *Etz David 14*Beilke Steve 662-6725 16 Good Michelle 662-7224 30 U Of M (Human Performance Center) 764-0186 Center For Research On Social Organization 764-7487 Psychology Dept (U Of M) 764-9440 31 Apartments 1 Hunter Heidi 665-5012 2*Tripp Chuck 3*Clark Amos 4 Simith Bruce 761-3403 35*Meda Al 665-7371	28 O'Brie	n Rose A @ NO2-5	269
6 No Return 7 Elsereno Apartments 1*Kaplin Benjie 2 Butler Marcia 994-3261 3*Smith Valerie 662-5972 4*Cole John 6 Losey Keith 665-5522 8 Hoag Apartments 1*Scano C 2 Vacant 5 Endræ G 6 Arnold Jane 7*Vanpelt L 9*Silver Terri 665-0570 Freeman Star 994-6073 Colson David 4 Apartments 1 Ledford Gerald E Jr 662-9024 *Edwards Douglas 3*Mendelson Andrew D 4*Funk S 5 Apartments 1 Zack Jeffrey 994-9104 2*Rosenson Jane 995-1981 3 Rediess Brenda 665-4290 4*Ford Paul 769-6065 5*Marting Paul 0 U Of M Staff Parking Lot 3 Apartments 1*Law Carolyn E 662-6683 2*Lusher S 3*Seitz Jim 769-8414 4*Flanagan Robt 5*Wood Steve 6 Griffith Lori 663-2867 7 Vacant 8*Moriarty Pat 995-4732 9*Mill Steve 10 V acant 11*Mierwa Terry 12*Colenback Tim *Etz David 14*Beilke Steve 662-6725 16 Good Michelle 662-7224 30 U Of M (Human Performance Center) 764-0186 Center For Research On Social Organization 764-7487 Psychology Dept (U Of M) 764-9440 31 Apartments 1 Hunter Heidi 665-5012 2*Tripp Chuck 3*Clark Amos 4 Simith Bruce 761-3403 35*Meda Al 665-7371	S 5TH	AV INTERSECTS	
3*Smith Valerie 662-5972 4*Cole John 6 Losey Keith 665-5522 8 Hoag Apartments 1*Scano C 2 Vacant 3 Endres G 6 Arnold Jane 7*Vanpelt L 9#Silver Terri 665-0570 Freeman Star 994-6073 Colson David 4 Apartments 1 Ledford Gerald E Jr 662-9024 *Edwards Douglas 3*Mendelson Andrew D 4*Fouk S 5 Apartments 1 Zack Jeffrey 994-9104 2*Rosenson Jane 995-1981 3 Rediess Brenda 665-4290 4*Ford Paul 769-6065 5*Marting Paul 0 U Of M Staff Parking Lot 3 Apartments 1*Law Carolyn E 662-6683 2*Lusher S 3*Seitz Jim 769-8414 4*Flanagan Robt 5*Wood Steve 6 Griffith Lori 663-2867 7 Vacant 8*Moriarty Pat 995-4732 9*Mill Steve 10 Vacant 11*Mierzwa Terry 12*Colenback Tim *Etz David 14*Beilke Steve 662-6725 16 Good Michelle 662-7224 30 U Of M (Human Performance Center) 764-0186 Center For Research On Social Organization 764-7487 Psychology Dept (U Of M) 764-9440 31 Apartments 1 Hunter Heidi 665-5012 2*Tripp Chuck 3*Clark Mary 996-0691 3*Clark Amos 4 Smith Bruce 761-3403 35*Meda Al 665-7371	of No D	cel Edw 761-2178	
3*Smith Valerie 662-5972 4*Cole John 6 Losey Keith 665-5522 8 Hoag Apartments 1*Scano C 2 Vacant 3 Endres G 6 Arnold Jane 7*Vanpelt L 9#Silver Terri 665-0570 Freeman Star 994-6073 Colson David 4 Apartments 1 Ledford Gerald E Jr 662-9024 *Edwards Douglas 3*Mendelson Andrew D 4*Fouk S 5 Apartments 1 Zack Jeffrey 994-9104 2*Rosenson Jane 995-1981 3 Rediess Brenda 665-4290 4*Ford Paul 769-6065 5*Marting Paul 0 U Of M Staff Parking Lot 3 Apartments 1*Law Carolyn E 662-6683 2*Lusher S 3*Seitz Jim 769-8414 4*Flanagan Robt 5*Wood Steve 6 Griffith Lori 663-2867 7 Vacant 8*Moriarty Pat 995-4732 9*Mill Steve 10 Vacant 11*Mierzwa Terry 12*Colenback Tim *Etz David 14*Beilke Steve 662-6725 16 Good Michelle 662-7224 30 U Of M (Human Performance Center) 764-0186 Center For Research On Social Organization 764-7487 Psychology Dept (U Of M) 764-9440 31 Apartments 1 Hunter Heidi 665-5012 2*Tripp Chuck 3*Clark Mary 996-0691 3*Clark Amos 4 Smith Bruce 761-3403 35*Meda Al 665-7371	7 Floor	and Apartments	Sa Moothad
3*Smith Valerie 662-5972 4*Cole John 6 Losey Keith 665-5522 8 Hoag Apartments 1*Scano C 2 Vacant 3 Endres G 6 Arnold Jane 7*Vanpelt L 9#Silver Terri 665-0570 Freeman Star 994-6073 Colson David 4 Apartments 1 Ledford Gerald E Jr 662-9024 *Edwards Douglas 3*Mendelson Andrew D 4*Fouk S 5 Apartments 1 Zack Jeffrey 994-9104 2*Rosenson Jane 995-1981 3 Rediess Brenda 665-4290 4*Ford Paul 769-6065 5*Marting Paul 0 U Of M Staff Parking Lot 3 Apartments 1*Law Carolyn E 662-6683 2*Lusher S 3*Seitz Jim 769-8414 4*Flanagan Robt 5*Wood Steve 6 Griffith Lori 663-2867 7 Vacant 8*Moriarty Pat 995-4732 9*Mill Steve 10 Vacant 11*Mierzwa Terry 12*Colenback Tim *Etz David 14*Beilke Steve 662-6725 16 Good Michelle 662-7224 30 U Of M (Human Performance Center) 764-0186 Center For Research On Social Organization 764-7487 Psychology Dept (U Of M) 764-9440 31 Apartments 1 Hunter Heidi 665-5012 2*Tripp Chuck 3*Clark Mary 996-0691 3*Clark Amos 4 Smith Bruce 761-3403 35*Meda Al 665-7371	1±Kan	lin Benjie	A HOLDER
3*Smith Valerie 662-5972 4*Cole John 6 Losey Keith 665-5522 8 Hoag Apartments 1*Scano C 2 Vacant 3 Endres G 6 Arnold Jane 7*Vanpelt L 9#Silver Terri 665-0570 Freeman Star 994-6073 Colson David 4 Apartments 1 Ledford Gerald E Jr 662-9024 *Edwards Douglas 3*Mendelson Andrew D 4*Fouk S 5 Apartments 1 Zack Jeffrey 994-9104 2*Rosenson Jane 995-1981 3 Rediess Brenda 665-4290 4*Ford Paul 769-6065 5*Marting Paul 0 U Of M Staff Parking Lot 3 Apartments 1*Law Carolyn E 662-6683 2*Lusher S 3*Seitz Jim 769-8414 4*Flanagan Robt 5*Wood Steve 6 Griffith Lori 663-2867 7 Vacant 8*Moriarty Pat 995-4732 9*Mill Steve 10 Vacant 11*Mierzwa Terry 12*Colenback Tim *Etz David 14*Beilke Steve 662-6725 16 Good Michelle 662-7224 30 U Of M (Human Performance Center) 764-0186 Center For Research On Social Organization 764-7487 Psychology Dept (U Of M) 764-9440 31 Apartments 1 Hunter Heidi 665-5012 2*Tripp Chuck 3*Clark Mary 996-0691 3*Clark Amos 4 Smith Bruce 761-3403 35*Meda Al 665-7371	2 Butle	r Marcia 994.3261	
4*Cole John 6 Losey Keith 665-5522 8 Hoag Apartments 1*Scano C 2 Vacant 5 Endres G 6 Arnold Jane 7*Vanpelt L 9*Silver Terri 665-0570 Freeman Star 994-6073 Colson David 4 Apartments 1 Ledford Gerald E Jr 662-9024 *Edwards Douglas 3*Mendelson Andrew D 4*Funk S 5 Apartments 1 Zack Jeffrey 994-9104 2*Rosenson Jane 995-1981 3 Rediess Brenda 665-4290 4*Ford Paul 769-8065 5*Marting Paul 0 U Of M Staff Parking Lot 3 Apartments 1*Law Carolyn E 662-6683 2*Lusher S 3*Seitz Jim 769-8414 4*Flanagan Robt 5*Wood Steve 6 Griffith Lori 663-2867 7 Vacant 8*Moriarty Pat 995-4732 9*Mill Steve 10 V acant 11*Mierzwa Terry 12*Colenback Tim *Etz David 14*Beilke Steve 662-6725 16 Good Michelle 662-7224 30 U Of M (Human Performance Center) 764-0186 Center For Research On Social Organization 764-7487 Psychology Dept (U Of M) 764-9440 31 Apartments 1 Hunter Heidi 665-5012 2*Tripp Chuck 3*Chark Mary 996-0691 3*Clark Amos 4 Smith Bruce 761-3403 35*Meda Al 665-7371	3*Smit	th Valerie 662-5972	
 8 Hoag Apartments 1*Scano C 2 Vacant 5 Endres G 6 Arnold Jane 7*Vanpelt L 9*Silver Terri 665-0570 Freeman Star 994-6073 Colson David 4 Apartments 1 Ledford Gerald E Jr 662-9024 *Edwards Douglas 3*Mendelson Andrew D 4*Funk S 5 Apartments 1 Zack Jeffrey 994-9104 2*Rosenson Jane 995-1981 3 Rediess Brenda 665-4290 4*Ford Paul 769-6065 5*Marting Paul 00 U Of M Staff Parking Lot 3 Apartments 1*Law Carolyn E 662-6683 2*Lusher S 3*Seitz Jim 769-8414 4*Flanagan Robt 5*Wood Steve 6 Griffith Lori 663-2867 7 Vacant 8*Moriarty Pat 995-4732 9*Mill Steve 10 Vacant 11*Mierzwa Terry 12*Clenback Tim *Etz David 14*Beilke Steve 662-6725 16 Good Michelle 662-7224 00 U Of M (Human Performance Center) 764-0186 Center For Research On Social Organization 764-7487 Psychology Dept (U Of M) 764-9440 31 Apartments 1 Hunter Heidi 665-5012 2*Tripp Chuck 3*Chark Amos 4 Murphy Jean 973-2081 5*Potter Thos 662-2375 ZIP CODE 48104 33 Apartments 1 No Return 2*Stark Mary 996-0691 3*Clark Amos 4 Smith Bruce 761-3403 	4*Cole	John	I Me King
 8 Hoag Apartments 1*Scano C 2 Vacant 5 Endres G 6 Arnold Jane 7*Vanpelt L 9*Silver Terri 665-0570 Freeman Star 994-6073 Colson David 4 Apartments 1 Ledford Gerald E Jr 662-9024 *Edwards Douglas 3*Mendelson Andrew D 4*Funk S 5 Apartments 1 Zack Jeffrey 994-9104 2*Rosenson Jane 995-1981 3 Rediess Brenda 665-4290 4*Ford Paul 769-6065 5*Marting Paul 00 U Of M Staff Parking Lot 3 Apartments 1*Law Carolyn E 662-6683 2*Lusher S 3*Seitz Jim 769-8414 4*Flanagan Robt 5*Wood Steve 6 Griffith Lori 663-2867 7 Vacant 8*Moriarty Pat 995-4732 9*Mill Steve 10 Vacant 11*Mierzwa Terry 12*Clenback Tim *Etz David 14*Beilke Steve 662-6725 16 Good Michelle 662-7224 00 U Of M (Human Performance Center) 764-0186 Center For Research On Social Organization 764-7487 Psychology Dept (U Of M) 764-9440 31 Apartments 1 Hunter Heidi 665-5012 2*Tripp Chuck 3*Chark Amos 4 Murphy Jean 973-2081 5*Potter Thos 662-2375 ZIP CODE 48104 33 Apartments 1 No Return 2*Stark Mary 996-0691 3*Clark Amos 4 Smith Bruce 761-3403 	6 Lose	y Keith 665-5522	
94*Silver Terri 660-0570 Freeman Star 994-6073 Colson David 4 Apartments 1 Ledford Gerald E Jr 662-9024 *Edwards Douglas 3*Mendelson Andrew D 4*Funk S 5 Apartments 1 Zack Jeffrey 994-9104 2*Rosenson Jane 995-1981 3 Rediess Brenda 665-4290 4*Ford Paul 769-6065 5*Marting Paul 0 U Of M Staff Parking Lot 3 Apartments 1*Law Carolyn E 662-6683 2*Lusher S 3*Seitz Jim 769-8414 4*Flanagan Robt 5*Wood Steve 6 Griffith Lori 663-2867 7 Vacant 8*Moriarty Pat 995-4732 9*Mill Steve 10 Vacant 11*Mierzwa Terry 12*Colenback Tim *Etz David 14*Beilke Steve 662-6725 16 Good Michelle 662-7224 30 U Of M (Human Performance Center) 764-0186 Center For Research On Social Organization 764-7487 Psychology Dept (U Of M) 764-9440 31 Apartments 1 Hunter Heidi 665-5012 2*Tripp Chuck 3*Charkmer J 4 Murphy Jean 973-2081 5*Potter Thos 662-2375 ZIP CODE 48104 33 Apartments 1 No Return 2*Stark Mary 996-0691 3*Clark Amos 4 Smith Bruce 761-3403 35*Meda Al 665-7371	B Hong	Amentenante	
94*Silver Terri 660-0570 Freeman Star 994-6073 Colson David 4 Apartments 1 Ledford Gerald E Jr 662-9024 *Edwards Douglas 3*Mendelson Andrew D 4*Funk S 5 Apartments 1 Zack Jeffrey 994-9104 2*Rosenson Jane 995-1981 3 Rediess Brenda 665-4290 4*Ford Paul 769-6065 5*Marting Paul 0 U Of M Staff Parking Lot 3 Apartments 1*Law Carolyn E 662-6683 2*Lusher S 3*Seitz Jim 769-8414 4*Flanagan Robt 5*Wood Steve 6 Griffith Lori 663-2867 7 Vacant 8*Moriarty Pat 995-4732 9*Mill Steve 10 Vacant 11*Mierzwa Terry 12*Colenback Tim *Etz David 14*Beilke Steve 662-6725 16 Good Michelle 662-7224 30 U Of M (Human Performance Center) 764-0186 Center For Research On Social Organization 764-7487 Psychology Dept (U Of M) 764-9440 31 Apartments 1 Hunter Heidi 665-5012 2*Tripp Chuck 3*Charkmer J 4 Murphy Jean 973-2081 5*Potter Thos 662-2375 ZIP CODE 48104 33 Apartments 1 No Return 2*Stark Mary 996-0691 3*Clark Amos 4 Smith Bruce 761-3403 35*Meda Al 665-7371	1*Scan	OC C TON INT IN	A Lang Mo
94*Silver Terri 660-0570 Freeman Star 994-6073 Colson David 4 Apartments 1 Ledford Gerald E Jr 662-9024 *Edwards Douglas 3*Mendelson Andrew D 4*Funk S 5 Apartments 1 Zack Jeffrey 994-9104 2*Rosenson Jane 995-1981 3 Rediess Brenda 665-4290 4*Ford Paul 769-6065 5*Marting Paul 0 U Of M Staff Parking Lot 3 Apartments 1*Law Carolyn E 662-6683 2*Lusher S 3*Seitz Jim 769-8414 4*Flanagan Robt 5*Wood Steve 6 Griffith Lori 663-2867 7 Vacant 8*Moriarty Pat 995-4732 9*Mill Steve 10 Vacant 11*Mierzwa Terry 12*Colenback Tim *Etz David 14*Beilke Steve 662-6725 16 Good Michelle 662-7224 30 U Of M (Human Performance Center) 764-0186 Center For Research On Social Organization 764-7487 Psychology Dept (U Of M) 764-9440 31 Apartments 1 Hunter Heidi 665-5012 2*Tripp Chuck 3*Charkmer J 4 Murphy Jean 973-2081 5*Potter Thos 662-2375 ZIP CODE 48104 33 Apartments 1 No Return 2*Stark Mary 996-0691 3*Clark Amos 4 Smith Bruce 761-3403 35*Meda Al 665-7371	2 Vaca	nt Co	
94*Silver Terri 660-0570 Freeman Star 994-6073 Colson David 4 Apartments 1 Ledford Gerald E Jr 662-9024 *Edwards Douglas 3*Mendelson Andrew D 4*Funk S 5 Apartments 1 Zack Jeffrey 994-9104 2*Rosenson Jane 995-1981 3 Rediess Brenda 665-4290 4*Ford Paul 769-6065 5*Marting Paul 0 U Of M Staff Parking Lot 3 Apartments 1*Law Carolyn E 662-6683 2*Lusher S 3*Seitz Jim 769-8414 4*Flanagan Robt 5*Wood Steve 6 Griffith Lori 663-2867 7 Vacant 8*Moriarty Pat 995-4732 9*Mill Steve 10 Vacant 11*Mierzwa Terry 12*Colenback Tim *Etz David 14*Beilke Steve 662-6725 16 Good Michelle 662-7224 30 U Of M (Human Performance Center) 764-0186 Center For Research On Social Organization 764-7487 Psychology Dept (U Of M) 764-9440 31 Apartments 1 Hunter Heidi 665-5012 2*Tripp Chuck 3*Charkmer J 4 Murphy Jean 973-2081 5*Potter Thos 662-2375 ZIP CODE 48104 33 Apartments 1 No Return 2*Stark Mary 996-0691 3*Clark Amos 4 Smith Bruce 761-3403 35*Meda Al 665-7371	6 Arnol	d Jane	
94*Silver Terri 660-0570 Freeman Star 994-6073 Colson David 4 Apartments 1 Ledford Gerald E Jr 662-9024 *Edwards Douglas 3*Mendelson Andrew D 4*Funk S 5 Apartments 1 Zack Jeffrey 994-9104 2*Rosenson Jane 995-1981 3 Rediess Brenda 665-4290 4*Ford Paul 769-6065 5*Marting Paul 0 U Of M Staff Parking Lot 3 Apartments 1*Law Carolyn E 662-6683 2*Lusher S 3*Seitz Jim 769-8414 4*Flanagan Robt 5*Wood Steve 6 Griffith Lori 663-2867 7 Vacant 8*Moriarty Pat 995-4732 9*Mill Steve 10 Vacant 11*Mierzwa Terry 12*Colenback Tim *Etz David 14*Beilke Steve 662-6725 16 Good Michelle 662-7224 30 U Of M (Human Performance Center) 764-0186 Center For Research On Social Organization 764-7487 Psychology Dept (U Of M) 764-9440 31 Apartments 1 Hunter Heidi 665-5012 2*Tripp Chuck 3*Charkmer J 4 Murphy Jean 973-2081 5*Potter Thos 662-2375 ZIP CODE 48104 33 Apartments 1 No Return 2*Stark Mary 996-0691 3*Clark Amos 4 Smith Bruce 761-3403 35*Meda Al 665-7371	7+Vann	Holday Camp L He	a'umanoT 282
Freeman Star 994-6073 Colson David 4 Apartments 1 Ledford Gerald E Jr 662-9024 *Edwards Douglas 3*Mendelson Andrew D 4*Funk S 5 Apartments 1 Zack Jeffrey 994-9104 2*Rosenson Jane 995-1981 3 Rediess Brenda 665-4290 4*Ford Paul 769-6065 5*Marting Paul 0 U Of M Staff Parking Lot 3 Apartments 1*Law Carolyn E 662-6683 2*Lusher S 3*Seitz Jim 769-8414 4*Flanagan Robt 5*Wood Steve 6 Griffith Lori 663-2867 7 Vacant 8*Moriarty Pat 995-4732 9*Mill Steve 10 Vacant 11*Mierzwa Terry 12*Colenback Tim *Etz David 14*Beilke Steve 662-6725 16 Good Michelle 662-724 30 U Of M (Human Performance Center) 764-0186 Center For Research On Social Organization 764-7487 Psychology Dept (U Of M) 764-9440 31 Apartments 1 Hunter Heidi 665-5012 2*Tripp Chuck 3*Charket J 4 Murphy Jean 973-2081 5*Potter Thos 662-2375 ZIP CODE 48104 33 Apartments 1 No Return 2*Stark Mary 996-0691 3*Clark Amos 4 Smith Bruce 761-3403 35*Meda Al 665-7371	9+Silver	Terri 665-05/0	
4 Apartments 1 Ledford Gerald E Jr 662-9024 *Edwards Douglas 3*Mendelson Andrew D 4*Funk S 5 Apartments 1 Zack Jeffrey 994-9104 2*Rosenson Jane 995-1981 3 Rediess Brenda 665-4290 4*Ford Paul 769-6065 5*Marting Paul 0 U Of M Staff Parking Lot 3 Apartments 1*Law Carolyn E 662-6683 2*Lusher S 3*Seitz Jim 769-8414 4*Flanagan Robt 5*Wood Steve 6 Griffith Lori 663-2867 7 Vacant 8*Moriarty Pat 995-4732 9*Mill Steve 10 Vacant 11*Mierzwa Terry 12*Colenback Tim *Etz David 14*Beilke Steve 662-6725 16 Good Michelle 662-7224 30 U Of M (Human Performance Center) 764-0186 Center For Research On Social Organization 764-7487 Psychology Dept (U Of M) 764-9440 31 Apartments 1 Hunter Heidi 665-5012 2*Tripp Chuck 3*Charkter J 4 Murphy Jean 973-2081 5*Potter Thos 662-2375 ZIP CODE 48104 33 Apartments 1 No Return 2*Stark Mary 996-0691 3*Clark Amos 4 Smith Bruce 761-3403 35*Meda Al 665-7371	Freem	an Star 994-6073	
1 Ledford Gerald E Jr 662-9024 *Edwards Douglas 3*Mendelson Andrew D 4*Funk S 5 Apartments 1 Zack Jeffrey 994-9104 2*Rosenson Jane 995-1981 3 Rediess Brenda 665-4290 4*Ford Paul 769-6065 5*Marting Paul 0 U Of M Staff Parking Lot 3 Apartments 1*Law Carolyn E 662-6683 2*Lusher S 3*Seitz Jim 769-8414 4*Flanagan Robt 5*Wood Steve 6 Griffith Lori 663-2867 7 Vacant 8*Moriarty Pat 995-4732 9*Mill Steve 10 Vacant 11*Mierzwa Terry 12*Colenback Tim *Etz David 14*Beilke Steve 662-6725 16 Good Michelle 662-7224 30 U Of M (Human Performance Center) 764-0186 Center For Research On Social Organization 764-7487 Psychology Dept (U Of M) 764-9440 31 Apartments 1 Hunter Heidi 665-5012 2*Tripp Chuck 3*Charker J 4 Murphy Jean 973-2081 5*Potter Thos 662-2375 ZIP CODE 48104 33 Apartments 1 No Return 2*Stark Mary 996-0691 3*Clark Amos 4 Smith Bruce 761-3403 35*Meda Al 665-7371			
*Edwards Douglas 3*Mendelson Andrew D 4*Funk S 5 Apartments 1 Zack Jeffrey 994-9104 2*Rosenson Jane 995-1981 3 Rediess Brenda 665-4290 4*Ford Paul 789-8065 5*Marting Paul 0 U Of M Staff Parking Lot 3 Apartments 1*Law Carolyn E 662-6683 2*Lusher S 3*Seitz Jim 769-8414 4*Flanagan Robt 5*Wood Steve 6 Griffith Lori 663-2867 7 Vacant 8*Moriarty Pat 995-4732 9*Mill Steve 10 Vacant 11*Mierzwa Terry 12*Colenback Tim *Etz David 14*Beilke Steve 662-6725 16 Good Michelle 662-7224 30 U Of M (Human Performance Center) 764-0186 Center For Research On Social Organization 764-7487 Psychology Dept (U Of M) 764-9440 31 Apartments 1 Hunter Heidi 665-5012 2*Tripp Chuck 3*Charker J 4 Murphy Jean 973-2081 5*Potter Thos 662-2375 ZIP CODE 48104 33 Apartments 1 No Return 2*Stark Mary 996-0691 3*Clark Amos 4 Smith Bruce 761-3403 35*Meda Al 665-7371	4 Apartr	nents	0004 0055
2*Robenson Jane 950-1501 3 Rediess Brenda 665-4290 4*Ford Paul 769-6065 5*Marting Paul 0 U Of M Staff Parking Lot 3 Apartments 1*Law Carolyn E 662-6683 2*Lusher S 3*Seitz Jim 769-8414 4*Flanagan Robt 5*Wood Steve 6 Griffith Lori 663-2867 7 Vacant 8*Moriarty Pat 995-4732 9*Mill Steve 10 Vacant 11*Mierzwa Terry 12*Colenback Tim *Etz David 14*Beilke Steve 662-6725 16 Good Michelle 662-7224 30 U Of M (Human Performance Center) 764-0186 Center For Research On Social Organization 764-7487 Psychology Dept (U Of M) 764-9440 31 Apartments 1 Hunter Heidi 665-5012 2*Tripp Chuck 3*Chawter J 4 Murphy Jean 973-2081 5*Potter Thos 662-2375 ZIP CODE 48104 33 Apartments 1 No Return 2*Stark Mary 996-0691 3*Clark Amos 4 Smith Bruce 761-3403 35*Meda Al 665-7371	1 Ledfo	arde Douglas	5024
2*Robenson Jane 950-1501 3 Rediess Brenda 665-4290 4*Ford Paul 769-6065 5*Marting Paul 0 U Of M Staff Parking Lot 3 Apartments 1*Law Carolyn E 662-6683 2*Lusher S 3*Seitz Jim 769-8414 4*Flanagan Robt 5*Wood Steve 6 Griffith Lori 663-2867 7 Vacant 8*Moriarty Pat 995-4732 9*Mill Steve 10 Vacant 11*Mierzwa Terry 12*Colenback Tim *Etz David 14*Beilke Steve 662-6725 16 Good Michelle 662-7224 30 U Of M (Human Performance Center) 764-0186 Center For Research On Social Organization 764-7487 Psychology Dept (U Of M) 764-9440 31 Apartments 1 Hunter Heidi 665-5012 2*Tripp Chuck 3*Chawter J 4 Murphy Jean 973-2081 5*Potter Thos 662-2375 ZIP CODE 48104 33 Apartments 1 No Return 2*Stark Mary 996-0691 3*Clark Amos 4 Smith Bruce 761-3403 35*Meda Al 665-7371	3+ Men	delson Andrew D	THE VALUE
2*Robenson Jane 950-1501 3 Rediess Brenda 665-4290 4*Ford Paul 769-6065 5*Marting Paul 0 U Of M Staff Parking Lot 3 Apartments 1*Law Carolyn E 662-6683 2*Lusher S 3*Seitz Jim 769-8414 4*Flanagan Robt 5*Wood Steve 6 Griffith Lori 663-2867 7 Vacant 8*Moriarty Pat 995-4732 9*Mill Steve 10 Vacant 11*Mierzwa Terry 12*Colenback Tim *Etz David 14*Beilke Steve 662-6725 16 Good Michelle 662-7224 30 U Of M (Human Performance Center) 764-0186 Center For Research On Social Organization 764-7487 Psychology Dept (U Of M) 764-9440 31 Apartments 1 Hunter Heidi 665-5012 2*Tripp Chuck 3*Chawter J 4 Murphy Jean 973-2081 5*Potter Thos 662-2375 ZIP CODE 48104 33 Apartments 1 No Return 2*Stark Mary 996-0691 3*Clark Amos 4 Smith Bruce 761-3403 35*Meda Al 665-7371	4*Funk	S	
2*Robenson Jane 950-1501 3 Rediess Brenda 665-4290 4*Ford Paul 769-6065 5*Marting Paul 0 U Of M Staff Parking Lot 3 Apartments 1*Law Carolyn E 662-6683 2*Lusher S 3*Seitz Jim 769-8414 4*Flanagan Robt 5*Wood Steve 6 Griffith Lori 663-2867 7 Vacant 8*Moriarty Pat 995-4732 9*Mill Steve 10 Vacant 11*Mierzwa Terry 12*Colenback Tim *Etz David 14*Beilke Steve 662-6725 16 Good Michelle 662-7224 30 U Of M (Human Performance Center) 764-0186 Center For Research On Social Organization 764-7487 Psychology Dept (U Of M) 764-9440 31 Apartments 1 Hunter Heidi 665-5012 2*Tripp Chuck 3*Chawter J 4 Murphy Jean 973-2081 5*Potter Thos 662-2375 ZIP CODE 48104 33 Apartments 1 No Return 2*Stark Mary 996-0691 3*Clark Amos 4 Smith Bruce 761-3403 35*Meda Al 665-7371	15 Aparts	ments	
2*Robenson Jane 950-1501 3 Rediess Brenda 665-4290 4*Ford Paul 769-6065 5*Marting Paul 0 U Of M Staff Parking Lot 3 Apartments 1*Law Carolyn E 662-6683 2*Lusher S 3*Seitz Jim 769-8414 4*Flanagan Robt 5*Wood Steve 6 Griffith Lori 663-2867 7 Vacant 8*Moriarty Pat 995-4732 9*Mill Steve 10 Vacant 11*Mierzwa Terry 12*Colenback Tim *Etz David 14*Beilke Steve 662-6725 16 Good Michelle 662-7224 30 U Of M (Human Performance Center) 764-0186 Center For Research On Social Organization 764-7487 Psychology Dept (U Of M) 764-9440 31 Apartments 1 Hunter Heidi 665-5012 2*Tripp Chuck 3*Chawter J 4 Murphy Jean 973-2081 5*Potter Thos 662-2375 ZIP CODE 48104 33 Apartments 1 No Return 2*Stark Mary 996-0691 3*Clark Amos 4 Smith Bruce 761-3403 35*Meda Al 665-7371	1 Zack	Jeffrey 994-9104	12 Brown Su
4*Ford Paul 769-6065 5*Marting Paul 0 U Of M Staff Parking Lot 3 Apartments 1*Law Carolyn E 662-6683 2*Lusher S 3*Seitz Jim 769-8414 4*Flanagan Robt 5*Wood Steve 6 Griffith Lori 663-2867 7 Vacant 8*Moriarty Pat 995-4732 9*Mill Steve 10 Vacant 11*Mierzwa Terry 12*Colenback Tim *Etz David 14*Beilke Steve 662-6725 16 Good Michelle 662-7224 30 U Of M (Human Performance Center) 764-0186 Center For Research On Social Organization 764-7487 Psychology Dept (U Of M) 764-9440 31 Apartments 1 Hunter Heidi 665-5012 2*Tripp Chuck 3*Chawter J 4 Murphy Jean 973-2081 5*Potter Thos 662-2375 ZIP CODE 48104 33 Apartments 1 No Return 2*Stark Mary 996-0691 3*Clark Amos 4 Smith Bruce 761-3403 35*Meda Al 665-7371	Z*ROse	nson Jane 990-1901	
0 U Of M Staff Parking Lot 3 Apartments 1*Law Carolyn E 662-6683 2*Lusher S 3*Seitz Jim 769-8414 4*Flanagan Robt 5*Wood Steve 6 Griffith Lori 663-2867 7 Vacant 8*Moriarty Pat 995-4732 9*Mill Steve 10 Vacant 11*Mierzwa Terry 12*Colenback Tim *Etz David 14*Beilke Steve 662-6725 16 Good Michelle 662-7224 30 U Of M (Human Performance Center) 764-0186 Center For Research On Social Organization 764-7487 Psychology Dept (U Of M) 764-9440 31 Apartments 1 Hunter Heidi 665-5012 2*Tripp Chuck 3*Chawter J 4 Murphy Jean 973-2081 5*Potter Thos 662-2375 ZIP CODE 48104 33 Apartments 1 No Return 2*Stark Mary 996-0691 3*Clark Amos 4 Smith Bruce 761-3403 35*Meda Al 665-7371	3 Redie	Baul 760 6005	
0 U Of M Staff Parking Lot 3 Apartments 1*Law Carolyn E 662-6683 2*Lusher S 3*Seitz Jim 769-8414 4*Flanagan Robt 5*Wood Steve 6 Griffith Lori 663-2867 7 Vacant 8*Moriarty Pat 995-4732 9*Mill Steve 10 Vacant 11*Mierzwa Terry 12*Colenback Tim *Etz David 14*Beilke Steve 662-6725 16 Good Michelle 662-7224 30 U Of M (Human Performance Center) 764-0186 Center For Research On Social Organization 764-7487 Psychology Dept (U Of M) 764-9440 31 Apartments 1 Hunter Heidi 665-5012 2*Tripp Chuck 3*Chawter J 4 Murphy Jean 973-2081 5*Potter Thos 662-2375 ZIP CODE 48104 33 Apartments 1 No Return 2*Stark Mary 996-0691 3*Clark Amos 4 Smith Bruce 761-3403 35*Meda Al 665-7371	4*Ford	Faul 769-6065	Linger and
3 Apartments 1*Law Carolyn E 662-6683 2*Lusher S 3*Seitz Jim 769-8414 4*Flanagan Robt 5*Wood Steve 6 Griffith Lori 663-2867 7 Vacant 8*Moriarty Pat 995-4732 9*Mill Steve 10 Vacant 11*Mierwa Terry 12*Colenback Tim *Etz David 14*Beilke Steve 662-6725 16 Good Michelle 662-7224 30 U Of M (Human Performance Center) 764-0186 Center For Research On Social Organization 764-7487 Psychology Dept (U Of M) 764-9440 31 Apartments 1 Hunter Heidi 665-5012 2*Tripp Chuck 3*Chawter J 4 Murphy Jean 973-2081 5*Potter Thos 662-2375 ZIP CODE 48104 33 Apartments 1 No Return 2*Stark Mary 996-0691 3*Clark Amos 4 Smith Bruce 761-3403 35*Meda Al 665-7371	20 U Of	M Staff Parking Lo	Dig Stants Get
1*Law Carolyn E 662-6683 2*Lusher S 3*Seitz Jim 769-8414 4*Flanagan Robt 5*Wood Steve 6 Griffith Lori 663-2867 7 Vacant 8*Moriarty Pat 995-4732 9*Mill Steve 10 Vacant 11*Mierzwa Terry 12*Colenback Tim *Etz David 14*Beilke Steve 662-6725 16 Good Michelle 662-7224 30 U Of M (Human Performance Center) 764-0186 Center For Research On Social Organization 764-7487 Psychology Dept (U Of M) 764-9440 31 Apartments 1 Hunter Heidi 665-5012 2*Tripp Chuck 3*Chawter J 4 Murphy Jean 973-2081 5*Potter Thos 662-2375 ZIP CODE 48104 33 Apartments 1 No Return 2*Stark Mary 996-0691 3*Clark Amos 4 Smith Bruce 761-3403 35*Meda Al 665-7371	23 Aparts	ments	27 Apartmen
2*Lusher S 3*Seitz Jim 769-8414 4*Flanagan Robt 5*Wood Steve 6 Griffith Lori 663-2867 7 Vacant 8*Moriarty Pat 995-4732 9*Mill Steve 10 Vacant 11*Mierzwa Terry 12*Colenback Tim *Etz David 14*Beilke Steve 662-6725 16 Good Michelle 662-7224 30 U Of M (Human Performance Center) 764-0186 Center For Research On Social Organization 764-7487 Psychology Dept (U Of M) 764-9440 31 Apartments 1 Hunter Heidi 665-5012 2*Tripp Chuck 3*Chawter J 4 Murphy Jean 973-2081 5*Potter Thos 662-2375 ZIP CODE 48104 33 Apartments 1 No Return 2*Stark Mary 996-0691 3*Clark Amos 4 Smith Bruce 761-3403 35*Meda Al 665-7371	1*Law	Carolyn E 662-6683	
3*Seitz Jim 769-8414 4*Flanagan Robt 5*Wood Steve 6 Griffith Lori 663-2867 7 Vacant 8*Moriarty Pat 995-4732 9*Mill Steve 10 Vacant 11*Mierzwa Terry 12*Colenback Tim *Etz David 14*Beilke Steve 662-6725 16 Good Michelle 662-724 30 U Of M (Human Performance Center) 764-0186 Center For Research On Social Organization 764-7487 Psychology Dept (U Of M) 764-9440 31 Apartments 1 Hunter Heidi 665-5012 2*Tripp Chuck 3*Chawter J 4 Murphy Jean 973-2081 5*Potter Thos 662-2375 ZIP CODE 48104 33 Apartments 1 No Return 2*Stark Mary 996-0691 3*Clark Amos 4 Smith Bruce 761-3403 35*Meda Al 665-7371	241.110	LOP N	
4*Flanagan Robt 5*Wood Steve 6 Griffith Lori 663-2867 7 Vacant 8*Moriarty Pat 995-4732 9*Mill Steve 10 Vacant 11*Mierwa Terry 12*Colenback Tim *Etz David 14*Beilke Steve 662-6725 16 Good Michelle 662-7224 30 U Of M (Human Performance Center) 764-0186 Center For Research On Social Organization 764-7487 Psychology Dept (U Of M) 764-9440 31 Apartments 1 Hunter Heidi 665-5012 2*Tripp Chuck 3*Chawter J 4 Murphy Jean 973-2081 5*Potter Thos 662-2375 ZIP CODE 48104 33 Apartments 1 No Return 2*Stark Mary 996-0691 3*Clark Amos 4 Smith Bruce 761-3403 35*Meda Al 665-7371	3*Seitz	z Jim 769-8414	3 Davidsor
6 Griffith Lori 663-2867 7 Vacant 8★Moriarty Pat 995-4732 9★Mill Steve 10 Vacant 11★Mierzwa Terry 12★Colenback Tim ★Etz David 14★Beilke Steve 662-6725 16 Good Michelle 662-7224 30 U Of M (Human Performance Center) 764-0186 Center For Research On Social Organization 764-7487 Psychology Dept (U Of M) 764-9440 31 Apartments 1 Hunter Heidi 665-5012 2★Tripp Chuck 3★Chawter J 4 Murphy Jean 973-2081 5★Potter Thos 662-2375 ZIP CODE 48104 33 Apartments 1 No Return 2★Stark Mary 996-0691 3★Clark Amos 4 Smith Bruce 761-3403 35★Meda Al 665-7371	4 ★ Flan	agan Robt	4 * Worlay
7 Vacant 8★Moriarty Pat 995-4732 9★Mill Steve 10 Vacant 11★Mierzwa Terry 12★Colenback Tim ★Etz David 14★Beilke Steve 662-6725 16 Good Michelle 662-7224 30 U Of M (Human Performance Center) 764-0186 Center For Research On Social Organization 764-7487 Psychology Dept (U Of M) 764-9440 31 Apartments 1 Hunter Heidi 665-5012 2★Tripp Chuck 3★Chawter J 4 Murphy Jean 973-2081 5★Potter Thos 662-2375 ZIP CODE 48104 33 Apartments 1 No Return 2★Stark Mary 996-0691 3★Clark Amos 4 Smith Bruce 761-3403 35★Meda Al 665-7371			S Maistor
8*Moriarty Pat 995-4732 9*Mill Steve 10 Vacant 11*Mierwa Terry 12*Colenback Tim *Etz David 14*Beilke Steve 662-6725 16 Good Michelle 662-7224 30 U Of M (Human Performance Center) 764-0186 Center For Research On Social Organization 764-7487 Psychology Dept (U Of M) 764-9440 31 Apartments 1 Hunter Heidi 665-5012 2*Tripp Chuck 3*Chawter J 4 Murphy Jean 973-2081 5*Potter Thos 662-2375 ZIP CODE 48104 33 Apartments 1 No Return 2*Stark Mary 996-0691 3*Clark Amos 4 Smith Bruce 761-3403 35*Meda Al 665-7371			
9★Mill Steve 10 Vacant 11★Mierzwa Terry 12★Colenback Tim ★Etz David 14★Beilke Steve 662-6725 16 Good Michelle 662-7224 30 U Of M (Human Performance Center) 764-0186 Center For Research On Social Organization 764-7487 Psychology Dept (U Of M) 764-9440 31 Apartments 1 Hunter Heidi 665-5012 2★Tripp Chuck 3★Chawter J 4 Murphy Jean 973-2081 5★Potter Thos 662-2375 ZIP CODE 48104 33 Apartments 1 No Return 2★Stark Mary 996-0691 3★Clark Amos 4 Smith Bruce 761-3403 35★Meda Al 665-7371			
10 Vacant 11*Mierzwa Terry 12*Colenback Tim *Etz David 14*Beilke Steve 662-6725 16 Good Michelle 662-7224 30 U Of M (Human Performance Center) 764-0186 Center For Research On Social Organization 764-7487 Psychology Dept (U Of M) 764-9440 31 Apartments 1 Hunter Heidi 665-5012 2*Tripp Chuck 3*Chawter J 4 Murphy Jean 973-2081 5*Potter Thos 662-2375 ZIP CODE 48104 33 Apartments 1 No Return 2*Stark Mary 996-0691 3*Clark Amos 4 Smith Bruce 761-3403 35*Meda Al 665-7371	9+Mill	Ctore	
11*Mierzwa Terry 12*Colenback Tim *Etz David 14*Beilke Steve 662-6725 16 Good Michelle 662-7224 30 U Of M (Human Performance Center) 764-0186 Center For Research On Social Organization 764-7487 Psychology Dept (U Of M) 764-9440 31 Apartments 1 Hunter Heidi 665-5012 2*Tripp Chuck 3*Chawter J 4 Murphy Jean 973-2081 5*Potter Thos 662-2375 ZIP CODE 48104 33 Apartments 1 No Return 2*Stark Mary 996-0691 3*Clark Amos 4 Smith Bruce 761-3403 35*Meda Al 665-7371	10 Vac	ant	
12*Colenback Tim *Etz David 14*Beilke Steve 662-6725 16 Good Michelle 662-7224 30 U Of M (Human Performance Center) 764-0186 Center For Research On Social Organization 764-7487 Psychology Dept (U Of M) 764-9440 31 Apartments 1 Hunter Heidi 665-5012 2*Tripp Chuck 3*Chawter J 4 Murphy Jean 973-2081 5*Potter Thos 662-2375 ZIP CODE 48104 33 Apartments 1 No Return 2*Stark Mary 996-0691 3*Clark Amos 4 Smith Bruce 761-3403 35*Meda Al 665-7371	11+Mi	erzwa Terry	101+11 55
*Etz David 14*Beilke Steve 662-6725 16 Good Michelle 662-7224 30 U Of M (Human Performance Center) 764-0186 Center For Research On Social Organization 764-7487 Psychology Dept (U Of M) 764-9440 31 Apartments 1 Hunter Heidi 665-5012 2*Tripp Chuck 3*Chawter J 4 Murphy Jean 973-2081 5*Potter Thos 662-2375 ZIP CODE 48104 33 Apartments 1 No Return 2*Stark Mary 996-0691 3*Clark Amos 4 Smith Bruce 761-3403 35*Meda Al 665-7371	12+Col	lenback Tim	stral, EQ4
16 Good Michelle 662-7224 30 U Of M (Human Performance Center) 764-0186 Center For Research On Social Organization 764-7487 Psychology Dept (U Of M) 764-9440 31 Apartments 1 Hunter Heidi 665-5012 2*Tripp Chuck 3*Chawter J 4 Murphy Jean 973-2081 5*Potter Thos 662-2375 ZIP CODE 48104 33 Apartments 1 No Return 2*Stark Mary 996-0691 3*Clark Amos 4 Smith Bruce 761-3403 35*Meda Al 665-7371	*Etz	David	
30 U Of M (Human Performance Center) 764-0186 Center For Research On Social Organization 764-7487 Psychology Dept (U Of M) 764-9440 31 Apartments 1 Hunter Heidi 665-5012 2*Tripp Chuck 3*Chawter J 4 Murphy Jean 973-2081 5*Potter Thos 662-2375 ZIP CODE 48104 33 Apartments 1 No Return 2*Stark Mary 996-0691 3*Clark Amos 4 Smith Bruce 761-3403 35*Meda Al 665-7371	14★Bei	ilke Steve 662-6725	
764-0186 Center For Research On Social Organization 764-7487 Psychology Dept (U Of M) 764-9440 31 Apartments 1 Hunter Heidi 665-5012 2*Tripp Chuck 3*Chawter J 4 Murphy Jean 973-2081 5*Potter Thos 662-2375 ZIP CODE 48104 33 Apartments 1 No Return 2*Stark Mary 996-0691 3*Clark Amos 4 Smith Bruce 761-3403 35*Meda Al 665-7371	16 Goo	d Michelle 662-7224	106 Burnet
Center For Research On Social Organization 764-7487 Psychology Dept (U Of M) 764-9440 31 Apartments 1 Hunter Heidi 665-5012 2*Tripp Chuck 3*Chawter J 4 Murphy Jean 973-2081 5*Potter Thos 662-2375 ZIP CODE 48104 33 Apartments 1 No Return 2*Stark Mary 996-0691 3*Clark Amos 4 Smith Bruce 761-3403 35*Meda Al 665-7371			ance Center)
Organization 764-7487 Psychology Dept (U Of M) 764-9440 31 Apartments 1 Hunter Heidi 665-5012 2*Tripp Chuck 3*Chawter J 4 Murphy Jean 973-2081 5*Potter Thos 662-2375 ZIP CODE 48104 33 Apartments 1 No Return 2*Stark Mary 996-0691 3*Clark Amos 4 Smith Bruce 761-3403 35*Meda Al 665-7371	764-0	For Bornet Or	Social
Psychology Dept (U Of M) 764-9440 31 Apartments 1 Hunter Heidi 665-5012 2*Tripp Chuck 3*Chawter J 4 Murphy Jean 973-2081 5*Potter Thos 662-2375 ZIP CODE 48104 33 Apartments 1 No Return 2*Stark Mary 996-0691 3*Clark Amos 4 Smith Bruce 761-3403 35*Meda Al 665-7371	Cente	nization 764 7497	Social
31 Apartments 1 Hunter Heidi 665-5012 2*Tripp Chuck 3*Chawter J 4 Murphy Jean 973-2081 5*Potter Thos 662-2375 ZIP CODE 48104 33 Apartments 1 No Return 2*Stark Mary 996-0691 3*Clark Amos 4 Smith Bruce 761-3403 35*Meda Al 665-7371	Pauch	ology Dept (II Of N	1) 764-9440
1 Hunter Heidi 665-5012 2*Tripp Chuck 3*Chawter J 4 Murphy Jean 973-2081 5*Potter Thos 662-2375 ZIP CODE 48104 33 Apartments 1 No Return 2*Stark Mary 996-0691 3*Clark Amos 4 Smith Bruce 761-3403 35*Meda Al 665-7371			113 Christian
2*Tripp Chuck 3*Chawter J 4 Murphy Jean 973-2081 5*Potter Thos 662-2375 ZIP CODE 48104 33 Apartments 1 No Return 2*Stark Mary 996-0691 3*Clark Amos 4 Smith Bruce 761-3403 35*Meda Al 665-7371	1 Hun	ter Heidi 665-5012	
4 Murphy Jean 973-2081 5*Potter Thos 662-2375 ZIP CODE 48104 33 Apartments 1 No Return 2*Stark Mary 996-0691 3*Clark Amos 4 Smith Bruce 761-3403 35*Meda Al 665-7371		- Chuck	138 No Re
4 Murphy Jean 973-2081 5*Potter Thos 662-2375 ZIP CODE 48104 33 Apartments 1 No Return 2*Stark Mary 996-0691 3*Clark Amos 4 Smith Bruce 761-3403 35*Meda Al 665-7371	3*Cha	wter J anol edia	
5*Potter Thos 662-2375 ZIP CODE 48104 33 Apartments 1 No Return 2*Stark Mary 996-0691 3*Clark Amos 4 Smith Bruce 761-3403 35*Meda Al 665-7371	4 Mur	phy Jean 973-2081	I.T. Mars
ZIP CODE 48104 33 Apartments 1 No Return 2*Stark Mary 996-0691 3*Clark Amos 4 Smith Bruce 761-3403 35*Meda Al 665-7371	5+Pot	ter Thes 662.2375	
1 No Return 2*Stark Mary 996-0691 3*Clark Amos 4 Smith Bruce 761-3403 35*Meda Al 665-7371	ZIP CO	DE 48104	
1 No Return 2*Stark Mary 996-0691 3*Clark Amos 4 Smith Bruce 761-3403 35*Meda Al 665-7371	333 Apar	tments	
3★Clark Amos 4 Smith Bruce 761-3403 35★Meda Al 665-7371	1 No	Return	
4 Smith Bruce 761-3403 35*Meda Al 665-7371	2*Sta	rk Mary 996-0691	
35*Meda Al 665-7371	3#Cla	rk Amos	O man
			SPALO



Cross Street

-

<u>Source</u> Polk's City Directory

Packard Street 1974

PACKARD ST—Contd 2★Dudley Linda 3★Edwards Joan 4 Blain Donald 5 Priest N E 120 Van Curler Donald E 126 Apartments 1 Bartel Michl 2★Ellis Wayne 3★Hochman Richd D 4★Judd John S 4TH AV INTERSECTS 200 Wiggins Stanley P 761.4312 Morgan Wm L Murphy J Shelton 209 Bell Clark © 665.8117 214 Wiese Johanna M NO8-8620 215 Floyd Byron C optometrist 663-2425 216★Blakeney Laurie 217★Sobieray Danl 219 Vacant 220 Eugene Dora Mrs © NO3-2550 Theodoridou Gesthimane Mrs 220 Eugene Dora Mrs © NO2-0342 ★ Anaqnost A ★ Batha Robt J 228 O'Brien Rose A NO2-5269 S 5TH AV INTERSECTS 305 Aquinto Vincent NO3-4037 306★Maland Charles J 665-7924 307 Elsereno Apartments 1★Whitmore Craig 2★Ferency Wm 3★Steeg Manfred 4★Meade P 5★Harwood Bruce T 6★Phillips K 308 Hoag Apartments 1 Vacant 2★Kobashigawa Ben 4★Giszczak Michl 5★Bulter Jeffrey 6★Ducore John 7★Ballantyne Bruce 309★Brauer Liz ★Philipp John 314 Apartments 1★Sharma Rita 769-2757 3★Peters Mike 4 Madry Alan 315 Apartments 1 Barret D 2★Clark John 3★Stouji Robt 4★Miyawaki Thos 5★Salay Susan 6★Mc Guire W Michl	
2*Dudley Linda 3*Edwards Joan 4 Blain Donald 5 Priest N E 120 Van Curler Donald E 126 Apartments 1 Bartel Michl 2*Ellis Wayne 3*Hochman Richd D 4*Judd John S 4TH AV INTERSECTS 200 Wiggins Stanley P 761-4312 Morgan Wm L Murphy J Shelton 209 Bell Clark © 665-8117 214 Wiese Johanna M NO8-8620 215 Floyd Byron C optometrist 663-2425 216*Blakeney Laurie 217*Sobieray Danl 219 Vacant 220 Eugene Dora Mrs © NO3-2550 Theodoridou Gesthimane Mrs 226 Warner Alvina W Mrs © NO2-0342 * Anaqnost A * Batha Robt J 228 O'Brien Rose A NO2-5269 S 5TH AV INTERSECTS 305 Aquinto Vincent NO3-4037 306*Maland Charles J 665-7924 307 Elsereno Apartments 1*Whitmore Craig 2*Ferency Wm 3*Steeg Manfred 4*Meade P 5*Harwood Bruce T 6*Phillips K 308 Hoag Apartments 1 Vacant 2*Kobashigawa Ben 4*Giszczak Michl 5*Butler Jeffrey 6*Ducore John 7*Ballantyne Bruce 309*Brauer Liz *Philippo John 314 Apartments 1*Sancrainte Mark 2*Sharma Rita 769-2757 3*Peters Mike 4 Madry Alan 315 Apartments 1 Barret D 2*Demock P 3*Kaurselin Wendy 4*Grady Mike 5*Pitydak P 323 Apartments 1 Reiflu David 2*Clark John 3*Bouair Robt 4*Miyawaki Thos 5*Salay Susan	PACKARD ST Contd
3* Edwards Joan 4 Blain Donald 5 Priest N E 120 Van Curler Donald E 126 Apartments 1 Bartel Michl 2* Ellis Wayne 3* Hochman Richd D 4* Judd John S 4TH AV INTERSECTS 200 Wiggins Stanley P 761-4312 Morgan Wm L Murphy J Shelton 209 Bell Clark © 665-8117 214 Wiese Johanna M NO8-8620 215 Floyd Byron C optometrist 663-2425 216 * Blakeney Laurie 217* Sobieray Danl 219 Vacant 220 Eugene Dora Mrs © NO3-2550 Theodoridou Gesthimane Mrs 226 Warner Alvina W Mrs © NO2-0342 * Anaqnost A * Batha Robt J 228 O'Brien Rose A NO2-5269 S 5TH AV INTERSECTS 305 Aquinto Vincent NO3-4037 306* Maland Charles J 665-7924 307 Elsereno Apartments 1* Whitmore Craig 2* Ferency Wm 3* Steeg Manfred 4* Meade P 5* Harwood Bruce T 6* Phillips K 308 Hoag Apartments 1 Vacant 2* Kobashigawa Ben 4* Giszczak Michl 5* Butler Jeffrey 6* Ducore John 7* Ballantyne Bruce 309* Brauer Liz * Philipo John 314 Apartments 1* Sancrainte Mark 2* Sharma Rita 769-2757 3* Peters Mike 4 Madry Alan 315 Apartments 1 Barret D 2* Demock P 3* Kaurselin Wendy 4* Grady Mike 5* Pitydak P 323 Apartments 1 Reiflu David 2* Clark John 3* Bouair Robt 4 Miyawaki Thos 5* Salay Susan	2 Dudley Linda
 4 Blain Donald 5 Priest N E 120 Van Curler Donald E 126 Apartments Bartel Michl 2*Ellis Wayne 3*Hochman Richd D 4*Judd John S 4TH AV INTERSECTS 200 Wiggins Stanley P 761-4312 Morgan Wm L Murphy J Shelton 209 Bell Clark © 665-8117 214 Wiese Johanna M NO8-8620 215 Floyd Byron C optometrist 663-2425 216*Blakeney Laurie 217*Sobieray Danl 219 Vacant 220 Eugene Dora Mrs © NO3-2550 Theodoridou Gesthimane Mrs 226 Warner Alvina W Mrs © NO2-0342 * Anaqnost A * Batha Robt J 228 O'Brien Rose A NO2-5269 S 5TH AV INTERSECTS 206 Aquinto Vincent NO3-4037 306 * Maland Charles J 665-7924 307 Elsereno Apartments 1* Whitmore Craig 2* Ferency Wm 3* Steeg Manfred 4* Meade P 5* Harwood Bruce T 6* Phillips K 308 Hoag Apartments 1 Vacant 2* Kobashigawa Ben 4* Giszczak Michl 5* Butler Jeffrey 6* Ducore John 7* Ballantyne Bruce 309* Brauer Liz * Philippo John 314 Apartments 1 Sarret D 2* Demock P 3* Kaurselin Wendy 4* Grady Mike 5* Pitydak P 323 Apartments 1 Reiflu David 2* Clark John 3* Bouair Robt 4 Miyawaki Thos 5* Salay Susan 	
5 Priest N E 120 Van Curler Donald E 126 Apartments 1 Bartel Michl 2*Ellis Wayne 3*Hochman Richd D 4*Judd John S 4TH AV INTERSECTS 200 Wiggins Stanley P 761-4312 Morgan Wm L Murphy J Shelton 209 Bell Clark © 665-8117 214 Wiese Johanna M NO8-8620 215 Floyd Byron C optometrist 663-2425 216*Blakeney Laurie 217*Sobieray Danl 219 Vacant 220 Eugene Dora Mrs © NO3-2550 Theodoridou Gesthimane Mrs 226 Warner Alvina W Mrs © NO2-0342 * Anaqnost A * Batha Robt J 226 Warner Alvina W Mrs © NO2-0342 * Anaqnost A * Batha Robt J 226 Warner Alvina W Mrs © NO2-0342 * Anaqnost A * Batha Robt J 226 Warner Alvina W Mrs © NO2-0342 * Anaqnost A * Batha Robt J 226 Warner Alvina W Mrs © NO2-0342 * Anaqnost A * Batha Robt J 226 Warner Alvina W Mrs © NO2-0342 * Anaqnost A * Batha Robt J 226 Warner Alvina W Mrs © NO2-0342 * Anaqnost A * Batha Robt J 226 Warner Alvina W Mrs © NO2-0342 * Anaqnost A * Batha Robt J 226 Warner Alvina W Mrs © NO2-0342 * Anaqnost A * Batha Robt J 226 Warner Alvina W Mrs © NO2-0342 * Anaqnost A * Batha Robt J 226 Warner Alvina W Mrs © NO2-0342 * Anaqnost A * Batha Robt J 226 Warner Karner K	
 120 Van Curler Donald E 126 Apartments Bartel Michl * Ellis Wayne * Hochman Richd D * Judd John S 4TH AV INTERSECTS 200 Wiggins Stanley P 761-4312 Morgan Wm L Murphy J Shelton 209 Bell Clark © 665-8117 214 Wiese Johanna M NO8-8620 215 Floyd Byron C optometrist 663-2425 216 * Blakeney Laurie 217 * Sobieray Danl 219 Vacant 220 Eugene Dora Mrs © NO3-2550 Theodoridou Gesthimane Mrs 226 Warner Alvina W Mrs © NO2-0342 * Anaqnost A * Batha Robt J 228 Warner Alvina W Mrs © NO2-0342 * Anaqnost A * Batha Robt J 228 O'Brien Rose A NO2-5269 S 5TH AV INTERSECTS 305 Aquinto Vincent NO3-4037 306 * Maland Charles J 665-7924 307 Elsereno Apartments 1 * Whitmore Craig 2 * Ferency Wm 3 * Steeg Manfred 4 * Meade P 5 * Harwood Bruce T 6 * Phillips K 308 Hoag Apartments 1 Vacant 2 * Kobashigawa Ben 4 * Giszczak Michl 5 * Butler Jeffrey 6 * Ducore John 7 * Ballantyne Bruce 309 * Brauer Liz * Philippo John 314 Apartments 1 * Sancrainte Mark 2 * Sharma Rita 769-2757 3 * Peters Mike 4 Madry Alan 315 Apartments 1 Reiflu David 2 * Clark John 3 * Bouair Robt 4 * Miyawaki Thos 5 * Salay Susan 	
 126 Apartments Bartel Michl # Ellis Wayne # Hochman Richd D # Judd John \$ 4TH AV INTERSECTS 200 Wiggins Stanley P 761-4312 Morgan Wm L Murphy J Shelton 209 Bell Clark © 665-8117 214 Wiese Johanna M NO8-8620 215 Floyd Byron C optometrist 663-2425 216 * Blakeney Laurie 217 * Sobieray Danl 219 Vacant 220 Eugene Dora Mrs © NO3-2550 Theodoridou Gesthimane Mrs 226 Warner Alvina W Mrs © NO2-0342 * Anaqnost A * Batha Robt J 228 O'Brien Rose A NO2-5269 \$ 5TH AV INTERSECTS 305 Aquinto Vincent NO3-4037 306* Maland Charles J 665-7924 307 Elsereno Apartments 1 * Whitmore Craig 2 * Ferency Wm 3 * Steeg Manfred 4 * Meade P 5 * Harwood Bruce T 6 * Phillips K 308 Hoag Apartments 1 Vacant 2 * Kobashigawa Ben 4 * Giszczak Michl 5 * Butler Jeffrey 6 * Ducore John 7 * Ballantyne Bruce 309 * Brauer Liz * Philipo John 314 Apartments 1 * Sancrainte Mark 2 * Sharma Rita 769-2757 3 * Peters Mike 4 Madry Alan 315 Apartments 1 Barret D 2 * Demock P 3 * Kaurselin Wendy 4 * Grady Mike 5 * Pitydak P 323 Apartments 1 Reiflu David 2 * Clark John 3 * Bouair Robt 4 * Miyawaki Thos 5 * Salay Susan 	
<pre>1 Bartel Michl 2*Ellis Wayne 3*Hochman Richd D 4*Judd John S 4TH AV INTERSECTS 200 Wiggins Stanley P 761-4312 Morgan Wm L Murphy J Shelton 209 Bell Clark © 665-8117 214 Wiese Johanna M NO8-8620 215 Floyd Byron C optometrist 663-2425 216*Blakeney Laurie 217*Sobieray Danl 219 Vacant 220 Eugene Dora Mrs © NO3-2550 Theodoridou Gesthimane Mrs 226 Warner Alvina W Mrs © NO2-0342 *Anaqnost A *Batha Robt J 228 O'Brien Rose A NO2-5269 S 5TH AV INTERSECTS 305 Aquinto Vincent NO3-4037 306*Maland Charles J 665-7924 307 Elsereno Apartments 1*Whitmore Craig 2*Ferency Wm 3*Steeg Manfred 4*Meade P 5*Harwood Bruce T 6*Phillips K 308 Hoag Apartments 1 Vacant 2*Kobashigawa Ben 4*Giszczak Michl 5*Butler Jeffrey 6*Ducore John 7*Ballantyne Bruce 309*Brauer Liz *Philipp John 314 Apartments 1*Sancrainte Mark 2*Sharma Rita 769-2757 3*Peters Mike 4 Madry Alan 315 Apartments 1 Barret D 2*Demock P 3*Kaurselin Wendy 4*Grady Mike 5*Pitydak P 323 Apartments 1 Reiflu David 2*Clark John 3*Bouair Robt 4 Miyawaki Thos 5*Salay Susan</pre>	
2*Ellis Wayne 3*Hochman Richd D 4*Judd John S 4TH AV INTERSECTS 200 Wiggins Stanley P 761-4312 Morgan Wm L Murphy J Shelton 209 Bell Clark © 665-8117 214 Wiese Johanna M NO8-8620 215 Floyd Byron C optometrist 663-2425 216*Blakeney Laurie 217*Sobieray Danl 219 Vacant 220 Eugene Dora Mrs © NO3-2550 Theodoridou Gesthimane Mrs 226 Warner Alvina W Mrs © NO2-0342 *Anaqnost A * Batha Robt J 228 O'Brien Rose A NO2-5269 S 5TH AV INTERSECTS 305 Aquinto Vincent NO3-4037 306*Maland Charles J 665-7924 307 Elsereno Apartments 1*Whitmore Craig 2*Ferency Wm 3*Steeg Manfred 4*Meade P 5*Harwood Bruce T 6*Phillips K 308 Hoag Apartments 1 Vacant 2*Kobashigawa Ben 4*Giszczak Michl 5*Butler Jeffrey 6*Ducore John 7*Ballantyne Bruce 309*Brauer Liz *Philippo John 314 Apartments 1*Sancrainte Mark 2*Sharma Rita 769-2757 3*Peters Mike 4 Madry Alan 315 Apartments 1 Barret D 2*Demock P 3*Kaurselin Wendy 4*Grady Mike 5*Pitydak P 323 Apartments 1 Reiflu David 2*Clark John 3*Bouair Robt 4*Miyawaki Thos 5*Salay Susan	1 Bartel Michl
3★Hochman Richd D 4★Judd John S 4TH AV INTERSECTS 200 Wiggins Stanley P 761-4312 Morgan Wm L Murphy J Shelton 209 Bell Clark © 665-8117 214 Wiese Johanna M NO8-8620 215 Floyd Byron C optometrist 663-2425 216★Blakeney Laurie 217★Sobieray Danl 219 Vacant 220 Eugene Dora Mrs © NO3-2550 Theodoridou Gesthimane Mrs 226 Warner Alvina W Mrs © NO2-0342 ★Anaqnost A ★Batha Robt J 228 O'Brien Rose A NO2-5269 S 5TH AV INTERSECTS 305 Aquinto Vincent NO3-4037 306★Maland Charles J 665-7924 307 Elsereno Apartments 1★Whitmore Craig 2★Ferency Wm 3★Steeg Manfred 4★Meade P 5★Harwood Bruce T 6★Phillips K 308 Hoag Apartments 1 Vacant 2★Kobashigawa Ben 4★Giszczak Michl 5★Butler Jeffrey 6★Ducore John 7★Ballantyne Bruce 309★Brauer Liz ★Phillippo John 314 Apartments 1★Sancrainte Mark 2★Sharma Rita 769-2757 3★Peters Mike 4 Madry Alan 315 Apartments 1 Barret D 2★Demock P 3★Kauselin Wendy 4★Grady Mike 5★Pitydak P 323 Apartments 1 Reiflu David 2★Clark John 3★Bouair Robt 4★Miyawaki Thos 5★Salay Susan	
<pre>4 ★ Judd John S 4TH AV INTERSECTS 200 Wiggins Stanley P 761-4312 Morgan Wm L Murphy J Shelton 209 Bell Clark © 665-8117 214 Wiese Johanna M NO8-8620 215 Floyd Byron C optometrist 663-2425 216 ★ Blakeney Laurie 217 ★ Sobieray Danl 219 Vacant 220 Eugene Dora Mrs © NO3-2550 Theodoridou Gesthimane Mrs 226 Warner Alvina W Mrs © NO2-0342 ★ Anaqnost A ★ Batha Robt J 228 O'Brien Rose A NO2-5269 S 5TH AV INTERSECTS 305 Aquinto Vincent NO3-4037 306 ★ Maland Charles J 665-7924 307 Elsereno Apartments 1 ★ Whitmore Craig 2 ★ Ferency Wm 3 ★ Steeg Manfred 4 ★ Meade P 5 ★ Harwood Bruce T 6 ★ Phillips K 308 Hoag Apartments 1 Vacant 2 ★ Kobashigawa Ben 4 ★ Giszczak Michl 5 ★ Butler Jeffrey 6 ★ Ducore John 7 ★ Ballantyne Bruce 309 ★ Brauer Liz ★ Philippo John 314 Apartments 1 ★ Sancrainte Mark 2 ★ Sharma Rita 769-2757 3 ★ Peters Mike 4 Madry Alan 315 Apartments 1 Barret D 2 ★ Demock P 3 ★ Kaurselin Wendy 4 ★ Grady Mike 5 ★ Pitydak P 323 Apartments 1 Reiflu David 2 ★ Clark John 3 ★ Bouair Robt 4 ★ Miyawaki Thos 5 ★ Salay Susan</pre>	
 S 4TH AV INTERSECTS 200 Wiggins Stanley P 761-4312 Morgan Wm L Murphy J Shelton 209 Bell Clark © 665-8117 214 Wiese Johanna M NO8-8620 215 Floyd Byron C optometrist 663-2425 216★Blakeney Laurie 217★Sobieray Danl 219 Vacant 220 Eugene Dora Mrs © NO3-2550 Theodoridou Gesthimane Mrs 226 Warner Alvina W Mrs © NO2-0342 * Anaqnost A * Batha Robt J 228 O'Brien Rose A NO2-5269 S 5TH AV INTERSECTS 305 Aquinto Vincent NO3-4037 306★Maland Charles J 665-7924 307 Elsereno Apartments 1★Whitmore Craig 2★Ferency Wm 3★Steeg Manfred 4★Meade P 5★Harwood Bruce T 6★Phillips K 308 Hoag Apartments 1 Vacant 2★Kobashigawa Ben 4★Giszczak Michl 5★Butler Jeffrey 6★Ducore John 7★Ballantyne Bruce 309★Brauer Liz *Philippo John 314 Apartments 1★Sancrainte Mark 2★Sharma Rita 769-2757 3★Peters Mike 4 Madry Alan 315 Apartments 1 Barret D 2★Demock P 3★Kaurselin Wendy 4★Grady Mike 5★Pitydak P 323 Apartments 1 Reiffu David 2★Clark John 3★Bouair Robt 4★Miyawaki Thos 5★Salay Susan 	
 200 Wiggins Stanley P 761-4312 Morgan Wm L Murphy J Shelton 209 Bell Clark © 665-8117 214 Wiese Johanna M NO8-8620 215 Floyd Byron C optometrist 663-2425 216* Blakeney Laurie 217* Sobieray Danl 219 Vacant 220 Eugene Dora Mrs © NO3-2550 Theodoridou Gesthimane Mrs 226 Warner Alvina W Mrs © NO2-0342 * Anaqnost A * Batha Robt J 228 O'Brien Rose A NO2-5269 S 5TH AV INTERSECTS 305 Aquinto Vincent NO3-4037 306 * Maland Charles J 665-7924 307 Elsereno Apartments 1* Whitmore Craig 2* Ferency Wm 3* Steeg Manfred 4* Meade P 5* Harwood Bruce T 6* Phillips K 308 Hoag Apartments 1 Vacant 2* Kobashigawa Ben 4* Giszczak Michl 5* Butler Jeffrey 6* Ducore John 7* Ballantyne Bruce 309 * Brauer Liz * Philippo John 314 Apartments 1 * Sancrainte Mark 2* Sharma Rita 769-2757 3* Peters Mike 4 Madry Alan 315 Apartments 1 Barret D 2* Demock P 3* Kaurselin Wendy 4* Grady Mike 5* Pitydak P 323 Apartments 1 Reiflu David 2* Clark John 3* Bouair Robt 4* Miyawaki Thos 5* Salay Susan 	
Morgan Wm L Murphy J Shelton 209 Bell Clark © 665-8117 214 Wiese Johanna M NO8-8620 215 Floyd Byron C optometrist 663-2425 216★ Blakeney Laurie 217★Sobieray Danl 219 Vacant 220 Eugene Dora Mrs © NO3-2550 Theodoridou Gesthimane Mrs 226 Warner Alvina W Mrs © NO2-0342 * Anaqnost A * Batha Robt J 228 O'Brien Rose A NO2-5269 S 5TH AV INTERSECTS 305 Aquinto Vincent NO3-4037 306★ Maland Charles J 665-7924 307 Elsereno Apartments 1★ Whitmore Craig 2★ Ferency Wm 3★ Steeg Manfred 4★ Meade P 5★ Harwood Bruce T 6★ Phillips K 308 Hoag Apartments 1 Vacant 2★ Kobashigawa Ben 4★ Giszczak Michl 5★ Butler Jeffrey 6★ Ducore John 7★ Ballantyne Bruce 309★ Brauer Liz * Philipp John 314 Apartments 1 & Sancrainte Mark 2★ Sharma Rita 769-2757 3★ Peters Mike 4 Madry Alan 315 Apartments 1 Barret D 2★ Demock P 3★ Kaurselin Wendy 4★ Grady Mike 5★ Pitydak P 323 Apartments 1 Reiflu David 2★ Clark John 3★ Bouair Robt 4★ Miyawaki Thos 5★ Salay Susan	200 Wiggins Stanley P 761-4312
Murphy J Shelton 209 Bell Clark © 665-8117 214 Wiese Johanna M NO8-8620 215 Floyd Byron C optometrist 663-2425 216*Blakeney Laurie 217*Sobieray Danl 219 Vacant 220 Eugene Dora Mrs © NO3-2550 Theodoridou Gesthimane Mrs 226 Warner Alvina W Mrs © NO2-0342 * Anaqnost A * Batha Robt J 228 O'Brien Rose A NO2-5269 S 5TH AV INTERSECTS 305 Aquinto Vincent NO3-4037 306*Maland Charles J 665-7924 307 Elsereno Apartments 1*Whitmore Craig 2*Ferency Wm 3*Steeg Manfred 4*Meade P 5*Harwood Bruce T 6*Phillips K 308 Hoag Apartments 1 Vacant 2*Kobashigawa Ben 4*Giszczak Michl 5*Butler Jeffrey 6*Ducore John 7*Ballantyne Bruce 309*Brauer Liz *Philippo John 314 Apartments 1*Sancrainte Mark 2*Sharma Rita 769-2757 3*Peters Mike 4 Madry Alan 315 Apartments 1 Barret D 2*Demock P 3*Kaurselin Wendy 4*Grady Mike 5*Pitydak P 323 Apartments 1 Reiflu David 2*Clark John 3*Bouair Robt 4*Miyawaki Thos 5*Salay Susan	Morgan Wm L
 209 Bell Clark © 665-8117 214 Wiese Johanna M NO8-8620 215 Floyd Byron C optometrist 663-2425 216 * Blakeney Laurie 217 * Sobieray Danl 219 Vacant 220 Eugene Dora Mrs © NO3-2550 Theodoridou Gesthimane Mrs 226 Warner Alvina W Mrs © NO2-0342 * Anaqnost A * Batha Robt J 228 O'Brien Rose A NO2-5269 S 5TH AV INTERSECTS 305 Aquinto Vincent NO3-4037 306 * Maland Charles J 665-7924 307 Elsereno Apartments 1 * Whitmore Craig 2 * Ferency Wm 3 * Steeg Manfred 4 * Meade P 5 * Harwood Bruce T 6 * Phillips K 308 Hoag Apartments 1 Vacant 2 * Kobashigawa Ben 4 * Giszczak Michl 5 * Butler Jeffrey 6 * Ducore John 7 * Ballantyne Bruce 309 * Brauer Liz * Philippo John 314 Apartments 1 * Sancrainte Mark 2 * Sharma Rita 769-2757 3 * Peters Mike 4 Madry Alan 315 Apartments 1 Barret D 2 * Demock P 3 * Kaurselin Wendy 4 * Grady Mike 5 * Pitydak P 323 Apartments 1 Reiflu David 2 * Clark John 3 * Bouair Robt 4 * Miyawaki Thos 5 * Salay Susan 	
 215 Floyd Byron C optometrist 663-2425 216 ★ Blakeney Laurie 217 ★ Sobieray Danl 219 Vacant 220 Eugene Dora Mrs © NO3-2550 Theodoridou Gesthimane Mrs 226 Warner Alvina W Mrs © NO2-0342 ★ Anaqnost A ★ Batha Robt J 228 O'Brien Rose A NO2-5269 S 5TH AV INTERSECTS 305 Aquinto Vincent NO3-4037 306 ★ Maland Charles J 665-7924 307 Elsereno Apartments ★ Whitmore Craig ★ Ferency Wm ★ Steeg Manfred ★ Meade P ★ Harwood Bruce T 6 ★ Phillips K 308 Hoag Apartments Vacant ★ Kobashigawa Ben ★ Giszczak Michl ★ Butler Jeffrey 6 ★ Ducore John ★ Ballantyne Bruce 309 ★ Brauer Liz ★ Philippo John 314 Apartments Sancrainte Mark ★ Sharma Rita 769-2757 ★ Peters Mike Madry Alan 315 Apartments Barret D ★ Crady Mike ★ Pitydak P 323 Apartments Reiflu David ★ Clark John Kaurselin Wendy Kaurselin Robt Miyawaki Thos ★ Salay Susan 	209 Bell Clark @ 665-8117
 216★ Blakeney Laurie 217★ Sobieray Danl 219 Vacant 220 Eugene Dora Mrs © NO3-2550 Theodoridou Gesthimane Mrs 226 Warner Alvina W Mrs © NO2-0342 ★ Anaqnost A ★ Batha Robt J 228 O'Brien Rose A NO2-5269 S 5TH AV INTERSECTS 305 Aquinto Vincent NO3-4037 306★ Maland Charles J 665-7924 307 Elsereno Apartments 1★ Whitmore Craig 2★ Ferency Wm 3★ Steeg Manfred 4★ Meade P 5★ Harwood Bruce T 6★ Phillips K 308 Hoag Apartments 1 Vacant 2★ Kobashigawa Ben 4★ Giszczak Michl 5★ Butler Jeffrey 6★ Ducore John 7★ Ballantyne Bruce 309★ Brauer Liz ★ Phillipo John 314 Apartments 1★ Sancrainte Mark 2★ Sharma Rita 769-2757 3★ Peters Mike 4 Madry Alan 315 Apartments 1 Barret D 2★ Demock P 3★ Kaurselin Wendy 4★ Grady Mike 5★ Pitydak P 323 Apartments 1 Reiflu David 2★ Clark John 3★ Bouair Robt 4★ Miyawaki Thos 5★ Salay Susan 	214 Wiese Johanna M NO8-8620
 216★ Blakeney Laurie 217★ Sobieray Danl 219 Vacant 220 Eugene Dora Mrs © NO3-2550 Theodoridou Gesthimane Mrs 226 Warner Alvina W Mrs © NO2-0342 ★ Anaqnost A ★ Batha Robt J 228 O'Brien Rose A NO2-5269 S 5TH AV INTERSECTS 305 Aquinto Vincent NO3-4037 306★ Maland Charles J 665-7924 307 Elsereno Apartments 1★ Whitmore Craig 2★ Ferency Wm 3★ Steeg Manfred 4★ Meade P 5★ Harwood Bruce T 6★ Phillips K 308 Hoag Apartments 1 Vacant 2★ Kobashigawa Ben 4★ Giszczak Michl 5★ Butler Jeffrey 6★ Ducore John 7★ Ballantyne Bruce 309★ Brauer Liz ★ Phillipo John 314 Apartments 1★ Sancrainte Mark 2★ Sharma Rita 769-2757 3★ Peters Mike 4 Madry Alan 315 Apartments 1 Barret D 2★ Demock P 3★ Kaurselin Wendy 4★ Grady Mike 5★ Pitydak P 323 Apartments 1 Reiflu David 2★ Clark John 3★ Bouair Robt 4★ Miyawaki Thos 5★ Salay Susan 	215 Floyd Byron C optometrist 663-2425
 219 Vacant 220 Eugene Dora Mrs NO3-2550 Theodoridou Gesthimane Mrs 226 Warner Alvina W Mrs NO2-0342 * Anaqnost A * Batha Robt J 228 O'Brien Rose A NO2-5269 S 5TH AV INTERSECTS 305 Aquinto Vincent NO3-4037 306* Maland Charles J 665-7924 307 Elsereno Apartments 1* Whitmore Craig 2* Ferency Wm 3* Steeg Manfred 4* Meade P 5* Harwood Bruce T 6* Phillips K 308 Hoag Apartments 1 Vacant 2* Kobashigawa Ben 4* Giszczak Michl 5* Butler Jeffrey 6* Ducore John 7* Ballantyne Bruce 309* Brauer Liz * Philippo John 314 Apartments 1 * Sancrainte Mark 2* Sharma Rita 769-2757 3* Peters Mike 4 Madry Alan 315 Apartments 1 Barret D 2* Demock P 3* Kaurselin Wendy 4* Grady Mike 5* Pitydak P 323 Apartments 1 Reiflu David 2* Clark John 3* Bouair Robt 4* Miyawaki Thos 5* Salay Susan 	216★Blakeney Laurie
 220 Eugene Dora Mrs NO3-2550 Theodoridou Gesthimane Mrs 226 Warner Alvina W Mrs NO2-0342 * Anaqnost A * Batha Robt J 228 O'Brien Rose A NO2-5269 S 5TH AV INTERSECTS 305 Aquinto Vincent NO3-4037 306* Maland Charles J 665-7924 307 Elsereno Apartments 1* Whitmore Craig 2* Ferency Wm 3* Steeg Manfred 4* Meade P 5* Harwood Bruce T 6* Phillips K 308 Hoag Apartments 1 Vacant 2* Kobashigawa Ben 4* Giszczak Michl 5* Butler Jeffrey 6* Ducore John 7* Ballantyne Bruce 309* Brauer Liz * Philippo John 314 Apartments 1* Sancrainte Mark 2* Sharma Rita 769-2757 3* Peters Mike 4 Madry Alan 315 Apartments 1 Barret D 2* Demock P 3* Kaurselin Wendy 4* Grady Mike 5* Pitydak P 323 Apartments 1 Reiflu David 2* Clark John 3* Bouair Robt 4* Miyawaki Thos 5* Salay Susan 	217★Sobieray Danl
Theodoridou Gesthimane Mrs 226 Warner Alvina W Mrs © NO2-0342 * Anaqnost A * Batha Robt J 228 O'Brien Rose A NO2-5269 S 5TH AV INTERSECTS 305 Aquinto Vincent NO3-4037 306*Maland Charles J 665-7924 307 Elsereno Apartments 1* Whitmore Craig 2* Ferency Wm 3* Steeg Manfred 4* Meade P 5* Harwood Bruce T 6* Phillips K 308 Hoag Apartments 1 Vacant 2* Kobashigawa Ben 4* Giszczak Michl 5* Butler Jeffrey 6* Ducore John 7* Ballantyne Bruce 309* Brauer Liz * Philippo John 314 Apartments 1* Sancrainte Mark 2* Sharma Rita 769-2757 3* Peters Mike 4 Madry Alan 315 Apartments 1 Barret D 2* Demock P 3* Kaurselin Wendy 4* Grady Mike 5* Pitydak P 323 Apartments 1 Reiflu David 2* Clark John 3* Bouair Robt 4* Miyawaki Thos 5* Salay Susan	
226 Warner Alvina W Mrs © NO2-0342 * Anaqnost A * Batha Robt J 228 O'Brien Rose A NO2-5269 S 5TH AV INTERSECTS 305 Aquinto Vincent NO3-4037 306*Maland Charles J 665-7924 307 Elsereno Apartments 1* Whitmore Craig 2* Ferency Wm 3* Steeg Manfred 4* Meade P 5* Harwood Bruce T 6* Phillips K 308 Hoag Apartments 1 Vacant 2* Kobashigawa Ben 4* Giszczak Michl 5* Butler Jeffrey 6* Ducore John 7* Ballantyne Bruce 309* Brauer Liz * Philippo John 314 Apartments 1* Sancrainte Mark 2* Sharma Rita 769-2757 3* Peters Mike 4 Madry Alan 315 Apartments 1 Barret D 2* Demock P 3* Kaurselin Wendy 4* Grady Mike 5* Pitydak P 323 Apartments 1 Reiflu David 2* Clark John 3* Bouair Robt 4* Miyawaki Thos 5* Salay Susan	220 Eugene Dora Mrs NO3-2550
 * Anaqnost A * Batha Robt J 228 O'Brien Rose A NO2-5269 S 5TH AV INTERSECTS 305 Aquinto Vincent NO3-4037 306*Maland Charles J 665-7924 307 Elsereno Apartments 1*Whitmore Craig 2* Ferency Wm 3* Steeg Manfred 4* Meade P 5* Harwood Bruce T 6* Phillips K 308 Hoag Apartments 1 Vacant 2* Kobashigawa Ben 4* Giszczak Michl 5* Butler Jeffrey 6* Ducore John 7* Ballantyne Bruce 309* Brauer Liz * Philippo John 314 Apartments 1* Sancrainte Mark 2* Sharma Rita 769-2757 3* Peters Mike 4 Madry Alan 315 Apartments 1 Barret D 2* Demock P 3* Kaurselin Wendy 4* Grady Mike 5* Pitydak P 323 Apartments 1 Reiflu David 2* Clark John 3* Bouair Robt 4* Miyawaki Thos 5* Salay Susan 	Theodoridou Gesthimane Mrs
 *Batha Robt J 228 O'Brien Rose A NO2-5269 S 5TH AV INTERSECTS 305 Aquinto Vincent NO3-4037 306*Maland Charles J 665-7924 307 Elsereno Apartments 1*Whitmore Craig 2*Ferency Wm 3*Steeg Manfred 4*Meade P 5*Harwood Bruce T 6*Phillips K 308 Hoag Apartments 1 Vacant 2*Kobashigawa Ben 4*Giszczak Michl 5*Butler Jeffrey 6*Ducore John 7*Ballantyne Bruce 309*Brauer Liz *Philippo John 314 Apartments 1*Sancrainte Mark 2*Sharma Rita 769-2757 3*Peters Mike 4 Madry Alan 315 Apartments 1 Barret D 2*Demock P 3*Kaurselin Wendy 4*Grady Mike 5*Pitydak P 323 Apartments 1 Reiflu David 2*Clark John 3*Bouair Robt 4*Miyawaki Thos 5*Salay Susan 	226 Warner Alvina W Mrs NO2-0342
228 O'Brien Rose A NO2-5269 S 5TH AV INTERSECTS 305 Aquinto Vincent NO3-4037 306*Maland Charles J 665-7924 307 Elsereno Apartments 1*Whitmore Craig 2*Ferency Wm 3*Steeg Manfred 4*Meade P 5*Harwood Bruce T 6*Phillips K 308 Hoag Apartments 1 Vacant 2*Kobashigawa Ben 4*Giszczak Michl 5*Butler Jeffrey 6*Ducore John 7*Ballantyne Bruce 309*Brauer Liz *Philippo John 314 Apartments 1*Sancrainte Mark 2*Sharma Rita 769-2757 3*Peters Mike 4 Madry Alan 315 Apartments 1 Barret D 2*Demock P 3*Kaurselin Wendy 4*Grady Mike 5*Pitydak P 323 Apartments 1 Reiflu David 2*Clark John 3*Bouair Robt 4*Miyawaki Thos 5*Salay Susan	
S 5TH AV INTERSECTS 305 Aquinto Vincent NO3-4037 306*Maland Charles J 665-7924 307 Elsereno Apartments 1*Whitmore Craig 2*Ferency Wm 3*Steeg Manfred 4*Meade P 5*Harwood Bruce T 6*Phillips K 308 Hoag Apartments 1 Vacant 2*Kobashigawa Ben 4*Giszczak Michl 5*Butler Jeffrey 6*Ducore John 7*Ballantyne Bruce 309*Brauer Liz *Philippo John 314 Apartments 1*Sancrainte Mark 2*Sharma Rita 769-2757 3*Peters Mike 4 Madry Alan 315 Apartments 1 Barret D 2*Demock P 3*Kaurselin Wendy 4*Grady Mike 5*Pitydak P 323 Apartments 1 Reiflu David 2*Clark John 3*Bouair Robt 4*Miyawaki Thos 5*Salay Susan	★Batha Robt J
 305 Aquinto Vincent NO3-4037 306*Maland Charles J 665-7924 307 Elsereno Apartments 1*Whitmore Craig 2*Ferency Wm 3*Steeg Manfred 4*Meade P 5*Harwood Bruce T 6*Phillips K 308 Hoag Apartments 1 Vacant 2*Kobashigawa Ben 4*Giszczak Michl 5*Butler Jeffrey 6*Ducore John 7*Ballantyne Bruce 309*Brauer Liz *Philippo John 314 Apartments 1*Sancrainte Mark 2*Sharma Rita 769-2757 3*Peters Mike 4 Madry Alan 315 Apartments 1 Barret D 2*Demock P 3*Kaurselin Wendy 4*Grady Mike 5*Pitydak P 323 Apartments 1 Reiflu David 2*Clark John 3*Bouair Robt 4*Miyawaki Thos 5*Salay Susan 	228 O'Brien Rose A NO2-5269
306 * Maland Charles J 665-7924 307 Elsereno Apartments 1 * Whitmore Craig 2 * Ferency Wm 3 * Steeg Manfred 4 * Meade P 5 * Harwood Bruce T 6 * Phillips K 308 Hoag Apartments 1 Vacant 2 * Kobashigawa Ben 4 * Giszczak Michl 5 * Butler Jeffrey 6 * Ducore John 7 * Ballantyne Bruce 309 * Brauer Liz * Philippo John 314 Apartments 1 * Sancrainte Mark 2 * Sharma Rita 769-2757 3 * Peters Mike 4 Madry Alan 315 Apartments 1 Barret D 2 * Demock P 3 * Kaurselin Wendy 4 * Grady Mike 5 * Pitydak P 323 Apartments 1 Reiflu David 2 * Clark John 3 * Bouair Robt 4 * Miyawaki Thos 5 * Salay Susan	
 307 Elsereno Apartments 1*Whitmore Craig 2*Ferency Wm 3*Steeg Manfred 4*Meade P 5*Harwood Bruce T 6*Phillips K 308 Hoag Apartments 1 Vacant 2*Kobashigawa Ben 4*Giszczak Michl 5*Butler Jeffrey 6*Ducore John 7*Ballantyne Bruce 309*Brauer Liz *Philippo John 314 Apartments 1*Sancrainte Mark 2*Sharma Rita 769-2757 3*Peters Mike 4 Madry Alan 315 Apartments 1 Barret D 2*Demock P 3*Kaurselin Wendy 4*Grady Mike 5*Pitydak P 323 Apartments 1 Reiflu David 2*Clark John 3*Bouair Robt 4*Miyawaki Thos 5*Salay Susan 	305 Aquinto Vincent NO3-4037
1*Whitmore Craig 2*Ferency Wm 3*Steeg Manfred 4*Meade P 5*Harwood Bruce T 6*Phillips K 308 Hoag Apartments 1 Vacant 2*Kobashigawa Ben 4*Giszczak Michl 5*Butler Jeffrey 6*Ducore John 7*Ballantyne Bruce 309*Brauer Liz *Philippo John 314 Apartments 1*Sancrainte Mark 2*Sharma Rita 769-2757 3*Peters Mike 4 Madry Alan 315 Apartments 1 Barret D 2*Demock P 3*Kaurselin Wendy 4*Grady Mike 5*Pitydak P 323 Apartments 1 Reiflu David 2*Clark John 3*Bouair Robt 4*Miyawaki Thos 5*Salay Susan	306 Maland Charles J 665-7924
2*Ferency Wm 3*Steeg Manfred 4*Meade P 5*Harwood Bruce T 6*Phillips K 308 Hoag Apartments 1 Vacant 2*Kobashigawa Ben 4*Giszczak Michl 5*Butler Jeffrey 6*Ducore John 7*Ballantyne Bruce 309*Brauer Liz *Philippo John 314 Apartments 1*Sancrainte Mark 2*Sharma Rita 769-2757 3*Peters Mike 4 Madry Alan 315 Apartments 1 Barret D 2*Demock P 3*Kaurselin Wendy 4*Grady Mike 5*Pitydak P 323 Apartments 1 Reiflu David 2*Clark John 3*Bouair Robt 4*Miyawaki Thos 5*Salay Susan	
3*Steeg Manfred 4*Meade P 5*Harwood Bruce T 6*Phillips K 308 Hoag Apartments 1 Vacant 2*Kobashigawa Ben 4*Giszczak Michl 5*Butler Jeffrey 6*Ducore John 7*Ballantyne Bruce 309*Brauer Liz *Philippo John 314 Apartments 1*Sancrainte Mark 2*Sharma Rita 769-2757 3*Peters Mike 4 Madry Alan 315 Apartments 1 Barret D 2*Demock P 3*Kaurselin Wendy 4*Grady Mike 5*Pitydak P 323 Apartments 1 Reiflu David 2*Clark John 3*Bouair Robt 4*Miyawaki Thos 5*Salay Susan	
4* Meade P 5* Harwood Bruce T 6* Phillips K 308 Hoag Apartments 1 Vacant 2* Kobashigawa Ben 4* Giszczak Michl 5* Butler Jeffrey 6* Ducore John 7* Ballantyne Bruce 309* Brauer Liz * Philippo John 314 Apartments 1* Sancrainte Mark 2* Sharma Rita 769-2757 3* Peters Mike 4 Madry Alan 315 Apartments 1 Barret D 2* Demock P 3* Kaurselin Wendy 4* Grady Mike 5* Pitydak P 323 Apartments 1 Reiflu David 2* Clark John 3* Bouair Robt 4* Miyawaki Thos 5* Salay Susan	
5*Harwood Bruce T 6*Phillips K 308 Hoag Apartments 1 Vacant 2*Kobashigawa Ben 4*Giszczak Michl 5*Butler Jeffrey 6*Ducore John 7*Ballantyne Bruce 309*Brauer Liz *Philippo John 314 Apartments 1*Sancrainte Mark 2*Sharma Rita 769-2757 3*Peters Mike 4 Madry Alan 315 Apartments 1 Barret D 2*Demock P 3*Kaurselin Wendy 4*Grady Mike 5*Pitydak P 323 Apartments 1 Reiflu David 2*Clark John 3*Bouair Robt 4*Miyawaki Thos 5*Salay Susan	
6*Phillips K 308 Hoag Apartments 1 Vacant 2*Kobashigawa Ben 4*Giszczak Michl 5*Butler Jeffrey 6*Ducore John 7*Ballantyne Bruce 309*Brauer Liz *Philippo John 314 Apartments 1*Sancrainte Mark 2*Sharma Rita 769-2757 3*Peters Mike 4 Madry Alan 315 Apartments 1 Barret D 2*Demock P 3*Kaurselin Wendy 4*Grady Mike 5*Pitydak P 323 Apartments 1 Reiflu David 2*Clark John 3*Bouair Robt 4*Miyawaki Thos 5*Salay Susan	
 308 Hoag Apartments Vacant Kobashigawa Ben Giszczak Michl Butler Jeffrey Ducore John Ballantyne Bruce 309 * Brauer Liz Philippo John 314 Apartments Sancrainte Mark Sharma Rita 769-2757 Peters Mike Madry Alan 315 Apartments Barret D Demock P Kaurselin Wendy Grady Mike Pitydak P 323 Apartments Reiflu David Clark John Bouair Robt Miyawaki Thos Salay Susan 	
<pre>1 Vacant 2*Kobashigawa Ben 4*Giszczak Michl 5*Butler Jeffrey 6*Ducore John 7*Ballantyne Bruce 309*Brauer Liz *Philippo John 314 Apartments 1*Sancrainte Mark 2*Sharma Rita 769-2757 3*Peters Mike 4 Madry Alan 315 Apartments 1 Barret D 2*Demock P 3*Kaurselin Wendy 4*Grady Mike 5*Pitydak P 323 Apartments 1 Reiflu David 2*Clark John 3*Bouair Robt 4*Miyawaki Thos 5*Salay Susan</pre>	
2*Kobashigawa Ben 4*Giszczak Michl 5*Butler Jeffrey 6*Ducore John 7*Ballantyne Bruce 309*Brauer Liz *Philippo John 314 Apartments 1*Sancrainte Mark 2*Sharma Rita 769-2757 3*Peters Mike 4 Madry Alan 315 Apartments 1 Barret D 2*Demock P 3*Kaurselin Wendy 4*Grady Mike 5*Pitydak P 323 Apartments 1 Reiflu David 2*Clark John 3*Bouair Robt 4*Miyawaki Thos 5*Salay Susan	
4*Giszczak Michl 5*Butler Jeffrey 6*Ducore John 7*Ballantyne Bruce 309*Brauer Liz *Philippo John 314 Apartments 1*Sancrainte Mark 2*Sharma Rita 769-2757 3*Peters Mike 4 Madry Alan 315 Apartments 1 Barret D 2*Demock P 3*Kaurselin Wendy 4*Grady Mike 5*Pitydak P 323 Apartments 1 Reiflu David 2*Clark John 3*Bouair Robt 4*Miyawaki Thos 5*Salay Susan	
5*Butler Jeffrey 6*Ducore John 7*Ballantyne Bruce 309*Brauer Liz *Philippo John 314 Apartments 1*Sancrainte Mark 2*Sharma Rita 769-2757 3*Peters Mike 4 Madry Alan 315 Apartments 1 Barret D 2*Demock P 3*Kaurselin Wendy 4*Grady Mike 5*Pitydak P 323 Apartments 1 Reiflu David 2*Clark John 3*Bouair Robt 4*Miyawaki Thos 5*Salay Susan	
7★Ballantyne Bruce 309★Brauer Liz ★Philippo John 314 Apartments 1★Sancrainte Mark 2★Sharma Rita 769-2757 3★Peters Mike 4 Madry Alan 315 Apartments 1 Barret D 2★Demock P 3★Kaurselin Wendy 4★Grady Mike 5★Pitydak P 323 Apartments 1 Reiflu David 2★Clark John 3★Bouair Robt 4★Miyawaki Thos 5★Salay Susan	
309★Brauer Liz ★Philippo John 314 Apartments 1★Sancrainte Mark 2★Sharma Rita 769-2757 3★Peters Mike 4 Madry Alan 315 Apartments 1 Barret D 2★Demock P 3★Kaurselin Wendy 4★Grady Mike 5★Pitydak P 323 Apartments 1 Reiflu David 2★Clark John 3★Bouair Robt 4★Miyawaki Thos 5★Salay Susan	6*Ducore John
 ★Philippo John 314 Apartments \$\\$ \$\\$ \$\\$ \$\\$ \$\\$ \$\\$ \$\\$ \$\\$ \$\\$ \$\\$	7★Ballantyne Bruce
 314 Apartments \$\$\$ \$\$ \$\$ \$\$ \$\$ \$\$ \$\$ \$\$ \$\$ \$\$ \$\$ \$\$ \$\$	309★Brauer Liz
<pre>1*Sancrainte Mark 2*Sharma Rita 769-2757 3*Peters Mike 4 Madry Alan 315 Apartments 1 Barret D 2*Demock P 3*Kaurselin Wendy 4*Grady Mike 5*Pitydak P 323 Apartments 1 Reiflu David 2*Clark John 3*Bouair Robt 4*Miyawaki Thos 5*Salay Susan</pre>	
2★Sharma Rita 769-2757 3★Peters Mike 4 Madry Alan 315 Apartments 1 Barret D 2★Demock P 3★Kaurselin Wendy 4★Grady Mike 5★Pitydak P 323 Apartments 1 Reiflu David 2★Clark John 3★Bouair Robt 4★Miyawaki Thos 5★Salay Susan	314 Apartments
3★Peters Mike 4 Madry Alan 315 Apartments 1 Barret D 2★Demock P 3★Kaurselin Wendy 4★Grady Mike 5★Pitydak P 323 Apartments 1 Reiflu David 2★Clark John 3★Bouair Robt 4★Miyawaki Thos 5★Salay Susan	1 * Sancrainte Mark
4 Madry Alan 315 Apartments 1 Barret D 2*Demock P 3*Kaurselin Wendy 4*Grady Mike 5*Pitydak P 323 Apartments 1 Reiflu David 2*Clark John 3*Bouair Robt 4*Miyawaki Thos 5*Salay Susan	
 315 Apartments Barret D Demock P Kaurselin Wendy Grady Mike Fliydak P 323 Apartments Reiflu David Clark John Bouair Robt Miyawaki Thos Stalay Susan 	
1 Barret D 2*Demock P 3*Kaurselin Wendy 4*Grady Mike 5*Pitydak P 323 Apartments 1 Reiflu David 2*Clark John 3*Bouair Robt 4*Miyawaki Thos 5*Salay Susan	
2*Demock P 3*Kaurselin Wendy 4*Grady Mike 5*Pitydak P 323 Apartments 1 Reiflu David 2*Clark John 3*Bouair Robt 4*Miyawaki Thos 5*Salay Susan	
3★Kaurselin Wendy 4★Grady Mike 5★Pitydak P 323 Apartments 1 Reiflu David 2★Clark John 3★Bouair Robt 4★Miyawaki Thos 5★Salay Susan	
4★Grady Mike 5★Pitydak P 323 Apartments 1 Reiflu David 2★Clark John 3★Bouair Robt 4★Miyawaki Thos 5★Salay Susan	
5★Pitydak P 323 Apartments 1 Reiflu David 2★Clark John 3★Bouair Robt 4★Miyawaki Thos 5★Salay Susan	
323 Apartments 1 Reiflu David 2★Clark John 3★Bouair Robt 4★Miyawaki Thos 5★Salay Susan	
1 Řeiflu David 2★Clark John 3★Bouair Robt 4★Miyawaki Thos 5★Salay Susan	
2★Clark John 3★Bouair Robt 4★Miyawaki Thos 5★Salay Susan	
3★Bouair Robt 4★Miyawaki Thos 5★Salay Susan	
4★Miyawaki Thos 5★Salay Susan	
5*Salay Susan	
	5★Salay Susan
	and the second se

3594421.6 Page: A16



-

<u>Source</u> Polk's City Directory

Packard Street 1969

8
PACKARD ST -FROM 431 S MAIN
SOUTHEAST
ZIP CODE 48104
MUNICIPAL PARKING LOT
107 BUSH BUILDING
BUSH REAL ESTATE CO 662-3211
107% HARDEMAN ALMA
109 APARTMENTS
1 LEWIS FOREST L NO5-5777
2 SPERTOS EMILY 769-0677
3 BERTSOS BESSIE MRS NO2-0828
4 KARNES LAWSON R
5 VACANT
120 VAN CURLER DONALD E
126 HIRT DAVID M 761-6344
JUDD JUDY M N03-9179 HARK STAN 761-2692
200 AVERY A BRYANT 761-4312
REISH WILLIAM D 665-7480
SHELTON MURPHY J 665-2272
209 VACANT
214 WIESE JOHANNA M NOB-8620
215 NO RETURN
216 VACANT
219 COHEN HUBERT I NO2-4255
DONAHUE JOHN V NO2-6095
220 EUGENE DORA MRS . NO3-2550
THEODORIDOU GESTHIMANE MRS
226 WARNER ALVINA W MRS . NO2-0342
NO RETURN
228 O'BRIEN ROSE A
S 5TH AV INTERSECTS
307 ELSERENO APARTMENTS
1 WEST D
2 PALMIERE PATRICIA A 769-3094
3 BAUER VIRGINIA R 769-1823
4 ONEYEGEGOV SAML 769-0387
5 WERNER JUDY L 761-0107
6 JARMAN DARLENE 665-4874
308 HOAG APARTMENTS
1 LOMBUS WM A 665-4614
2 MULLER BOOTH J 662-2286 3 LUGGI ANDREW
4 BIEDERMAN ROSALYN 761-9851
5 ASTON R
6 KRAHNKI DONALD C 761-1871
7 BELLIS NORMAN
309 ARNOLD STEPH M 665-5173
MALINOFF FRANCES J 662-8772
314 APARTMENTS
I HAMILTON WALTER 769-3015
2 STAICAR THOS E
3 PFIZENMAYER RICHD F 761-7187
4 OPPENHEIM ERIC
315 APARTMENTS
1 HOLLAND WILHELMINA MRS
662-9535
2 PELZ ANN E 662-0095
3 REIBLING ELFRIEDA MRS
663-9967
4 FORD CLARA L 663-9491
5 GARTHE EDNA J MRS . NO2-2464
323 APARTMENTS
1 WANTE SALLY



Cross Street

Source Polk's City Directory

Packard Street 1964

PACKARD-From 431 S Main southeast sw cor Municipal Parking Lot 107 Bush Building Bush Real Estate Co 662-3211 109 Apartments 1 Lewis Forest L NO5-5777 2 Chahie Amar 3 Bertsos Bessie Mrs NO2=0828 4 Kirshenbaum Robt H 665=2575 5 Thompson Shirley M Mrs NO3=2927 Street continued 120 No return 126 Maddy Marion E
NO8-6075 S 4th av intersects 200 Dickel John R 668-7845 Ritter Lawrence J 665-2367 209 Smith Anthony R 663-7672 214 Wiese Mathilda Mrs @ NO8-8620 215 Smoller Joel 665-2809 Ahrens Arth H jr 665-7623 216 Kutasi Karoly @ NO2-4751 219 Shaw Bessie O Mrs NO2-0876 Seranian Jack P 663-7257 220 Eugene Dora Mrs
NO3-2550 226 Warner Alvina W Mrs

NO2-0342 228 O'Brien Alice Mrs @ NO2-5269 S 5th av intersects 305 Aquinto Rose A Mrs @ NO3-4037 308 Hoag Apartments Apartments: 1 Solomon Allen 665-0119 2 Levy Sheldon G NO3-6852 **3 McClements Janice** 4 Sharma Ramesh 5 Vacant 6 McChesney Richd W NO5-9587 7 Manela Roger

Targ	et St	reet

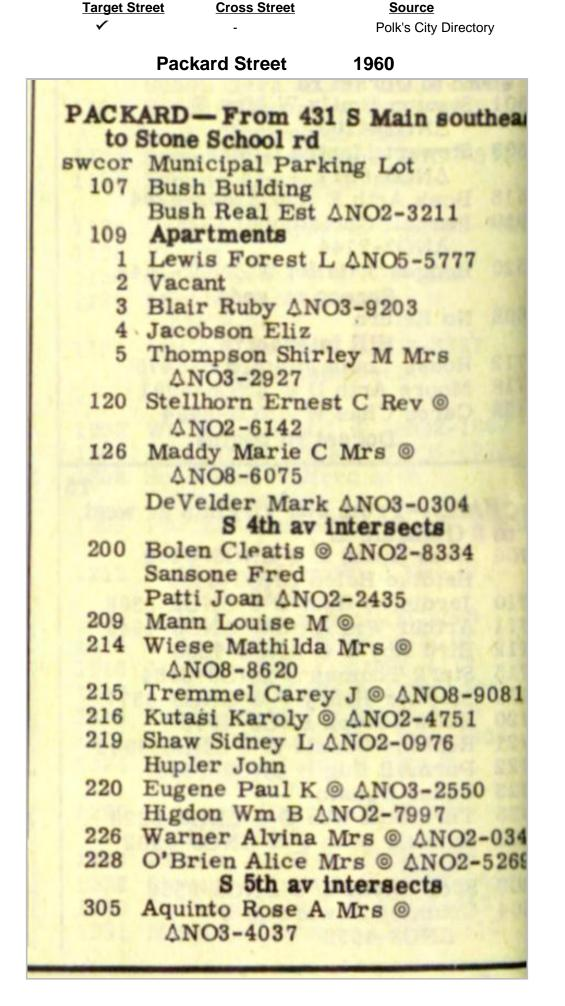
Cross Street

Source Polk's City Directory

Packard Street 1964

149 Street continued 309 Walker Annafield 665-5173 314 Chan Jennie M 665-8480 315 Apartments 1 Lentz Emogene Mrs NO5-5264 2-3 Vacant 4 Ford Clara L NO3-9491 5 Garthe Edna J Mrs @ NO2-2464 Street continued 323 AA Senior Citizens Guild (Anna Lurie Center) NO2-0595 330 Perry Sch NO2-0391 Perry Nursery Sch NO8-7282 AA Recreation Dept (br) 665-8821 AA Sch Sup Center 331 Apartments 1 Borkas Clifford 665-5624 2 Ramusack Barbara 3 Laidlow Richd B 665-0266 4 Halevak Edw 665-5762 5 Johnson Fontaine M 668-7425 333 Apartments 1 Luther Louise B Mrs NO8-7849 2 Braeuninger Janet 3 Prentice Geo S NO5-7016 4 Kimel Alicia Street continued 335 Myers Edwin P Jackson Robt M 668-8034 10 S Division intersects E Madison intersects 406 Scott Freeman L
^O NO2-7358 420 Buchele Luther H @ 662-8575 422 Radford Grace H Mrs

NO2-0216 Hafenrichter John L 663-3034 426 Halfer Apartments



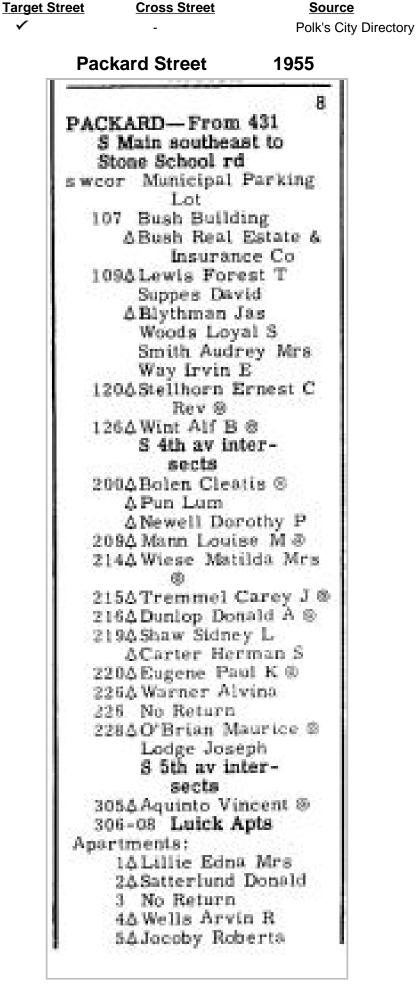
Target StreetCross Street ✓

-

<u>Source</u> Polk's City Directory

Packard Street 1960

-	
PACKA	RD-Contd
PACING	08 Luick Apartments
Apartm	ents.
Apartn 1	Sugiyama Sadao ANO2-5729
	DiSilvestre Anthony V
-	ANO2-9655
3	Watson John H ANO3-7839
4	Yearian Cameron ANO3-1179
	Underhill John H ANO3-6791
	Ast Janet
	Suttman Gwinner
309	Barlow Maxine B ANO3-0333
300	Cullers Dorothy C ANO5-5078
314	Behringer Ann D ANO8-6601
311	Hutch Lois A ANO5-8228
	Gartha Edna J Mrs ©
315	ANO2-2464
1000	Apartments
	Lentz Emogene Mrs ANO5-5264
1	Vacant
2	Soenksen Ruby E Mrs
3	ANO3-2773
	Ford Clara L ANO3-9491
4	
323	Ho Hing May ANO3-3733
2	AA Senior Citizens Guild
-	recreation center ANO2-0595
3	McLaughlin Jerry ANO3-2752
330	Perry Sch ANO2-0391
330	Perry Nursery Sch ANO8-7282
331	Apartments
1	Matheson Wm Y ANO3-9070
2	Abu Bakr Yousuf ANO3-3561
3	Laz Sayed B ANO3-7625
4	No Return
5	Vacant
333	Apartments
1	Luther Merrill J ANO8-7849
2	Burns Robt ANO2-8687
3	DePew Spencer L ANO3-0169
4	Kobus Barbara ANO5-8264
335	Speer Chiropractic Clinic
	ANO3-3003
	Univ Hearing Aid Center
1000	ANO3-3003
	10
1000	S Division intersects
10.835	E Madison intersects
406	Scott Freeman L ANO2-7358
420	No Return
422	
	ANO2-0216
THE PARTY	Thorsch Anne Mrs ANO2-2707
426	Halfer Apartments
Apartr	nents:
1	Sherman Ruth M ANO2-3493
2	McWilliams Vera S Mrs
	4NO2-5141
3	
4	Koehler Virginia ANO2-7782
5	Erickson Marlowe ANO3-6918
430	Gold Byron D ANO5-6330
	Cooper Martin J ANO3-7492
bsmt	Havens Daul F ANO2-3422
434	Reise Dorothy W Mrs ANO5-8381
	Thompson ends
A DE	Monroe begins
500	
	ANO2-2803
	Mitchell David
C.	



Target	Street
\checkmark	

Cross Street

-

<u>Source</u> Polk's City Directory

Packard Street 1949 wasnienaw av intersects	n
PACKARD — From 431 S Main southeast to Stone School rd 106ABuss Lother P	
1074Richardson Vincel C restr 1094Clairmont Boy @ 1204Stellhorn Ernest C Rev @ 126 Vacant	
S 4th av intersects 2004Cope Billie N 2094Mann Louise M @ 2144Wiese Matilda Mrs @	5
2154Tremmel Carey J 2164Friday Ivan L @ 2194Shaw Sidney L 40isen Hulda Mrs	
2264Eugene Paul K @ 2264Warner Winnie Mrs @ 22840'Brien Maurice S 5th av intersects 2054Acuinto Vincent @	
305-0 Aquinto Vincent @ 306-08 Luick Apartments Apartments: 10 Johnson Leo M 2 Gurin Jerry	
3 Vacant 44Waldron Danl G 54Ackley Ross K 6 Driver John R	
74Burcham Geo W Street continued 3094Gray Zora Mrs drsmkr 3144Thompson Wealey C	
3154Garthe Walter E @ Apartments 14Winterholter Edna 25Neptune Kath	
3 Riemenshneider Ruth 4 White Janet Street centinued 323 Sasaki Jos D	
AEdwards Paul 330APerry W S School AFamily Service of Ann Arbor 331a Jones Cyrus	
331b Payne John B 333 Apartmeats 14Luther Merrill J 20Seyfried Leona P Mrs	
3 Barenblatt Lloyd	4

Cross Street

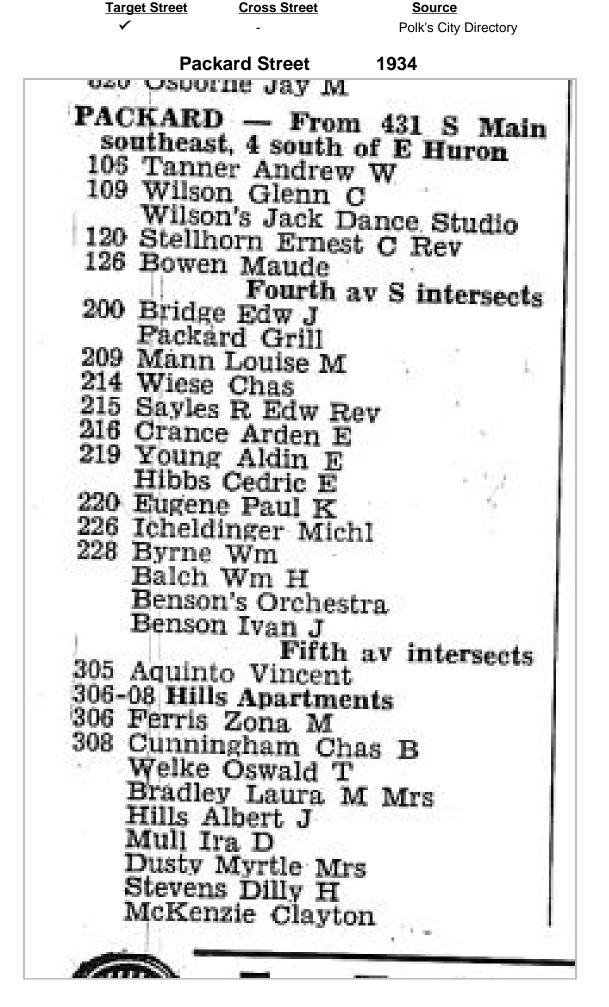
Source Polk's City Directory

Packard Street 1945

PACKARD-From 431 S Main southeast to Stone School rd 106 Vacant 1074Foster Reuben G restr 1094Milner Ralph M 1200Stellhorn Ernest C Rev @ 126 Bowen Maude S Fourth av intersects 2004Cope Billie N 2090 Mann Louise M @ 214^oWiese Chas L @ 2154 Tremmel Carey J 216 Vacant 2194Shaw Sidney L 4Olsen Hulda 2204Eugene Paul K @ 226 Stambaugh Hazel 2280O'Brien Maurice S Fifth av intersects 3050 Aquinto Vincent @ 306-08 Luick Apartments Apartments: 1 Reese Rosalie 24Swanson Elmer E 3 Vacant 44Keck Rebecca Mrs 5 Vacant 6 Dascola Roosevelt P 7 O'Brien Patti Street continued 3094Gray Zora Mrs drsmkr Santrock Glen O 311ºRoot Geo A 3140Sage Allen 315°Garthe Walter R @ Apartments Rank Inez 2 Gala Stephanie 3 Prostic Gwyn 4 Au Oetjen Vida 5 Ford Louise Street continued 3234Stalker Lyle L ^ABreining Carl ⊕ ^ADaviess S N 330^APerry W S School ^APamily & Children's Service 331^ADodson John S 4Alway Lulu K 🚳 331b0Camp Ernest L 333 Apartments 14Sivyler Eric 24Seyfried Fredk 3 Schreiber Fredk 4 Ohlman Edw O 54Duncanson Angus Street continued 3350 Mast Mary F Mrs @ S Division intersects E Madison intersects ns Hanover Park



Packard Street 1939 VERSION CONTRACTOR AND CONTRACTOR OF CONTRACTOR PACKARD-From 431 S Main southeast beyond city limits, 4 south of E Huron 1060 Tanner Ella W Mrs. 1070Coleman Jas R. 1090Milner Mattie Mrs 120^oStellhorn Ernest C Rev 126 Bowen Maude S Fourth av intersects 2000Bridge Edw J Bridge's Grill 2090Mann Louise M 🛛 2140 Wiese Chas L 215 Vacant 2164Pierce Leon H 219 Shaw Sidney L 220 Eugene Paul K Tessmer Albert J Sage Donald 226 Icheldinger Michl @ 228 Byrne Wm ® ^{ABalch} Wm H Henson Ivan J S Fifth av intersects 3050 Aguinto Vincent @ 306-08 Hills Apartments Apartments: 1 Malloy Jas H 24Mailoy John W 34Hall Edw S 4 Mealey Harry S 5 Boyce Geo K 6 Wilkie Marian Mrs nurse Deacon Virginia P Mrs \mathbf{T}_{i} 8 Farmer John T Street continued 309°Weir LeRoy M 314^oWalker Fred G **AWalker's Window Cleaning Co** Hand Wm W 3154Garthe Walter R @ Hinkle Richd W 3230Kinyon Rachel B Mrs Staley Jas G 3310Alway Guy G © phys 331B Randels Robt B **333 Apartments** 14Douglas Donald B 2 McGinnis Ernest L 3 Melnick Danl 44Player Willis 5 Steigerwald Alex P Street continued 3354Mast Mary F Mrs @ ss Perry W S School S Division intersects E Madison intersects ns Hanover Park





Cross Street

Source

Polk's City Directory

141

Packard Street

_

1928

608 Heath Homer L	120 Stellhorn E C Rev
Hill intersects	126 Ricketts Marguerite
712 Gomberg Moses	Fourth av S in
718 Moore Arth D	200 Wahl Regina K Mrs
728 Emery Harvey C	209 Mann Mary Mrs
ORCHARD AV-Beyond city lim-	214 Wiese Chas
its from Junction of Indepen-	215 Sayles R Edw Rev
dence Blyd and Victoria av	216 Fuller Jessie M Mrs
ws Meinecke Bruno	219 Busch Herman
ss Roemer Herman R	Twist Clara Mrs
ns Tunnicliffe Karl N	220 Kiriaco Eug
	226 Icheldinger Michl
ORCHARD—From Virginia east 1	228 Byrnes Wm
block south of Jackson av	Fifth av in
202 Gregg Edw M	305 Aquinto Vincent
ORCHARD HILL DR-From 2505	306 Vacant
Geddes av north	308 Schleh Lauren W
(Houses not numbered)	Bailey Geo L
OSWEGO-From 2022 Geddes av,	Hills Albert L
southeast to Hill, 1 east of	Phillips Edgar A
Ridgeway	Duris Philip H
513 Bush Lee W	309 Gauss Michl
519 Tinker Almerin D	314 Mummery Alf E A pl 315 Groomes Howard G
602 Hays Jas G	323 Trojanowski John P
605 Rankin Thos E	Goudy Walter A
608 Cristy Laura H Mrs	331 Telfer Wm A
612 Stanley Albert H	VanZant Roy T
615 Huntington Edwin J	333 Bank Henry Rev
616 Haisley Otto W	Ryan A T
Medallion begins	335 Mast Mary F Mrs
8. 2. 2. 2. 2. 2. 2. 2. 2. 2. 2. 2. 2. 2.	ss Perry School
OXFORD ROAD-From 1816 Ged-	Division in
des av east, 5 east of Forest av	Madison E in
605 Faust Wm H	406 Sample Geo W
620 Glover Jas W	Sample Paul V
625 Peirsol Thos R	Stahl Julia A nurse
626 Wheat Ida C Mrs	420 Koch John
630 Barrett, Albert M Dr	422 Rudd Gertrude L
631 Bruce Jas D	Simpson Imogene in
640 Stevens Stanley G Hill intersects	430 Stadleman Geo E
이번 그는 것 같은 것 같	434 Duris Stenh P
700 Sigma Nu Fraternity 707 Phi Gamma Delta Fraternity	Thompson in
725 St Andrew's Rectory	Monroe in
Lewis Henry T Rev	500 Rash Frank
800 Alpha Kappa Kappa Fra-	506 Underwood O'De Los
ternity	508 Mills Wm J
805 Lombard Warren P	512 Stouffer Clyde B
810 Bishop Wm W	516 Teaboldt Eliz Mrs
820 Abbott Horatio J	518 Ream John B
one Abbett Heratio 5	520 Tuthill Wm L
PACKARD - From 431 Main S	522 DesMarais Homer
southeast, 4 south of Huron E	523 McKiggan Earl B
106 Tanner Andrew W	524 McCorkle Leslie M
109 Longman Frank C real est	526 Wood John
Eberbach Martha B Mrs	527 Beebe Mary E Mrs
Mayer Aug pntr	528 Vacant

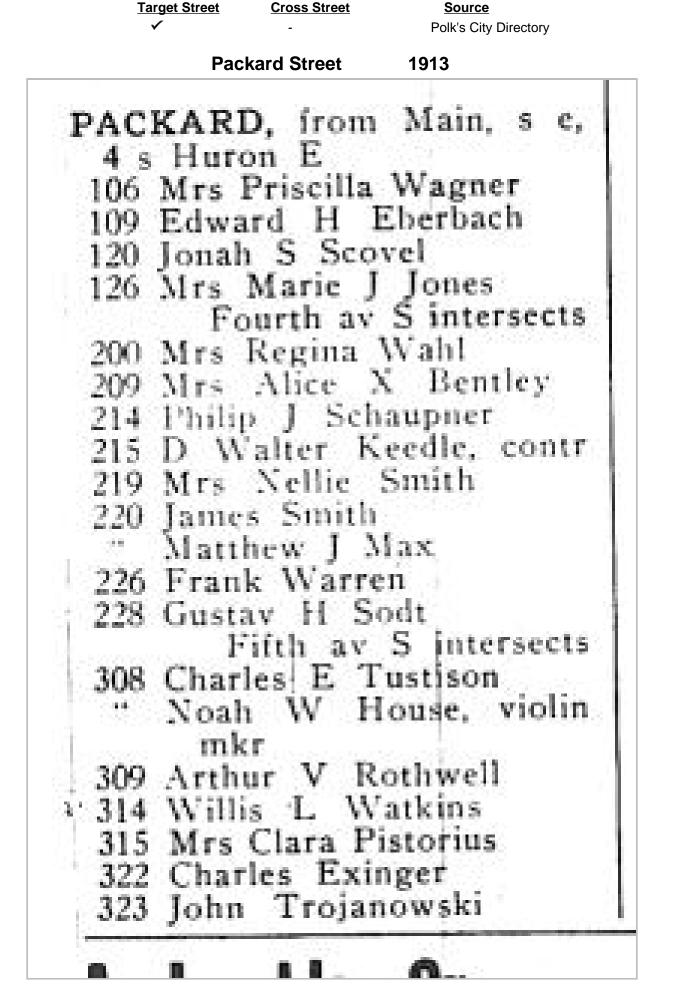
uerite Mrs av S intersects K Mrs rs Rev M Mrs rs chl av intersects nt w A E A phys ard G ohn P А r ev Irs sion intersects n E intersects nurse L ene ins agt E son Intersects roe intersects De Los в Mrs ner 1 B ie M

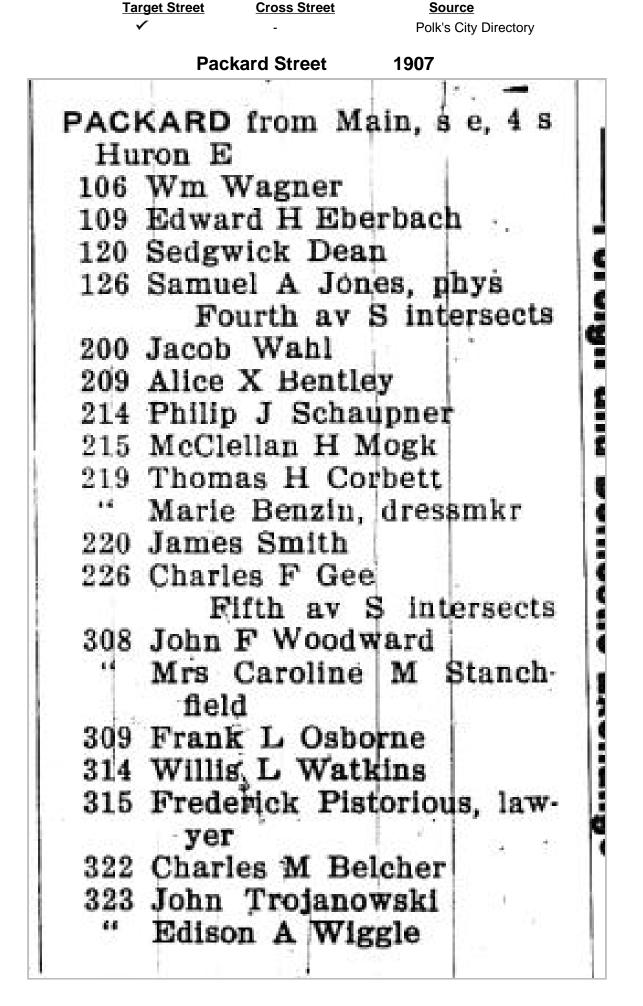
Target	Street
\checkmark	

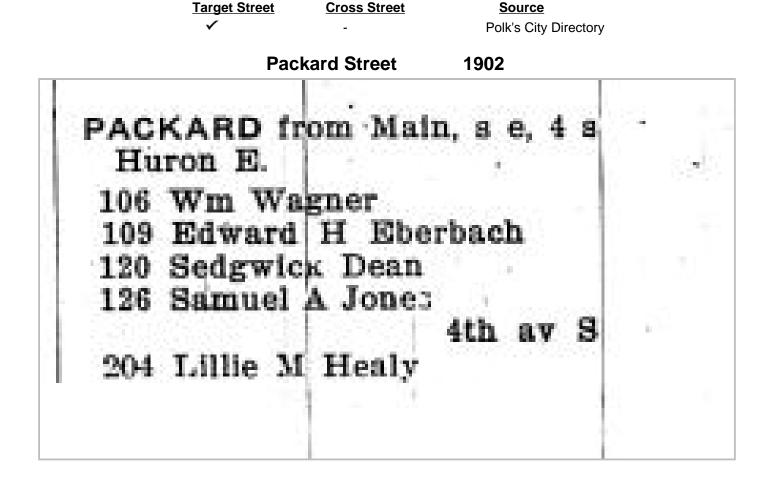
Packard Street 1923

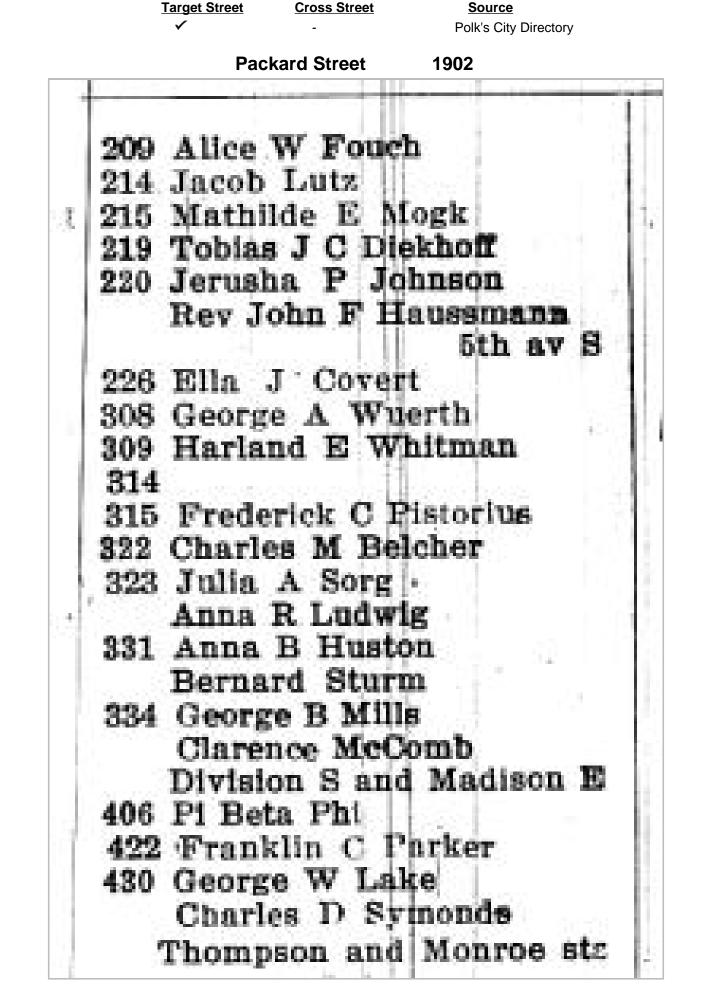
	KARD, from 43	81 Main S
	, 4 s Huron E	
	Ella L Wagner	
	Edward H Ebe	
	Frank C Long	
	Rev E C Stellt	
126	Mrs Maria J Jo Fi	nes ourth av S
200	Mrs Regina K	
	Mrs Mary Man	
214	Charles Wiese	
	Rev R Edward	Savles
	Griffith S Coss	
	Lemuel Styers	
and W	Louis Cole	
	John Schilling	
	Kyriacos Euger	ne
	Merton V Broy	
	Wm Byrnes	1000
		Fifth av
305	Mrs Geneva H	1000 Contractor (1000)
and the second second	Edwin E Linto	
	Ronald C Lint	
	Wm R Seibert	668.4
	Leslie D Case	
309	Michael Gauss	
	Alfred A E M	
	Walter R Gart	
	Mrs Blanche	
322	Charles C Exi	
	Hugh E Mann	
	John C Genies	se
321	Mrs Rosa L E	
	mlnr	
	Charles D Bar	TOWS
	Ralph L Barro	
333	Arthur C Mas	
10 March 10	Mrs Mary F M	
53	Perry School	
		Divisio
		Madison]











Source

Polk's City Directory

South Main Street

S MAIN ST Cont'd 414 Carter Follett √ 7 ▲ (1939) 130 MARNEE THAI RESTAURANT 600 DTE COAL SVC INC transportation consultants
 600 RED DTE MOUNTAIN LLC
 + E MADISON ST INTERSECTS

 600 RED DTE MOUNTAIN LLC
 + W MADISON ST INTERSECTS

 600 Wass Carolyne M [0]
 600 HAPPY'S PIZZA pizza √ @

 600 Wass Carolyne M [0]
 601 KRISHNA ASSOCIATE LLC grocers-retail √ @

 804 Bergiands-Cappo Eric E ✓ @
 601 KRISHNA ASSOCIATE LLC grocers-retail √ @

 804 Cappo Michael J ✓ @
 605 1 CARDNO JF NEW envrmntl &

 805 @ Lee Paul P ✓ @
 -...734-929-4731
 806 @ Towson Jennifer P ✓ 425 DTE BIOMASS ENERGY heating 426 David Morris H 🗸 12 🌢 (1939) 428 Hawley Maureen L ✓ ⓒ ▲ (1939) 734-327 430 Gulash Emery C ✓ 11 ▲ (1939) Gulash Chuck + PACKARD ST INTERSECTS ..734-327-4623 432 Barr Brian ③ ▲ (1939) Barr Michele 434 Haudan Bradley J & Jennifer Z ✓ 11 ▲(1939) Ganesh Santhi K ✓ ② ▲(1939)

 HUBERT DARVAS ASSOC
 OVERTURE AUDIO stereophonic & high fidelity / @

 HUBERT DARVAS ASSOC
 OVERTURE AUDIO stereophonic & high fidelity / @

 engineers- structural / @
 OVERTURE IMPORTS home theatre sys / @

 734-761-8713
 619 ANN ARBOR SHOE REPAR hoe & boot rpr / @

 A44 STEVENSON KEPPELMAN ASSOC
 BRAZAMERICA ~**

 Bitevenson Robert P F®
 Stevenson Robert P F®

 436 Ga 450 1 MAGGIO LINE artists-comm 2 FITZ GERALD COMMUNICATIONS advertising Groh Charles M ✓ 6 504 TOM THOMPSON FLOWERS florists-retail ✓ 6 10 Ns Charles M ✓ 6 510 No Current Listing 512 LAKY'S SALON barbers 🗸 @ A @ Katz Rachel / 🛛 Arias Anna M 🗸 521 WHITNEY'S COLLISION CTR auto Control of the second sec ✓ @734-302-6000 200 BOUDREAUX WILLIAM attorneys ✓ @734-302-6042 200 BRINKS HOFER GILSON & attorneys ✓ @734-302-6026 + RAILROAD CROSSES 548 ANDREA HILL THERAPEUTIC MSSGE massage therapists 🗸 @ 552 HAYS VICTORIA L MD physicians & surgeons √@ SLOWIACZEK MARIA PHD psychologists /@ ...734-995-9799 720 No Current Listing 560 GALLAGHER & GALLAGHER 723 Townsend Heather attorneys /@734-996-8200

2012 S MAIN ST Cont'd Gallagher Paul T Gallagher Kathryn D 563 JAPANESE AUTO PROF SVC LTD auto rpr & serv ✓ @ ...734-996-4606 Nuber Jay C ✓ 15 ▲ (1939) 564 100 BOUMA GROUP real estate buvers & brokers @ ...734-761-9666 100 MARTIN BOUMA REALTOR real estate 🗸 @734-761-3060 100 MCGB INC real estate buyers & 200 POWER SOURCE MORTGAGE 2 MAIN STREET VENTURES INC 3 Achenbaum Emily S [14]
 606 ANN ARBOR WIRELESS telephone equip/supl @734-327-5100
 IVORY PHOTO INC photographers-commercial / @734-668-8413
 611 BACK ALLEY GOURMET caterers -// Tak effort state 618 Moorman Mona M ✓ 12 OVERTURE AUDIO stereophonic & ..734-222-9633 bit ANN AND/AN SHOLE HERAIN 624 DELUX DRAPERY & SHADE CO wedding supl & serv /@ CHIAVARI CHAIRS WEDDING wedding consultants planning/a @ 637 ANN ARBOR SCHOOL-PRFMNG ARTS music instruction-instrumental < @734-213-2000 + E MOSLEY ST BEGINS + W MOSLEY ST INTERSECTS 701 1 Getman Jessica L 2 1 @ Suhadolnik Sarah E ✓ 1 @ Ware Evan 🗸 2 @ Briskin Julia L 🗸 2 Orvananos-Murgu Bernardo 🗸 702 @ Brown Tomika ✓ WASHTENAW WOODWRIGHTS + ADAMS AVE BEGINS 712 No Current Listing 717 Lankes John T / 3

723 Townsend Heather / 14

Target	t Street

	South Main Street 2007
	10011-10111-1010
	400 Highfield Michael D 9
	355 SELO SHEVEL GALLERY art
	galleries & dlrs734-761-6263
í.	+ E WILLIAM ST INTERSECTS
	+ W WILLIAM ST INTERSECTS
1	ZIP CODE 48104 CAR-RT C021
	402 GO BLUE DELI & SUBS INC
	delicatessens734-302-4400
,	SOUTH MAIN AMOCO serv stations-
	gasoline & oil734-761-1170
	414 Carter E F 3
ł	Carter Follett
	MARNEE THAI RESTAURANT
	restaurants
	MIDWEST ISO nonclassified
	establishments734-332-5240
	4 Cappo Eric 2734-222-8329
1	4 Cappo Jefferey E 734-222-8329
	200 Denard Bea 3
•	200 DTE ENERGY TRADING CO
	energy mgmt sys & products
	600 DTE ENERGY SERVICES
	energy mgmt sys & products
)	
	425 ANN ARBOR AREA CHAMBER-
1	CMMRC chambers of commerce
	ANN ARBOR CABLE
•	COMMUNICATIONS government
	offices
5	DTE ENERGY SVC energy mgmt
	sys & products734-623-7034
	Jones Atishav
5	LL114 CTN government offices
)	103 US ARMY DEPT federal
	government734-741-2430
	201 DTE BIOMASS ENERGY
5	heating equip-mfrs734-913-2080
1	the Terms of Use appearing

Tar	get	Str	eet

-

SMAIN ST Cont'd	
201 DTE COAL SVC INC transportation consultants	
transportation concontants	3-2097
426 Davis Jason M 7	
428 Pholos Michael F 3	0.0004
	9-8024
430 Gulash Emery C 5	
PACKARD ST INTERSECTS	
432 Beem Helena S A 434 Gibson Gail R734-22	2-0720
434 € Gibson Gain A	2-0720
436 Switzer Jason L	9-3267
440 Darvas Robert M 5	
BOBERT DARVAS ASSOC	
engineers- structural	
	1-8713
444 STEVENSON KEPPELMAN AS	SOC
attomeys734-74	7-7050
Stevenson Robert B 3	
	7-7050
450 GREAT AMERICAN MORTGA	GE
CORP real estate loans	
MAGGIO LINE artists-commerce 	
2 FITZ GERALD	2-1300
COMMUNICATIONS	
communications734-76	1-8440
3 J S FINANCIAL GROUP finan	
advisory serv734-27	4-8700
5 INKE'S SKIN CARE &	
COSMETICS skin treatments	
	5-2882
W JEFFERSON ST INTERSECTS	
· ZIP CODE 48104 CAR-RT COO1	
500 CHARLES M GROH PC attorne	
Turck John F 2	3-2202
504 Thompson Clark T 8	
TOM THOMPSON FLOWERS	
florists-retail	5.4000
510 No Current Listing	0-42662
512 LAKY'S SALON beauty salons	
	8-8812
521 IDEAL COLLISION auto body- r	
painting	
524 BRINKS HOFER GILSON & LIC	
attorneys	2-6000
529 LEOPOLD BROTHERS OF ANN	V
ARBOR brewers734-747	7-9806
+ RAILROAD CROSSES	

-

Target StreetCross Street \checkmark

<u>Source</u>

Polk's City Directory

South Main Street

2003

with the second s
355 SELO SHEVEL GALLERY art galleries & dirs
360 Sparks Robert J 6
+ E WILLIAM ST INTERSECTS
+ W WILLIAM ST INTERSECTS
ZIP CODE 48104 CAR-RT C021
402 SOUTH MAIN AMOCO serv stations-gasoline
& oil734-761-1170
414 @ Korolyov Konstantin & Mana
200 DTE ENERGY TRADING energy mgmt
sys & products
600 DTE ENERGY SVC energy mgmt sys &
products
425 ANN ARBOR AREA CHAMBER-CMMRC
chambers of commerce734-665-4433
ANN ARBOR CABLE COMMUNICATIONS
government offices
ASHLEY MEWS-SYNDECO REALTY real
estate
COAL TRANSSPORTATION MGMT
transportation consultants734-913-2097 MEWS ASHLEY real estate734-761-6700
MEWS ASHLEY real estate/34-/61-6/00
SYNDECO REALTY real estate 734-761-6700
LL114 COMMUNITY TELEVISION NETWORK
government offices
103 US ARMY DEPT federal government
104 AMERICAN TITLE CO title companies
201 DTE BIOMASS ENERGY heating equip-
mfrs
+ PACKARD ST INTERSECTS
436 @ Townsend William G
Townsend Donna
440 ROBERT DARVAS ASSOC engineers-
structural
444 STEVENSON KEPPELMAN ASSOC attorneys
450 ANN ARBOR STREET ART FAIR INC org
Fitzgerald Linda W (9)
MAGGIO LINE artists-commercial
MIRAGE ON MAIN STREET beauty salons
2 FITZGERALD COMMUNICATIONS
advertising
5 INKE'S SKIN CARE & COSMETICS skin
treatments
+ W JEFFERSON ST INTERSECTS
ZIP CODE 48104 CAR-RT C032
502 MICHIGAN GLASS CO glass734-663-0703
504 @ Howell Patrick J
TOM THOMPSON FLOWERS florists-retail
510 @ Ross David P Jr734-623-7297
512 Bean Carolyn 10
LAKY'S SALON beauty salons734-668-8812
A Herron Jeffrey L & Kathy S 20
B @ Shankaran Veena
521 STERLING AUTO BODY wheel alignment-
frame & axle
524 200 BRINKS HOFER GILSON & LIONE
nonclassified establishments302-6000
529 LEOPOLD BROTHERS OF ANN ARBOR brewers
brewers
massage therapists
establishments
COMMUNITY CHIROPRACTIC CTR
chiropractors dc
chiropractors dc
FAMILY WAY MIDWIFERY CARE midwives 734-668-8300
FAMILY WAY MIDWIFERY CARE midwives
FAMILY WAY MIDWIFERY CARE midwives .734-668-8300 GREEN PARTY OF MICHIGAN org .734-663-3555
FAMILY WAY MIDWIFERY CARE midwives .734-668-8300 GREEN PARTY OF MICHIGAN org .734-663-3555 Sakalauskas Mark T 15734-995-9777
FAMILY WAY MIDWIFERY CARE midwives
FAMILY WAY MIDWIFERY CARE midwives .734-668-8300 GREEN PARTY OF MICHIGAN org .734-663-3555 Sakalauskas Mark T 15734-995-9777
FAMILY WAY MIDWIFERY CARE midwives

-

<u>Source</u>

Polk's City Directory

South Main Street

2000

	S MAIN ST
1	350 PETERSON WILLIAMS & BIZER advertisng
	agencies 995-5000
1	400 CONLIN MCKENNEY & PHILBRICK PC legal
	+E WILLIAM ST BEGINS
	+E WILLIAM ST BEGINS +W WILLIAM ST BEGINS
1	· ZIP CODE 48104 CAR-RT C021 402 SOUTH MAIN AMOCO gas
	425 D T E BIOMASS ENERGY oil
	gas fld svc
	elec svcs
	CHAMBER OF
	COMMERCE 665-4433 104 AMERICAN TITLE OF
	WASHTENAW ins agts'svcs
	106 D T E COAL SERVICES
ĸ	coal other mining 913-2094
	201 P C I ENTERPRISES COMPANY Icl trckg
ł,	
	STELL114 COMMUNITY TELEVISION NETWORK
	cable pay tv svcs
	+PACKARD ST BEGINS
	ASSOCIATES P C eng svcs 761-8713
	444 Not Verified 450 INKES SKIN CARE &
	COSMETICS beauty shops 665-2882
	STUDIO 450 beauty shops
	1 MAGGIO LINE THE
	commrcl art gr dsg
	2 Fitzgerald Linda W 🙆 🌢
	2 FITZGERALD COMMUNICATIONS
	advertisng agencies 761-8440
	3 ANN ARBOR STREET ART FAIR amusement rcrtn
	+W JEFFERSON ST BEGINS
	· ZIP CODE 48104 CAR-RT C032
	502 CO MICHIGAN GLASS CO constr mtrls
	florists
	510@Rzeznik Leslie
	A Streit Kristen M 5
	B@Reinhardt Suzanne N 521 Not Verified
	529 LEOPOLD BORTHERS OF
	ANN ARBOR mait beverages 747-9806 542 ANDREA HL THERAPEUTIC
	MASSAGE ofcs hith prnrs
	548 COMMUNITY CHIROPRACTIC
	CENTER ofcs clns chrprctr 995-9777
	Sakalauskas Mark T 🛛 🌢
	548 Not Verified 552 HIBBS CHRISTINA
	THERAPEUTIC SPT ofcs hith prors
	IMAGEWEAVER STUDIOS mtn pctre vdeo pro
	PROFESSIONAL SVC auto
	564 GREAT LAKES CYCLING &
	FITNESS sptg gds'bike shp 668-6484
	ORoutt Brian +RAILROAD CROSSES
	+W MADISON ST BEGINS +E MADISON ST BEGINS 600 AMERITECH CELLULAR &
	600 AMERITECH CELLULAR &

-

Source

Polk's City Directory

South Main Street

1996

									and the second
	AIN ST	Tin		cont'd	SM	AAIN ST	Tin	.A. Car	cont'd
Add	Agresta Diane M			665-9890	440	ROBERT	Zip	+4 Car	rate Phone
	Daly Margaret	-2117	C013	747-7501		DARVAS ASSOC	-2304	C013	761-8713
	Krug Alain D				444	STEVENSON KEPPELMAN			
322	Reed Steven A ARCADIAN TOO	-2117	C013	761-5860		ASSOC	-2304	C013	747-7050
022	ANTIQUES	-2108	C013	994-8856	450	FITZGERALD &			
	CHRIS W					ASSOC			
	PETERSEN					MAGGIO LINE MIRAGE ON MAIN	-2345	C013	662-1366
	DIAMOND BRKR	-2108	C013	769-1369			-2345	C013	665-2882
	TERRA BELLA INC				502	ACME GLASS &			
				998-1500	504	PAINT CO	-2921	C032	663-0703
	AYLA & CO				504	FLOWERS	-2921	C032	665-4222
	WILKINSON	-2100	0015	000-0000	510	L & W ASSOC	-2921	C032	213-0900
	LUGGAGE SHOP	-2107	C013	769-2000	540	Lonetto Jack			
328	DEBUT HAIR	0100	0010	000 4000	512	LAKY'S SALON Leonard Michael S			
	STUDIO		0013	002-4202	521	IDEAL AUTO	LULI	COOL	002 1010
		-2108	C013	930-6656		BODY SHOP INC.	-2920	C032	663-5756
	PRICKLY PEAR				548	BACK BONE PRODUCTIONS	2021	0000	
	SOUTHWEST	0100	0012	020.0047		COMMUNITY	-2921	0032	003-1255
329	CAFE	-2108	0013	330-0047		CHIROPRACTIC			
	DIRECTIONS	-2107	C013	996-9250		CTR	-2921	C032	995-9777
330	LOVIN'		-	000 0000		HURON VALLEY GREENS	-2921	C032	663-3555
321	SPOONFUL	-2108	C013	663-2663		LUISA LORI DC	-2921		
001	RUGS INC	-2107	C013	662-5832		SHIATSU THERAPY			
332	MIDDLE					OF ANN ARBOR	-2021	0000	006-2247
000	KINGDOM	-2108	C013	668-6638		Kramer P			
333	WILDERNESS OUTFITTERS	-2107	C013	761-8515		Lori Luisa	-2921	C032	665-5674
337	GENERATIONS-	LION	0010	101-0010		Sakalauskas Mark.	-2921	C032	995-9777
	CHILDREN'S				552	CAROLA CARLIER	-2021	C032	677-5877
244	STORE	-2107	C013	662-6615		CENTER FOR	LOLI	COOL	011-0011
341	REAL SEAFOOD	-2107	C013	769-5960		EATING			
343	ARCHITECTURE					DISORDERS CHRISTINA HIBBS	-2921	C032	668-8585
	FARM		C013	213-2354		SPORTS			
	COMPANION CARE		C013	005-1424		MASSAGE	-2921	C032	741-7050
100	CRALE RESEARCH		0015	555-1424		FAMILY WAY	-2921	C032	668-8300
	CO	-2137	C013	747-9523		JAMES EMERICK . JIM ARKISON			
	CURTIS	0107	0012	761 6162		THERAPY CENTER			
100	DEAN KAHREMANIS		0013	/01-0103		ANN ARBOR			
			C013	663-5031		Arkison Jim Barton Dana			
	GLENN DAVIS	-				Carlier Corola			
	ASSOC-RECRUITER		C013	665-8306		Emerick James			
	INTELLIPOST	2107	0010			Murasky Doreen M Tulip Rosalyn			
		-2137	C013	662-6572	560	Bednarz Henry J			
	JAMES G CURTIS			R HILLE		JAPANESE AUTO			
	MGMT	-2137	C013	761-6170		PROFESSIONAL SVC	-2020	Coss	006-4606
	JOUHNAL OF				564	GREAT LAKES	2920	0032	330-4006
	SOCIAL ISSUES	-2107	Cours			CYCLING &			
	LORRIE DAY			662-9130 996-4968		FITNESS	-2921	C032	668-6484
	MODEL BUILDER.				000	DANA'S DELI & CATERING	-2923	C032	213-2600
	POWELL &	0107	-	701 0001	601	HOP IN FOOD			
	GERISCH		0013	761-8894	005	STORE	-2922	C032	665-6606
		-2137				RITE AID.	-2991	0032	930-0440
	TONI N DEMILDE.	-2137	C013	741-9521		INC	-2923	C032	668-8413
	VIASOFT Curtis John D	-2137	C013	995-3726	609	DOUGH BOYS			
	Day Lorrie	-2137	C013	996-4968	611	BAKERY BACK ALLEY	-2922	C032	662-6682
	Demilde Toni N	-2137				GOURMET	-2922	C032	662-1175
	Gerisch Jonathan P	-0107	0112	761-0004	617	BY THE POUND			
	Powell Scott R	-2137	C013	761-8894		OVERTURE AUDIO	-2923	C032	662-1810
347	PALIO					BUTCHER BLOCK			
	PLANTE &			and sold has	621	GALA PRODUCE.			
400	MORAN	-2108	C013	665-9494		CHARLES M	2004	0000	000 0000
	SOUTH MAIN	-2304	C013	761-1170		GROH MERCANTILE	-2991	0032	663-2202
425	ACC READ SVC					REALTY INC	-2991	C032	994-5599
	AMERICAN TITLE					Groh Charles M	-2991	C032	663-2202
	CO CHAMBER OF	-2303	C013	996-0036		DELUX DRAPERY	-2022	0000	662,6524
	COMMERCE	-2303	C013	665-4433		& SHADE CO SAN FU	-2923	0032	002-0524
	EDISON ENERGY					ORIENTAL			
1	SVC	-2303	C013	913-2080		CUISINE	-2991	C032	668-4787

-

<u>Cross Street</u> ✓ Source

Polk's City Directory

_	
	663-2663
	331 MIR'S ORIENTAL RUGS rugs 662-5832 332 MIDDLE KINGDOM restr 668-6638
	333 WILDERNESS OUTFITTERS INC camping
	equip outdoor wear 761-8515 335 SELO-SHEVEL GALLERY art 761-6263
	337 GENERATIONS children's clo 662-6615
	338 Vacant 341 REAL SEAFOOD CO fish mkt 769-5960
	343 CURTIS BLDG
	Rooms 200 SOCIETY FOR PSYCHOLOGICAL
	STUDY OF SOCIAL ISSUE 662-9130
	202 CURTIS COMMERCIAL 761-6163
	204 CURTIS LINDA curtis property mgmt 761-6170
	205 REAL SEAFOOD CO addl sp
	207 WILSON JON BUILDERS contrs 761-2040
	210 MAIN STREET VENTURES INC
	annex
	215 MAIN STREET VENTURES INC restr mgmt 668-6062
	345 D DENNISON'S (REAL SEAFOOD'S
	COMPANY'S BAR) 769-5960 347 PALIO bar-restr 930-6100
	349 PALIO TAVALA DI CUCINA restr-addl
	sp 930-6100
	• ZIP CODE 48104
	WILLIAMS ST INTERSECTS es DETROIT EDISON parking lot
	402 SOUTH MAIN AMOCO gas sta 761-1170
	425 DETROIT EDISON 761-8716
	PACKARD INTERSECTS 436 Vacant
	440 DARVAS ROBERT ASSOCIATES P C
	structural eng 761-8713 444 WALLER & JOHNSON & PARTNERS
	ASSOCIATES INC 668-7416
	3 AME MIDWEST IMAGING INC bush
	machine repr 995-3596 450 PERFECT TEN manicures & tanning
	663-3134
	MAGGIO LINE THE advertising art 662-1366
	FITZGERALD & ASSOCIATES advertising-
	• W JEFFERSON INTERSECTS
	502 MICHIGAN GLASS CO INC 663-0703
	504 SEW STRAIGHT CUSTOM UPHOLSTERY
	furn cav & boat uphol 663-2231 TOM THOMPSON FLOWERS florists
	665-4222
	510*Cooper Jane 662-0143 512 LAKY'S SALON beauty shop 668-8812
	512a STUDT HOUSING
	512#Lassila Todd 665-1220
	512b STUDT HOUSING 512 Stevens Todd 995-8914
	518 A & L FLEET SUPPLY div of a 1 parts
	665-4411 521 A & L PARTS addl sp
	524 A & L PARTS addl sp 665-4411
	529 A & L PARTS INC auto parts 665-4411
	533 A & L PARTS addl sp 548 COMMUNITY CHIROPRACTIC CENTER
	995-9777
	BIOKINESIOLOGY INSTITUTE INC consultation 996-1229
	552-56 PROFESSIONAL BUILDING 769-2215
	Suites
	552-56 PERICH & PARTNERS LTD consits 769-2215

-



<u>Source</u>

1988

Polk's City Directory

200 Society For Psychological Study Of
Social Issue 662-9130
203 Curtis Geo J ofc 761-6163
204 Vacant
205 Real Seafood Co (Addl Sp) 207 National Alliance Of Consumers org
business 996-4012
208 Midwest Association Of Housing
Cooperations consultants 994-4314
14 Main Street Ventures Inc real estate
development 668-6062
345 D Dennison's (Real Seafood's
Company's Bar) 769-5960 347 Vacant
349 Athens Shoe Repair Shop 663-9559
E & W WILLIAM BEGINS
8
ZIP CODE 48104
E & W WILLIAM ST BEGINS
es Parking Lot (Det Edison) 402 Grapp & Reed's Service gas sta
668-9432
425 Detroit Edison 769-5880
PACKARD BEGINS
436★Hunt H
Bsmt No Return
440 Darvas Robert Associates P C
structural eng 761-8713 Darvas Robert Associates (Addl Sp)
Hubbell Kent L Inc archt 995-0553
444 Johnson William J Associates Inc
668-7416
450 Total Type & Graphic typesetting &
graphic design 994-6166
W JEFFERSON BEGINS
502 Michigan Glass Co Inc 663-0703
504 Sew Straight Custom Upholstery furn
cav & boat uphol 663-2233 Ideal Auto Body auto body repr
663-5756
Southern Exposure Tan Spa 663-2787
510 Timmons Roberta J
512 Laky's Salon beauty shop 668-8812
Rosenberg Arth D
518 A & L World Parts (Div Of A L
Parts) automobile parts whol & ret 665-4411
524 A & L Fleet Supply (Div Of A & L
Parts Inc) 665-4411
529 A & L Parts Inc auto parts 665-4411
533 A & L Parts (Addl Space)
548 Community Chiropractic Center
995-9777
2dfl Biokenesiology Institute (Michigan Br) nutritional consultation
Br) nutritional consultation 996-1229
552 Professional Building
Suites
101 International Horizons Inc
2dfl Davis Nancy L socl wkr
201 Bednarz Henry Jr ofc 761-2227
202 Horizon Associates accts 761-9431
212 Light Action Foundation growth
awareness-classess 663-6890
556 Building Floors
1stfl Kelly Patricia phys 995-5982
2dfl Goodwin Siana rolfer 668-6004
563 Japanese Auto Professional Service Ltd
996-4606
564 Kids Korner toys 668-7187
Great Lake Cycling Center Inc bicycle
sls & serv 668-6484
Starlight Photo & Video Magic video
rentals 668-7187 W MADISON ST INTERSECTS
600 Wolverine Liquor & Deli Shop 668-8505
601 Hop-In (Farr View Ltd) gasoline sta
& store 665-6606
606 Ivory Photo photographers 668-8413
615 Ann Arbor Tire Co new and used tires
retail whis 665-6175
618 Vacant

	Target Street	Cross Street		
	-	~	Polk's City Directory	
	Sout	h Main Stree	t 1984	
	104 1010	Pre le	Janste V	6508
Z	P CODE 48	8104		2181
E	& W WILI	LIAM S	ST BEGINS	
Es l	Parking Lot	(Det H	Edison)	
402	Grapp & R	leed's S	ervice gas sta	Decision.
	668-9432	miles .	Promise Bill P-Otte	
410		Group '	The coml design	0401
	995-2181			NOST
	Schneider	Estelle	Associates design	ners
118	space plan			BCC1
	Es Associat	tes arch	nt 995-2181	

-

601	Schneider Development Inc real est
808	dev 995-2181
	Schnieder Financial Services
18 3	investment counseling 995-2129
410	Deloof & Associates Inc-Realtors
410	
int	995-4400 mint? Is senote march?O 10
	Detroit Edison Co The 769-5880
P.	ACKARD BEGINS
19 81	Bd*Marino Robt 761-9456
436	Cynthia's Astrology & Gift Shop
	fortune teller 761-9456
440	Darvas Robert Associates consulting
	eng 761-8713
53 9	Design Concepts Assocs archts 994-1333
ca	
	Hubbell Kent L Inc 995-0553
444	Total Type & Graphics 994-6166
	Johnson William J Associates Inc
2.9	668-7416
450	Crescent Imports & Publications
70	665-3492
70	State Farm Insurance 761-2666
IT. Lou	Promotional Perspectives 994-0007
Carlor Carlo	Chair Rental 761-2669
U	JEFFERSON BEGINS
Conception of the local division of the loca	
	Michigan Glass Co Inc 663-0703
and the second se	Fein Karen 0 9 voo ald ald
512	Laky's Salon beauty shop 668-8812
21	*Rosenberg Arth D
518	Allied Incorporated (Car Equip Repr)
	665-4410
521	Ideal Auto Body Shop 663-5756
	A & L Fleet Supply (Div Of A & L
18	Parts Inc) 665-4411
529	A & L Parts Inc auto & truck parts
020	665-4411
D	R CROSSES
533	A & L Parts (Addl Space)
548	Community Chiropractic Center
20	995-9777 Contrating and Reading and Landers L
	*Sakalauskas Mark
552	Professional Building
	Suites
6 81	101 Kelly Patricia phys 995-5982
	201 Health Psychology P C
6	Light Action Foundation growth
2	awareness-classess 663-6890
500	
003	Japanese Auto Professional Service
	996-4606
564	Kids Korner toys 668-7187
317 1	Excalibur Cyclery bicycle sls & serv
-	668-6484 0000-181 pmA maximal 8
W	MADISON ST INTERSECTS
2.2	

South Main Street 1979

662-3925 345 D-Dennison's restr 347 Quality Bakery Inc 663-2361 349 Athens Shoe Repair Shop NO3-9559 353 Municipal Parking Lot W WILLIAM INTERSECTS 8 **ZIP CODE 48104** 401 Detroit Edison Co The 769-5880 402 Grapp & Reed's Service NO8-9432 410 Schneider Estelle Assocs Inc coml design 995-2181 411 Vacant 413 Detroit Edison Co The (Lines) 769-5880 Detroit Edison Co The (Eng Ann Arbor Div) 769-5880 416 De Loof & Associates Inc-Realtors 995-4400 PACKARD BEGINS 435 Parking Lot 436 Bernardi Steven 769-1635 Killeen Jefferey 995-3557 Hollingsworth Zane R 665-7887 440 Darvas Robert M & Associates consulting eng 761-8713 Design Concepts Assocs archts 994-1333 444 Applied Environmental Research 994-4506 Total Typing Service 994-6166 450 Sherloch Homes Ltd Of Ann Arbor Inc 761-2020 Lovejoy-Tiffany & Associates Inc travel agcy 995-1066 Typescript sten 668-6510 W JEFFERSON BEGINS 502 Michigan Glass Co Inc 663-0703 510 Yankee Trader (Addl Space) 512 Yankee Trader antiques 662-5588 518 Allied Automotive (Whse) 521 Ideal Auto Body Shop NO3-5756 524 Allied Inc auto whee & equip 665-4419 529 A & L Parts Inc auto accessories 665-4411 AA RR CROSSES 533 A & L Fleet Supply (Div Of A L Parts Inc) paint-retail 665-4411 536 No Return 548 Koken Beauty Shop NO2-0104

-

S MAIN ST-Contd
S main SI-Conta
947 (hughty Hokory Inc 664.736)
347 Quality Bakery Inc 663-2361 349 Athens Shoe Repair Shop NO3-9559
353 Municipal Parking Lot W WILLIAM INTERSECTS
W WILLIAM INTERSECTS
TID CODE 19104
ZIP CODE 48104
401 Detroit Edison Co The 769-5880
402 Grapp & Reed's Service NO8-9432
410★Gosling Doug ◎ 663-1365
411 Detroit Edison (Serv Planning Dept)
769-5880
413 Detroit Edison Co The (Transmission &
Distr) 769-5880
Detroit Edison Co The (Systems Eng
Dept) 769-5880
416 Nixon Myrtie L Mrs 668-6914
423 Advance Interiors 665-3606
Stein Sue D
428 Apartments
431 Bill's Sinclair NO8-9226
PACKARD BEGINS
435 Parking Lot
436 Papadoulis Geo
Schneider Carol
440 Darvas Robert & Associates consulting
eng 761-8713
Borden Building Specialties
Huron Valley Real Estate NO3-9373
Jabbour Building Co genl bldg contrs
NO3-9373
Control Survey Associates 663-4000
444 Motor City Underwriters ins 663-8527
Ann Arbor Jaycees 668-7428
State Secretary Of State 662-2885
W JEFFERSON BEGINS
450 State Farm Insurance NO5-7040
Mauzy Rubber Stamp Co 663-0269
Imperial Typing Service Inc sec serv
662-8737
Michigan Interface Inc 761-0352
502 Washtenaw Michigan Glass Co Inc
663-0703
510 Yankee Trader (Addl Space)
512 Yankee Trader antiques 761-0696
518 A & L Parts Inc repr & whse
521 Ideal Auto Body Shop NO3-5756
524 Allied Automotive Inc auto whee & equip
665-4410
529 A & L Parts Inc 665-4411
AA RR CROSSES
533 A & L Paint & Equipment Co 665-4411
536 Super Test Petroleum Inc 668-9656
548 Koken Beauty Shop NO2-0104
Koken Paul lwyr NO2-0104
552 * Kotler Robt L 761-2525
560 Fournier Robt J 665-8125
563 Super-Test Petroleum Inc 668-9656
564 Kiddie Korner toys 668-7187
W MADISON INTERSECTS
600 Michigan Pharmacy 663-4345
600 Michigan Pharmacy 663-4345 601 Main Gulf Pump & Pantry NO2-3664
600 Michigan Pharmacy 663-4345

Tar	get	Street		С
			_	

South Main Street 1969

4000

347 QUALITT DITE THE GOO LOS 349 ATHENS SHOE REPAIR SHOP N03-9559 353 MUNICIPAL PARKING LOT ===WILLIAMS INTERSECTS 8 --- ZIP CODE 48104 A01 DETROIT EDISON CO THE 769-5880 402 GRAPP & REEDS SERVICE GAS STATION NO8-9432 ALO HALLER ELSA L . NO8-6224 A13 DETROIT EDISON CO THE (OVERHEAD LINES DEPT) 662-4451 A16 NIXON MYRTIE L MRS . 668-6914 423 ADVANCE INTERIORS NO8-7963 ALWAY BETH STEIN SUE D 424 VACANT A28 STERLING JOE APARTMENTS **1 VACANT** 2 MILLER DAVIS 3 LEWIS MARJORIE 4 VOLKOS GEO 5 UCHIDA HITOSHI 431 BILL'S SINCLAIR NO8-9226 --- PACKARD BEGINS 434 BERMAN RICHD BREINES JOSEPH 436 VARNEY CLIFFORD A 668-6078 VOUIDES ANTONE 665-8041 HORSTE KATHY 769-2425 440 SHARP R M DENTAL LABORATORY INC N05-8635 444 BORDEN BUILDING SPECIALTIES HURON VALLEY REAL ESTATE N03-9373 JABBOUR BUILDING CO GENL BLDG CONTRS N03-9373 SIMMONS CURTIS W LWYR NO3-9373 GIFT PLACE THE 662-2669 STATE SECRETARY OF STATE 662-2885 VACANT ----- JEFFERSON BEGINS

Targ	et	Street	

<u>Cross Street</u> ✓

South Main Street

1964

219 Coolman Industries (addn space) Street continued 322-24 Fiegel's Men's & Boys Wear NO2-0228 323-25 Grinnell Bros mus instruments NO2-5667 326 Faber's Fabrics dry goods 665-8673 327 Wilkinson Luggage Shop NO3-4013 328 White Spot restr NO8-9439 329-31 Vacant 330 Security Mut Life Ins Co of NY NO5-8838 Menefee Chas lwyr Duncanson Dan real estate 663 - 5546Moilanen Robt 663-5381 Marchese Anthony G 332-34 Loy's Snappy Serv restr NO8-9545 333 Shipman's Kiddieland Inc toys NO3-9363 335 City Barber Shop 662-1785 337 Discount Records Inc 665-4469 338 Elks Temple NO3-0220 Elks Club NO2-1813 Ann Arbor Lodge No 325 (BPOE) NO2-1813 Williams intersects 341 Rubaiyat Continental Dining restr NO3-2401 343 Conductron Corp research 665 - 9741347 Quality Bakery NO3-2361 349 Quality Shoe Repair

-

Cross Street ✓ Source Polk's City Directory

12	3
1	353 Municipal Parking Lot (side ent)
	8
	401-13 Detroit Edison Co (br)
	NO2-4451
	402 Grapp & Reed's Serv Sta NO8-9432
	410 Haller Elsa L © NO8-6224 416 Nixon Myrtie L Mrs © 668-6914
	423 Advance Interiors NO8=7993
	Lorenc Vlasta NO3=5319
	424 Mich European Car Corp autos NO3-4213
	428 Apartments 1 Stone Hark 665-4610
	2 Parker Jesse F NO5-2216
	3 Kotrosos Panagiotis I
	4 Georgenes Frank 5 Kugeares Sam G NO5-7238
	Street continued
	431 Faber Serv Sta gas NO8-9226
	Packard begins
	434 Apartments 1 Tin Heang
	2 Wheeler Philip R 663-5063
	3 Misay Bunna 665-0483
	4 Li Leng-Long 436 Varney Clifford A 668-6078
	Maeshire Asatoshi 665-7875
	440 Sharp R M Dental Laby Inc
	NO5-8635
	444 Sensor Dynamics Inc research 662-5603
	Metcalf Robt C archt NO3-1417
	Rodgers Cottian
	W Jefferson begins
	450 Jabbour Bldg Co NO3-9373 Forsyth & Heck lwyrs
	NO5-0627
	Crystal Optics Research Inc
	NO5-8029 502 No return
	506 Naylor Mtr Sls Inc used cars
	NO2-1815
	510 Allure Beauty Salon NO5-0714 512 Ann Arbor Reproduction Serv
	prntrs NO3-3186
	518 A&L Battery & Elec Serv Inc (addn
	space)
	521 Ideal Auto Body Shop NO3-5756 524 A&L Paint & Equip Co 665-8801
	AARR crosses
	529 A&L Battery & Elec Serv Inc auto
	parts 665-4411 533 Miller's Dairy Farm Store ice
	cream NO8-9336
	544 Andrews Herbert F NO2-8304
	545 Cole's Shop fl covering NO8-6128 548 Koken Beauty Shop NO2-0104
	Koken Paul NO2-0104
	552 Sanders Chris
	560 Smashey Leona Mrs NO5-0455
	563 Natl Petroleum (br) gas sta 668-9734
	564 Whizzer Mtr Sls scooters
	NO8-7187
	Kiddie Korner toys NO8-7187 600 Pritchard Drugs NO3-4345
	601 Sherm's Texaco Serv NO2-3664
	602 Van's Mkt gro NO2-3622
	604 Vacant 605 Ivery Photo photogra NO8-8413
	606 Ivory Photo photogs NO8-8413 615-17 Under constn
	618 Lear Siegler Inc (br) scientific
	instrument mfrs 665-8844
	624 Fox Tent & Awning Co 665-9126 Fox Sporting Goods Store
	NO5-9126

-



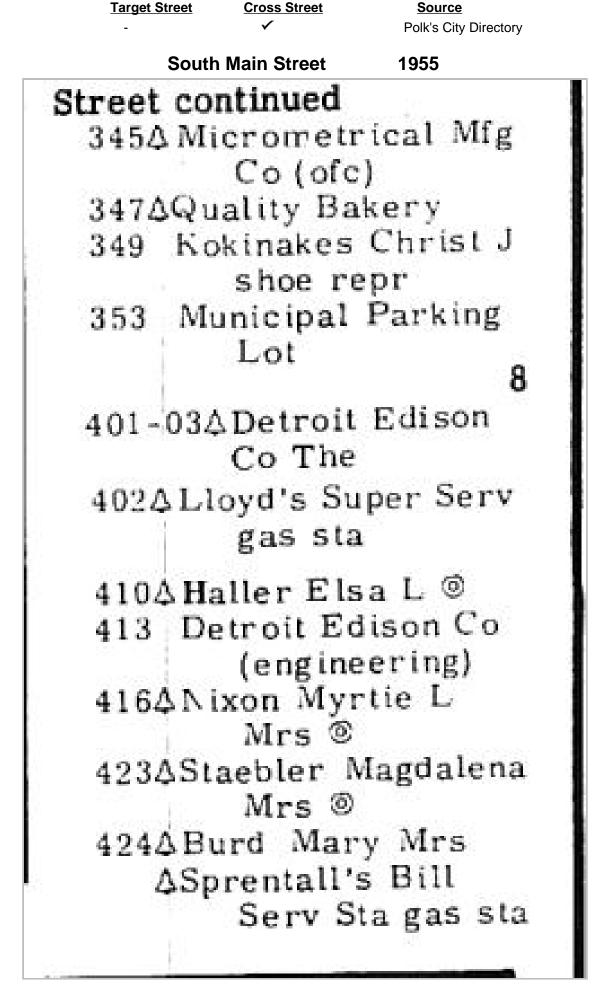
Source

Polk's City Directory

South Main Street

1960

 MAIN S Cond 216 Vacant 216 Vacant 217 Vacant 218 Vacant 219 Micrometrical Mg Co (drftsmn dept) 32-24 Figel's Men's & Boys Wear ANO2-0228 323-25 Crinnell Bros Music House mus instruments ANO2-5667 327 Wilkinson Luggage Shop ANO2-0288 328 White Spot restr ANO2-5667 328 Vacant 329 Vilkinson Luggage Shop ANO2-0333 328 White Spot restr ANO2-5667 328 Vacant 329 Vilkinson Luggage Shop ANO2-0358 329 Vilkinson Luggage Shop ANO2-0358 320 Vilkinson Luggage Shop ANO2-0358 330 Apartments 430 Apartments 430 Apartments 430 Apartments 433 Tots & Teoris Studio (Div Gal- braith-Solar Photogs Inc) laby ANO2-5683 333 Tots & Teoris Shudio (Div Gal- braith-Solar Photogs Inc) laby ANO2-5683 333 Tots & Teoris Shudio (Div Gal- braith-Solar Photogs Inc) laby ANO2-1813 339-41 Faber's Fabric dry gds ANO2-1813 345 Micrometrical Mg Co (dc) ANO2-1813 345 Micrometrical Mg Co (dc) ANO2-1813 346 Micrometrical Mg Co (dc) ANO2-1813 347 Quality Bharey ANO3-2361 348 Macrometrical Mg Co (dc) ANO2-1813 349 Quality Bharey ANO3-2361 340 Quality Bharey ANO3-2361 340 Mo2-5826 343 Magner Building 344 Mich European Car Corp auto from ANO2-1835 345 Micrometrical Mg Co (dc) ANO2-1815 346 Koken Paul © ANO2-20104 Koken Paul © Com AND2-3080 354 Antress Arbor AND2-3821 315 Arts Europy Serv gas sta ANO2-5861 326 Nore Andrew A © ANO2-3822 337 Bure Of Serv gas sta ANO2-5861 338 Bilk European Car Corp auto di 349 Apartments 340 NO2-5861 340 No2-5861 341 Faber's Serv Sta gas sta ANO2-5864 343 Leslie Jessie M Mirs © ANO2-6826 344 Latrek Karner toys and games ANO2-6826 345 Artific Europa Ano2-3861 346 Korner toys and games ANO2-6826 347 Artific Ano2-6828 348 Apartments 348 Apartments	The second s	
 Whitaker Bidg-Cond 216 Vacant 216 Vacant 218 Vacant 219 Micrometrical Mg Co (drftsmi dept) 222-24 Fiegel's Men's & Boys Wear ANO2-028 222 Vacant 222 Vacant 228 Waits Sport sets & ANO8-9439 238 White Sport sets ANO8-9439 238 Water Is Anon-1415 239 Falk Wary 330 Apartments 230 Falk Wary 330 Apartments 231 Totis A Teen's Studio (Diy Gal- braith-Solar Photogs Inc) laby ANO3-5664 335 Art's Barber Shop ANO2-3282 337 Feitabrigh Phate Glass Co ANO3-5653 338 Falt semple ANO2-1813 339 Falt Sport sets ANO8-6222 337 Feitabrigh Phate Glass Co ANO2-1813 339 Falt Paber's Fabric dry gds ANO2-1813 339 Falt Sport Serv gas sta ANO2-5683 340 Macre Interiors Int dec ANO2-5683 341 Totos Kaper Serv gas sta ANO8-63934 342 Lidpins Korner toys and games ANO8-63934 343 Wanger Building 344 Mile European Car Corp used ANO8-6328 344 Mile European Car Corp used ANO8-6328 344 Mile European Car Corp used ANO8-6328 344 Mile European Car Corp used Cars) ANO5-6301 345 Warder Mel ANO5-3016 346 Wartin Constance G ANO8-6218 347 Phate Serv Sta gas sta ANO8-69214 348 Hartin Constance G So Return 349 Wartin Constance G So Return 341 Faber Serv Sta gas sta ANO8-2528 341 Faber Serv Sta gas sta ANO8-2528 342 Haith European Car Corp used Cars) ANO5-3636 343 Heiter Letter Mire Se 344 Haith Constance G So Return 345 Heiter Letter Serv Sta gas sta ANO8-2628 345 Heiter Kar Wash ANO5-3727 345 Heiter Kar Wash ANO5-3727 345 Heiter Kar Wash ANO5-3727 346 Heiter Serv Sta gas sta ANO8-2628 346	MAIN S-Contd	
 216 Vacant 217 Vacant 218 Vacant 219 Micrometrical Mfg Co (drftsmn dept) 22-24 Figel's Men's & Boys Wear ANO2-0228 232-35 Crinnell Bros Music House mus instruments ANO2-5667 232-32 Formell Bros Music House mus instruments ANO2-5667 232-32 Formell Bros Music House mus instruments ANO2-5667 232-32 Finanel Bros Music House mus instruments ANO2-5667 232-32 Finanel Bros Music House mus instruments ANO2-5667 232-34 Finanel Bros Music House mus instruments ANO2-5667 232-34 Vilkinson Luggage Shop ANO3-933 232-34 Vilkehead Merle E 232-34 Vilkehead Merle E 232-34 Loy's Snappy Serv restr ANO2-5683 233 Tots & Teen's Studio (Div Gal- braith-Solar Photogs Inc) Iaby ANO2-5683 233 Tots & Teenie Studio (Div Gal- braith-Solar Photogs Inc) Iaby ANO2-5683 233 Ant's Barber Shop ANO8-6262 233 Tots & Teenie Studio (Div Gal- braith-Solar Photogs Inc) Iaby ANO2-5683 234 Wagner Bulding 235 Ant's Barber Shop ANO8-6262 236 Ak E Teenie ANO2-1813 237 Pritker Marber Blass Co ANO2-1813 238 Elks Club ANO2-1813 239 Af I Faber's Fabric dry gds ANO2-5683 241 Marchese Anthony 250 A & L Battery & Elec Serv Inc aNO2-5683 241 Marchese Anthony 252 A A L Battery & Elec Serv Inc aNO2-5683 252 A & L Battery & Elec Serv Inc aNO2-5684 264 Adrews Herbert H ANO2-8304 265 Cole's shop fl covering ANO2-5684 260 Pretaks Nichear Ano2-132 270 The Haler Elas L © ANO8-6624 280 A & L Battery & Elec Serv Inc aNO2-3664 280 A & L Battery & Elec Serv Inc aNO2-3656 290 A & L Battery & Cores and ANO2-3684 200 Pritchard Drug Store and ANO2-3684 200 Pritchard Drug Store and ANO2-3685 200 Return 200 Return 200 Return 200 Return 200 Return 200 Return 200 Return<		436 Lewis Ruth M ANO3-6581
 217 Vacant Molecular Construction of the second state of		Liepins Gunar △NO5-7096
218 Vacant 218 Vacant 219 Micrometrical Mfg Co (drftsmn dept) 322-23 Flegel's Men's & Boys Wear aNO2-0228 323 Withison Luggage Shop aNO3-4013 328 Withespot restr ANO8-9439 329 Simmar's in dept store aNO3-9327 20 Take Waay 310 Apartments 320 Fowler T Robt ANO2-3829 4 Marchese Anthory 323 Aroo-5864 333 Aros & Teen's Studio (Div Gal- brain-Solar Photogs Inc) laby aNO3-5813 339 Filmburgh Plaise Glass Co aNO3-1813 339+41 Faber's Fabric dry gds aNO2-1813 345 Micrometrical Mfg Co (def) aNO2-1813 346 Wagner Building aNO2-5826 347 Quality Shoe Repr aNO3-5821 3410 Bourd Floyd E aNO3-5821 342 Advance Interiors int dec aNO3-58261 342		440 Sharp A M Dental Laby
 219 Vacant dept) 212-34 Figel's Men's & Boys Wear ANO2-0228 22-34 Figel's Men's & Boys Wear ANO2-0228 23-35 Grinnell Bros Music House mus instruments ANO2-5657 23-35 Grinnel Bros Music House mus instruments ANO2-5657 23-36 Apartments 23-37 Wilkinson Luggage Shop ANO3-4013 23-38 White Spot restr ANO8-9439 23-39 Winte Spot restr ANO8-9439 23-34 Loy's Sampy Serv restr ANO3-5634 23-35 Art's Barber Shop ANO8-2828 333 Tots & Teenje Shudio [Diy Gal- brink-Solar Photogs Inc) Iaby ANO3-5634 23-34 Loy's Sampy Serv restr ANO3-5634 23-34 Loy's Sampy Serv restr ANO3-5635 23-34 Loy's Sampy Serv restr ANO3-5636 23-34 Loy's Sampy Serv restr ANO3-5636 23-37 Fittsburgh Plate Glass Co ANO3-1813 23-38 Fitts Barber Shop ANO8-6262 23-44 Loy's Sampy Serv restr ANO3-5636 23-54 Loy's Many Serv restr ANO3-5636 23-54 Loy's Barber Shop ANO8-6262 33-64 Loy's Sampy Serv restr ANO3-5636 33-714 & Teenje Shudio [Diy Gal- brink-Solar Photogs Inc) Iaby ANO3-5636 33-714 & Areare Hubits (Thotogs Inc) Iaby ANO3-5636 33-941 Fibor Shop ANO8-6262 34-94 Ward Building 34-94 Quality Shoe Repr ANO2-5636 341 Detroit Edison Co The (br) ANO2-5636 342 Marce Fultiors int dec ANO2-5636 342 Marce Fultiors int dec ANO2-5636 344 Mich European Car Corp used cares) ANO3-5611 345 Return ANO2-5661 346 Arance Inter Serv gas sta ANO2-3664 347 Martin Every L 348 Elks Unors Maria 349 Arance Floyd 340 Arance Floyd 341 Faber Serv Sta gas sta ANO2-6526 341 Faber Serv Sta gas sta ANO2-6526 342 Lie Lei Jessie M Mrs © 343 Howard Floyd 344 Fabor Serv Sta gas sta ANO2-6526 344 Lie Lei Jessie M Mrs © 345 Batton Jesse R.ANO2-3774 346 Laie Lei Jessie M Mr		
219 Micrometrical Mig Co (Gritsmn dept) 322-24 Figgel's Men's & Boys Wear ANO2-028 322-25 Grinnell Bros Music House mus instruments ΔNO2-5667 326 WhiteSpot restr ΔNO8-9439 327 Wilkinson Luggage Shop ΔNO3-4013 328 WhiteSpot restr ΔNO8-9439 328 WhiteSpot restr ΔNO8-9439 329 Jay Timents 320 Jay Kinson Luggage Shop ΔNO3-9833 3210 Jay Timents 320 Jay Kinson Luggage Shop ΔNO3-9833 3210 Jay Timents 320 Jay Kinson Luggage Shop ΔNO3-9833 321 Ann Arbor Real Est Co ΔNO2-4503 2 Drake Waxy 330 Apartments 331 Aptise Stop Mo2-3829 414 Huron Valley Real Est Co MNO3-9836 333 Arts & Stop Mo2-3829 415 Microbes Anthony 332 Arts & Brewler T Robt ΔNO2-3829 533 Art's Barber Shop ΔNO8-6262 337 Pitheburgh Plate Glass Co MNO3-5413 339-41 Faber's Fabric dry gds ΔNO2-5626 An Arbor Lodge No 325 (BPOE) ΔNO2-4451 330 Huite/sal Alwo2 - 1813 3319 410 Detroit Edison Co The (br) ΔNO2-4451 Miller Elsa L @ ΔNO2-5861 410 Detroit Edison Co The (br) ΔNO8-5921 Miller Elsa L @ ΔNO2-6123 <td< th=""><th></th><th></th></td<>		
dept) ANO3-9373 anos instruments a horse & Boys Wear ANO2-9228 322-25 Flogel's Men's & Boys Wear ANO2-9228 funces & Perry 1yey ANO3-9717 323-25 German Brom Music House musinstruments ANO2-5667 funces & Perry 1yey ANO3-9717 324 25 Whitehead Merle E funces and the box Construction begins 325 Whitehead Merle E funces and the box Construction begins 3264 Whitehead Merle E funces and the box Construction begins 327-31 Shipman's Inc dept store ANO3-9383 funces and the box Construction begins 328-34 Lov's Snappy Serv restr ANO3-9383 funces and the box ANO2-813 323 Totix & Teen's Studio (Div Gal-braith-Solar Photogs Inc) laby ANO3-6354 funces and the box ANO3-9383 323 Totix & Teen's Studio (Div Gal-braith-Solar Photogs Inc) laby ANO3-6354 funces and the box ANO3-8383 328 Whitebrait Glass Co-ANO2-1813 funces and the box ANO3-8383 333 Totix & Teen's Studio (Div Gal-braith Solar Photogs Inc) laby ANO3-6364 funces and the box ANO3-8383 333 Totix & Teen's Studio (Div Gal-braith Solar Photogs Inc) laby ANO3-8383 funces and the box ANO3-8413 334 Galary Barber Shop ANO3-2361 funces and the box ANO3-8413 335	219 Micrometrical Mfg Co (drftsmn	
 322-24 Figerl's Men's & Boys Wear ANO2-928 323-25 Grinnell Bros Music House musinstruments ΔNO2-5687 326 Vacant 327 Wilkinson Luggage Shop ΔNO3-6413 328 Whitebad Merle E 329-31 Shipman's Inc dept store ΔNO3-9383 320-34 Lay's Shappy Serv restr ΔNO3-9384 333 Tots & Tearle Studio (Div Galbraiches Anthor, 323-34. Lay's Shappy Serv restr ΔNO3-5684 333 Tots & Tearle Studio (Div Galbraiches Anthor, 5364 333 Tots & Tearle Studio (Div Galbraiches Anthor, 2005-5683 334 Tots & Tearle Studio (Div Galbraiches Anthor, 2005-5683 335 Art's Barber Shop ΔNO8-6262 337 Pithylrgh Plate Glass Co ΔNO2-1183 Ann Arbor Lodge No 325 (BPOE) ΔNO2-1181 339-41 Faber's Fabric dry gds ΔNO2-1181 34002-1312 34002-132 410 Detroit Edison Co The (br) ΔNO2-23616 410 Detroit Edison Co The (br) ΔNO2-5623 410 Heller Elsa L @ ΔNO8-6244 416 Nixon Myrtie L Mrs @ ΔNO8-7374 410 Detroit Edison Co The (br) ΔNO2-4613 424 Mich European Car Corp auto dir ΔNO2-3664 424 Mich European Car Corp auto dir ΔNO8-5621 424 Mich European Car Corp auto dir ΔNO2-3664 424 Mich European Car Corp auto dir ΔNO8-5612 424 Mich European Car Corp auto dir ΔNO8-5612 424 Mich European Car Corp auto dir ΔNO8-5621 435 Hayariments 4462 Andreverly L 436 Haito NO8-5621 447 Miche European Car Corp auto dir ΔNO8-5623 448 Andreverly L 459 Dord Car Corp auto dir ΔNO8-2626 4416 European Car Corp auto dir ΔNO8-5621 450 Clear Shop Cortes Car Corp auto dir ΔNO8-5632 451 Faber Serv Sta gas sta ΔNO8-5		
 ANO2-0228 ANO2-0228 Metcall Roht C arch ANO2-565 Metcall Roht C arch ANO2-565 Schneider Albert T Witkinson Luggage Shop ANO3-9337 Shipman's Inc dept store ANO3-9337 Artris Barber Shop ANO2-1417 Store Frank A @ Shipman's Inc dept store ANO5-5934 Shipman's Inc dept store ANO2-1813 Anthor Lodge No 325 (BPOE) ANO2-1813 And Arbor Lodge No 325 (BPOE) ANO2-1813 And Arbor Lodge No 325 (BPOE) ANO2-1813 And Challer Elss I @ ANO2-1813 And Challer Elss I @ ANO2-1813 Andrews Herbert H ANO2-3517 AnO2-4451 Ano2-4451 Ano2-4451 Ano8-6914 Ano8-69212 Ano8-69212 Ano8-69214 Ano8-69214 Ano8-69215 Ano8-69216 Ano8-6924 Ano8-6924 Ano8-6924 Ano8-6924 Ano9-69364 Ano9-69364 Ano9-69364<!--</th--><th>322-24 Fiegel's Men's & Boys Wear</th><th></th>	322-24 Fiegel's Men's & Boys Wear	
 323-25 Crinnell Bros Music House multical Root C dreft ΔNO3-4567 326 Vacant 327 Wilkinson Luggage Shop ΔNO3-4013 328 Whitebad Merle E 329-31 Shipman's Inc dept store ΔNO3-9363 329-31 Shipman's Inc dept store ΔNO3-9363 320 Apartments 320 Apartments 321 Drake Wayy 322 Parke Ways 323 Totk S Teenje C ΔNO2-4503 326 Parke T Root ΔNO2-3829 4 Marchese Anthony 323 Totk S Teenje Studio (Div Galbrah Chese Anthony 323 Totk S Teenje Studio (Div Galbrah Chese Anthony 323 Totk S Teenje ANO2-1813 333 Totk S Teenje ANO2-1813 334 Totk S Teenje ANO2-1813 339 Art's Barber Shop ΔNO8-6262 337 Pithylingh Plate Ghass Co ΔNO2-1813 339 Art's Barber Shop ΔNO8-6262 347 Quality Bakery ANO3-2361 34002-1813 34002-1813 34002-1813 34002-1813 34002-1813 3415 Micrometrical Mig Co (ofc) ΔNO8-6280 3437 Annarbor Lodge No 325 (BPOE) ΔNO2-1628 348 Wager Building 343 Wager Building 343 Wager Building 344 U Detroit Edison Co The (br) ΔNO2-2656 347 Quality Bakery ANO3-2361 34002-5623 Δ 3410 Haller Elsa L @ ΔNO8-6124 416 Nixon Myrtie L Mrs @ ΔNO8-7178 3410 Haller Elsa L @ ΔNO8-6624 416 Nixon Myrtie L Mrs @ ΔNO8-7178 3410 Haller Elsa L @ ΔNO8-6624 416 Nixon Myrtie L Mrs @ ΔNO8-7274 423 Advance Interiors int dec ΔNO2-3664 424 Mich European Car Corp auto dir ΔNO2-3666 434 Hartin Constance G 50 N Return 31 Howard Floyd E 20 No Return 31 Howard Floyd E 32 Hokard Begins 434 Lacki begis te Mrs @ 		
must instruments ΔNO2-5667 327 Wilkinson Luggage Shop 328 White Spot restr ΔNO8-6439 329 Janke Wavy 3 Apartments 320 Drake Wavy 33 Aprike T Robit ANO2-3829 4 Marchese Anthony 332 Tota & Teen's Studio Div Gal- braith-Solar Photogs Inc) Laby ΔNO5-5064 333 Tots & Teen's Studio Div Gal- braith-Solar Photogs Inc) Laby ΔNO5-5064 339 -41 Faber's Fabric dry gds ΔNO2-1813 339 -41 Faber's Fabric dry gds ΔNO2-1813 343 Wager Building 341 Wane Interiors int dec ΔNO2-5656 410 Detroit Edison Co The (br) ΔNO2-5651 Mich European Car Corp auto dir ΔNO8-5611 Mich European Car Corp auto dir ΔNO8-5661 Mich European Car C		Metcalf Robt C archt ANO3-1417
 326 Vacant MV defers on begins 327 Witkinson Luggage Shop ANO3-4013 328 White Spot restr ANO8-9439 328 White Spot restr ANO3-9363 300 Apartments 330 Apartments 330 Apartments 331 Totis & Teen's Studio (Div Gal- braith-Solar Photogs Inc) laby ANO3-5054 332 Art's Barber Shop ANO8-6282 337 Pittsburgh Plate Glass Co ANO3-6504 338 Tots & Teen's Studio (Div Gal- braith-Solar Photogs Inc) laby ANO3-5064 337 Art's Barber Shop ANO8-6282 337 Pittsburgh Plate Glass Co ANO3-4117 338 Elks Temple ANO2-1813 Ann Arbor Lodge No 325 (BPOE) ANO2-1813 339-41 Faber's Fabric dry gds ANO2-1813 339-41 Faber's Fabric dry gds ANO2-1813 339-41 Faber's Fabric dry gds ANO2-1813 339-41 Pakery ANO3-2361 349 Quality Bakery ANO3-2361 349 Quality Bakery ANO3-2361 349 Quality Shoe Repr ANO8-9328 401 Detroit Edison Co The (br) ANO8-9328 410 Haller Elsa L @ ANO8-6624 410 NoN8-9614 423 Advance Interiors int dec ANO8-9612 424 Mich European Car Corp auto dr ANO8-5861 425 Andrew A @ ANO2-1187 426 Alor Deroit Edison Co The (br) ANO8-9212 410 Haller Elsa L @ ANO8-6624 410 Haller Elsa L @ ANO8-6624 410 Aurin Constance G 510 Return 310 Howard Floyd E 210 N Return 310 Howard Floyd E 210 N Return 310 Howard Floyd E 210 N Return 311 Howard Floyd E 312 No8-4226 313 Els Lesis Mirs @ 314 Baken Playd E 314 Howard Floyd E 315 Dealis Lesis Mirs @ 315 Coca-Cola Btig Co ANO2-4197 316 Ward begins 317 Haber Serv Sta gas sta ANO8-4118 318 Hartin Constance G 319 Niler Ky ANO3-2578 319 Hartin Constance G 310 N Return 310 Howard Floyd E 310 Neturn 310 Howard Floyd E 310 Neturn 310 Howard Floyd E 311 Haber Serv Sta gas sta ANO8-4115 312 Haber Serv Sta gas sta ANO8-4116 313 Haward Floyd E 314 Haber Serv Sta gas sta ANO8-4116 314 Haber Kart Wash ANO2-5778 315 Bel-Atre Kar Wash ANO2-5778 315 Bel-Atre Kar Wash ANO2-5778 315 Bel-Atre Kar Wash ANO2-5778 315 Bel-Atre Kar		State Farm Ins (br) $\triangle NO3-8565$
 327 Wilkinson Luggage Shop ANO3-4013 328 White Spot restr ΔNO8-9439 328 White head Merle E ΔNO3-9327 330 Apartments 330 Apartments 330 Apartments 331 Apartments 330 Apartments 331 Apartments 332 Drake Wavy 332 Prake Wavy 333 Prake Wate Photogs Inc) Laby 4NO2-5064 333 Pratise Shop ΔNO8-6222 333 Pratise Stand Photogs Inc) Laby 4NO3-5064 333 Pratise Stand Photogs Inc) Laby 4NO2-1813 339-41 Paher's Fabric dry gds 4NO2-1813 339-41 Paher's Fabric dry gds 4NO2-1813 339-41 Paher's Fabric dry gds 4NO2-1813 410 Parcite Glison Co The (br) 4NO2-4511 421 Anvance Interiors int dec 4NO8-9636 424 Mich European Car Corp auto dta 423 Avance Interiors int dec 4NO8-9636 424 Mich European Car Corp auto dta 423 Avance Interiors int dec 4NO3-5861 424 Mich European Car Corp auto dta 424 Mich European Car Corp auto dta 425 Parakia Waya 426 Apartimetts 427 Avance Interiors		Schneider Albert T
 ANO3-4013 Douvan Eug V lay: ANO2-1243 Weaver R E Co Inc mug corres ANO3-9327 Jayatments Ano3-9363 Jayatments Jayatments Jayatments Jouran Eug V lay: ANO2-1243 Weaver R E Co Inc mug corres ANO3-9327 Ano3-9363 Jayatments Jayatments Jayatments Jayata Kangara Jayata Kangara Jayatments Jayatments Jayatments Jayata Kangara Jayatments Jayata Kangara Jaya		W Jefferson begins
 Jouvan Eug V lwyr ANO2-1243 Jouvan Eug V lwyr ANO2-1243 Jouvan Eug V lwyr ANO2-1243 Weaver R E C o Inc mige corres ANO3-3937 Jouvan Eug V lwyr ANO2-1243 Weaver R E C o Inc mige corres ANO3-3937 Jouvan Eug V lwyr ANO2-1243 Weaver R E C o Inc mige corres ANO3-4937 Jouvan Eug V lwyr ANO2-132 Weaver R E C o Inc mige corres ANO3-4937 Jouvan Eug V lwyr ANO2-132 Weaver R E C o Inc mige corres ANO3-4937 Jouvan Eug V lwyr ANO2-133 Weaver R E C o Inc mige corres ANO3-4937 Jouvan Eug V lwyr ANO2-133 Weaver R E C o Inc mige corres ANO3-4937 Joura Eug V lwyr ANO2-133 Joura Eug V lwyr ANO2-134 Jou	327 Wilkinson Luggage Shop	450 Washtenaw Ins Agev ∆NO4-9327
 White Spot Pestr 2ANOS-9339 222 White head Merle E 2323-31 Shipman's Inc dept store ANOS-9363 233 Apartments 2 Drake Wayy 3 Fowler T Robt ANO2-3829 4 Marchese Anthony 332-34 Loy's Snappy Serv restr ANOS-5964 233 Tots & Teen's Studio (Div Gal- braith-Solar Photogs Inc) laby ANOS-5064 233 Tots & Teen's Studio (Div Gal- braith-Solar Photogs Inc) laby ANOS-5064 233 Tots & Teen's Studio (Div Gal- braith-Solar Photogs Inc) laby ANOS-5064 233 Petitsburgh Plate Glass Co ANOS-1132 238 Elks Temple ANOS-1813 Ann Arbor Lodge No 325 (BPOE) ANOZ-1813 238 Agrer Building 249 A La Battery & Elec Serv Inc atto parts whol ANOS-2361 240 Detroit Edison Co The (br) ANOS-5861 241 Halter Elaa L @ ANOS-6624 241 Mich European Car Corp (used cars) ANOS-5801 243 Wagartments 244 Mich European Car Corp (used cars) ANOS-5801 250 Packard begins 264 Apartments 270 Packard begins 280 Ak Rit Proses Stapp 1 281 Faber Serv Stag as sta ANOS-5801 292 An Arbor -Reproduction Serv printra ANOS-7893 293 A La Battery & Elec Serv Inc atto parts whol ANOZ-20104 294 A La Battery & Elec Serv Inc atto parts whol ANOZ-20104 295 Perakis Nicholas A @ ANOZ-1018 296 Ak Koren Paul @ ANOS-2016 207 Fitchard Drug Store ANO3-3727 208 Hiller Roy ANOS-5801 209 Pritchard Drug Store ANO3-3727 200 Pritchard Drug Store ANO3-3727 201 Electrical Shop contrs ANO2-5362 202 An Arbor Respondence of ANOS-5861 203 Miller Therese M ANOS-5780 204 Electrical Shop contrs ANO2-4407 204 Fox Tent & Aweing Coo ANO2-4185 205 Packard begins 204 Electrical Shop contrs 205 Packard begins 205 Packard begins 206 Packard begins 206 Packard begins 207 Kater Back		Douvan Eug V lwyr ANO2-1243
 329-31 Shipman's Inc dept store ANO3-9383 329-34 Loy's Snappy Serv restr ANO8-5934 332 Tots & Teen's Studio (Div Gal- braith-Solar Photogs Inc) laby ANO8-5934 333 Tots & Teen's Studio (Div Gal- braith-Solar Photogs Inc) laby ANO8-5934 333 Tots & Teen's Studio (Div Gal- braith-Solar Photogs Inc) laby ANO3-5056 334 Zits & Teen's Studio (Div Gal- braith-Solar Photogs Inc) laby ANO3-5056 335 Art's Barber Shop ANO8-62262 336 Art's Barber Shop ANO8-62262 337 Pitheburgh Plate Glass Co ANO2-1813 339-41 Faber's Fabric dry gds ANO2-1813 339-41 Faber's Fabric dry gds ANO2-1613 345 Mircometrical Mig Co (ofc) ANO2-1613 346 Quality Bakery ANO3-2361 347 Quality Bakery ANO3-2361 349 Quality Bakery ANO3-2361 340 Detroit Edison Co The (br) ANO2-4451 410 Halter Elsa L @ ANO8-6624 416 Hurber Serv gas sta ANO8-9912 410 Halter Elsa L @ ANO8-6624 4116 Hurbergen Car Corp auto dir ANO8-5861 422 Apartments 423 Advance Interiors int dec ANO8-9912 410 Halter Elsa L @ ANO8-6624 4116 Hurbergen Car Corp auto dir ANO8-5861 422 Apartments 423 Advance Interiors int dec ANO8-9913 423 Advance Interiors int dec ANO8-5861 424 Martin Constance G 5 No Return 431 Faber Serv Sta gas sta ANO8-9226 431 Faber Serv Sta gas sta ANO8-2266 431 Faber Serv Sta gas sta ANO8-4185 431 Faber Serv Sta gas sta ANO8-4226 434 Leile Jessie M Mrs @ 	328 White Spot restr ANO8-9439	
 329-31 Shipman's Inc dept store ΔNO3-983 330 Apartments 330 Apartments 331 Apartments 332 An Arbor Real Est Co ΔNO2-4503 2 Drake Wavy 3 Powler T Robt ΔNO2-3829 4 Marchese Anthony 332-34 Loy's Snappy Serv restr ΔNO8-5934 333 Tots & Teen's Studio (Div Galbraith-Solar Photogs Inc) laby ΔNO8-5064 333 Tots & Teen's Studio (Div Galbraith-Solar Photogs Inc) laby ΔNO3-5866 335 Art's Barber Shop ΔNO8-6262 337 Pittsburgh Plate Glass Co ΔNO2-1132 339-41 Faber's Fabric dry gds ΔNO2-1132 343 Wagner Building 345 Micrometrical Mfg Co (ofc) ΔNO2-4151 410 Petroit Edison Co The (br) ΔNO2-4451 410 Petroit Edison Co The (br) ΔNO2-4451 410 Halter Elsa L @ ΔNO8-6624 411 Halter Elsa L @ ΔNO8-6624 412 Alords-9816 423 Advance Interiors int dec ΔNO8-9936 424 Mich European Car Corp auto dir ΔNO6-5861 428 Apartments 429 Alords-1694 421 Raber's Floyd E 2 No Return 3 Howard Floyd E 2 No Return 3 Howard Floyd 431 Faber Serv Sta gas sta ΔNO8-9226 432 Advance Interiors int dec ΔNO8-7963 431 Faber Serv Sta gas sta ΔNO8-9216 432 Rapartments 434 Karth Constance G 5 No Return 3 Howard Floyd E 431 Faber Serv Sta gas sta ΔNO8-9226 434 Warth Constance G 5 No Return 434 Lealie Jessie M Mrs © 	328 ¹ / ₂ Whitehead Merle E	
ΔNO3-9363 300 Apartments 1st f1 Ann Arbor Real Est Co ΔNO2-4503 2 Drake Wayy 3 Fowler T Robt ΔNO2-3829 4 Marchese Anthony 332 -34 Loy's Snappy Serv restr ΔNO3-5934 333 Tot's Barber Shop ΔNO8-6262 337 Pittsburgh Plate Glass Co ΔNO2-1813 339-41 Faber's Fabric dry gds ΔNO2-1813 Ano2-1813 339-41 Faber's Fabric dry gds ΔNO2-1813 343 Wagner Building 353 Municipal Parking Lot 8 401 Detroit Edison Co The (br) ΔNO8-9801 351 Interve Ray Co ANO2-316 424 Mich European Car Corp auto der ANO8-9614 423 Advance Interiors int dec ANO8-9614	329-31 Shipman's Inc dept store	
 330 Apartments 1st fl Am Arbor Real Est Co 4NO2-4503 2 Drake Wavy 3 Powler T Robt ΔNO2-3829 4 Marchese Anthony 332-34. Loy's Snappy Serv restr ΔNO8-5934 333 Tots & Teen's Studio (Div Gal- braith-Solar Photogs Inc) laby ΔNO8-5064 335 Art's Barber Shop ΔNO8-6262 337 Pitisburgh Plate Glass Co ΔNO2-1813 338 Elks Temple ΔNO2-1813 Ann Arbor Lodge No325 (BPOE) ΔNO2-1813 339-41 Faber's Fabric dry gds ΔNO2-1813 339-41 Faber's Fabric dry gds ΔNO2-1813 339-41 Faber's Fabric dry gds ΔNO2-5626 44 Wagner Building 345 Micrometrical Mfg Co (ofc) ΔNO2-5626 410 Detroit Edison Co The (br) ΔNO2-5626 410 Detroit Edison Co The (br) ΔNO2-56361 422 Advance Interiors int dec ΔNO8-9614 423 Advance Interiors int dec ΔNO8-9614 424 Mich European Car Corp auto dir ΔNO8-9661 428 Apartments 424 Mich European Car Corp (used cars) ΔNO5-5801 Bussell Floyd E Bussell Fl		
 Ist fi Ann Arbor Real Est Co 4NO2-4503 2 Drake Wayy 3 Fowler T Robt 4NO2-3829 4 Marchese Anthony 332-34 Loy's Snapp Serv restr ANO5-5934 333 Tot's Barber Shop 4NO8-6262 335 Art's Barber Shop 4NO8-6262 336 Elks Temple 4NO2-1813 Ann Arbor Lodge No 325 (BPOE) ANO2-1813 Elks Club 4NO2-1813 Ano2-152 ANO2-1132 Belks Temple 4NO2-1813 ANO2-132 ANO2-5526 ANO2-5626 Agener Building 345 Micrometrical Mfg Co (ofc) ANO2-6526 ANO2-6526 Agener Building ANO2-6526 Ano2-6526 Ano2-6526 Ano2-6526 Ano8-9336 Cole's shop fl covering ANO2-6526 ANO2-6526 Ano8-6128 Stoken Beauty Shop 4NO2-20104 Koken Beauty Shop 4NO2-8304 552 Parkis Nicholas A ⊕ 4NO2-8304 556 Rowe Andrew A ⊕ 4NO2-8304 556 Rowe Andrew A ⊕ 4NO2-7118 567 Rowe Andrew A ⊕ 4NO2-7274 560 Vacant ANO8-9614 Ano8-561 Mich European Car Corp auto dir ANO5-5661 Ano8-561 Ano8-561 Ano8-561 Bussell Floyd E No Return Martin Everyla L Ano8-5226 Packard begins Ano8-2226 Packard begins Ano8-2226 Packard begins Ano8-2226 Ano8-24407 Car Coake Lable Jcos Mins © 		
 2 Drake Wavy 3 Fowler T Robit ΔNO2-3829 4 Marchese Anthony 332-34 Loy's Snappy Serv restr ΔNO5-5934 333 Tots & Teen's Studio (Div Gal- braith-Solar Photogs Inc) laby ΔNO5-5934 335 Art's Barber Shop ΔNO8-6262 337 Pittsburgh Plate Glass Co ΔNO2-1813 339-41 Faber's Fabric dry gds ΔNO2-1813 343 Wagner Building 440 Ancews Herbert H ΔNO2-0834 455 Micrometrical Mfg Co (ofc) ΔNO2-5626 440 Andrews Herbert H ΔNO2-2517 533 Municipal Parking Lot 401 Detroit Edison Co The (br) ΔNO2-5624 410 Haller Elsa L @ ΔNO8-6242 410 Haller Elsa L @ ΔNO8-6624 416 Nixon Myrtie L Mrs @ ΔNO8-5801 424 Mich European Car Corp auto df ΔNO8-5801 Bursell Floyd E 2 No Return 3 Howard Floyd 4 Martin Constance G 5 No Return 3 Howard Floyd 4 Martin Constance G 5 No Return 4 Martin Constance G 5 No Return 3 Howard Floyd 4 Martin Beverly L 431 Faber Serv Sta gas sta ΔNO8-26326 434 Ladie Wash Swath Swat		
 3 Fowler T Robt ΔNO2-3829 4 Marchess Anthony 332-34 Loy's Snappy Serv restr ΔNO2-5683 333 Tot's Barber Studio (Div Gal- braith-Solar Photogs Inc) laby ΔNO5-5064 335 Art's Barber Shop ΔNO8-6262 337 Pittsburgh Plate Glass Co ΔNO3-4117 338 Elks Temple ΔNO2-1813 Ann Arbor Lodge No 325 (BPOE) ΔNO2-1813 Elks Club ΔNO2-1813 ANO2-1132 ANO2-5526 347 Quality Bakery ΔNO3-2361 349 Wagner Bullding ΔNO2-4526 347 Quality Bakery ΔNO3-2361 349 Wagner Bullding ΔNO2-4451 401 Detroit Edison Co The (br) ΔNO2-4451 410 Nalter Elsa L © ΔNO8-6524 410 Halter Elsa L © ΔNO8-6524 412 Advance Interiors int dec ΔNO8-5614 423 Advance Interiors int dec ΔNO8-5614 424 Mich European Car Corp auto dla ΔNO8-7963 424 Mich European Car Corp auto dla ΔNO8-7963 426 Apartments 1 Bussell Floyd E 2 No Return 3 Howard Floyd 3 Bussell Floyd E 2 No Return 431 Faber Sery Sta gas sta ΔNO8-9226 434 Leslie Jessie M Mrs © 		ord Tru Den Deauty Saton Shoz-010
 4 Marchese Anthony 332-34 Loy's Snappy Serv restr ANO8-5934 333 Tots & Teen's Studio (Div Gal- braith-Solar Photogs Inc) laby ANO5-5064 335 Art's Barber Shop ANO8-6262 337 Pittsburgh Plate Glass Co ANO2-1813 338 Elks Temple ANO2-1813 Ann Arbor Lodge No 325 (BPOE) ANO2-1813 339-41 Faber's Fabric dry gds ANO2-1813 343 Wagner Bulding 343 Wagner Bulding 343 Wagner Bulding 343 Wagner Bulding 344 Wagner Bulding Co (ofc) ANO2-5626 347 Quality Bakery ANO3-2361 348 Quality Shoe Repr ANO2-4551 353 Municipal Parking Lot 401 Detroit Edison Co The (br) ANO2-4451 410 Haller Elsa L @ ANO8-6624 418 Nixon Myrtie L Mrs @ ANO8-6914 423 Advance Interiors int dec ANO8-7963 424 Mich European Car Corp (used cars) ANO5-5861 428 Apartments 1 Bussell Floyd E 1 Bussell Floyd B 1 Buss		510 ¹ / ₂ Lindland Gordon L real est
 332-34 Loy's Snappy Serv restr ANO8-5934 333 Tots & Teen's Studio (Div Gal- braith-Solar Photogs Inc) laby ANO5-5064 335 Art's Barber Shop ANO8-6262 337 Pittsburgh Plate Glass Co ANO3-4817 338 Elks Temple ANO2-1813 Ana Arbor Lodge No 325 (BPOE) ANO2-1813 339-41 Faber's Fabric dry gds ANO2-1813 339-41 Faber's Fabric dry gds ANO2-1813 339-41 Faber's Fabric dry gds ANO2-21132 339-41 Faber's Fabric dry gds ANO2-21132 339-41 Faber's Fabric dry gds ANO2-2656 347 Quality Bakery ANO3-2361 346 Wagner Bullding ANO2-5266 347 Quality Bakery ANO3-2361 349 Quality Shoe Repr ANO2-4451 400 Detroit Edison Co The (br) ANO2-4451 410 Halter Elsa L ⊕ ANO8-6624 416 Nixon Myrtie L Mrs ⊕ ANO8-6914 412 Lloyd's Super Serv gas sta ANO8-6914 413 Nixon Myrtie L Mrs ⊕ ANO8-7963 ANO8-7963 ANO8-7963 424 Mich European Car Corp (used cars) ANO5-5801 426 Apartments 1 Bussell Floyd E 2 No Return 6 Martin Beverly L 431 Faber Serv Sta gas sta ANO8-9226 Packard begins Packard begins 434 Lasite Jesite Jesite M Mrs ⊕ 		ANO2-5683
 32-34 Loy's Snappy Serv restr ANO8-5934 333 Tots & Teen's Studio (Div Gal- braith-Solar Photogs Inc) laby ANO5-5064 335 Pritis Barber Shop ANO8-6262 337 Pittisburgh Plate Glass Co ANO3-4117 388 Elks Temple ANO2-1813 398-41 Faber's Fabric dry gds ANO2-1813 399-41 Faber's Fabric dry gds ANO2-1813 399-41 Faber's Fabric dry gds ANO2-1813 339-41 Faber's Fabric dry gds ANO2-1813 343 Wagner Bullding 343 Wagner Bullding 343 Wagner Bullding 343 Wagner Bullding 344 Wagner Bullding 345 Micrometrical Mig Co (ofc) ANO2-5266 347 Quality Bakery ANO3-2361 ANO2-4451 401 Detroit Edison Co The (br) ANO2-4451 410 Halter Elsa Lo ANO8-6624 ANO8-6914 412 Advance Interiors int dec ANO8-7963 424 Mich European Car Corp auto dlr ANO8-7963 424 Mich European Car Corp auto dlr ANO5-5861 428 Apartments 1 Bussell Floyd E 2 No Return 3 Howard Floyd 4 Martin Constance G 5 No Return 4 Martin Sever Sta gas sta ANO8-9226 4 Batton Jesse R ANO3-2776 5 Baber Serv Sta gas sta ANO8-9226 5 Backard begins 5 Backard begins<		512 Ann Arbor-Reproduction Serv
 ANO8-5934 333 Tots & Teer's Studio (Div Galbraith-Solar Photogs Inc) laby ANO5-5064 335 Art's Barber Shop ANO8-6262 337 Pittsburgh Plaie Glass Co ANO2-4813 338 Elks Temple ANO2-1813 Ann Arbor Lodge No 325 (BPOE) ANO2-1813 339-41 Faber's Fabric dry gds ANO2-1813 339-41 Faber's Fabric dry gds ANO2-1813 343 Wagner Building 344 Wagner Building 345 Micrometrical Mfg Co (ofc) ANO2-5626 347 Quality Bakery ANO3-2361 348 Quality Bakery ANO3-2361 349 Quality Bakery ANO3-2361 349 Quality Bakery ANO3-2361 340 Detroit Edison Co The (br) ANO2-4451 310 Detroit Edison Co The (br) ANO8-9212 310 Haller Elsa L @ ANO8-6624 311 Riber Sey 3 312 Advance Interiors int dec ANO8-7963 313 Avance-1teriors int dec ANO8-7963 314 Wacher Dropean Car Corp auto dlr ANO5-5861 315 Burd Geo W ANO2-0316 316 Rowe Andrew A @ ANO2-3822 317 Bursell Floyd E 318 Noward Floyd 318 Genturn 319 Haber Sey Sta gas sta ANO8-9226 320 Return 3310 Arbor Deologe Store ANO8-9226 333 Antri Deverly L 333 Burd Floyd E 343 Bussell Floyd E 344 Martin Constance G 345 Moward Floyd 343 Eastie Jessie M Mrs @ 	332-34 Loy's Snappy Serv restr	
 333 Tots & Teen's Studio (Div Galbrich ANOS-5064 335 Art's Barber Shop ΔNO8-6262 337 Pittsburgh Plate Glass Co ΔNO3-4117 338 Elks Temple ΔNO2-1813 339-41 Faber's Fabric dry gds ΔNO2-1132 339-41 Faber's Fabric dry gds ΔNO2-1132 339-41 Faber's Fabric dry gds ΔNO2-1132 339-41 Faber's Fabric dry gds ΔNO2-21132 339-41 Faber's Fabric dry gds ΔNO2-5626 347 Quality Bakery ΔNO3-2361 348 Wagner Building 349 Quality Shoe Repr 353 Municipal Parking Lot 401 Detroit Edison Co The (br) ΔNO2-4451 402 Lloyd's Super Serv gas sta ΔNO8-6912 410 Haller Elsa L @ ΔNO8-6624 416 Nixon Myrtie L Mrs @ ΔNO8-9212 410 Haller Elsa L @ ΔNO8-6624 416 Nixon Myrtie L Mrs @ ΔNO8-6914 423 Advance Interiors int dec ΔNO8-6914 424 Mich European Car Corp (used cars) ΔNO5-5801 Bursell Floyd E 1 Bussell Floyd E 1 Nord Theore Stata ΔNO8-9226 1 Faber Serv Sta gas sta ΔNO8-9226 1 Eusie J Essie M Mrs @ 3 Howard Floyd 434 Lestie Jessie M Mrs @ 435 Baiton Jesse R ΔNO3-2776 436 Lestie Jessie M Mrs @ 	ANO8-5934	
 braith-Solar Photogs Inc) laby ANOS-5664 335 Art's Barber Shop ΔNO8-6262 ANOS-4117 338 Elks Temple ΔNO2-1813 Ann Arbor Lodge No 325 (BPOE) ANO2-1813 Elks Club ΔNO2-1813 ANO2-1813 Sap-41 Faber's Fabric dry gds ΔNO2-1813 Sap-41 Faber's Fabric dry gds ΔNO2-182 ANO2-182 ANO2-182 ANO2-25826 ANO2-25826 ANO2-25826 ANO2-25826 ANO2-25826 ANO2-25826 ANO2-25826 ANO2-25826 ANO2-2626 ANO2-24451 ANO8-96212 ANO8-9614 ANO8-7963 ANO8-7964 ANO8-7964 ANO8-7964 ANO8-7964 ANO8-7964 ANO8-7960 ANO8-9226		
 ANOS-5064 335 Art's Barber Shop ANO8-6262 337 Pittsburgh Plate Glass Co ANO3-4113 338 Elks Temple ANO2-1813 AnA Arbor Lodge No 325 (BPOE) ANO2-1813 Elks Club ANO2-1813 339-41 Faber's Fabric dry gds ANO2-1132 339-41 Faber's Fabric dry gds ANO2-1132 343 Wagner Building 343 Wagner Building 344 Wagner Building 345 Micrometrical Mfg Co (ofc) ANO2-5626 347 Quality Bakery ANO3-2361 348 Wagner Building Lot 353 Municipal Parking Lot 353 Municipal Parking Lot 36 401 Detroit Edison Co The (br) ANO2-4451 402 Lloyd's Super Serv gas sta ANO8-9212 410 Haller Elsa L © ANO8-6624 416 Nixon Myrtie L Mrs © ANO8-7187 423 Advance Interiors int dec ANO8-7963 424 Mich European Car Corp usto dir ANO5-5861 423 Advance Interiors int dec Cars) ANO5-5801 Bussell Floyd E I Bussell Floyd E I Bussell Floyd E I Bussell Floyd E No Return Howard Floyd Martin Constance G NO Return ANO8-9226 Packard Degins 434 Lesile Jessie M Mrs © 		
 335 Ari's Barber Shop ΔNO8-6262 337 Pittsburgh Plate Glass Co ΔNO3-4117 338 Elks Temple ΔNO2-1813 Ann Arbor Lodge No 325 (BPOE) ΔNO2-1813 Elks Club ΔNO2-1813 339-41 Faber's Fabric dry gds ΔNO2-182 343 Wagner Bullding 345 Micrometrical Mfg Co (ofc) ΔNO2-5626 347 Quality Bakery ΔNO3-2361 349 Quality Bakery ΔNO3-2361 353 Municipal Parking Lot 401 Detroit Edison Co The (br) ΔNO2-4451 402 Lloyd's Super Serv gas sta ΔNO8-9212 410 Haller Elsa L © ΔNO8-6624 416 Nixon Myrtie L Mrs © ΔNO8-5861 423 Advance Interiors int dec ΔNO8-9212 410 Haller Elsa L © ΔNO8-6624 416 Nixon Myrtie L Mrs © ΔNO8-5861 424 Mich European Car Corp usto dlr ΔNO8-56861 428 Apartments 1 Bussell Floyd E 2 No Return 3 Howard Floyd 4 Martin Constance G 5 No Return 6 Martin Beverly L 431 Faber Serv Sta gas sta ΔNO8-9226 434 Leslie Jessie M Mrs © 		
 337 Pittsburgh Plate Glass Co AN03-4117 338 Elks Temple ANO2-1813 Ann Arbor Lodge No 325 (BPOE) ANO2-1813 Elks Club ANO2-1813 339-41 Faber's Fabric dry gds ANO2-1132 339-41 Faber's Fabric dry gds ANO2-1132 339-41 Faber's Fabric dry gds ANO2-1132 349 Wagner Bulding 345 Micrometrical Mfg Co (ofc) ANO2-5626 347 Quality Bakery ANO3-2361 349 Quality Shoe Repr ANO2-4451 401 Detroit Edison Co The (br) ANO2-4451 410 Haller Elsa L @ ANO8-6624 416 Nixon Myrtie L Mrs @ ANO8-9863 424 Mich European Car Corp auto dlr ANO8-7963 424 Mich European Car Corp auto dlr ANO8-7963 425 Apartments 1 Bussell Floyd E No Return 3 Howard Floyd 2 No Return 3 Howard Floyd 428 Apartments 1 Bussell Floyd E No Return 416 Faber Serv Sta gas sta ANO8-9226 424 Leslie Jessie M Mrs @ 		
 AN03-4117 338 Elks Temple ANO2-1813 Ann Arbor Lodge No 325 (BPOE) ANO2-1813 339-41 Faber's Fabric dry gds ANO2-1132 343 Wagner Building 343 Wagner Building 344 Magner Building 345 Micrometrical Mfg Co (ofc) ANO2-5626 347 Quality Bakery ANO3-2361 349 Quality Shoe Repr 353 Municipal Parking Lot 8 401 Detroit Edison Co The (br) ANO2-4451 402 Loyd's Super Serv gas sta ANO8-9212 410 Haller Elsa L © ANO8-6624 416 Nixon Myrtie L Mrs © ANO8-7963 424 Mich European Car Corp usto dir ANO8-7963 424 Mich European Car Corp usto dir ANO8-7963 424 Mich European Car Corp (used cars) ANO5-5801 Bursell Floyd E No Return Howard Floyd Martin Constance G No Return Martin Beverly L 431 Faber Serv Sta gas sta ANO8-9226 Martin Beverly L 431 Faber Serv Sta gas sta ANO8-9226 434 Leslie Jessie M Mrs © 		Alery Cora M Mrs ANO8-1895
 338 Elks Temple ΔNO2-1813 Ann Arbor Lodge No 325 (BPOE) ΔNO2-1813 Elks Club ΔNO2-1813 339-41 Faber's Fabric dry gds ΔNO2-1132 343 Wagner Building 345 Micrometrical Mfg Co (ofc) ΔNO2-5526 347 Quality Bakery ΔNO3-2361 349 Quality Shoe Repr 353 Municipal Parking Lot 8 401 Detroit Edison Co The (br) ΔNO2-4451 402 Lloyd's Super Serv gas sta ΔNO8-9212 410 Patroit Edison Co The (br) ΔNO2-4451 402 Lloyd's Super Serv gas sta ΔNO8-9212 414 Milter Elas L © ΔNO8-6624 416 Nixon Myrtie L Mrs © ΔNO8-7963 423 Advance Interiors int dec ΔNO8-7963 424 Mich European Car Corp auto dlr ΔNO5-5861 Mich European Car Corp (used cars) ΔNO5-5801 Burd Geo W ΔNO2-0316 428 Apartments 1 Bussell Floyd E 2 No Return 3 Howard Floyd 428 Apartments 1 Bussell Floyd E 2 No Return 3 Howard Floyd 4 Martin Constance G 5 No Return 6 Martin Beverly L 431 Faber Serv Sta gas sta ΔNO8-9226 434 Leslie Jessie M Mrs © 434 Leslie Jessie M Mrs © 		
 Ann Arbor Lodge No 325 (BPOE) ANO2-1813 Biks Club ΔNO2-1813 Biks Club ΔNO2-2361 Biks Club ΔNO3-2361 Biks Club Constance G No Return Biks Club Constance G No Return Biks Club Ano2-9326 Biks Club ΔNO2-0316 Biks Club Constance G No Return Biks S26 Biks Bik Floyd E No Return Biks Bik Floyd E So Return ANO8-9226 Biks Cluc Sox Conters	ANO3-4117	524 US Army Reserve Center
 ΔNO2-1813 Elks Club ΔNO2-1813 339-41 Faber's Fabric dry gds ΔNO2-132 343 Wagner Building 345 Micrometrical Mfg Co (ofc) ΔNO2-5626 347 Quality Bakery ΔNO3-2361 353 Municipal Parking Lot 401 Detroit Edison Co The (br) ΔNO2-4451 402 Lloyd's Super Serv gas sta ΔNO8-9212 410 Haller Elsa L © ΔNO8-6624 416 Nixon Myrtie L Mrs © ΔNO8-7963 . 423 Advance Interiors int dec ΔNO8-7963 . 424 Mich European Car Corp auto dlr ΔNO8-5861 423 Advance Interiors int dec ΔNO8-7963 . 424 Mich European Car Corp auto dlr ΔNO5-5861 428 Apartments 428 Apartments 1 Bussell Floyd E 2 No Return 3 Howard Floyd 434 Karin Beverly L 431 Faber Serv Sta gas sta ΔNO8-9226 434 Leslie Jessie M Mrs © 	338 Elks Temple ANO2-1813	ANO2-0556
 ΔNO2-1813 Elks Club ΔNO2-1813 339-41 Faber's Fabric dry gds ΔNO2-1132 343 Wagner Building 343 Wagner Building 344 Martin Constance G 5 No Return 6 Martin Beverly L 6 Anole -9226 7 Kyer Model Lndry & Clars ΔNO2-1813 5 29 A & L Battery & Elec Serv Inc auto parts whol ΔNO2-2517 5 33 Miller's Dairy Farm Store Inc ΔNO2-2451 5 44 Andrews Herbert H ΔNO2-8304 5 45 Cole's shop fl covering ΔNO8-6128 5 48 Koken Beauty Shop ΔNO2-0104 Koken Paul @ ΔNO2-0104 5 50 Rowe Andrew A @ ΔNO8-7178 Kiddie Korner toys and games ΔNO8-7187 6 10 Pritchard Drug Store ΔNO3-4341 6 10 Sherm's Texaco Serv gas sta ΔNO2-3664 6 10 Pritchard Drug Store ΔNO3-4321 6 10 Faber Serv Sta gas sta ΔNO8-9226 7 Kyer Model Lndry & Clars ΔNO3-4185 6 13 Buton Jesse R ΔNO2-5776 6 34 Batton Jesse R ΔNO2-5776 6 34 Batton Jesse R ΔNO3-2776 5 14 Andrews Herbert H ΔNO2-8304 5 14 Andrews Herbert H ΔNO2-8304 5 16 Cole's shop fl covering ΔNO8-6128 5 44 Andrews Herbert H ΔNO2-0104 Koken Paul @ ΔNO2-0104 Koken Paul @ ΔNO2-0104 5 10 Cole's shop fl covering ΔNO8-6128 5 48 Koken Beauty Shop ΔNO2-0104 5 10 Cole's Shop fl covering ΔNO8-9226 5 2 2 2 2 2 2 2 2 2 2 2 2 2 2 2 2 2 2 2	Ann Arbor Lodge No 325 (BPOE)	
 Elks Club ΔNO2-1813 339-41 Faber's Fabric dry gds ΔNO2-1132 343 Wagner Building 343 Wagner Building 345 Micrometrical Mfg Co (ofc) ΔNO2-5626 347 Quality Bakery ΔNO3-2361 349 Quality Bakery ΔNO3-2361 349 Quality Bakery ΔNO3-2361 349 Quality Bakery ΔNO3-2361 350 Municipal Parking Lot 36 401 Detroit Edison Co The (br) ΔNO2-4451 402 Loyd's Super Serv gas sta ΔNO8-9212 410 Haller Elsa L @ ΔNO8-6624 416 Nixon Myrtie L Mrs @ ΔNO8-6914 423 Advance Interiors int dec ΔNO8-7963 424 Mich European Car Corp auto dlr ΔNO5-5861 Mich European Car Corp (used cars) ΔNO5-5801 Bursd Floyd E 1 Bussell Floyd E 2 No Return 3 Howard Floyd 4 Martin Constance G 5 No Return 6 Martin Beverly L 431 Faber Serv Sta gas sta ΔNO8-9226 434 Leslie Jessie M Mrs @ 	ANO2-1813	529 A & L Battery & Elec Serv Inc
 339-41 Faber's Fabric dry gds ANO2-1132 343 Wagner Bullding 345 Micrometrical Mfg Co (ofc) ANO2-5626 347 Quality Bakery ANO3-2361 353 Municipal Parking Lot 401 Detroit Edison Co The (br) ANO2-4451 402 Lloyd's Super Serv gas sta ANO8-9212 410 Haller Elsa L © ANO8-6624 416 Nixon Myrtie L Mrs © ANO8-7963 424 Mich European Car Corp auto dlr ANO8-7963 424 Mich European Car Corp auto dlr ANO8-7963 424 Mich European Car Corp (used cars) ANO5-5801 Burd Geo W ANO2-0316 428 Apartments 1 Bussell Floyd E 2 No Return 3 Howard Floyd 4 Martin Constance G 5 No Return 6 Martin Beverly L 431 Faber Serv Sta gas sta ANO8-9226 434 Leslie Jessie M Mrs © 	Elks Club ANO2-1813	
 ANO2-1132 343 Wagner Bullding 345 Micrometrical Mfg Co (ofc) ANO2-5626 347 Quality Bakery ANO3-2361 349 Quality Shoe Repr 353 Municipal Parking Lot 8 401 Detroit Edison Co The (br) ANO2-4451 402 Lloyd's Super Serv gas sta ANO8-9212 410 Haller Elsa L © ANO8-6624 416 Nixon Myrtie L Mrs © ANO8-7963 424 Mich European Car Corp auto dlr ANO8-7963 424 Mich European Car Corp (used cars) ANO5-5861 428 Apartments 1 Bussell Floyd E 2 No Return 3 Howard Floyd 4 Martin Constance G 5 No Return 6 Martin Beverly L 431 Faber Serv Sta gas sta ANO8-9226 9ackard begins 434 Leslie Jessie M Mrs © 	339-41 Faber's Fabric dry gds	533 Miller's Dairy Farm Store Inc
 343 Wagner Building 344 Andrews Herbert H ΔNO2-8304 345 Micrometrical Mfg Co (ofc) ΔNO2-5626 347 Quality Bakery ΔNO3-2361 349 Quality Shoe Repr 353 Municipal Parking Lot 8 401 Detroit Edison Co The (br) ΔNO2-4451 402 Lloyd's Super Serv gas sta ΔNO8-9212 410 Haller Elsa L © ΔNO8-6624 416 Nixon Myrtie L Mrs © 423 Advance Interiors int dec ΔNO8-7963 424 Mich European Car Corp auto dlr ΔNO8-7963 424 Mich European Car Corp (used cars) ΔNO2-0316 428 Apartments 1 Bussell Floyd E 2 No Return 3 Howard Floyd 4 Martin Constance G 5 No Return 6 Martin Beverly L 431 Faber Serv Sta gas sta ΔNO8-9226 434 Leslie Jessie M Mrs © 544 Andrews Herbert H ΔNO2-8304 545 Cole*s shop fl covering ΔNO2-0104 Koken Paul © ΔNO2-0104 522 Perakis Nicholas A © ΔNO2-104 552 Perakis Nicholas A © ΔNO2-104 563 Dick*'s Pure Oll Serv gas sta ΔNO8-71187 600 Pritchard Drug Store ΔNO3-4344 601 Sherm's Texaco Serv gas sta ΔNO8-7363 606 Ivory Photo photogs ΔNO8-8413 615 Coca-Cola Btlg Co (whse) 617 Faber Seymour ΔNO3-6905 618 Gent Electrical Shop contrs ΔNO2-4407 624 Fox Tent & Awning Co ΔNO2-444 633 Bel-Aire Kar Wash ΔNO2-5776 634 Batton Jesse R ΔNO3-2765 	ANO2-1132	
 345 Micrometrical Mfg Co (ofc)	343 Wagner Building	
 ANO2-5626 347 Quality Bakery ΔNO3-2361 349 Quality Shoe Repr 353 Municipal Parking Lot 8 548 Koken Beauty Shop ΔNO2-0104 Koken Paul @ ΔNO2-0104 552 Perakis Nicholas A @ ΔNO2-118 556 Rowe Andrew A @ ΔNO8-7274 560 Vacant 560 Vacant 561 Dick's Pure Oil Serv gas sta ΔNO8-9610 562 Whizzer Mtr Sls motor scooters ΔNO8-6914 423 Advance Interiors int dec ΔNO8-6914 423 Advance Interiors int dec ΔNO8-5963 424 Mich European Car Corp auto dlr ΔNO8-5861 Mich European Car Corp (used cars) ΔNO5-5861 Burd Geo W ΔNO2-0316 428 Apartments 1 Bussell Floyd E 2 No Return 3 Howard Floyd 4 Martin Constance G 5 No Return 6 Martin Beverly L 431 Faber Serv Sta gas sta ΔNO8-9226 Packard begins 434 Leslie Jessie M Mrs @ 	345 Micrometrical Mfg Co (ofc)	
 347 Quality Bakery ∆NO3-2361 349 Quality Shoe Repr 353 Municipal Parking Lot 8 401 Detroit Edison Co The (br) ∆NO2-4451 402 Lloyd's Super Serv gas sta ∆NO8-9212 410 Haller Elsa L © ∆NO8-6624 416 Nixon Myrtie L Mrs © ∆NO8-7963 423 Advance Interiors int dec ∆NO8-7963 424 Mich European Car Corp auto dlr ∆NO5-5861 Mich European Car Corp (used cars) ∆NO5-5801 Burd Geo W ∆NO2-0316 428 Apartments 1 Bussell Floyd E 2 No Return 3 Howard Floyd 2 No Return 3 Howard Floyd 431 Faber Serv Sta gas sta ∆NO8-9226 Martin Constance G 5 No Return 6 Martin Beverly L 431 Faber Serv Sta gas sta ∆NO8-9226 434 Leslie Jessie M Mrs © 548 Koken Beauty Shop ∆NO2-0104 Koken Paul © ∆NO2-0104 Koken Paul © ∆NO2-0104 552 Perakis Nicholas A © ∆NO2-0104 552 Perakis Nicholas A © ∆NO2-0116 563 Dick's Pure Oil Serv gas sta ∆NO8-9206 564 Whizzer Mtr Sls motor scooters ∆NO8-7187 617 Faber Serv Sta gas sta ∆NO2-4407 624 Fox Tent & Awning Co ∆NO2-4407 624 Fox Tent & Awning Co ∆NO2-4407 627 Kyer Model Lndry & Clnrs ∆NO2-4185 633 Bel-Aire Kar Wash ∆NO2-5776 634 Batton Jesse R ∆NO2-7765 	ANO2 5626	
 349 Quality Shoe Repr 353 Municipal Parking Lot 8 401 Detroit Edison Co The (br)	ANO2-3020	
 353 Municipal Parking Lot 353 Municipal Parking Lot 354 Municipal Parking Lot 355 Perakis Nicholas A @ ΔNO2-118 556 Rowe Andrew A @ ΔNO8-7274 556 Rowe Andrew A @ ΔNO8-7274 556 Rowe Andrew A @ ΔNO8-7274 557 Perakis Nicholas A @ ΔNO8-718 558 Dick's Pure Oil Serv gas sta ΔNO8-9912 410 Haller Elsa L @ ΔNO8-6624 416 Nixon Myrtie L Mrs @ ΔNO8-6914 423 Advance Interiors int dec ΔNO8-7963 424 Mich European Car Corp auto dlr ΔNO5-5861 Burd Geo W ΔNO2-0316 428 Apartments 1 Bussell Floyd E 2 No Return 3 Howard Floyd 4 Martin Constance G 5 No Return 6 Martin Beverly L 431 Faber Serv Sta gas sta ΔNO8-9226 434 Leslie Jessie M Mrs @ 	347 Quality Bakery ANO3-2301	548 Koken Beauty Shop 4NO2-0104
 556 Rowe Andrew A © ΔNO8-7274 401 Detroit Edison Co The (br) ΔNO2-4451 402 Lloyd's Super Serv gas sta ΔNO8-9212 410 Haller Elsa L © ΔNO8-6624 416 Nixon Myrtie L Mrs © ΔNO8-6914 423 Advance Interiors int dec ΔNO8-7963 424 Mich European Car Corp auto dlr ΔNO5-5861 Mich European Car Corp (used cars) ΔNO5-5801 Burd Geo W ΔNO2-0316 428 Apartments 1 Bussell Floyd E 2 No Return 3 Howard Floyd 4 Martin Constance G 5 No Return 6 Martin Beverly L 431 Faber Serv Sta gas sta ΔNO8-9226 Packard begins 434 Leslie Jessie M Mrs © 		Koken Paul @ ANO2-0104
 401 Detroit Edison Co The (br) ΔNO2-4451 402 Lloyd's Super Serv gas sta ΔNO8-9212 410 Haller Elsa L		552 Perakis Nicholas A @ ANO2-110
 563 Dick's Pure Oil Serv gas sta ΔNO8-9212 563 Dick's Pure Oil Serv gas sta ΔNO8-9212 563 Dick's Pure Oil Serv gas sta ΔNO8-9610 564 Whizzer Mtr Sls motor scooters ΔNO8-7178 563 Dick's Pure Oil Serv gas sta ΔNO8-9610 564 Whizzer Mtr Sls motor scooters ΔNO8-7178 600 Pritchard Drug Store ΔNO3-434 601 Sherm's Texaco Serv gas sta ΔNO8-7187 600 Pritchard Drug Store ΔNO3-434 601 Sherm's Texaco Serv gas sta ΔNO2-3664 602 Van's Mkt gros ΔNO2-3622 604 Miller Roy ΔNO2-3622 6054 Whizzer Mtr Sls motor scooters ΔNO8-7187 600 Pritchard Drug Store ΔNO3-434 601 Sherm's Texaco Serv gas sta ΔNO2-3664 602 Van's Mkt gros ΔNO2-3622 604 Miller Roy ΔNO2-4945 Miller Therese M ΔNO5-3727 606 Ivory Photo photogs ΔNO8-8413 615 Coca-Cola Btlg Co (whse) 617 Faber Seymour ΔNO3-6905 618 Genl Electrical Shop contrs ΔNO2-6526 624 Fox Tent & Awning Co ΔNO2-444 627 Kyer Model Lndry & Clnrs ΔNO2-4407 633 Bel-Aire Kar Wash ΔNO2-5776 634 Batton Jesse R ΔNO3-2765 	8	556 Rowe Andrew A © △NO8-7274
 ΔNO2-4451 402 Lloyd's Super Serv gas sta ΔNO8-9212 410 Haller Elsa L © ΔNO8-6624 416 Nixon Myrtie L Mrs © ΔNO8-6914 423 Advance Interiors int dec ΔNO8-7963 424 Mich European Car Corp auto dlr ΔNO5-5861 Mich European Car Corp (used cars) ΔNO5-5801 Burd Geo W ΔNO2-0316 428 Apartments 1 Bussell Floyd E 2 No Return 3 Howard Floyd 4 Martin Constance G 5 No Return 6 Martin Beverly L 431 Faber Serv Sta gas sta ΔNO8-9226 434 Leslie Jessie M Mrs © 563 Dick's Pure Oil Serv gas sta ΔNO8-9600 564 Whizzer Mtr Sls motor scooters ΔNO8-7178 600 Pritchard Drug Store ΔNO3-4346 602 Van's Mkt gros ΔNO2-3622 604 Miller Roy ΔNO2-3664 602 Van's Mkt gros ΔNO2-3622 604 Miller Roy ΔNO2-4945 Miller Therese M ΔNO5-5776 606 Ivory Photo photogs ΔNO8-8413 615 Coca-Cola Btlg Co (whse) 617 Faber Seymour ΔNO3-6905 618 Genl Electrical Shop contrs ΔNO2-4407 627 Kyer Model Lndry & Clnrs ΔNO3-4185 633 Bel-Aire Kar Wash ΔNO2-5776 634 Batton Jesse R ΔNO3-2765 	401 Detroit Edison Co The (br)	
402 Lloyd's Super Serv gas sta $\Delta NO8-9212$ 410 Haller Elsa L $@ \Delta NO8-6624$ 416 Nixon Myrtie L Mrs $@$ $\Delta NO8-6914$ 423 Advance Interiors int dec $\Delta NO8-7963$ 424 Mich European Car Corp auto dlr $\Delta NO5-5861$ Mich European Car Corp (used cars) $\Delta NO5-5801$ Burd Geo W $\Delta NO2-0316$ 428 Apartments 1 Bussell Floyd E 2 No Return 3 Howard Floyd 4 Martin Constance G 5 No Return 6 Martin Beverly L 431 Faber Serv Sta gas sta $\Delta NO8-9226$ Packard begins 424 Leslie Jessie M Mrs $@$ $\Delta NO8-7963$ $\Delta NO2-3664$ 600 Pritchard Drug Store $\Delta NO3-4341$ 601 Sherm's Texaco Serv gas sta $\Delta NO2-3664$ 602 Van's Mkt gros $\Delta NO2-3622$ 604 Miller Roy $\Delta NO2-3622$ 605 Ivory Photo photogs $\Delta NO8-8413$ 615 Coca-Cola Btlg Co (whse) 617 Faber Seymour $\Delta NO3-6905$ 618 Genl Electrical Shop contrs $\Delta NO2-4407$ 624 Fox Tent & Awning Co $\Delta NO2-444$ Fox Sporting Goods Store $\Delta NO3-4185$ 633 Bel-Aire Kar Wash $\Delta NO2-5776$ 634 Batton Jesse R $\Delta NO3-27765$		563 Dick's Pure Oil Serv gas sta
 ANO8-9212 Haller Elsa L © ΔNO8-6624 Nixon Myrtie L Mrs © ΔNO8-6914 Advance Interiors int dec ΔNO8-7963 ANO8-7963 ANO8-7963 ANO5-5861 Mich European Car Corp auto dlr ΔNO5-5861 Mich European Car Corp (used cars) ΔNO5-5801 Burd Geo W ΔNO2-0316 Apartments I Bussell Floyd E No Return Howard Floyd Martin Constance G No Return Martin Beverly L Faber Serv Sta gas sta ΔNO8-9226 Packard begins Leslie Jessie M Mrs © 564 Whizzer Mtr Sls motor scooters ΔNO8-7178 Kiddie Korner toys and games ΔNO8-7187 Kiddie Korner toys and games ΔNO8-7187 Kiddie Korner toys and games ΔNO8-7187 G00 Pritchard Drug Store ΔNO3-4344 G01 Sherm's Texaco Serv gas sta ΔNO2-3664 G02 Van's Mkt gros ΔNO2-3622 Miller Roy ΔNO2-4945 Miller Roy ΔNO2-4945 Miller Therese M ΔNO5-3727 G06 Ivory Photo photogs ΔNO8-8413 G15 Coca-Cola Btlg Co (whse) Faber Serv Sta gas sta ΔNO8-9226 G27 Kyer Model Lndry & Clnrs ΔNO3-4185 G33 Bel-Aire Kar Wash ΔNO2-5776 G34 Batton Jesse R ΔNO3-2765 		ANO8-9600
 410 Haller Elsa L © ΔNO8-6624 416 Nixon Myrtie L Mrs © ΔNO8-6914 423 Advance Interiors int dec ΔNO8-7963 424 Mich European Car Corp auto dlr ΔNO5-5861 424 Mich European Car Corp (used cars) ΔNO5-5801 Burd Geo W ΔNO2-0316 428 Apartments 1 Bussell Floyd E 2 No Return 3 Howard Floyd 4 Martin Constance G 5 No Return 6 Martin Beverly L 431 Faber Serv Sta gas sta ΔNO8-9226 Packard begins 434 Leslie Jessie M Mrs © 410 Haller Elsa L © ΔNO8-6624 416 Nixon Myrtie L Mrs © 410 Avo8-6914 411 Faber Serv Sta gas sta ΔNO8-9226 411 Faber Serv Sta gas sta ΔNO8-9226 412 Leslie Jessie M Mrs © 		564 Whizzer Mtr Sls motor scooters
 Alion Myrtie L Mrs © ΔNO8-6914 Advance Interiors int dec ΔNO8-7963 Advos-7963 Mich European Car Corp auto dlr ΔNO5-5861 Mich European Car Corp (used cars) ΔNO5-5801 Burd Geo W ΔNO2-0316 Apartments Bussell Floyd E No Return Howard Floyd No Return Howard Floyd No Return Howard Floyd No Return Martin Constance G No Return Howard Floyd Son Return Martin Beverly L Faber Serv Sta gas sta ΔNO8-9226 Ano8-9226 Ano8-926 Ano8-926 Ano8-926 Ano9-2407 Ano9-2407 Ano9-2407 Ano9-2		ANO8-7178
 ΔNO8-6914 423 Advance Interiors int dec ΔNO8-7963 424 Mich European Car Corp auto dlr ΔNO5-5861 Mich European Car Corp (used cars) ΔNO5-5801 Burd Geo W ΔNO2-0316 428 Apartments 1 Bussell Floyd E 2 No Return 3 Howard Floyd 4 Martin Constance G 5 No Return 6 Martin Beverly L 431 Faber Serv Sta gas sta ΔNO8-9226 434 Leslie Jessie M Mrs © 		Kiddie Korner toys and games
 423 Advance Interiors int dec ΔNO8-7963 424 Mich European Car Corp auto dlr ΔNO5-5861 Mich European Car Corp (used cars) ΔNO5-5801 Burd Geo W ΔNO2-0316 428 Apartments 1 Bussell Floyd E 2 No Return 3 Howard Floyd 4 Martin Constance G 5 No Return 6 Martin Beverly L 431 Faber Serv Sta gas sta ΔNO8-9226 434 Leslie Jessie M Mrs © 600 Pritchard Drug Store ΔNO3-434 600 Pritchard Drug Store ΔNO3-434 601 Sherm's Texaco Serv gas sta ΔNO2-3664 602 Van's Mkt gros ΔNO2-3622 604 Miller Roy ΔNO2-4945 Miller Therese M ΔNO5-3727 606 Ivory Photo photogs ΔNO8-8413 615 Coca-Cola Btlg Co (whse) 617 Faber Seymour ΔNO3-6905 618 Genl Electrical Shop contrs ΔNO2-4407 627 Kyer Model Lndry & Clnrs ΔNO3-4185 633 Bel-Aire Kar Wash ΔNO2-5776 634 Batton Jesse R ΔNO3-2765 		
 ANO8-7963 ANO8-7963 Mich European Car Corp auto dlr ANO5-5861 Mich European Car Corp (used cars) ANO5-5801 Burd Geo W ANO2-0316 428 Apartments Bussell Floyd E No Return Howard Floyd Martin Constance G No Return Martin Beverly L Faber Serv Sta gas sta ANO8-9226 ANO8-9226 ANO8-9226<		600 Pritchand Drug Store ANO3-434
 424 Mich European Car Corp auto dlr ΔNO5-5861 Mich European Car Corp (used cars) ΔNO5-5801 Burd Geo W ΔNO2-0316 428 Apartments 1 Bussell Floyd E 2 No Return 3 Howard Floyd 4 Martin Constance G 5 No Return 6 Martin Beverly L 431 Faber Serv Sta gas sta ΔNO8-9226 Packard begins 434 Leslie Jessie M Mrs © 424 Mich European Car Corp (used cars) ΔNO2-3664 602 Van's Mkt gros ΔNO2-3622 604 Miller Roy ΔNO2-4945 Miller Therese M ΔNO5-3727 606 Ivory Photo photogs ΔNO8-8413 615 Coca-Cola Btlg Co (whse) 617 Faber Seymour ΔNO3-6905 618 Genl Electrical Shop contrs ΔNO2-6526 624 Fox Tent & Awning Co ΔNO2-444 Fox Sporting Goods Store ΔNO3-4185 633 Bel-Aire Kar Wash ΔNO2-5776 634 Batton Jesse R ΔNO3-2765 	423 Advance Interiors int dec	Col Sharm's Tayana Sarry and sta
 424 Mich European Car Corp auto dlr ΔNO5-5861 Mich European Car Corp (used cars) ΔNO5-5801 Burd Geo W ΔNO2-0316 428 Apartments 1 Bussell Floyd E 2 No Return 3 Howard Floyd 4 Martin Constance G 5 No Return 6 Martin Beverly L 431 Faber Serv Sta gas sta ΔNO8-9226 Packard begins 434 Leslie Jessie M Mrs © 428 Miller Roy ΔNO2-3622 602 Van's Mkt gros ΔNO2-3622 604 Miller Roy ΔNO2-4945 Miller Therese M ΔNO5-3727 606 Ivory Photo photogs ΔNO8-8413 615 Coca-Cola Btlg Co (whse) 617 Faber Seymour ΔNO3-6905 618 Genl Electrical Shop contrs ΔNO2-6526 624 Fox Tent & Awning Co ΔNO2-44 Fox Sporting Goods Store ΔNO3-4185 633 Bel-Aire Kar Wash ΔNO2-5776 634 Batton Jesse R ΔNO3-2765 	ANO8-7963	ANO2 2664
 ΔNO5-5861 Mich European Car Corp (used cars) ΔNO5-5801 Burd Geo W ΔNO2-0316 428 Apartments 1 Bussell Floyd E 2 No Return 3 Howard Floyd 4 Martin Constance G 5 No Return 6 Martin Beverly L 431 Faber Serv Sta gas sta ΔNO8-9226 Packard begins 434 Leslie Jessie M Mrs © 602 Val S Mkt gros ΔNO2-4945 604 Miller Roy ΔNO2-4945 604 Miller Roy ΔNO2-4945 604 Miller Roy ΔNO2-4945 604 Miller Roy ΔNO2-4945 605 Loory Photo photogs ΔNO8-8413 615 Coca-Cola Btlg Co (whse) 617 Faber Seymour ΔNO3-6905 618 Genl Electrical Shop contrs ΔNO2-6526 624 Fox Tent & Awning Co ΔNO2-444 Fox Sporting Goods Store ΔNO2-4407 627 Kyer Model Lndry & Clnrs ΔNO3-4185 633 Bel-Aire Kar Wash ΔNO2-5776 634 Batton Jesse R ΔNO3-2765 	424 Mich European Car Corp auto dlr	4102-3004
 Mich European Car Corp (used cars) ΔNO5-5801 Burd Geo W ΔNO2-0316 428 Apartments 1 Bussell Floyd E 2 No Return 3 Howard Floyd 4 Martin Constance G 5 No Return 6 Martin Beverly L 431 Faber Serv Sta gas sta ΔNO8-9226 Packard begins 434 Leslie Jessie M Mrs © 604 Miller Roy ΔNO2-4945 606 Ivory Photo photogs ΔNO8-8413 615 Coca-Cola Btlg Co (whse) 617 Faber Seymour ΔNO3-6905 618 Genl Electrical Shop contrs ΔNO2-6526 624 Fox Tent & Awning Co ΔNO2-444 Fox Sporting Goods Store ΔNO2-4407 627 Kyer Model Lndry & Clnrs ΔNO3-4185 633 Bel-Aire Kar Wash ΔNO2-5776 634 Batton Jesse R ΔNO3-2765 	ANO5-5861	602 Van's Mikt gros ANO2-3622
cars) ΔNO5-5801 Burd Geo W ΔNO2-0316428Apartments606Ivory Photo photogs ΔNO8-8413428Apartments615Coca-Cola Btlg Co (whse)1Bussell Floyd E617Faber Seymour ΔNO3-69052No Return618Genl Electrical Shop contrs3Howard Floyd618Genl Electrical Shop contrs4Martin Constance G624Fox Tent & Awning Co ΔNO2-4445No Return627Kyer Model Lndry & Clnrs6Martin Beverly L627Kyer Model Lndry & Clnrs431Faber Serv Sta gas sta ΔNO8-9226633Bel-Aire Kar Wash ΔNO2-5776434Leslie Jessie M Mrs ©634Batton Jesse R ΔNO3-2765	Mich European Car Corp (used	604 Miller Roy ANO2-4945
Burd Geo W ΔNO2-0316606Ivory Photo photogs ΔNO8-8413428Apartments615Coca-Cola Btlg Co (whse)1Bussell Floyd E617Faber Seymour ΔNO3-69052No Return618Genl Electrical Shop contrs3Howard Floyd618Genl Electrical Shop contrs4Martin Constance G624Fox Tent & Awning Co ΔNO2-4415No Return606Ivory Photo photogs ΔNO8-84136Martin Constance G618Genl Electrical Shop contrs6Martin Beverly L624Fox Tent & Awning Co ΔNO2-4416Martin Beverly L627Kyer Model Lndry & Clnrs431Faber Serv Sta gas sta ΔNO8-9226633Bel-Aire Kar Wash ΔNO2-5776434Leslie Jessie M Mrs ©634Batton Jesse R ΔNO3-2765	cars) ANO5-5801	Miller Therese M ANO5-3727
 428 Apartments 1 Bussell Floyd E 2 No Return 3 Howard Floyd 4 Martin Constance G 5 No Return 6 Martin Beverly L 431 Faber Serv Sta gas sta	Burd Geo W ANO2-0316	606 Ivory Photo photogs ANO8-8413
1Bussell Floyd E617Faber Seymour ΔNO3-69052No Return618Genl Electrical Shop contrs3Howard Floyd618Genl Electrical Shop contrs4Martin Constance G624Fox Tent & Awning Co ΔNO2-4415No ReturnFox Sporting Goods Store6Martin Beverly L627Kyer Model Lndry & Clnrs431Faber Serv Sta gas staΔNO3-4185ΔNO8-9226633Bel-Aire Kar Wash ΔNO2-5776434Leslie Jessie M Mrs ©634Batton Jesse R ΔNO3-2765	428 Apartments	615 Coca-Cola Btlg Co (whse)
2No Return618Genl Electrical Shop contrs3Howard FloydΔNO2-65264Martin Constance G624Fox Tent & Awning Co ΔNO2-445No ReturnFox Sporting Goods Store6Martin Beverly L627Kyer Model Lndry & Clnrs431Faber Serv Sta gas staΔNO3-4185ΔNO8-9226633Bel-Aire Kar Wash ΔNO2-5776434Leslie Jessie M Mrs ©634Batton Jesse R ΔNO3-2765	1 Bussell Floyd E	617 Faber Seymour ANO3-6905
3 Howard FloydΔNO2-65264 Martin Constance G624 Fox Tent & Awning Co ΔNO2-445 No ReturnFox Sporting Goods Store6 Martin Beverly LΔNO2-4407431 Faber Serv Sta gas sta ΔNO8-9226627 Kyer Model Lndry & Clnrs ΔNO3-4185434 Leslie Jessie M Mrs ©633 Bel-Aire Kar Wash ΔNO2-5776		618 Genl Electrical Shop contrs
 4 Martin Constance G 5 No Return 6 Martin Beverly L 431 Faber Serv Sta gas sta ΔNO8-9226 Packard begins 434 Leslie Jessie M Mrs © 624 Fox Tent & Awning Co ΔNO2-441 Fox Sporting Goods Store ΔNO2-4407 627 Kyer Model Lndry & Clnrs ΔNO3-4185 633 Bel-Aire Kar Wash ΔNO2-5776 634 Batton Jesse R ΔNO3-2765 		ANO2-6526
5No ReturnFox Sporting Goods Store6Martin Beverly LΔNO2-4407431Faber Serv Sta gas sta627ΔNO8-9226ΔNO3-4185Packard begins633434Leslie Jessie M Mrs ©634Batton Jesse R ΔNO3-2765	3 Howard Floyd	624 Fox Tent & Awning Co ANO2-44
6Martin Beverly LΔNO2-4407431Faber Serv Sta gas sta ΔNO8-9226627Kyer Model Lndry & Clnrs ΔNO3-41859Packard begins633Bel-Aire Kar Wash ΔNO2-5776434Leslie Jessie M Mrs ©634Batton Jesse R ΔNO3-2765		Fox Sporting Goods Store
431 Faber Serv Sta gas sta	5 No Return	ANO2-4407
431 Faber Serv Sta gas sta	6 Martin Beverly L	627 Kuon Model Indry & Clars
△NO8-9226△NO3-4185Packard begins633 Bel-Aire Kar Wash △NO2-5776434 Leslie Jessie M Mrs ☉634 Batton Jesse R △NO3-2765	431 Faber Serv Sta gas sta	ANO2 4195
Packard begins633 Bel-Aire Kar Wash Alto434 Leslie Jessie M Mrs ©634 Batton Jesse R ANO3-2765	△NO8-9226	ANO3-4185
434 Leslie Jessie M Mrs ◎ 634 Batton Jesse K ΔNO3-210	Packard begins	633 Bel-Aire Kar Wash ANOL 2765
ANO2-6685 Mosley intersects	434 Leslie Jessie M Mrs 💿	634 Batton Jesse R ANOS-2100
	ANO2-6685	Mosley intersects



<u>Cross Street</u> ✓ <u>Source</u> Polk's City Directory

South Main Street

1955

MAIN S-Contd 4284 Curtis Stephen @ ∆Stevens Fred Shunk Aug A 431∆Faber Serv Sta Packard begins 434∆Leslie Jessie M Mrs O 436 Vacant No Return ∆ Mayer Paul E 4404Sharp R M Dental Laboratories 446 Vacant W Jefferson begins 502& Ann Arbor Tire Co dlrs 504 Naylor Mtr Sls Co Inc (used car lot) 510 Vacant 5124 Ann Arbor Reproduction Serv prntrs ∆Sprague Frank A © 517-214 Ideal Auto Body Shop auto repr 5184 Avery Cora Mrs Lewis Rachel A Mrs 🔘

<u>Source</u>

Polk's City Directory

South Main Street

1949

MAIN S-Contd 321 Whitaker Building Rooms Rooms: 201-03AGrostic John F chiro AWestfall Hollis K chiro 204ACrowley Studio photogs 206-08AMutual Benefit Health & 2090Maccabers Life Ins 210 Vacant 2130Beck Jas R lawyer 2140American Builder (trade journal) 2150Walters & Wilson Agency ins 216-18 Vacant 2190Physicists Research Co (gent offices) 301-03 Vacant Street continued Street continued 322-24AFtegel's men's clo 325AGrinnell Bros Music House 325AOrpheum Theatre 327AWikinson Frank W leather 327.0.Wilkinson Frank W leather gds 328.0.White Spot restr Lillard John 329.0.Dobson Russell T jr ins OState Auto License Bureau AHobbs W W real est AFairway Lodge Inc (ofc) OGeneral Insurance Agency 326. Acattach 330 Apartments 1 Lett Philip W 20Burnham Clifford 3 Milham Robt N 40Richardson Stanley G Street continued 331AStofflet's Inc radios 131AStofflet's Inc radios 333 Panayotides John shoe repr 334ATed's Snappy Service restr 135AAero Radio Sales & Service 137APittsburgh Pinte Glass Co 338AEIks Temple AAnn Arbor Lodge No 325 (BPOE) 139ANUt & Nibble Shop confrs 341ANolting Paul Florist 343 Wagaer Building Rooms: Rooms 200 Krutsch Max P tallor 201-100Physicists Research Co (plant and laby) 211 Bogema Richd D Street continued 344 Vacant 345QVogel's Mkt gro and meats 347.0 Quality Bakery 349 Kokinakes Christ J shoe repr 353 Vacant в 401-03ADetroit Edison Co 4024Jones Super Service filling 4020Jones Super Service filling sta
 4100Haller Elsa L @
 4130Michigan Chandeller Co
 4160Nixon Lewis @ used cars
 4190Johnston Lawrence E
 4230Staebler Magdalene Mrs @
 4240Ann Arbor Junior Chamber of Commerce
 0Nichols Service filling sta
 0Whizzer Motor Sales Co of Mich Inc
 Spears Distributing Service fire extinguishers
 0Stoll Bicycle Motor Sales Burd Mary Mrs
 4270Fitzgeral-Jordan Inc used cars 428 Reed Robt 428 Reed Robt Brooks Geo Bussell Floyd E 431 Faber Harold C filling sta Packard begins 4340 Leslie Jesste M Mrs @ 436 McNamara Faye B Mrs 4460 Gates Amelia C Mrs @ 4460 Hutzel Motor Sales used cars Eagle Insulators storm win-2 dows W Jefferson begins

502AC & J Tire Service dirs ACulligan Soft Water Service 504 Schlanderer Louise @ 512ACorporate Designers ALetterart Shop The printers 517-21Aldeal Auto Body Shop 517-21Aldeal Auto Body Shop auto repty ARice Paul neon signs 518 Lewis Rachel A Mrs ® 523AHollaway Fred E 524AGill Lumber Co 525AJames Arth W 529AA & L Battery & Electric Service 533AMiller's Dairy Farm Store 543OWholesale Distributors Co libr lbr AARR crosses 544 Engelhardt John @ 5480.Koken Paul @ lawyer Koken Lucille Mrs beauty shon shop 5520Perskis Nicholas A 5560Rowe Andrew A (B) 0Stoll Bicycle Motor Sales 5640Ryan Pauline Mrs (B) 563 Cook Floyd G filling sta 5640Stoll Bicycle Motor Sales Madison intersects Store Store shop 6004Yates Drug Store 6014Nash Texaco Garage filling sta 6020.Van's Self Serve Market 1940Baker Kath Mrs @ 6960Ivory's Photo photogs 6150A A Coca-Cola Bilg Co whse 6170Kauffman Raymond 6180General Electrical Shop 6180/General Electrical Shop contrs 6240Fox Tent & Awning Co 6240Fox Tent & Awning Co 625 6330A A Co-Operative Society Inc fill sta 6340Hogan Frank M jr @ 635-370A A Co-Operative Society Inc gro meats and coal 0Hart R E Mfg Co counter, mfrs mfrs AMart Russell E 637 Ann Arbor Co-Operative Credit Union rear@Ann Arbor Automatic Products Co auto parts mfrs Mosley intersects 701AWilt Virgil AHeine Darwin L Kerr John S **703O**Hendee Motor Sales used Tota Kroger Co (br) gro Tota Kroger Co (br) gro TotaWalker Window Cleaning Co AWalker Fred G @ Adams av begins Adams av t 410ASinclair Wendell K @ 712ARoof John M @ 717AWard Edw 720ASchlemmer Eliz Mrs @ 7200-Schlemmer Eliz Mrs @ Kech av bogins 723 Bauer Geo A @ AJudson Harvey 726ACook Floyd G ASaumby John G @ 728AWright Harold E @ vet surg 729AFritz Adolph H @ Hill begins Hill bog s00&Weir Henry J @ baker s01&Pardon Oscar E @ Beabler Geo s02&Schittenhelm Christian @ s07 Teufel Christian s10 Vacant s10 Vacant 810 Vacant 813ABarblaux Fernand A 818ARoberts Herbert S @ 819ABriegel Gottlieb @ 825ANicholas John @ 8264Brumbaugh Sherman 8294Kline Wm @ 830AKennedy Ronald A @ 832AHollis Robt S 834AMarz Fredk @ 836AHentz Max R @

Source Polk's City Directory

1945

South Main Street

MAIN S-Contd 3380O'Neal Leo M **Roberts** Herbert Burnham Clifford Volak Peter 3314Stofflet's radios 333 Panayotides John shoe repr 3340Prappas Geo restr 3350Purchase Radio & Camera Shop 3374Pittsburgh Plate Glass Co 338≜Elks Temple Ann Arbor Lodge No 325 (BPOE) 3394Nut & Nibble Shop confrs 3414Nolting Paul Plorist 343 Wagner Building Rooms: 200 Krutsch Max P tailor 2014Physicists Research Co 202-04 Vacant 205 Vacant 206 Vacant 207-09 Vacant 210 Vacant rear Physicists Research Co (laby) Street continued 344 Mac's Tax ARadio Cab Co **Otties** Service Station Martin Kenneth A 3454 Vogel Bros meats 3470 Quality Bakery 349 Kokinakes Christ J shoe repr 3534Minniss Mary R chiropodist George Louise E ® 401-034Detroit Edison Co. 4020Jones Super Service filling sta 4104Haller Elsa L 413-Midhigan Chandelier Co 4164Nixon Lewis 🛞 used cars 419 Johnston Lawrence E Aspell Thos 4234Staebler Edw W @ 4244Staebler & Son coal Staebler-Kempf Oil Co Inc Burd Geo W Burd Geo M 427 Cushing Motor Sales (br) used cars 428 Flapan Maxwell 42a Flapan Mixwen 4Davidson Kenneth D Brussell Floyd E 4314Faber's Sinclair Service filling sta **Packard** begins 434 Leslie Wm R 🐵 4364Kauffman Blanche Mrs 4400Gates Nell A @ 4460Hutzel Motor Sales used cars W Jefferson begins 5024C & G Tire Service 504 Schlanderer Louis 512^ABrown Claude H 2d hd clo 518 Lewis Rachel A Mrs ® 518 Lewis Rachel A Mrs © 5174Ideal Auto Body Shop 5214Ann Arbor Electric 5234Reynolds Miles M 5244Gill Lumber Co 525 James Arth W 5290A & L Battery & Electric Service 5334Miller's Dairy Farm Store 5434Sauer C A Co The lumber AARE crosse AARR crosses

Cross Street

<u>Source</u>

Polk's City Directory

South Main Street

1939

(1999) IG. D. LOUIS & CO. O 107 A MAIN S-Contd Wuerth Arcade Bldg-Contd 21-22 Terrace Garden Dancing Studios Payne Geo C 23 Spaukding Arnold L tailor 26-290Barnard Earl S real est and ins Barnard Hts Sub Div (office) Wolvering Mutual Motor Ins Co of Wolverine Mutual Motor Ins Co of Dowagiac Mich 300 Wuerth J Fred real est Vacant 32-35 Grand Lodge of Mich (K of P) Street continued 321-25 Marchese Bldg Rooms 201-02^AGrostic John F chiropractor 203 Vacant 204 Hilge Glendon G mus tchr 204 Hilge Glendon G mus tchr 206 Vacant 207 Vacant 208 Vacant 209 Vacant 2094Electro Hygiene Co 210-14 Vacant 2154Otto Helen Mrs beauty shop Otto Benj 216-1847rradgold Albert N phys 2194Farley Ruth M real est 301-03 Vacant 301-03 Vacant Street continued 322-240Fiegel's clothing 32540Finnell Bros Music House 32640rpheum Theatre 3274Wilkinson Frank W leather gds 3274 Wikinson Frank W leather 3280 White Spot Restr Dupper Amanda A Mrs 3294 Dobson Jennie A Mrs office 4Dobson Russell T jr ins 3304 Electric Service Co Tindall Burnell 2016 Forficity and too 3314Stofflet's radios 332 Joe's Snappy Service cestr 333 Panayotides John shoe repr 3354Purchase Radio 3374Henne Walter D Paint & Wall Paper Co 3384Elks Temple Ann Arbor Lodge No 325 (BPOE) 3394Foster's Smoke Shop 341 A & P Food Stores 343 Wagner Bldg Rooms 200 Krutsch Max P tailor 201 APhysicists Research Co 202-03 Honolulu Studios mus tchrs 204 Vacant 205-06 Wagner Realty Co 207-09 MacCready Bertha R Mrs 210 Court Alice M rear Bogema Richd D toilet preparation mfr Strect continued 344 Kennett Herbert L filling sta OStrail-Vis Oil Co (office) 3454Vogel Bos meats 3474Quality Bakery 343 Kokinakes Christ J shoe repr 313 George Louise E @ William inters 401-034Detroit Edison Co 4Huron Farms Co 4020Jones Super Service filling sta 4104Haller Pauline Mrs @ 4114Knight John W 4134Eiting Geo J sheet metal wks 715 Calhoun Walter D 4130Nixon Lewis @ used cars 4194Hall Earl L Johnston Lawrence E 4234Staebler Edw W @ 4244Staebler Coil Co Inc Barbeaux Ferand William intersects Barbeaux Ferand Burd Geo M 4270Nixon Leroy B used cars 4284Schmid Nathaniel @

431 Jorn's Sinclair Servicenter filling sta Packard begins 4340Wilson Theresa H Mrs ® 436 Kauffman Raymond R 4400Gates Neil A Dr ⊗ 4460Reyer Theo A ⊗ W Jefferson 5024Smith Tire Co Walter Truman W auto repr 504 Schlanderer Louise © 5124Brown Claude H 2d hd clo 5174Ideal Auto Body Shop 518 Lewis Rachel A Mrs Anderson Norman E 5214Schaible Motor Sales Inc 523 Reynolds Miles M 5244Gill Lumber Co 5254Hitchcock Loa J W Jefferson begins 5254Hitchcock Loa J 5294A & L Battery & Electric Service Inc 5334Miller's Dairy Farm Store 5434Sauer C A Co The lumber A A R R crosses 544 Engelhardt Flora A Mrs @ 548 Fowler Wilbur F 5520Keaton Thos B 5560Rowe Pauling A 5560 Rowe Pauline Mrs @ 560 Ryan Pauline Mrs @ 5634Stuhlmann Chauncey F filling sta 5644Novak Emil A Gall Fred A Madison intersects 6004Kolander's Drug Store 6014Hochcein Oil Co filling sta Hochrein Oscar H 6024Van's Market gros 6044Baker Caleb J 6064Pardon Oscar E gros and meats 6154Michigan Interstate Inc trucking 617 Jacobus Herbert R 6184General Electrical Shop 618°General Electrical Snop Drake John J Weitzel Werner 624°Fox Tent & Awning Co 626 Hogan Babetta C Mrs @ 627-23°Kyer Laundry Co 633°Beutler Service Station 624 Unser Farst M r @ 634 Hogan Frank M jr 8 6354City Puel Co 637 Vacant rear^AAnn Arbor Automatic Products Co auto parts mfrs Moseley intersects 7014Hamann J Henry
 Carstens Esther®
 704 Williams Fred
 7054Hauser Fredk C ® Adams av begins 7104Jacob Kate M Mrs @ 7124Stein Oswald H @ 7174Wiedmann Minnie Mrs @ 7204Schlemmer Eliz Mrs @ Koch av begins 7234Bauer Geo A D Bareis Walter J 726 Faber Lydia A Mrs Pardon Oscar E 7284Wright Harold E vet surg 7290Fritz Adolph H @ 8004Weir Henry 801 Teufel Christian ® 802 Gell Melvin H 807 Brown David T 8104Braun Ida J ® 8134Palmer D Whitney 8184Glisson Michl T Storti Louis A 8194Briegel Gottlieb ® 825 Camp Geo S 4McEwen Geo M 826 Briegel Carl F Fox Everett F 8294Seeger Robt A ® Hill begins 8290 Seeger Robt A @ 830 Cloke Josephine B Mrs 8320 Wilder Flavius M @ carp contr

Tar	get	t Sti	'eet
	-		

South Main Street

1934

	50	ith Main Str	eet	1934
	344 A	rcole Oil Co	filling sta	
	347 C	leorg Louise	E	
		3 Detroit Ed		rsects
		luron Farms hell Petrole		-
	1910	sta		mang
	407 F	ord Geo E Ialler Paulin	a Mee	1 I B
	- 411 B	ight John	W	
	413 E	iting Geo J wks	sheet met	al
		alhoun Wal		
		lixon Lewis wood	used cars a	ana
	419 S	toll Bert	387	
	424 S	taebler Edw taebler & S	on coal	
		taebler Oil urd Geo M	Co Inc	1 1 1
	J	acobsen Elsi	e C Mrs	
	427 N 428 S	ixon LeRoy chmid Nath:	B used ca	rs
	431 S	inclair Supe	r Service S	ta-
	434 V	tion 7ilson There	sa Mrs	
	436 E	oes Louis H auffman R		
	440 G	ates Neil A	Dr	
	446 R	eyer Theo I	Packard b	orine
		International and the second s Second second sec	on W inter	rsects
	502 S	mith Tire C chlanderer	Do Louise	
	512 B	rown Claude ewis Rachel	H 2d hd	clo
	518 L 521 N	ewis Rachel Iarquardt A	A Mrs	
	- 523 L	ewis Henry	R	
	524 G 525 H	ill Lumber (litchcock Ra	CO V J	
	529 A	& L Batt Service Inc	ery & El	ectric
	D	elco Battery	Sales &	Serv-
	533 N	ice liller's Dairy	Form St	
	S	chroen Herr	nan H au	to
į,	7097 D	repr ed Arrow R	efinishing	Shop
1	543 S	auer C A Co	The lumb	er
		ngelhardt F auer Adam		s
	552 H	eck Wm S	3.6+++	
	560 S	owe Pauline chneider Pa	uline Mrs	
	564 C	arpenter Ca. Abbott Gas	ri E	illing
	He COT	station	22 (252)	1 1 1 1 1 1
	000 T	Ma	dison inter	sects

Ī	arget Street	Cross Street	<u>Source</u>	
	-	~	Polk's City	/ Directory
	South	n Main Street	1928	
		Willia	n inter	sects
401-	-3 Detr	oit Edison		
	the second s	Farms Co		
402	Vacant			20
407	Kokka	les Chas		M
410	Haller	Pauline M	Irs	
411	Knight	John M		4
413	Eitin (Geo J shee	t metal	wka
415	Calhou	n Walter	D	11 14.0
	Nixon			1
		s Used Ca	r Marke	et
419	Stoll I			
	방법 정말 이 집에 가지 않는 것이 없다.	on Harry	ц	1
492		er Edw W	11	¥
191	Stachl	er & Son c		<u>i</u>
INI.				
427		er Oil Co I	nc	÷ –
428		Leroy B		
140		l Nathanie		
(21		d Alice nu	rse	
		felvin L		
104	wilson	A Croswe	11	

	Target Street Cross Street - ✓	<u>Source</u> Polk's City D	irectory
718	South Main Street	1928	n. 1.
		(1000)	
MAL	N S-Contd		
436	Boes Louis H	E.	
16	Warren Edw	s	
440	Gates Neil A	Dr	
446	Reyer Theo #		18 625
		Packard	begins
1.000	Jefferse	on W int	ersects
502	Smith Tire C	0	
504	Schlanderer (aroline	J
512	Schneider Con	nrad	
518	Lewis Rachel	A Mrs	
	Montes Robt		
1	Hughes Cath	Mrs	
519	-21 Marquardt	Alf C a	utos
523	Vacant		
and the second se	Gill C W Lum	the second s	
	Wagner Bert		
529	A & L Batter	y & Elec	etric
	Service		o an e an sao an sao
533	Red Arrow R	efinishin	g Shop
	Weinberg Jul		
	Sauer C A Co		
and the second	Englehardt Fi	lorá A M	lrs
210	Conor Adam	T	

-

<u>Source</u>

Polk's City Directory

South Main Street

1923

South Main Str	reet 1923	
322-24 F J Wuerth Co, cloth-	446 Theodore A Reyer	
ing	Packard begins	
323 Wm D Sunday, barber	Jefferson W	
325 Frank W Wilkinson, 2d	504 Caroline J Schlanderer	
hd gds	512 Conrad Schneider	
326 Orpheum Theatre	518 Mrs Katherine Dean	
327 9 Cadillac Garage Co	Mrs Rachel A Lewis	
328 Puyear & Hintz, mlnrs	Edward M Streicher	
Mrs Emma Puyear	519-21 City Dairy	1
Wm Hintz	523 Edward C Lovelace	
29 John Panayotides, shoe-	524 C W Gill Lumber Co	5
mkr	525 Chester Dunn	IMPORTERS
30 Ernest A Clark, phys	Mrs Florence Wintermute	ċ
31 Smith Tire Repair Co	529 Albert A Stuhlmann	3
33 Popular Price Hat Shop	533 Lewis L Roberts	30
35 James J O'Kane, shoes	543 C A Sauer Co, lumber	2
37 Mich Tire & Supply Co	AARR	
Frank Novess	544 Henry A Englehardt	2
	548 Adam J Sauer	VND
38 Elks' Temple	552 John Sivers	- 55
39 Square Deal The, notions Bertha R Wagner	556 Mrs Pauline Rowe	MANUFAUTURISK
John F Warmen offer	560 Mrs Pauline Schneider	5
John F Wagner, office 41 Quality Baking Co	564 Isadore Goldberg	5
43 Frank J Kokenakes, shoe	Madison	2
repr	600 Victor F Sorg, grocer	9
Lewis I Nickel	602 Victor F Sorg	3
John Pallas	604 Millard R Fletcher,	16
44 Mrs Olga Crittenden	produce	5
Phelps A Lee	Addison E Fletcher, par-	ũ
	cel delivery	
47 Conrad Georg, phys William	613 Klager Cider Mill	
01-3 Detroit Edison Co	615 South End Garage	
Huron Farms Co	Carol M Townsend, auto	
	pntr	
02 Community House Public Health Work and	617 Charles Klager .	
Babies Clinic	618 Cornelius T Walker,	
Ella Estabrook	plmbr	
Community Fund Assn	622 Clarence J Brown	
Family Welfare Bureau	626 Frank M Hogan	
Detention Home	634 Frank M Hogan jr	
그 그는 것은 집안 집 것이 않았는 것이 아무렇게 아이지?	635 King Trailer Co	_
07 Leo DeLuca 10 Martin Haller	Moseley	
11 John W Knight	701 Mrs Margaret Carstens	
13 George J Eiting, tinner	704 Irvin Fritts	E
15 Walter D Calhoun	705 Frederick C Hauser	22
16 Lewis Nixon	Adams av begins	10
19 Berthold Stoll	710 Miles B Jacob	Ę
Henry R Buckels	712 Oswald H Stein	3
	717 Wm M Weidmann	5
23 Edward W Staebler	720 Mrs Elizabeth Schlemmer	-
24 Staebler Oil Co	Fred Biermann	WIRELESS EQUIPMEN
Staebler & Son, coal	John K av begins	3
27 Leroy B Nixon	723 George A Bauer	E
Wm Nixon	726 Herman J Bauer	2
28 Nathaniel Schmid	728 Harold E Wright, vet sur-	5
31 Butterfly Shop, toilet ar-	geon	
ticles	Clifford M Willis	
Mary W Wahr	Guy Springer	
J Joseph Wahr	729 Adolph H Fritz, contr	
Mrs Clara Jenner	BOI Mrs Ketherin T. Hill	
34 A Croswell Wilson 36 Louis H Boes	801 Mrs Katherine Teufel	
40 Dr Noil A Cator	802 Frank B Schairer	

-

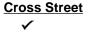
Source Polk's City Directory

South Main Street

1918

	EET GUIDE (1918) 7
309 John F Blinn, phys	436 Louis H Boes
D D Standish, dentist	440 Dr Neil A Gates .
311 Florian J Muchlig	446 Mrs Catherine Reyer
314 John G Walz, saloon	Packard begins
315 Bertha E Muehlig	Jefferson W Intersects
" Mrs Clara M Volz	504 Caroline J Schlanderer
318-324 Wuerth Arcade Bldg	519 Caroline J Schlanderer
" Floyd V Wuerth, contr	512 Conrad Schneider
" Madsen-Ryon Co, produce	517 Vacant
319 A Marchese, cigars	and many A reachworth
320 Wuerth Arcade Theatre	" John Lewis
" Seymour C Knapp, confr	519 Vacant
321 Gaetano Marchese, tailor	523 John Wood
29 94 T Th Threath state	524 C W Gill Lumber Co
322-24 J F Wuerth, clothing	525 Frank C Phelps
23 G W Campbell, barber	529 Albert A Stuhlmann
25 Frank W Wilkinson,	533 Clifford A Newton
second-hand goods	543 C A Sauer Co, lumber
26 Orpheum Theatre	544 Henry A Engelhart
27-9 Cadillac Garage Co	548 Adam J Sauer
28 Mrs Ada Buell, minr	552 Harold E Dean
29 Fred H Rice, shoemkr	556 Mrs Pauline Row
30 Ernest A Clark nhvs	560 Edward D West
31 Smith Tire Repair Shop	560 Edward R Watson
33 George J Eiting, tinner	564 Mrs Lottie Tessmer
35 Ernest Electric Co	Keith B Tessmer
37 Mich Tire & Rubber Co	Madison
" Mrs Eliza Brenner	602 Victor F Sorg
38 Elks' Temple	604 Millard R Fletcher
" Charles A Mayworm	617 Charles Klager
29 C W Willemansh & Com	618 Mrs Della Siebert
39 G W Millspaugh & Son,	622 Nicholas Wasnak
grocers	626 Frank Hogan
Mrs Celina Schuh	634 Frank Hogan jr
1 Harry Hollingsworth, bak	Moseley
43 W W Armbruster, shoemkr	635 King Trailer Co
44 Charles M Schulz	639 Charles A Herrst, conte-
Phelps A Lee	701 Mrs Margaret Carstens
7 Conrad Georg, phys	704 Jason W Rogers
William intersects	705 Frederick C Hauser
1-3 Detroit Edison Co	
Huron Farms Co	Adams av begins
2 Mrs Lillie Currie, fur rms	710 Miles B Jacob
7 Leo DeLuca	712 Oswald H Stein
	717 Wm M Weidmann
0 Martin Haller	720 Nelson H Wakeman
1 Frank Haynes	John K ay begins
ricu hi Cilley	723 George A Bauer
5 Walter D Calhoun	726 D John Schenk
6 Mrs Olga L Crittenden	728 Christian Etzel
9 Berthold Stoll	729 Adolph H Fritz, contr
Wolter Henry	
3 Edward W Staebler	801 Anton Teufel
4 Vacant	802 Frank D Cohotan
7 Mrs Catherine Chapin	802 Frank B Schairer
8 Sophia Schmid	807 Oscar H Pfaus
1 Frank E Jones	810 Ida J Braun
4 A Croswell Wilson	nerman moeschneuser
T A UTUSWEIL WIISON	813 Verne D Smith

Target	Street	
-		



Source Polk's City Directory

S	outh Main Street	1913	÷.
-	Vacant		
	Mrs Ellen Mason	1.5	
410	Martin Haller		
411	Gustus F Weissing	er	
415	Max Wittlinger		
416	Mrs Mary M Laul	engay-	
	er		1
- 0	Mrs Olga L Critte	nden	
419	Berthold Stoll		
	Willard B Bauero	ft	
423	James Haight		1
- 4	Claude Pearsall		
424	Mrs Ann B Bach		
427	Frederick S Chaping	n	
428	Sophia Schmid		
431	Frank E Iones		
434	A Croswell Wilson	1	
	Louis H Boes		
	Neil A Gates		
446	Mrs Catherine Re	yer	
1814	Packard st con	imences	Ŀ.
	Jefferson W in	tersects	1
500	Louis Becker, wa	tch repr	
504	Caroline J Schland	derer.	
¥ 512	Conrad Schneider		
518	Mrs Anna White		
	John Lewis	18	
8 519 523		19 - 19	
2 523	John Wood	i hann i	
g 524	C W Gill Lumber	, co	
g 529		inn	
533	Albert W Tessme		
543	Charles A Sauer	α co,	
8	contrs	43	
9 544	Henry Englehard		
8 548			
524 529 533 543 544 548 552 552 556			
556	Elmer Lewis		
556	Mrs Pauline Rov		
	Edward Watson	A 8	1
564	Don F Woodwar Madison st in		
	mauison st n	iner secto	

Targ	et	Str	eet
_			

- -...

So	uth Main Street	1907
403	Emma M Cowan	
and the state	Fred Kilbourn	
н.	Bessie M Eliot	65
э н	Barbara J Sauer maker	, dress-
407	Albert M Richard	2012 2 2 2 1 1 1 1 1 1 1 1 1 1 1 1 1 1 1
410	Martin Haller	35235
411	Jonah H Scovel	
415	Maria Brazee	- in
416	Jacob U Laubeng	ayer
419	Berthold Stoll	
423	John Goetz	3.4
and the second sec	Mrs Anna B Bach	
	Frederick S Chap	in '
	Sophia Schmid	21 (B
100 100 1000	Frank E Jones	1
	Gustave H Sodt	i e g
	Mrs Catherine Re	eyer
••	Nathan Horning	
1	Mrs Barbara Horn	
	Packard st in	itersects
500	the second secon	erro a constal (PP)
	Caroline J Schlar	derer
10 C 10 C 10 C	Elvin R Frost	a 6 1
- 10 C -	Conrad Schneider	8 - E
- 10 M - 10 M	Mrs Maria Braze	e
518	Mrs Anna White	
3 1 1	Leon Hathaway	
the second se	Charles Schleiche	г
	Wm J Osborne	
523	John Wood	8 B
	Albert A Stuhlma	n
	George Wagner	<u>1995</u>
	C W Gill Co, lumb	
543	Charles A Sauer	& C0
	Architects	
	Henry Engelhard	
556	Isaac A Row, car weaver	pet
560	Vacant	warmen
	Madison st i	

<u>Street</u>	Cross Street	<u>Soi</u>	
	*	Polk's	3 (
Soι	uth Main Street	1902	2
MAI	N (SOUTH) fro	m Huron	
	and from which		
an	d west streets	name and	
	mber		
118	E F Mills & Co		
	Silas W Saxtor		1
208	Paul Christman	n i	
210	Gustavo Meyer		
221	John Schwer	Server States	
		Liberty st	
	Fredericka We	itbrecht	
	Jacob Henne	agal	
915	George Steuern John J Muehlig	uger	
216	Emil Golz	5	
	John Kapp	9	
	Richard Lamb		
	Christina Bros		
020		55	
990	Sophia Bross		
	Persis Willard		
000	Frank W Wilki		
225	George Wagner John M Wagne		
338		ar -	
and a second	John Lindensch	mitt	
	J Charles Ellic		
	Conrad Georg		
	Contau Georg	William st	
402	Heman M Wo		
	Emma M Cowa		
100	Susan M Hum		
407	Will C Holland	phrey	
	Martin Haller		
	Harvey L Osb		5
415	Wm Corson	4.11	
	Berthold Stoll		
	Albert J C S	nith	
	Jonn Goetz	min	
	Anna B Bach		
	Frederick S C	hanin	
428	Sophia Schmid	apin	
	Frank E Jones		
	N Clarence Tie		
	Catherine Rey		
	and and		
500	Louis Becker	Packard st	
500	Louis Becker		

_	South Main Street 1902	
504	Caroline J Schlanderer	
512	Conrad Schneider	
	Ann White	
- 53.68	Schuyler C McAlpine	
519	Charles Schleicher	
	Hyman Goldman	
	John Wood	
	Albert A Stuhlman	
	Henry Lowden	
544	Henry Engleaardt	
	Isaac A Row	
000	Madison	st
602	Nicholas Nolan	93591
	J Frederick Bross	
	Frank Hogan	
020	Moseley	st
704	Jason W Rogers	1
720	David G Gates	100
120	Charles Hines	
795	CONTRACTOR ADDRESS	
	Hill	st
0.03	Anten Poulol	

SECTION 10.5

Environmental Database Report

Baker Commons

106 Packard Ann Arbor, MI 48104

Inquiry Number: 3594421.2s May 01, 2013

The EDR Radius Map[™] Report with GeoCheck®



440 Wheelers Farms Road Milford, CT 06461 Toll Free: 800.352.0050 www.edrnet.com

TABLE OF CONTENTS

SECTION

PAGE

Executive Summary	ES1
Overview Map	2
Detail Map	3
Map Findings Summary	4
Map Findings	7
Orphan Summary	110
Government Records Searched/Data Currency Tracking	GR-1

GEOCHECK ADDENDUM

Physical Setting Source Addendum	A-1
Physical Setting Source Summary	A-2
Physical Setting Source Map	A-7
Physical Setting Source Map Findings	A-8
Physical Setting Source Records Searched	A-29

Thank you for your business. Please contact EDR at 1-800-352-0050 with any questions or comments.

Disclaimer - Copyright and Trademark Notice

This Report contains certain information obtained from a variety of public and other sources reasonably available to Environmental Data Resources, Inc. It cannot be concluded from this Report that coverage information for the target and surrounding properties does not exist from other sources. NO WARRANTY EXPRESSED OR IMPLIED, IS MADE WHATSOEVER IN CONNECTION WITH THIS REPORT. ENVIRONMENTAL DATA RESOURCES, INC. SPECIFICALLY DISCLAIMS THE MAKING OF ANY SUCH WARRANTIES, INCLUDING WITHOUT LIMITATION, MERCHANTABILITY OR FITNESS FOR A PARTICULAR USE OR PURPOSE. ALL RISK IS ASSUMED BY THE USER. IN NO EVENT SHALL ENVIRONMENTAL DATA RESOURCES, INC. BE LIABLE TO ANYONE, WHETHER ARISING OUT OF ERRORS OR OMISSIONS, NEGLIGENCE, ACCIDENT OR ANY OTHER CAUSE, FOR ANY LOSS OF DAMAGE, INCLUDING, WITHOUT LIMITATION, SPECIAL, INCIDENTAL, CONSEQUENTIAL, OR EXEMPLARY DAMAGES. ANY LIABILITY ON THE PART OF ENVIRONMENTAL DATA RESOURCES, INC. IS STRICTLY LIMITED TO A REFUND OF THE AMOUNT PAID FOR THIS REPORT. Purchaser accepts this Report "AS IS". Any analyses, estimates, ratings, environmental risk levels or risk codes provided in this Report are provided for illustrative purposes only, and are not intended to provide, nor should they be interpreted as providing any facts regarding, or prediction or forecast of, any environmental risk for any property. Only a Phase I Environmental St Assessment performed by an environmental professional can provide information regarding the environmental risk for any property. Additionally, the information provided in this Report is not to be construed as legal advice.

Copyright 2013 by Environmental Data Resources, Inc. All rights reserved. Reproduction in any media or format, in whole or in part, of any report or map of Environmental Data Resources, Inc., or its affiliates, is prohibited without prior written permission.

EDR and its logos (including Sanborn and Sanborn Map) are trademarks of Environmental Data Resources, Inc. or its affiliates. All other trademarks used herein are the property of their respective owners.

A search of available environmental records was conducted by Environmental Data Resources, Inc (EDR). The report was designed to assist parties seeking to meet the search requirements of EPA's Standards and Practices for All Appropriate Inquiries (40 CFR Part 312), the ASTM Standard Practice for Environmental Site Assessments (E 1527-05) or custom requirements developed for the evaluation of environmental risk associated with a parcel of real estate.

TARGET PROPERTY INFORMATION

ADDRESS

106 PACKARD ANN ARBOR, MI 48104

COORDINATES

Latitude (North):	42.2767000 - 42° 16' 36.12''
Longitude (West):	83.7486000 - 83° 44' 54.96"
Universal Tranverse Mercator:	Zone 17
UTM X (Meters):	273341.6
UTM Y (Meters):	4683943.5
Elevation:	838 ft. above sea level

USGS TOPOGRAPHIC MAP ASSOCIATED WITH TARGET PROPERTY

Target Property Map:	42083-C6 ANN ARBOR EAST, MI
Most Recent Revision:	1983
West Map:	42083-C7 ANN ARBOR WEST, MI
Most Recent Revision:	1983

AERIAL PHOTOGRAPHY IN THIS REPORT

Photo Year:	2012
Source:	USDA

TARGET PROPERTY SEARCH RESULTS

The target property was not listed in any of the databases searched by EDR.

DATABASES WITH NO MAPPED SITES

No mapped sites were found in EDR's search of available ("reasonably ascertainable ") government records either on the target property or within the search radius around the target property for the following databases:

STANDARD ENVIRONMENTAL RECORDS

Federal NPL site list

NPL..... National Priority List

Proposed NPL..... Proposed National Priority List Sites NPL LIENS..... Federal Superfund Liens

Federal Delisted NPL site list

Delisted NPL..... National Priority List Deletions

Federal CERCLIS list

FEDERAL FACILITY...... Federal Facility Site Information listing

Federal RCRA CORRACTS facilities list

CORRACTS..... Corrective Action Report

Federal RCRA non-CORRACTS TSD facilities list

RCRA-TSDF..... RCRA - Treatment, Storage and Disposal

Federal RCRA generators list

RCRA-LQG_____ RCRA - Large Quantity Generators

Federal institutional controls / engineering controls registries

US ENG CONTROLS...... Engineering Controls Sites List US INST CONTROL...... Sites with Institutional Controls LUCIS...... Land Use Control Information System

Federal ERNS list

ERNS..... Emergency Response Notification System

State and tribal landfill and/or solid waste disposal site lists

SWF/LF..... Solid Waste Facilities Database

State and tribal leaking storage tank lists

INDIAN LUST..... Leaking Underground Storage Tanks on Indian Land

State and tribal registered storage tank lists

AST......Aboveground Tanks INDIAN UST.....Underground Storage Tanks on Indian Land FEMA UST.....Underground Storage Tank Listing

State and tribal voluntary cleanup sites

INDIAN VCP..... Voluntary Cleanup Priority Listing

ADDITIONAL ENVIRONMENTAL RECORDS

Local Lists of Landfill / Solid Waste Disposal Sites

DEBRIS REGION 9...... Torres Martinez Reservation Illegal Dump Site Locations

ODI	Open Dump Inventory
SWRCY	Recycling Facilities
HIST LF	Inactive Solid Waste Facilities
INDIAN ODI	Report on the Status of Open Dumps on Indian Lands

Local Lists of Hazardous waste / Contaminated Sites

US CDL	Clandestine Drug Labs
CDL	
US HIST CDL	National Clandestine Laboratory Register

Local Land Records

LIENS 2	CERCLA Lien Information
LIENS	Lien List

Records of Emergency Release Reports

HMIRS	Hazardous Materials Information Reporting System
SPILLS	Pollution Emergency Alerting System

Other Ascertainable Records

DOT OPS	_ Incident and Accident Data _ Department of Defense Sites
FUDS	Formerly Used Defense Sites
CONSENT	_ Superfund (CERCLA) Consent Decrees
ROD	
UMTRA	
US MINES	Mines Master Index File
	_ Toxic Chemical Release Inventory System
	Toxic Substances Control Act
	FIFRA/ TSCA Tracking System - FIFRA (Federal Insecticide, Fungicide, & Rodenticide
	Act)/TSCA (Toxic Substances Control Act)
	- FIFRA/TSCA Tracking System Administrative Case Listing
00TC	. Section 7 Tracking Systems
	Integrated Compliance Information System
	PCB Activity Database System
	_ Material Licensing Tracking System
	Radiation Information Database
	Facility Index System/Facility Registry System
RAATS	RCRA Administrative Action Tracking System
RMP	Risk Management Plans
	. Underground Injection Wells Database
NPDES	List of Active NPDES Permits
	Permit and Emissions Inventory Data
INDIAN RESERV	
	. State Coalition for Remediation of Drycleaners Listing
	Aerometric Information Retrieval System Facility Subsystem
	Potentially Responsible Parties
WDS	Wasta Data System
EPA WATCH LIST	
	Financial Assurance Information
	PCB Transformer Registration Database
	2020 Corrective Action Program List

COAL ASH_____ Coal Ash Disposal Sites COAL ASH DOE_____ Steam-Electric Plant Operation Data COAL ASH EPA_____ Coal Combustion Residues Surface Impoundments List Financial Assurance_____ Financial Assurance Information Listing

SURROUNDING SITES: SEARCH RESULTS

Surrounding sites were identified in the following databases.

Elevations have been determined from the USGS Digital Elevation Model and should be evaluated on a relative (not an absolute) basis. Relative elevation information between sites of close proximity should be field verified. Sites with an elevation equal to or higher than the target property have been differentiated below from sites with an elevation lower than the target property. Page numbers and map identification numbers refer to the EDR Radius Map report where detailed data on individual sites can be reviewed.

Sites listed in *bold italics* are in multiple databases.

Unmappable (orphan) sites are not considered in the foregoing analysis.

STANDARD ENVIRONMENTAL RECORDS

Federal CERCLIS list

CERCLIS: The Comprehensive Environmental Response, Compensation and Liability Information System contains data on potentially hazardous waste sites that have been reported to the USEPA by states, municipalities, private companies and private persons, pursuant to Section 103 of the Comprehensive Environmental Response, Compensation and Liability Act (CERCLA). CERCLIS contains sites which are either proposed to or on the National Priorities List (NPL) and sites which are in the screening and assessment phase for possible inclusion on the NPL.

A review of the CERCLIS list, as provided by EDR, and dated 02/04/2013 has revealed that there is 1 CERCLIS site within approximately 0.5 miles of the target property.

Lower Elevation	Address	Direction / Distance	Map ID	Page
ARMEN CLEANERS	603 S. ASHLEY STREET	SSW 1/8 - 1/4 (0.201 mi.)	G25	42

Federal CERCLIS NFRAP site List

CERC-NFRAP: Archived sites are sites that have been removed and archived from the inventory of CERCLIS sites. Archived status indicates that, to the best of EPA's knowledge, assessment at a site has been completed and that EPA has determined no further steps will be taken to list this site on the National Priorities List (NPL), unless information indicates this decision was not appropriate or other considerations require a recommendation for listing at a later time. This decision does not necessarily mean that there is no hazard associated with a given site; it only means that, based upon available information, the location is not judged to be a potential NPL site.

A review of the CERC-NFRAP list, as provided by EDR, and dated 02/05/2013 has revealed that there is 1 CERC-NFRAP site within approximately 0.5 miles of the target property.

Lower Elevation	Address	Direction / Distance	Map ID	Page
ARMEN'S CLEANERS	630 S ASHLEY	SSW 1/8 - 1/4 (0.224 mi.)	G36	60

Federal RCRA generators list

RCRA-SQG: RCRAInfo is EPA's comprehensive information system, providing access to data supporting the Resource Conservation and Recovery Act (RCRA) of 1976 and the Hazardous and Solid Waste Amendments (HSWA) of 1984. The database includes selective information on sites which generate, transport, store, treat and/or dispose of hazardous waste as defined by the Resource Conservation and Recovery Act (RCRA). Small quantity generators (SQGs) generate between 100 kg and 1,000 kg of hazardous waste per month.

A review of the RCRA-SQG list, as provided by EDR, and dated 02/12/2013 has revealed that there is 1 RCRA-SQG site within approximately 0.25 miles of the target property.

Equal/Higher Elevation	Address	Direction / Distance	Map ID	Page
CITY OF ANN ARBOR	350 S 5TH AVE	NE 1/8 - 1/4 (0.161 mi.)	20	33

RCRA-CESQG: RCRAInfo is EPA's comprehensive information system, providing access to data supporting the Resource Conservation and Recovery Act (RCRA) of 1976 and the Hazardous and Solid Waste Amendments (HSWA) of 1984. The database includes selective information on sites which generate, transport, store, treat and/or dispose of hazardous waste as defined by the Resource Conservation and Recovery Act (RCRA). Conditionally exempt small quantity generators (CESQGs) generate less than 100 kg of hazardous waste, or less than 1 kg of acutely hazardous waste per month.

A review of the RCRA-CESQG list, as provided by EDR, and dated 02/12/2013 has revealed that there are 8 RCRA-CESQG sites within approximately 0.25 miles of the target property.

Equal/Higher Elevation	Address	Direction / Distance	Map ID	Page
SIR SPEEDY	350 S MAIN ST	N 1/8 - 1/4 (0.138 mi.)	D14	28
UNIVERSITY OF MICHIGAN	330 PACKARD RD	SE 1/8 - 1/4 (0.238 mi.)	40	65
SEVA INC	314 E LIBERTY ST	NE 1/8 - 1/4 (0.239 mi.)	41	67
Lower Elevation	Address	Direction / Distance	Map ID	Page
EMRE FUEL INC	402 S MAIN ST	N 0 - 1/8 (0.076 mi.)	A4	10
DUSTYS COLLISION INC	521 S MAIN ST	S 0 - 1/8 (0.085 mi.)	B5	15
CLARK RETAIL ENTERPRISES INC	601 S MAIN ST	S 1/8 - 1/4 (0.185 mi.)	F21	35
GT PRODUCTS INC	315 S. 1ST ST.	NW 1/8 - 1/4 (0.210 mi.)	27	45
MORNINGSIDE ANN ARBOR LLC	305 W LIBERTY ST	NW 1/8 - 1/4 (0.214 mi.)	29	50

State- and tribal - equivalent CERCLIS

SHWS: The State Hazardous Waste Sites records are the states' equivalent to CERCLIS. These sites may or may not already be listed on the federal CERCLIS list. Priority sites planned for cleanup using state funds (state equivalent of Superfund) are identified along with sites where cleanup will be paid for by potentially responsible parties. The data come from the Department of Environmental Quality's' Contaminated Sites List on Diskette With Address.

A review of the SHWS list, as provided by EDR, and dated 01/28/2013 has revealed that there are 8 SHWS sites within approximately 1 mile of the target property.

Equal/Higher Elevation	Address	Direction / Distance	Map ID	Page
H AND K CAMPUS PROPERTIES Facility Status: Evaluation conducted	212-216 SOUTH STATE STR	ENE 1/4 - 1/2 (0.463 mi.)	O65	101
Lower Elevation	Address	Direction / Distance	Map ID	Page

Lower Elevation	Address	Direction / Distance	Map ID	Page
ARMEN CLEANERS Facility Status: Interim Response in progr	630 S ASHLEY ess	SSW 1/8 - 1/4 (0.224 mi.)	G34	59
396-424 W. WASHINGTON/ANNARBOR Facility Status: Evaluation conducted	396-424 W. WASHINGTON S	NNW 1/4 - 1/2 (0.314 mi.)	K47	75
U OF M ARGUS BUILDING Facility Status: See Leaking Underground	400 FOURTH ST I Storage Tank Site Database	WNW 1/4 - 1/2 (0.328 mi.)	L49	77
815 WILDT ST Facility Status: Evaluation conducted	815 WILDT ST.	N 1/2 - 1 (0.848 mi.)	70	107
ALLEN CREEK DRAIN Facility Status: Interim Response in progr	912 N MAIN ST ess	N 1/2 - 1 (0.883 mi.)	71	107
MICH CON BROADWAY ST Facility Status: Interim Response in progr	841 BROADWAY STREET ess	NNE 1/2 - 1 (0.935 mi.)	72	108

State and tribal leaking storage tank lists

LUST: The Leaking Underground Storage Tank Incident Reports contain an inventory of reported leaking underground storage tank incidents. The data come from the Department of Environmental Quality's Leaking Underground Storage Tank (LUST) Database.

A review of the LUST list, as provided by EDR, and dated 02/01/2013 has revealed that there are 24 LUST sites within approximately 0.5 miles of the target property.

Equal/Higher Elevation	Address	Direction / Distance	Map ID	Page
CAMPUS AUTO Facility Status: Closed	202 S DIVISION ST	NE 1/4 - 1/2 (0.342 mi.)	51	78
COMERICA BANK Facility Status: Closed	300 E HURON ST	NNE 1/4 - 1/2 (0.346 mi.)	M52	80
CITY OF ANN ARBOR Facility Status: Closed	100 NORTH 5TH AVENUE	NNE 1/4 - 1/2 (0.348 mi.)	M53	82
COMERICA BANK Facility Status: Closed	312-314 E HURON	NNE 1/4 - 1/2 (0.350 mi.)	M54	83
CITY OF ANN ARBOR FIRE DEPT Facility Status: Closed	111 N 5TH AVE	NNE 1/4 - 1/2 (0.353 mi.)	M55	85
ANN ARBOR CO Facility Status: Closed	324 E HURON ST	NNE 1/4 - 1/2 (0.355 mi.)	57	90
FORMER MAX GOLDMAN TRUST PROPE Facility Status: Closed	212-218 S STATE ST	ENE 1/4 - 1/2 (0.463 mi.)	O64	99
Lower Elevation	Address	Direction / Distance	Map ID	Page
MAIN STREET GAS STATION Facility Status: Closed	428 SOUTH MAIN	WNW 0 - 1/8 (0.008 mi.)	1	7
EMRE FUEL INC Facility Status: Closed	402 S MAIN ST	N 0 - 1/8 (0.076 mi.)	A4	10
A & L PARTS INC Facility Status: Closed	521 S ASHLEY	SW 0 - 1/8 (0.098 mi.)	C11	25
JAPANESE AUTO Facility Status: Open	563 S MAIN ST	S 1/8 - 1/4 (0.154 mi.)	E18	31

Lower Elevation	Address	Direction / Distance	Map ID	Page
BRAUM FAMILY AGENCY Facility Status: Open	601 S MAIN ST	S 1/8 - 1/4 (0.185 mi.)	F23	38
FINGERLE LUMBER CO Facility Status: Closed	202 E MADISON	SSE 1/8 - 1/4 (0.188 mi.)	24	41
LIBERTY STREET Facility Status: Open	221 W LIBERTY	NNW 1/8 - 1/4 (0.215 mi.)	H31	52
BUDGET RENT A CAR Facility Status: Closed	200 S ASHLEY ST	NNW 1/4 - 1/2 (0.268 mi.)	J43	71
ANN ARBOR IMPLEMENT CO Facility Status: Closed	210 S 1ST ST	NNW 1/4 - 1/2 (0.285 mi.)	45	73
PARKS & RECREATION BLDG Facility Status: Open	415 W WASHINGTON ST	NW 1/4 - 1/2 (0.323 mi.)	K48	75
U OF M ARGUS BLDG Facility Status: Open	400 4TH ST	WNW 1/4 - 1/2 (0.328 mi.)	L50	77
BUHR BUILDING Facility Status: Open Facility Status: Closed	200 HILL ST	SSE 1/4 - 1/2 (0.355 mi.)	56	89
ASHLEY TERRANCE DEVELOPMENT Facility Status: Closed	208 WEST HURON STREET	NNW 1/4 - 1/2 (0.359 mi.)	N58	92
WCP INVESTMENTS PARTNERSHIP Facility Status: Closed	117 N FIRST ST	NNW 1/4 - 1/2 (0.362 mi.)	60	94
ILLIS AUTO SERVICE Facility Status: Closed	401 W HURON ST	NNW 1/4 - 1/2 (0.384 mi.)	61	95
UNIVERSITY FUEL MART Facility Status: Closed	300 N MAIN ST	N 1/4 - 1/2 (0.453 mi.)	62	96
DE LONG BBQ PIT Facility Status: Closed	314 DETROIT ST	NNE 1/4 - 1/2 (0.499 mi.)	67	102

State and tribal registered storage tank lists

UST: The Underground Storage Tank database contains registered USTs. USTs are regulated under Subtitle I of the Resource Conservation and Recovery Act (RCRA). The data come from the Department of Environmental Quality's Michigan UST database.

A review of the UST list, as provided by EDR, and dated 02/01/2013 has revealed that there are 9 UST sites within approximately 0.25 miles of the target property.

Lower Elevation	Address	Direction / Distance	Map ID	Page
MAIN STREET GAS STATION	428 SOUTH MAIN	WNW 0 - 1/8 (0.008 mi.)	1	7
EMRE FUEL INC	402 S MAIN ST	N 0 - 1/8 (0.076 mi.)	A4	10
A & L PARTS INC	521 S ASHLEY	SW 0 - 1/8 (0.098 mi.)	C11	25
JAPANESE AUTO	563 S MAIN ST	S 1/8 - 1/4 (0.154 mi.)	E18	31
BRAUM FAMILY AGENCY	601 S MAIN ST	S 1/8 - 1/4 (0.185 mi.)	F23	38
FINGERLE LUMBER CO	202 E MADISON	SSE 1/8 - 1/4 (0.188 mi.)	24	41
ARMEN'S CLEANERS	630 S ASHLEY	SSW 1/8 - 1/4 (0.224 mi.)	G36	60
J B'S AUTO SERVICE	325 WEST LIBERTY ST	NW 1/8 - 1/4 (0.234 mi.)	137	63
MODERN CAR WASH	318 W LIBERTY ST	NW 1/8 - 1/4 (0.237 mi.)	139	64

State and tribal institutional control / engineering control registries

AUL: A listing of sites with institutional and/or engineering controls in place.

A review of the AUL list, as provided by EDR, and dated 03/28/2012 has revealed that there are 2 AUL sites within approximately 0.5 miles of the target property.

Lower Elevation	Address	Direction / Distance	Map ID	Page
FINGERLE LUMBER CO	617 SOUTH FIFTH AVENUE	SSE 1/8 - 1/4 (0.223 mi.)		58
DE LONG BBQ PIT	314 DETROIT ST	<i>NNE 1/4 - 1/2 (0.499 mi.)</i>		102

State and tribal Brownfields sites

BROWNFIELDS: Brownfields and USTfield Site Database.

A review of the BROWNFIELDS list, as provided by EDR, and dated 07/27/2012 has revealed that there is 1 BROWNFIELDS site within approximately 0.5 miles of the target property.

Lower Elevation	Address	Direction / Distance	Map ID	Page
ARMEN CLEANERS	630 S ASHLEY	SSW 1/8 - 1/4 (0.224 mi.)	G34	59

ADDITIONAL ENVIRONMENTAL RECORDS

Local Brownfield lists

US BROWNFIELDS: The EPA's listing of Brownfields properties from the Cleanups in My Community program, which provides information on Brownfields properties for which information is reported back to EPA, as well as areas served by Brownfields grant programs.

A review of the US BROWNFIELDS list, as provided by EDR, and dated 12/10/2012 has revealed that there are 2 US BROWNFIELDS sites within approximately 0.5 miles of the target property.

Lower Elevation	Address	Direction / Distance	Map ID	Page
226 WEST LIBERTY	226 WEST LIBERTY	NNW 1/8 - 1/4 (0.217 mi.)	H32	53
200 SOUTH ASHLEY STREET	200 SOUTH ASHLEY STREET	NNW 1/4 - 1/2 (0.268 mi.)	J42	68

Local Lists of Hazardous waste / Contaminated Sites

DEL SHWS: Sites that have been delisted or deleted from the List of Contaminated Sites. The available documentation for the site does support it's listing or the site no longer meets criteria specified in rules.

A review of the DEL SHWS list, as provided by EDR, and dated 02/01/2013 has revealed that there is 1 DEL SHWS site within approximately 1 mile of the target property.

Equal/Higher Elevation	Address	Direction / Distance	Map ID	Page
MONTGOMERY PUMPING STATION	432 MONTGOMERY	W 1/2 - 1 (0.821 mi.)	69	105

Other Ascertainable Records

RCRA NonGen / NLR: RCRAInfo is EPA's comprehensive information system, providing access to data supporting the Resource Conservation and Recovery Act (RCRA) of 1976 and the Hazardous and Solid Waste Amendments (HSWA) of 1984. The database includes selective information on sites which generate, transport, store, treat and/or dispose of hazardous waste as defined by the Resource Conservation and Recovery Act (RCRA). Non-Generators do not presently generate hazardous waste.

A review of the RCRA NonGen / NLR list, as provided by EDR, and dated 02/12/2013 has revealed that there are 5 RCRA NonGen / NLR sites within approximately 0.25 miles of the target property.

Lower Elevation	Address	Direction / Distance	Map ID	Page
ASHLEY AUTO SERVICE LLC	509 S ASHLEY ST	SW 0 - 1/8 (0.087 mi.)	C10	23
A AND L PARTS INC	529 S MAIN ST	S 0 - 1/8 (0.103 mi.)	B12	26
D AND E COLLISION	629 S MAIN ST	S 1/8 - 1/4 (0.210 mi.)	26	43
PAINTERS SUPPLY AND EQUIPMENT	211 W LIBERTY ST	NNW 1/8 - 1/4 (0.212 mi.)	H28	49
ARMEN'S CLEANERS	630 S ASHLEY	SSW 1/8 - 1/4 (0.224 mi.)	G36	60

DRYCLEANERS: A listing of drycleaning facilities in Michigan.

A review of the DRYCLEANERS list, as provided by EDR, and dated 10/22/2012 has revealed that there is 1 DRYCLEANERS site within approximately 0.25 miles of the target property.

Lower Elevation	Address	Direction / Distance	Map ID	Page
ARMEN CLEANERS	630 S ASHLEY	SSW 1/8 - 1/4 (0.224 mi.)	G34	59

BEA: Baseline Environmental Assessment.

A review of the BEA list, as provided by EDR, and dated 02/25/2013 has revealed that there are 14 BEA sites within approximately 0.5 miles of the target property.

Equal/Higher Elevation	Address	Direction / Distance	Map ID	Page
CAMPUS AUTO	202 S DIVISION ST	NE 1/4 - 1/2 (0.342 mi.)	51	78
Not reported	212 -216 S STATE ST	ENE 1/4 - 1/2 (0.463 mi.)	O63	99
Lower Elevation	Address	Direction / Distance	Map ID	Page
Not reported	502 S MAIN ST	S 0 - 1/8 (0.042 mi.)	2	9
Not reported	507-511 S. ASHLEY	WSW 0 - 1/8 (0.086 mi.)	C7	21
A & L PARTS INC	521 S ASHLEY	SW 0 - 1/8 (0.098 mi.)	C11	25
Not reported	551 S FOURTH	SSE 0 - 1/8 (0.122 mi.)	13	28
MAIN MADISON PROPERTIES	552 - 564 S MAIN ST	S 1/8 - 1/4 (0.152 mi.)	E17	31
Not reported	601 S MAIN	S 1/8 - 1/4 (0.185 mi.)	F22	37
Not reported	221 W LIBERTY ST	NNW 1/8 - 1/4 (0.215 mi.)	H30	52
BUDGET RENT A CAR	200 S ASHLEY ST	NNW 1/4 - 1/2 (0.268 mi.)	J44	73
Not reported	127 ADAMS AVE	S 1/4 - 1/2 (0.300 mi.)	46	74
Not reported	204 W HURON	NNW 1/4 - 1/2 (0.359 mi.)	N59	94
Not reported	110 MILLER	N 1/4 - 1/2 (0.464 mi.)	66	101
DE LONG BBQ PIT	314 DETROIT ST	NNE 1/4 - 1/2 (0.499 mi.)	67	102

EDR HIGH RISK HISTORICAL RECORDS

EDR Exclusive Records

EDR MGP: The EDR Proprietary Manufactured Gas Plant Database includes records of coal gas plants (manufactured gas plants) compiled by EDR's researchers. Manufactured gas sites were used in the United States from the 1800's to 1950's to produce a gas that could be distributed and used as fuel. These plants used whale oil, rosin, coal, or a mixture of coal, oil, and water that also produced a significant amount of waste. Many of the byproducts of the gas production, such as coal tar (oily waste containing volatile and non-volatile chemicals), sludges, oils and other compounds are potentially hazardous to human health and the environment. The byproduct from this process was frequently disposed of directly at the plant site and can remain or spread slowly, serving as a continuous source of soil and groundwater contamination.

A review of the EDR MGP list, as provided by EDR, has revealed that there are 2 EDR MGP sites within approximately 1 mile of the target property.

Lower Elevation	Address	Direction / Distance	Map ID	Page
CITY GAS WORKS	BEAKES STREET	NNE 1/2 - 1 (0.794 mi.)	68	105
THE ANN ARBOR GAS CO	BROADWAY STREET	NNE 1/2 - 1 (0.980 mi.)	73	109

EDR US Hist Auto Stat: EDR has searched selected national collections of business directories and has collected listings of potential gas station/filling station/service station sites that were available to EDR researchers. EDR's review was limited to those categories of sources that might, in EDR's opinion, include gas station/filling station/service station establishments. The categories reviewed included, but were not limited to gas, gas station, gasoline station, filling station, auto, automobile repair, auto service station, service station, etc. This database falls within a category of information EDR classifies as "High Risk Historical Records", or HRHR. EDR's HRHR effort presents unique and sometimes proprietary data about past sites and operations that typically create environmental concerns, but may not show up in current government records searches.

A review of the EDR US Hist Auto Stat list, as provided by EDR, has revealed that there are 7 EDR US Hist Auto Stat sites within approximately 0.25 miles of the target property.

Equal/Higher Elevation	Address	Direction / Distance	Map ID	Page
Not reported	350 S MAIN ST	N 1/8 - 1/4 (0.141 mi.)	D15	30
Lower Elevation	Address	Direction / Distance	Map ID	Page
Not reported	402 S MAIN ST	N 0 - 1/8 (0.076 mi.)	A3	9
Not reported	521 S MAIN ST	S 0 - 1/8 (0.085 mi.)	B6	20
Not reported	507 S ASHLEY ST	WSW 0 - 1/8 (0.086 mi.)	C8	21
Not reported	509 S ASHLEY ST	SW 0 - 1/8 (0.087 mi.)	C9	22
Not reported	563 S MAIN ST	S 1/8 - 1/4 (0.154 mi.)	E19	32
Not reported	325 W LIBERTY ST	NW 1/8 - 1/4 (0.234 mi.)	138	63

EDR US Hist Cleaners: EDR has searched selected national collections of business directories and has collected listings of potential dry cleaner sites that were available to EDR researchers. EDR's review was limited to those categories of sources that might, in EDR's opinion, include dry cleaning establishments. The categories reviewed included, but were not limited to dry cleaners, cleaners, laundry, laundromat, cleaning/laundry, wash & dry etc. This database falls within a category of information EDR classifies as "High Risk Historical

Records", or HRHR. EDR's HRHR effort presents unique and sometimes proprietary data about past sites and operations that typically create environmental concerns, but may not show up in current government records searches.

A review of the EDR US Hist Cleaners list, as provided by EDR, has revealed that there is 1 EDR US Hist Cleaners site within approximately 0.25 miles of the target property.

Lower Elevation	Address	Direction / Distance	Map ID	Page
Not reported	630 S ASHLEY ST	SSW 1/8 - 1/4 (0.224 mi.)	G35	59

Due to poor or inadequate address information, the following sites were not mapped. Count: 24 records.

Site Name

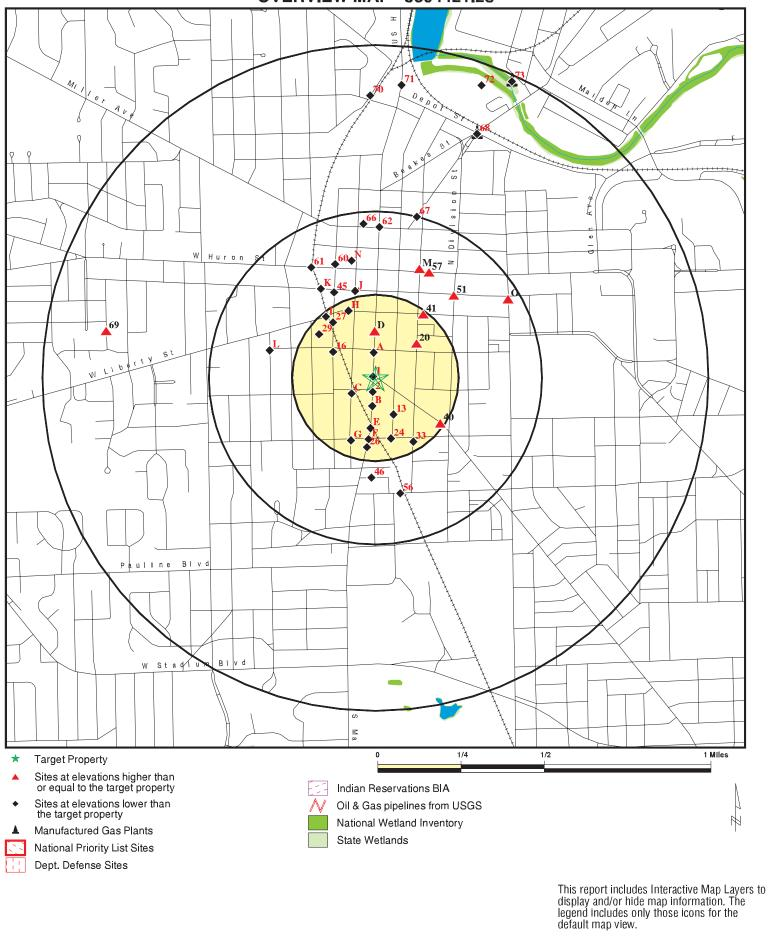
BRIARWOOD SERVICE CENTER-AMOCO HIDEAWAY LANE MICH CON BEAKES ST UNIV OF MICH HOSPITAL FULLER RD UM NORTH CAMPUS LANDFILL AREA AVFUEL BULK FACILITY UNIVERSITY OF MICH LF NO 1 M14 ROLLOVER UNIVERSITY OF MICHIGAN LANDFILL #1 MADISON & MAIN STREETS SHELL STATION MARATHON UNIT #1793 ST JOSEPH MERCY HEALTH SYSTEM ANN ARBOR PIPE & SUPPLY LIBERTY STREET COUNTY OF WASHTENAW ROAD COMMISSI MI DEPT/TRANSPORTATION 202 AND 212 SOUTH DIVISION

UNKNOWN

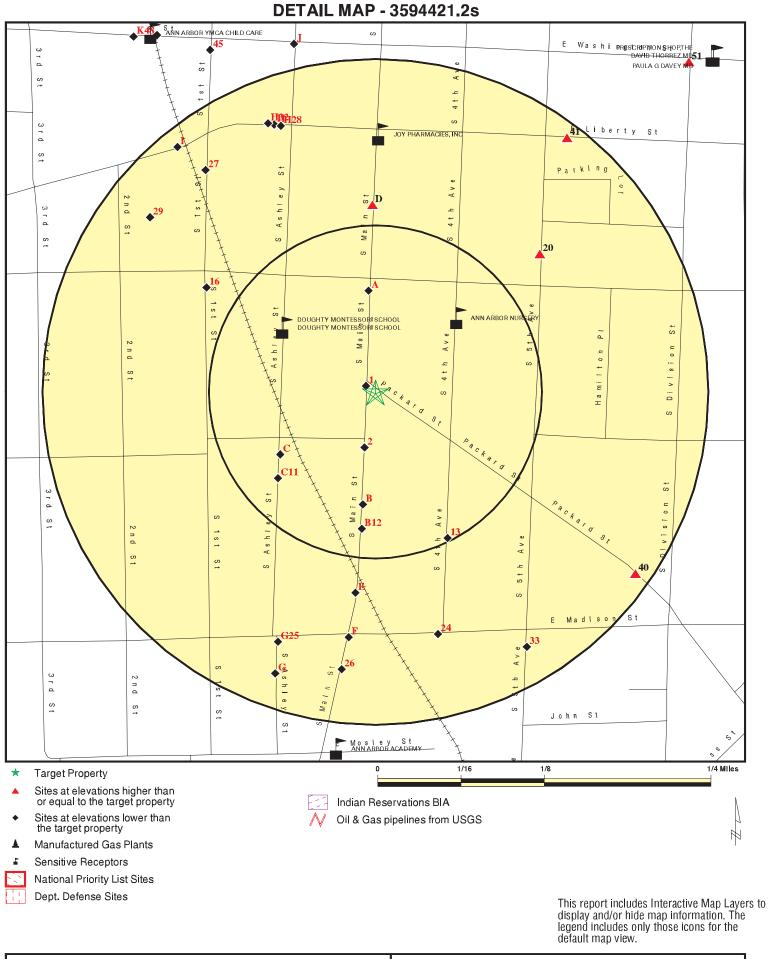
EATON CORP - ANN ARBOR

Database(s) AUL SHWS SHWS SHWS SHWS SHWS SHWS CERCLIS **CERC-NFRAP** BROWNFIELDS LUST, UST LUST, UST LUST, UST LUST, UST UST RCRA NonGen / NLR RCRA NonGen / NLR, FINDS US BROWNFIELDS, FINDS BEA BEA BEA BEA BEA BEA

OVERVIEW MAP - 3594421.2s



SITE NAME: Baker Com			Environmental Resources Group, Inc.
ADDRESS: 106 Packar	d	CONTACT:	Penny M. Dwoinen
Ann Arbor	ЛІ 48104	INQUIRY #:	3594421.2s
LAT/LONG: 42.2767/8	3.7486	DATE:	May 01, 2013 3:46 pm



			Environmental Resources Group, Inc. Penny M. Dwoinen
LAT/LONG:	Ann Arbor MI 48104	INQUIRY #:	

MAP FINDINGS SUMMARY

Database	Search Distance (Miles)	Target Property	< 1/8	1/8 - 1/4	1/4 - 1/2	1/2 - 1	>1	Total Plotted
STANDARD ENVIRONMEN	TAL RECORDS							
Federal NPL site list								
NPL Proposed NPL NPL LIENS	1.000 1.000 TP		0 0 NR	0 0 NR	0 0 NR	0 0 NR	NR NR NR	0 0 0
Federal Delisted NPL sit	te list							
Delisted NPL	1.000		0	0	0	0	NR	0
Federal CERCLIS list								
CERCLIS FEDERAL FACILITY	0.500 0.500		0 0	1 0	0 0	NR NR	NR NR	1 0
Federal CERCLIS NFRA	P site List							
CERC-NFRAP	0.500		0	1	0	NR	NR	1
Federal RCRA CORRAC	TS facilities li	st						
CORRACTS	1.000		0	0	0	0	NR	0
Federal RCRA non-COR	RACTS TSD fa	acilities list						
RCRA-TSDF	0.500		0	0	0	NR	NR	0
Federal RCRA generato	rs list							
RCRA-LQG RCRA-SQG RCRA-CESQG	0.250 0.250 0.250		0 0 2	0 1 6	NR NR NR	NR NR NR	NR NR NR	0 1 8
Federal institutional cor engineering controls rec								
US ENG CONTROLS US INST CONTROL LUCIS	0.500 0.500 0.500		0 0 0	0 0 0	0 0 0	NR NR NR	NR NR NR	0 0 0
Federal ERNS list								
ERNS	TP		NR	NR	NR	NR	NR	0
State- and tribal - equiva	alent CERCLIS	;						
SHWS	1.000		0	2	3	3	NR	8
State and tribal landfill a solid waste disposal site								
SWF/LF	0.500		0	0	0	NR	NR	0
State and tribal leaking	storage tank l	ists						
LUST INDIAN LUST	0.500 0.500		3 0	4 0	17 0	NR NR	NR NR	24 0
State and tribal register	ed storage tan	k lists						
UST	0.250		3	6	NR	NR	NR	9

MAP FINDINGS SUMMARY

Database	Search Distance (Miles)	Target Property	< 1/8	1/8 - 1/4	1/4 - 1/2	1/2 - 1	> 1	Total Plotted
AST INDIAN UST FEMA UST	0.250 0.250 0.250		0 0 0	0 0 0	NR NR NR	NR NR NR	NR NR NR	0 0 0
State and tribal instituti control / engineering co								
AUL	0.500		0	1	1	NR	NR	2
State and tribal voluntal	ry cleanup sites	5						
INDIAN VCP	0.500		0	0	0	NR	NR	0
State and tribal Brownfi	elds sites							
BROWNFIELDS	0.500		0	1	0	NR	NR	1
ADDITIONAL ENVIRONME	NTAL RECORDS							
Local Brownfield lists								
US BROWNFIELDS	0.500		0	1	1	NR	NR	2
Local Lists of Landfill / Waste Disposal Sites	Solid							
DEBRIS REGION 9 ODI SWRCY HIST LF INDIAN ODI	0.500 0.500 0.500 0.500 0.500		0 0 0 0	0 0 0 0 0	0 0 0 0 0	NR NR NR NR NR	NR NR NR NR NR	0 0 0 0 0
Local Lists of Hazardou Contaminated Sites	s waste /							
US CDL DEL SHWS CDL US HIST CDL	TP 1.000 TP TP		NR 0 NR NR	NR 0 NR NR	NR 0 NR NR	NR 1 NR NR	NR NR NR NR	0 1 0 0
Local Land Records								
LIENS 2 LIENS	TP TP		NR NR	NR NR	NR NR	NR NR	NR NR	0 0
Records of Emergency	Release Report	ts						
HMIRS SPILLS	TP TP		NR NR	NR NR	NR NR	NR NR	NR NR	0 0
Other Ascertainable Re	cords							
RCRA NonGen / NLR DOT OPS DOD FUDS CONSENT ROD UMTRA	0.250 TP 1.000 1.000 1.000 1.000 0.500		2 NR 0 0 0 0	3 NR 0 0 0 0 0	NR NR 0 0 0 0 0	NR NR 0 0 0 NR	NR NR NR NR NR NR	5 0 0 0 0 0

MAP FINDINGS SUMMARY

	Search Distance	Target						Total
Database	(Miles)	Property	< 1/8	1/8 - 1/4	1/4 - 1/2	1/2 - 1	> 1	Plotted
US MINES	0.250		0	0	NR	NR	NR	0
TRIS	TP		NR	NR	NR	NR	NR	0
TSCA	TP		NR	NR	NR	NR	NR	0
FTTS	TP		NR	NR	NR	NR	NR	0
HIST FTTS	TP		NR	NR	NR	NR	NR	0
SSTS	TP		NR	NR	NR	NR	NR	0
ICIS	TP		NR	NR	NR	NR	NR	0
PADS	TP		NR	NR	NR	NR	NR	0
MLTS	TP		NR	NR	NR	NR	NR	0
RADINFO	TP		NR	NR	NR	NR	NR	0
FINDS	TP		NR	NR	NR	NR	NR	0
RAATS	TP		NR	NR	NR	NR	NR	0
RMP UIC	TP TP		NR NR	NR NR	NR NR	NR NR	NR NR	0
DRYCLEANERS	0.250		0	1	NR	NR	NR	0 1
NPDES	0.250 TP		NR	NR	NR	NR	NR	0
AIRS	TP		NR	NR	NR	NR	NR	0
BEA	0.500		4	3	7	NR	NR	14
INDIAN RESERV	1.000		0	0	0	0	NR	0
SCRD DRYCLEANERS	0.500		0	Ő	0	NR	NR	0
US AIRS	TP		NR	NR	NR	NR	NR	0
PRP	TP		NR	NR	NR	NR	NR	0 0
WDS	TP		NR	NR	NR	NR	NR	Õ
EPA WATCH LIST	TP		NR	NR	NR	NR	NR	Õ
US FIN ASSUR	TP		NR	NR	NR	NR	NR	Õ
PCB TRANSFORMER	TP		NR	NR	NR	NR	NR	Ō
2020 COR ACTION	0.250		0	0	NR	NR	NR	0
COAL ASH	0.500		0	0	0	NR	NR	0
COAL ASH DOE	TP		NR	NR	NR	NR	NR	0
COAL ASH EPA	0.500		0	0	0	NR	NR	0
Financial Assurance	TP		NR	NR	NR	NR	NR	0
EDR HIGH RISK HISTORICA	L RECORDS							
EDR Exclusive Records								
EDR MGP	1.000		0	0	0	2	NR	2
EDR US Hist Auto Stat	0.250		4	3	NR	NR	NR	7
EDR US Hist Cleaners	0.250		0	1	NR	NR	NR	1

NOTES:

TP = Target Property

NR = Not Requested at this Search Distance

Sites may be listed in more than one database

MAP FINDINGS

Database(s)

EDR ID Number EPA ID Number

1 WNW < 1/8 0.008 mi.	MAIN STREET GAS STATIOI 428 SOUTH MAIN ANN ARBOR, MI 48107	N	LUST UST	U000266408 N/A
44 ft.				
Relative: Lower	LUST: Facility ID:	00033752		
Astual	Source:	STATE OF MICHIGAN		
Actual: 837 ft.	Owner Name:	City of Ann Arbor		
007 11.	Owner Address: Owner City,St,Zip:	PO Box 8647 100 N Fifth Ave Ann Arbor, MI 48107		
	Owner Contact:	Not reported		
	Owner Phone:	(734) 794-6000		
	Country:	USA		
	District:	Jackson District Office		
	Site Name:	Main Street Gas Station		
	Latitude:	42.27729		
	Longitude:	-83.74899		
	Date of Collection: Method of Collection:	01/11/2001 Address Matching-House Number		
	Accuracy:	100		
	Accuracy. Accuracy Value Unit:	FEET		
	Horizontal Data:	NAD83		
	Point Line Area:	POINT		
	Desc Category:	Plant Entrance (Freight)		
	Leak Number:	C-2113-91		
	Release Date:	10/18/1991		
	Substance Released:	Unknown,Unknown		
	Release Status:	Closed		
	Release Closed Date:	09/21/1992		
	UST:			
	Facility ID:	00033752		
	Facility Type:	CLOSED		
	Latitude: Longitude:	42.27729 -83.74899		
	Owner Name:	CITY OF ANN ARBOR		
	Owner Address:	PO BOX 8647 100 N FIFTH AVE		
	Owner City,St,Zip:	ANN ARBOR, MI 48107		
	Owner Country:	USA		
	Owner Contact:	Not reported		
	Owner Phone:	(734) 794-6000		
	Contact:	DANIEL J. CULLEN		
	Contact Phone: Date of Collection:	(734) 994-6696 01/11/2001		
	Accuracy:	100		
	Accuracy Value Unit:	FEET		
	Horizontal Datum:	NAD83		
	Source:	STATE OF MICHIGAN		
	Point Line Area:	POINT		
	Desc Category:	Plant Entrance (Freight)		
	Method of Collection:	Address Matching-House Number		
	Tank ID:	1		
	Tank Status:	Removed from Ground		
	Capacity:	5000		
	Install Date:	Not reported		
	Product:	UNK		

MAP FINDINGS

Database(s)

EDR ID Number EPA ID Number

U000266408

MAIN STREET GAS STATION (Continued)

Remove Date:	02/14/1992
Tank Release Detection:	Not reported
Pipe Realease Detection:	Not reported
Piping Material:	Unknown
Piping Type:	Not reported
Construction Material:	Asphalt Coated or Bare Steel
Impressed Device:	No

Tank ID:	2
Tank Status:	Removed from Ground
Capacity:	1500
Install Date:	Not reported
Product:	UNK
Remove Date:	02/14/1992
Tank Release Detection:	Not reported
Pipe Realease Detection	Not reported
Piping Material:	Unknown
Piping Type:	Not reported
Construction Material:	Asphalt Coated or Bare Steel
Impressed Device:	No

Tank ID:	3
Tank Status:	Removed from Ground
Capacity:	1500
Install Date:	Not reported
Product:	UNKNOWN
Remove Date:	02/14/1992
Tank Release Detection:	Not reported
Pipe Realease Detection:	Not reported
Piping Material:	Unknown
Piping Type:	Not reported
Construction Material:	Unknown
Impressed Device:	No

Tank ID:	4
Tank Status:	Removed from Ground
Capacity:	1500
Install Date:	Not reported
Product:	UNKNOWN
Remove Date:	02/14/1992
Tank Release Detection:	Not reported
Pipe Realease Detection	Not reported
Piping Material:	Unknown
Piping Type:	Not reported
Construction Material:	Unknown
Impressed Device:	No

MAP FINDINGS

Database(s)

EDR ID Number EPA ID Number

2 South < 1/8 0.042 mi. 224 ft.	502 S MAIN ST ANN ARBOR CITY, MI 4810	3	BEA	S106802581 N/A
Relative: Lower Actual: 833 ft.	BEA: Secondary Address: BEA Number: District: Date Received: Submitter Name: Petition Determination: Petition Disclosure: Category: Determination 20107A: Reviewer: Division Assigned:	1 No Hazardous Substance(s)		
A3 North < 1/8 0.076 mi. 402 ft.	402 S MAIN ST ANN ARBOR, MI 48104 Site 1 of 2 in cluster A		EDR US Hist Auto Stat	1015472332 N/A
Relative: Lower Actual: 837 ft.	EDR Historical Auto Statio Name: Year: Address: Name: Year: Address: Name:	ns: SOUTH MAIN AMOCO 1999 402 S MAIN ST AMOCO SOUTH MAIN CERTICARE 2000 402 S MAIN ST SOUTH MAIN AMOCO		
	Year: Address: Name: Year: Address: Name: Year: Address: Name: Year: Address:	2001 402 S MAIN ST EMRE FUEL INC 2003 402 S MAIN ST SOUTH MAIN AMOCO 2006 402 S MAIN ST SOUTH MAIN AMOCO 2010 402 S MAIN ST		

TC3594421.2s Page 9

Database(s)

EDR ID Number EPA ID Number

A4 North < 1/8 0.076 mi. 402 ft.	EMRE FUEL INC 402 S MAIN ST ANN ARBOR, MI 48104 Site 2 of 2 in cluster A	RCRA-CESQG FINDS LUST UST WDS	1000466046 MID985607720
Polotivo	RCRA-CESOG		
Relative: Lower Actual: 837 ft.	RCRA-CESQG: Date form received by agenc Facility name: Facility address: EPA ID: Contact: Contact address: Contact country: Contact country: Contact telephone: Contact email: EPA Region: Classification: Description:	EMRE FUEL INC 402 S MAIN ST ANN ARBOR, MI 48104 MID985607720 NABIL HASSAN 402 S MAIN ST ANN ARBOR, MI 48104 US (313) 761-1170 Not reported 05 Conditionally Exempt Small Quantity Generator Handler: generates 100 kg or less of hazardous waste per calendar month, and accumulates 1000 kg or less of hazardous waste per calendar month, and accumulates 1000 kg or less of hazardous waste per calendar month, and accumulates 1000 kg or less of hazardous waste per calendar month, and accumulates at any time: 1 kg or less of acutely hazardous waste; or 100 kg or less of any residue or contaminated soil, waste or other debris resulting from the cleanup of a spill, into or on any land or water, of acutely hazardous waste; or generates 100 kg or less of any residue or contaminated soil, waste or other debris resulting from the cleanup of a spill, into or on any land or water, of acutely hazardous waste during any calendar month, and accumulates at any time: 1 kg or less of acutely hazardous waste; or 100 kg or less of	
		any residue or contaminated soil, waste or other debris resulting from the cleanup of a spill, into or on any land or water, of acutely	
		hazardous waste	
	Owner/Operator Summary:		
	Owner/operator name:	AMOCO OIL CO	
	Owner/operator address:	Not reported	
	Owner/energies	Not reported	
	Owner/operator country: Owner/operator telephone:	Not reported Not reported	
	Legal status:	Private	
	Owner/Operator Type:	Operator	
	Owner/Op start date:	06/07/2001	
	Owner/Op end date:	Not reported	
	Owner/operator name:	AMOCO OIL CO	
	Owner/operator address:	Not reported	
		Not reported	
	Owner/operator country:	Not reported	
	Owner/operator telephone:	Not reported	
	Legal status:	Private	
	Owner/Operator Type:	Owner	
	Owner/Op start date: Owner/Op end date:	06/07/2001 Not reported	
	Owner/Op end date:	Not reported	
	Handler Activities Summary:	raste: No	

U.S. importer of hazardous waste: No

EMRE FUEL INC (Continued)

MAP FINDINGS

Database(s)

EDR ID Number EPA ID Number

1000466046

Mixed waste (haz. a	and radioactive):	No
Recycler of hazardo	ous waste:	No
Transporter of haza		No
Treater, storer or di	isposer of HW:	No
Underground inject	ion activity:	No
On-site burner exer	mption:	No
Furnace exemption	:	No
Used oil fuel burner	r:	No
Used oil processor:		No
User oil refiner:		No
Used oil fuel marke	eter to burner:	No
Used oil Specificati	on marketer:	No
Used oil transfer fac	cility:	No
Used oil transporter	r:	No
Historical Generators:		
Date form received		/2001
Facility name:		E FUEL INC
Classification:		Quantity Generator
Date form received		
Facility name:		EFUELINC
Classification:	Small	Quantity Generator
Date form received	by agency: 01/01	/1980
Facility name:	EMRE	E FUEL INC
Classification:	Not a	generator, verified
Hazardous Waste Sur	nmary:	
Waste code:	D001	
Waste name:	LESS CLOS FLAS WHIC MATE	ABLE HAZARDOUS WASTES ARE THOSE WASTES WHICH HAVE A FLASHPOINT OF THAN 140 DEGREES FAHRENHEIT AS DETERMINED BY A PENSKY-MARTENS SED CUP FLASH POINT TESTER. ANOTHER METHOD OF DETERMINING THE H POINT OF A WASTE IS TO REVIEW THE MATERIAL SAFETY DATA SHEET, CH CAN BE OBTAINED FROM THE MANUFACTURER OR DISTRIBUTOR OF THE ERIAL. LACQUER THINNER IS AN EXAMPLE OF A COMMONLY USED SOLVENT CH WOULD BE CONSIDERED AS IGNITABLE HAZARDOUS WASTE.
Violation Status:	No vie	plations found
FINDS:		
Registry ID:	11000	03653877
C e p	RCRAInfo is a nat Conservation and events and activition and treat, store, or program staff to tra	ystem ional information system that supports the Resource Recovery Act (RCRA) program through the tracking of es related to facilities that generate, transport, dispose of hazardous waste. RCRAInfo allows RCRA ack the notification, permit, compliance, and ctivities required under RCRA.
LUST:		
Facility ID:	0000581	1

Facility ID: Source: 00005811 STATE OF MICHIGAN

Database(s)

EDR ID Number EPA ID Number

EMRE FUEL INC (Continued)

Owner Name:	Emre Fuel Inc
Owner Address:	402 S Main St
	Ann Arbor, MI 48104
Owner City,St,Zip:	
Owner Contact:	Not reported
Owner Phone:	(734) 766-1170
Country:	USA
District:	Jackson District Office
Site Name:	Amoco SS #5447
Latitude:	42.27782
Longitude:	-83.74921
Date of Collection:	05/03/2002
Method of Collection:	GPS Code Meas. Standard Positioning Service SA Off
Accuracy:	10
•	METERS
Accuracy Value Unit:	
Horizontal Data:	NAD83
Point Line Area:	POINT
Desc Category:	Plant Entrance (Freight)
La al-Niccola a	0.0000.00
Leak Number:	C-0296-02
Release Date:	05/22/2002
Substance Released:	Gasoline
Release Status:	Closed
Release Closed Date:	05/30/2003
Laals Nisseehan	0.0074.04
Leak Number:	C-2274-91
Release Date:	10/25/1991
Substance Released:	Unknown
Release Status:	Closed
Release Closed Date:	01/10/1995
UST:	
Facility ID:	00005811
	00000011
Eacility Type:	
Facility Type:	ACTIVE
Latitude:	42.27782
Latitude: Longitude:	42.27782 -83.74921
Latitude: Longitude: Owner Name:	42.27782 -83.74921 EMRE FUEL INC
Latitude: Longitude: Owner Name: Owner Address:	42.27782 -83.74921 EMRE FUEL INC 402 S MAIN ST
Latitude: Longitude: Owner Name:	42.27782 -83.74921 EMRE FUEL INC
Latitude: Longitude: Owner Name: Owner Address:	42.27782 -83.74921 EMRE FUEL INC 402 S MAIN ST
Latitude: Longitude: Owner Name: Owner Address: Owner City,St,Zip:	42.27782 -83.74921 EMRE FUEL INC 402 S MAIN ST ANN ARBOR, MI 48104
Latitude: Longitude: Owner Name: Owner Address: Owner City,St,Zip: Owner Country:	42.27782 -83.74921 EMRE FUEL INC 402 S MAIN ST ANN ARBOR, MI 48104 USA
Latitude: Longitude: Owner Name: Owner Address: Owner City,St,Zip: Owner Country: Owner Contact:	42.27782 -83.74921 EMRE FUEL INC 402 S MAIN ST ANN ARBOR, MI 48104 USA Not reported
Latitude: Longitude: Owner Name: Owner Address: Owner City,St,Zip: Owner Country: Owner Contact: Owner Phone:	42.27782 -83.74921 EMRE FUEL INC 402 S MAIN ST ANN ARBOR, MI 48104 USA Not reported (734) 766-1170 John Abed
Latitude: Longitude: Owner Name: Owner Address: Owner City,St,Zip: Owner Country: Owner Contact: Owner Phone: Contact: Contact Phone:	42.27782 -83.74921 EMRE FUEL INC 402 S MAIN ST ANN ARBOR, MI 48104 USA Not reported (734) 766-1170 John Abed (734) 761-1170
Latitude: Longitude: Owner Name: Owner Address: Owner City,St,Zip: Owner Country: Owner Contact: Owner Phone: Contact: Contact Phone: Date of Collection:	42.27782 -83.74921 EMRE FUEL INC 402 S MAIN ST ANN ARBOR, MI 48104 USA Not reported (734) 766-1170 John Abed (734) 761-1170 05/03/2002
Latitude: Longitude: Owner Name: Owner Address: Owner City,St,Zip: Owner Country: Owner Contact: Owner Phone: Contact: Contact Phone: Date of Collection: Accuracy:	42.27782 -83.74921 EMRE FUEL INC 402 S MAIN ST ANN ARBOR, MI 48104 USA Not reported (734) 766-1170 John Abed (734) 761-1170 05/03/2002 10
Latitude: Longitude: Owner Name: Owner Address: Owner City,St,Zip: Owner Country: Owner Contact: Owner Phone: Contact: Contact Phone: Date of Collection: Accuracy: Accuracy Value Unit:	42.27782 -83.74921 EMRE FUEL INC 402 S MAIN ST ANN ARBOR, MI 48104 USA Not reported (734) 766-1170 John Abed (734) 761-1170 05/03/2002 10 METERS
Latitude: Longitude: Owner Name: Owner Address: Owner City,St,Zip: Owner Country: Owner Contact: Owner Phone: Contact: Contact Phone: Date of Collection: Accuracy: Accuracy Value Unit: Horizontal Datum:	42.27782 -83.74921 EMRE FUEL INC 402 S MAIN ST ANN ARBOR, MI 48104 USA Not reported (734) 766-1170 John Abed (734) 761-1170 05/03/2002 10 METERS NAD83
Latitude: Longitude: Owner Name: Owner Address: Owner City,St,Zip: Owner Country: Owner Contact: Owner Phone: Contact: Contact Phone: Date of Collection: Accuracy: Accuracy Value Unit: Horizontal Datum: Source:	42.27782 -83.74921 EMRE FUEL INC 402 S MAIN ST ANN ARBOR, MI 48104 USA Not reported (734) 766-1170 John Abed (734) 761-1170 05/03/2002 10 METERS NAD83 STATE OF MICHIGAN
Latitude: Longitude: Owner Name: Owner Address: Owner City,St,Zip: Owner Country: Owner Contact: Owner Phone: Contact: Contact Phone: Date of Collection: Accuracy: Accuracy Value Unit: Horizontal Datum: Source: Point Line Area:	42.27782 -83.74921 EMRE FUEL INC 402 S MAIN ST ANN ARBOR, MI 48104 USA Not reported (734) 766-1170 John Abed (734) 761-1170 05/03/2002 10 METERS NAD83 STATE OF MICHIGAN POINT
Latitude: Longitude: Owner Name: Owner Address: Owner City,St,Zip: Owner Country: Owner Contact: Owner Phone: Contact: Contact Phone: Date of Collection: Accuracy: Accuracy Value Unit: Horizontal Datum: Source: Point Line Area: Desc Category:	42.27782 -83.74921 EMRE FUEL INC 402 S MAIN ST ANN ARBOR, MI 48104 USA Not reported (734) 766-1170 John Abed (734) 761-1170 05/03/2002 10 METERS NAD83 STATE OF MICHIGAN POINT Plant Entrance (Freight)
Latitude: Longitude: Owner Name: Owner Address: Owner City,St,Zip: Owner Country: Owner Contact: Owner Phone: Contact: Contact Phone: Date of Collection: Accuracy: Accuracy Value Unit: Horizontal Datum: Source: Point Line Area:	42.27782 -83.74921 EMRE FUEL INC 402 S MAIN ST ANN ARBOR, MI 48104 USA Not reported (734) 766-1170 John Abed (734) 761-1170 05/03/2002 10 METERS NAD83 STATE OF MICHIGAN POINT
Latitude: Longitude: Owner Name: Owner Address: Owner City,St,Zip: Owner Country: Owner Contact: Owner Phone: Contact: Contact Phone: Date of Collection: Accuracy: Accuracy Value Unit: Horizontal Datum: Source: Point Line Area: Desc Category: Method of Collection:	42.27782 -83.74921 EMRE FUEL INC 402 S MAIN ST ANN ARBOR, MI 48104 USA Not reported (734) 766-1170 John Abed (734) 761-1170 05/03/2002 10 METERS NAD83 STATE OF MICHIGAN POINT Plant Entrance (Freight) GPS Code Meas. Standard Positioning Service SA Off
Latitude: Longitude: Owner Name: Owner Address: Owner City,St,Zip: Owner Country: Owner Contact: Owner Phone: Contact: Contact Phone: Date of Collection: Accuracy: Accuracy Value Unit: Horizontal Datum: Source: Point Line Area: Desc Category: Method of Collection: Tank ID:	42.27782 -83.74921 EMRE FUEL INC 402 S MAIN ST ANN ARBOR, MI 48104 USA Not reported (734) 766-1170 John Abed (734) 761-1170 05/03/2002 10 METERS NAD83 STATE OF MICHIGAN POINT Plant Entrance (Freight) GPS Code Meas. Standard Positioning Service SA Off 1
Latitude: Longitude: Owner Name: Owner Address: Owner City,St,Zip: Owner Country: Owner Contact: Owner Phone: Contact: Contact Phone: Date of Collection: Accuracy: Accuracy Value Unit: Horizontal Datum: Source: Point Line Area: Desc Category: Method of Collection: Tank ID: Tank ID: Tank Status:	42.27782 -83.74921 EMRE FUEL INC 402 S MAIN ST ANN ARBOR, MI 48104 USA Not reported (734) 766-1170 John Abed (734) 761-1170 05/03/2002 10 METERS NAD83 STATE OF MICHIGAN POINT Plant Entrance (Freight) GPS Code Meas. Standard Positioning Service SA Off 1 Removed from Ground
Latitude: Longitude: Owner Name: Owner Address: Owner City,St,Zip: Owner Country: Owner Contact: Owner Phone: Contact: Contact Phone: Date of Collection: Accuracy: Accuracy Value Unit: Horizontal Datum: Source: Point Line Area: Desc Category: Method of Collection: Tank ID: Tank Status: Capacity:	42.27782 -83.74921 EMRE FUEL INC 402 S MAIN ST ANN ARBOR, MI 48104 USA Not reported (734) 766-1170 John Abed (734) 761-1170 05/03/2002 10 METERS NAD83 STATE OF MICHIGAN POINT Plant Entrance (Freight) GPS Code Meas. Standard Positioning Service SA Off 1 Removed from Ground 550
Latitude: Longitude: Owner Name: Owner Address: Owner City,St,Zip: Owner Country: Owner Contact: Owner Phone: Contact: Contact Phone: Date of Collection: Accuracy: Accuracy Value Unit: Horizontal Datum: Source: Point Line Area: Desc Category: Method of Collection: Tank ID: Tank Status: Capacity: Install Date:	42.27782 -83.74921 EMRE FUEL INC 402 S MAIN ST ANN ARBOR, MI 48104 USA Not reported (734) 766-1170 John Abed (734) 761-1170 05/03/2002 10 METERS NAD83 STATE OF MICHIGAN POINT Plant Entrance (Freight) GPS Code Meas. Standard Positioning Service SA Off 1 Removed from Ground 550 04/28/1970
Latitude: Longitude: Owner Name: Owner Address: Owner City,St,Zip: Owner Country: Owner Contact: Owner Phone: Contact: Contact Phone: Date of Collection: Accuracy: Accuracy Value Unit: Horizontal Datum: Source: Point Line Area: Desc Category: Method of Collection: Tank ID: Tank Status: Capacity:	42.27782 -83.74921 EMRE FUEL INC 402 S MAIN ST ANN ARBOR, MI 48104 USA Not reported (734) 766-1170 John Abed (734) 761-1170 05/03/2002 10 METERS NAD83 STATE OF MICHIGAN POINT Plant Entrance (Freight) GPS Code Meas. Standard Positioning Service SA Off 1 Removed from Ground 550

Database(s)

EDR ID Number EPA ID Number

1000466046

EMRE FUEL INC (Continued)

Not reported
: Not reported
Galvanized Steel
Not reported
Asphalt Coated or Bare Steel
No

Tank ID:	2
Tank Status:	Removed from Ground
Capacity:	8000
Install Date:	04/28/1970
Product:	Gasoline
Remove Date:	10/25/1991
Tank Release Detection:	Not reported
Pipe Realease Detection	Not reported
Piping Material:	Galvanized Steel
Piping Type:	Not reported
Construction Material:	Asphalt Coated or Bare Steel
Impressed Device:	No

Tank ID:	3
Tank Status:	Removed from Ground
Capacity:	12000
Install Date:	04/28/1970
Product:	Gasoline
Remove Date:	10/25/1991
Tank Release Detection:	Not reported
Pipe Realease Detection	: Not reported
Piping Material:	Galvanized Steel
Piping Type:	Not reported
Construction Material:	Asphalt Coated or Bare Steel
Impressed Device:	No

Tank ID:	4
Tank Status:	Removed from Ground
Capacity:	12000
Install Date:	04/28/1970
Product:	Gasoline
Remove Date:	10/25/1991
Tank Release Detection:	Not reported
Pipe Realease Detection:	Not reported
Piping Material:	Galvanized Steel
Piping Type:	Not reported
Construction Material:	Asphalt Coated or Bare Steel
Impressed Device:	No

Tank ID:	5
Tank Status:	Currently In Use
Capacity:	12000
Install Date:	10/25/1991
Product:	Gasoline
Remove Date:	Not reported
Tank Release Detection:	Automatic Tank Gauging

Database(s)

EDR ID Number EPA ID Number

EMRE FUEL INC (Continued)

Pipe Realease Detection: Automatic Line Leak Detectors, Line Tightness Testing		
Piping Material:	Fiberglass Reinforced Plastic	
Piping Type:	Pressure	
Construction Material:	Cathodically Protected Steel	
Impressed Device:	No	

Tank ID:	6	
Tank Status:	Currently In Use	
Capacity:	12000	
Install Date:	10/25/1991	
Product:	Gasoline	
Remove Date:	Not reported	
Tank Release Detection:	Automatic Tank Gauging	
Pipe Realease Detection: Automatic Line Leak Detectors, Line Tightness Testing		
Piping Material:	Fiberglass reinforced plastic	
Piping Type:	Pressure	
Construction Material:	Cathodically Protected Steel	
Impressed Device:	No	

Tank ID:	7
Tank Status:	Currently In Use
Capacity:	12000
Install Date:	10/25/1991
Product:	Gasoline
Remove Date:	Not reported
Tank Release Detection:	Automatic Tank Gauging
Pipe Realease Detection	: Line Tightness Testing
Piping Material:	Fiberglass reinforced plastic
Piping Type:	Pressure
Construction Material:	Cathodically Protected Steel
Impressed Device:	No

Tank ID:	8
Tank Status:	Removed from Ground
Capacity:	560
Install Date:	10/25/1991
Product:	Used Oil
Remove Date:	05/31/2008
Tank Release Detection	: Automatic Tank Gauging, Inventory Control, Manual Tank Gauging, Tank
	Tightness Testing
Pipe Realease Detection	n: Automatic Line Leak Detectors, Line Tightness Testing
Piping Material:	Fiberglass reinforced plastic
Piping Type:	Pressure
Construction Material:	Cathodically Protected Steel
Impressed Device:	No

WDS:

Site Id:	MID985607720
WMD Id:	404664
Site Specific Name:	SOUTH MAIN BP
Mailing Address:	402 S MAIN ST
Mailing City/State/Zip:	48104
Mailing County:	WASHTENAW

Database(s)

B5 South < 1/8 0.085 mi.	DUSTYS COLLISION INC 521 S MAIN ST ANN ARBOR, MI 48104	RCRA-CESQG	1004722611 MID011099413
449 ft.	Site 1 of 3 in cluster B		
449 ft. Relative: Lower Actual: 824 ft.	Site 1 of 3 in cluster B RCRA-CESQG: Date form received by agency Facility name: Facility address: EPA ID: Contact: Contact address: Contact country: Contact country: Contact telephone: Contact email: EPA Region: Land type: Classification: Description:	r: 12/31/2010 DUSTYS COLLISION INC 521 S MAIN ST ANN ARBOR, MI 48104 MID011099413 ALAN HUKKALA Not reported Not reported Not reported (734) 213-7727 Not reported 05 Other land type Conditionally Exempt Small Quantity Generator Handler: generates 100 kg or less of hazardous waste per calendar month, and accumulates 1000 kg or less of hazardous waste per calendar month, and accumulates 1000 kg or less of hazardous waste per calendar month, and accumulates 1000 kg or less of hazardous waste per calendar month, and accumulates at any time: 1 kg or less of acutely hazardous waste; or 100 kg or less of any residue or contaminated soil, waste or other debris resulting from the cleanup of a spill, into or on any land or water, of acutely hazardous waste; or generates 100 kg or less of any residue or contaminated soil, waste or other debris resulting from the cleanup of a spill, into or on any land or water, of acutely hazardous waste during any calendar month, and accumulates at any time: 1 kg or less of acutely hazardous waste; or 100 kg or less of any residue or contaminated soil, waste or other debris resulting from the cleanup of a spill, into or on any land or water, of acutely hazardous waste during any calendar month, and accumulates at any time: 1 kg or less of acutely hazardous waste; or 100 kg or less of any residue or contaminated soil, waste or other debris resulting from the cleanup of a spill, into or on any land or water, of acutely hazardous waste	
	Owner/Operator Summary: Owner/operator name: Owner/operator address: Owner/operator country: Owner/operator telephone: Legal status: Owner/Operator Type: Owner/Op start date: Owner/Op end date: Owner/operator name: Owner/operator country: Owner/operator country: Owner/operator telephone: Legal status: Owner/Operator Type: Owner/Op start date: Owner/Op start date: Owner/Op end date:	DUSTY WHITNEY Not reported Not reported Not reported Not reported Private Owner 07/13/2010 Not reported DUSTYS COLLISION INC Not reported Not reported Not reported Not reported Not reported Other Operator 07/13/2010 Not reported DUSTY WHITNEY Not reported	

Database(s)

EDR ID Number **EPA ID Number**

DUSTYS COLLISION INC (Continued)

	Not reported	
Owner/operator country:	Not reported	
Owner/operator telephone:	Not reported	
Legal status:	Private	
Owner/Operator Type:	Operator	
Owner/Op start date:	07/13/2010	
Owner/Op end date:	Not reported	
Owner/Op end date.	Not reported	
Owner/operator name:	DUSTYS COLLISION INC	
Owner/operator address:	Not reported	
owner/operator address.	Not reported	
Owner/operator country:	Not reported	
Owner/operator telephone:	Not reported	
Legal status:	Other	
Owner/Operator Type:	Owner	
Owner/Op start date:	07/13/2010	
Owner/Op end date:	Not reported	
Owner/Op end date.	Not reported	
Handler Activities Summary:		
U.S. importer of hazardous wa		
Mixed waste (haz. and radioa	ctive): No	
Recycler of hazardous waste:	No	
Transporter of hazardous was		
Treater, storer or disposer of I	HW: No	
Underground injection activity	: No	
On-site burner exemption:	No	
Furnace exemption:	No	
Used oil fuel burner:	No	
Used oil processor:	No	
User oil refiner:	No	
Used oil fuel marketer to burn	er: No	
Used oil Specification markete	er: No	
Used oil transfer facility:	No	
Used oil transporter:	No	
Historical Generators:		
Date form received by agency	: 07/13/2010	
Facility name:	DUSTYS COLLISION INC	
Classification:	Small Quantity Generator	
Date form received by agency		
Facility name:	DUSTYS COLLISION INC	
Classification:	Conditionally Exempt Small Quantity Generator	
	00// 1//007	
Date form received by agency		
Facility name:	DUSTYS COLLISION INC	
Classification:	Small Quantity Generator	
Hazardous Waste Summary:		
Waste code:	D001	
Waste name:	IGNITABLE HAZARDOUS WASTES ARE THOSE WASTES WHICH HAVE A FLASHPOINT OF	1
	LESS THAN 140 DEGREES FAHRENHEIT AS DETERMINED BY A PENSKY-MARTENS	
	CLOSED CUP FLASH POINT TESTER. ANOTHER METHOD OF DETERMINING THE	
	FLASH POINT OF A WASTE IS TO REVIEW THE MATERIAL SAFETY DATA SHEET,	
	WHICH CAN BE OBTAINED FROM THE MANUFACTURER OR DISTRIBUTOR OF THE	
	MATERIAL LAGOLIER TUNNER IS AN EVANRUE OF A COMMONUN/ USER OOLVENT	

1004722611

MATERIAL. LACQUER THINNER IS AN EXAMPLE OF A COMMONLY USED SOLVENT

EDR ID Number Database(s) EPA ID Number

DUSTYS COLLISION INC (Continued)

1004722611

WHICH WOULD BE CONSIDERED AS IGNITABLE HAZARDOUS WASTE.

Facility Has Received Notices of	Violations:
Regulation violated:	Not reported
Area of violation:	Generators - General
Date violation determined:	06/01/2011
Date achieved compliance:	10/26/2011
Violation lead agency:	State
Enforcement action:	WRITTEN INFORMAL
Enforcement action date:	08/16/2011
Enf. disposition status:	Not reported
Enf. disp. status date:	Not reported
Enforcement lead agency:	State
Proposed penalty amount:	Not reported
Final penalty amount:	Not reported
Paid penalty amount:	Not reported
r ald penalty amount.	Not reported
Regulation violated:	Not reported
Area of violation:	State Statute or Regulation
Date violation determined:	06/01/2011
Date achieved compliance:	10/26/2011
Violation lead agency:	State
Enforcement action:	WRITTEN INFORMAL
Enforcement action date:	06/20/2011
Enf. disposition status:	Not reported
Enf. disp. status date:	Not reported
Enforcement lead agency:	State
Proposed penalty amount:	Not reported
Final penalty amount:	Not reported
Paid penalty amount:	Not reported
Regulation violated:	Not reported
Area of violation:	Generators - Pre-transport
Date violation determined:	06/01/2011
Date achieved compliance:	08/16/2011
Violation lead agency:	State
Enforcement action:	WRITTEN INFORMAL
Enforcement action date:	06/20/2011
Enf. disposition status:	Not reported
Enf. disp. status date:	Not reported
Enforcement lead agency:	State
Proposed penalty amount:	Not reported
Final penalty amount:	Not reported
Paid penalty amount:	Not reported
Regulation violated:	Not reported
Area of violation:	Used Oil - Generators
Date violation determined:	06/01/2011
Date achieved compliance:	08/16/2011
Violation lead agency:	State
Enforcement action:	WRITTEN INFORMAL
Enforcement action date:	06/20/2011
Enf. disposition status:	Not reported
Enf. disp. status date:	Not reported
Enforcement lead agency:	State
Proposed penalty amount:	Not reported
Final penalty amount:	Not reported

Database(s)

EDR ID Number EPA ID Number

DUSTYS COLLISION INC (Continued)

Paid penalty amount:	Not reported
Regulation violated: Area of violation: Date violation determined: Date achieved compliance: Violation lead agency: Enforcement action: Enforcement action date: Enf. disposition status: Enf. disp. status date: Enforcement lead agency: Proposed penalty amount: Final penalty amount: Paid penalty amount:	Not reported LDR - General 06/01/2011 10/26/2011 State WRITTEN INFORMAL 08/16/2011 Not reported Not reported State Not reported Not reported Not reported Not reported Not reported
Regulation violated: Area of violation: Date violation determined: Date achieved compliance: Violation lead agency: Enforcement action: Enforcement action date: Enf. disposition status: Enf. disp. status date: Enforcement lead agency: Proposed penalty amount: Final penalty amount: Paid penalty amount:	Not reported Generators - General 06/01/2011 10/26/2011 State WRITTEN INFORMAL 06/20/2011 Not reported Not reported State Not reported Not reported Not reported Not reported Not reported
Regulation violated: Area of violation: Date violation determined: Date achieved compliance: Violation lead agency: Enforcement action: Enforcement action date: Enf. disposition status: Enf. disp. status date: Enforcement lead agency: Proposed penalty amount: Final penalty amount: Paid penalty amount:	Not reported State Statute or Regulation 06/01/2011 08/16/2011 State WRITTEN INFORMAL 06/20/2011 Not reported Not reported Not reported Not reported Not reported Not reported Not reported
Regulation violated: Area of violation: Date violation determined: Date achieved compliance: Violation lead agency: Enforcement action: Enforcement action date: Enf. disposition status: Enf. disp. status date: Enforcement lead agency: Proposed penalty amount: Final penalty amount: Paid penalty amount:	Not reported State Statute or Regulation 06/01/2011 10/26/2011 State WRITTEN INFORMAL 08/16/2011 Not reported Not reported Not reported Not reported Not reported Not reported Not reported

Database(s)

EDR ID Number EPA ID Number

DUSTYS COLLISION INC (Continued)

Regulation violated: Area of violation: Date violation determined: Date achieved compliance: Violation lead agency: Enforcement action: Enforcement action date: Enf. disposition status: Enf. disp. status date: Enforcement lead agency: Proposed penalty amount: Final penalty amount: Paid penalty amount:	Not reported Generators - Records/Reporting 06/01/2011 08/16/2011 State WRITTEN INFORMAL 06/20/2011 Not reported Not reported Not reported Not reported Not reported Not reported Not reported
Regulation violated: Area of violation: Date violation determined: Date achieved compliance: Violation lead agency: Enforcement action: Enforcement action date: Enf. disposition status: Enf. disp. status date: Enforcement lead agency: Proposed penalty amount: Final penalty amount: Paid penalty amount:	Not reported LDR - General 06/01/2011 10/26/2011 State WRITTEN INFORMAL 06/20/2011 Not reported Not reported State Not reported Not reported Not reported Not reported Not reported
Evaluation Action Summary: Evaluation date: Evaluation: Area of violation: Date achieved compliance: Evaluation lead agency:	06/01/2011 COMPLIANCE EVALUATION INSPECTION ON-SITE Used Oil - Generators 08/16/2011 State
Evaluation date:	06/01/2011
Evaluation:	COMPLIANCE EVALUATION INSPECTION ON-SITE
Area of violation:	Generators - Pre-transport
Date achieved compliance:	08/16/2011
Evaluation lead agency:	State
Evaluation date:	06/01/2011
Evaluation:	COMPLIANCE EVALUATION INSPECTION ON-SITE
Area of violation:	Generators - Records/Reporting
Date achieved compliance:	08/16/2011
Evaluation lead agency:	State
Evaluation date:	06/01/2011
Evaluation:	COMPLIANCE EVALUATION INSPECTION ON-SITE
Area of violation:	LDR - General
Date achieved compliance:	10/26/2011
Evaluation lead agency:	State
Evaluation date:	06/01/2011
Evaluation:	COMPLIANCE EVALUATION INSPECTION ON-SITE
Area of violation:	State Statute or Regulation
Date achieved compliance:	10/26/2011

Map ID		MAP FINDINGS		
Direction Distance Elevation	Site		Database(s)	EDR ID Number EPA ID Number
	DUSTYS COLLISION INC	Continued)		1004722611
	Evaluation lead agenc	/: State		
	Evaluation date: Evaluation: Area of violation: Date achieved complia Evaluation lead agenc			
	Evaluation date: Evaluation: Area of violation: Date achieved complia Evaluation lead agenc			
B6 South < 1/8	521 S MAIN ST ANN ARBOR, MI 48104	EDR U	S Hist Auto Stat	1015537940 N/A
0.085 mi. 449 ft.	Site 2 of 3 in cluster B			
Relative: Lower	EDR Historical Auto Stati Name:	STERLING AUTO BODY		
Actual: 824 ft.	Year: Address:	1999 521 S MAIN ST		
	Name: Year:	STERLING AUTO BODY 2000		
	Address:	521 S MAIN ST		
	Name:	IDEAL AUTO BODY		
	Year: Address:	2001 521 S MAIN ST		
	Name: Year:	STERLING AUTO BODY 2002		
	Address:	521 S MAIN ST		
	Name:	STERLING AUTO BODY		
	Year: Address:	2003 521 S MAIN ST		
	Name: Year:	IDEAL COLLISION 2004		
	Address:	521 S MAIN ST		
	Name:	IDEAL COLLISION INC		
	Year: Address:	2006 521 S MAIN ST		
	Name: Year:	WHITNEYS COLLISION CTR 2010		
	Address:	521 S MAIN ST		
	Name: Year:	WHITNEYS COLLISION CENTER 2011		
	Address:	521 S MAIN ST		
	Name: Year:	WHITNEYS COLLISION CENTER 2012		

Map ID		MAP FINDINGS		
Direction Distance		۲		EDR ID Number
Elevation	Site		Database(s)	EPA ID Number
	(Continued)			1015537940
	Address:	521 S MAIN ST		
C7			BEA	S112087712
wsw	507-511 S. ASHLEY		DEA	N/A
< 1/8 0.086 mi.	ANN ARBOR CITY, MI 4810)3		
452 ft.	Site 1 of 5 in cluster C			
Relative:	BEA:			
Lower	Secondary Address: BEA Number:	Not reported 1186		
Actual: 820 ft.	District:	Jackson		
020 IL.	Date Received: Submitter Name:	07/30/2012 AQRE529, LLC		
	Petition Determination:	No Request		
	Petition Disclosure: Category:	0 Not reported		
	Determination 20107A:	No Request		
	Reviewer: Division Assigned:	hisket RD		
	Division / tooigned.	NB		
				404550000
C8 WSW	507 S ASHLEY ST		EDR US Hist Auto Stat	1015528883 N/A
WSW < 1/8	507 S ASHLEY ST ANN ARBOR, MI 48103		EDR US Hist Auto Stat	
WSW			EDR US Hist Auto Stat	
WSW < 1/8 0.086 mi. 452 ft.	ANN ARBOR, MI 48103	ns:	EDR US Hist Auto Stat	
WSW < 1/8 0.086 mi.	ANN ARBOR, MI 48103 Site 2 of 5 in cluster C EDR Historical Auto Static Name:	CARTERS AUTO SERVICE INCORPORATED	EDR US Hist Auto Stat	
WSW < 1/8 0.086 mi. 452 ft. Relative:	ANN ARBOR, MI 48103 Site 2 of 5 in cluster C EDR Historical Auto Static		EDR US Hist Auto Stat	
WSW < 1/8 0.086 mi. 452 ft. Relative: Lower	ANN ARBOR, MI 48103 Site 2 of 5 in cluster C EDR Historical Auto Static Name: Year: Address:	CARTERS AUTO SERVICE INCORPORATED 1999 507 S ASHLEY ST	EDR US Hist Auto Stat	
WSW < 1/8 0.086 mi. 452 ft. Relative: Lower Actual:	ANN ARBOR, MI 48103 Site 2 of 5 in cluster C EDR Historical Auto Static Name: Year:	CARTERS AUTO SERVICE INCORPORATED 1999	EDR US Hist Auto Stat	
WSW < 1/8 0.086 mi. 452 ft. Relative: Lower Actual:	ANN ARBOR, MI 48103 Site 2 of 5 in cluster C EDR Historical Auto Static Name: Year: Address: Name:	CARTERS AUTO SERVICE INCORPORATED 1999 507 S ASHLEY ST CARTERS AUTO SERVICE INCORPORATED	EDR US Hist Auto Stat	
WSW < 1/8 0.086 mi. 452 ft. Relative: Lower Actual:	ANN ARBOR, MI 48103 Site 2 of 5 in cluster C EDR Historical Auto Static Name: Year: Address: Name: Year:	CARTERS AUTO SERVICE INCORPORATED 1999 507 S ASHLEY ST CARTERS AUTO SERVICE INCORPORATED 2000	EDR US Hist Auto Stat	
WSW < 1/8 0.086 mi. 452 ft. Relative: Lower Actual:	ANN ARBOR, MI 48103 Site 2 of 5 in cluster C EDR Historical Auto Static Name: Year: Address: Name: Year: Address: Name: Year: Address:	CARTERS AUTO SERVICE INCORPORATED 1999 507 S ASHLEY ST CARTERS AUTO SERVICE INCORPORATED 2000 507 S ASHLEY ST CARTERS AUTO SERVICE INC 2001	EDR US Hist Auto Stat	
WSW < 1/8 0.086 mi. 452 ft. Relative: Lower Actual:	ANN ARBOR, MI 48103 Site 2 of 5 in cluster C EDR Historical Auto Static Name: Year: Address: Name: Year: Address: Name: Name:	CARTERS AUTO SERVICE INCORPORATED 1999 507 S ASHLEY ST CARTERS AUTO SERVICE INCORPORATED 2000 507 S ASHLEY ST CARTERS AUTO SERVICE INC	EDR US Hist Auto Stat	
WSW < 1/8 0.086 mi. 452 ft. Relative: Lower Actual:	ANN ARBOR, MI 48103 Site 2 of 5 in cluster C EDR Historical Auto Static Name: Year: Address: Name: Year: Address: Name: Year: Address: Name: Year: Address: Name:	CARTERS AUTO SERVICE INCORPORATED 1999 507 S ASHLEY ST CARTERS AUTO SERVICE INCORPORATED 2000 507 S ASHLEY ST CARTERS AUTO SERVICE INC 2001 507 S ASHLEY ST TC AUTO SERVICE LLC	EDR US Hist Auto Stat	
WSW < 1/8 0.086 mi. 452 ft. Relative: Lower Actual:	ANN ARBOR, MI 48103 Site 2 of 5 in cluster C EDR Historical Auto Static Name: Year: Address: Name: Year: Address: Name: Year: Address:	CARTERS AUTO SERVICE INCORPORATED 1999 507 S ASHLEY ST CARTERS AUTO SERVICE INCORPORATED 2000 507 S ASHLEY ST CARTERS AUTO SERVICE INC 2001 507 S ASHLEY ST	EDR US Hist Auto Stat	
WSW < 1/8 0.086 mi. 452 ft. Relative: Lower Actual:	ANN ARBOR, MI 48103 Site 2 of 5 in cluster C EDR Historical Auto Static Name: Year: Address: Name: Year: Address: Name: Year: Address: Name: Year: Address:	CARTERS AUTO SERVICE INCORPORATED 1999 507 S ASHLEY ST CARTERS AUTO SERVICE INCORPORATED 2000 507 S ASHLEY ST CARTERS AUTO SERVICE INC 2001 507 S ASHLEY ST TC AUTO SERVICE LLC 2004 507 S ASHLEY ST	EDR US Hist Auto Stat	
WSW < 1/8 0.086 mi. 452 ft. Relative: Lower Actual:	ANN ARBOR, MI 48103 Site 2 of 5 in cluster C EDR Historical Auto Static Name: Year: Address: Name: Year: Address: Name: Year: Address: Name: Year: Address:	CARTERS AUTO SERVICE INCORPORATED 1999 507 S ASHLEY ST CARTERS AUTO SERVICE INCORPORATED 2000 507 S ASHLEY ST CARTERS AUTO SERVICE INC 2001 507 S ASHLEY ST TC AUTO SERVICE LLC 2004	EDR US Hist Auto Stat	
WSW < 1/8 0.086 mi. 452 ft. Relative: Lower Actual:	ANN ARBOR, MI 48103 Site 2 of 5 in cluster C EDR Historical Auto Static Name: Year: Address: Name: Year: Address: Name: Year: Address: Name: Year: Address: Name: Year: Address: Name: Year: Address:	CARTERS AUTO SERVICE INCORPORATED 1999 507 S ASHLEY ST CARTERS AUTO SERVICE INCORPORATED 2000 507 S ASHLEY ST CARTERS AUTO SERVICE INC 2001 507 S ASHLEY ST TC AUTO SERVICE LLC 2004 507 S ASHLEY ST TC AUTO SERVICE LLC	EDR US Hist Auto Stat	
WSW < 1/8 0.086 mi. 452 ft. Relative: Lower Actual:	ANN ARBOR, MI 48103 Site 2 of 5 in cluster C EDR Historical Auto Static Name: Year: Address: Name: Year: Address: Name: Year: Address: Name: Year: Address: Name: Year: Address:	CARTERS AUTO SERVICE INCORPORATED 1999 507 S ASHLEY ST CARTERS AUTO SERVICE INCORPORATED 2000 507 S ASHLEY ST CARTERS AUTO SERVICE INC 2001 507 S ASHLEY ST TC AUTO SERVICE LLC 2004 507 S ASHLEY ST TC AUTO SERVICE LLC 2005 507 S ASHLEY ST	EDR US Hist Auto Stat	
WSW < 1/8 0.086 mi. 452 ft. Relative: Lower Actual:	ANN ARBOR, MI 48103 Site 2 of 5 in cluster C EDR Historical Auto Static Name: Year: Address: Name: Year: Address: Name: Year: Address: Name: Year: Address: Name: Year: Address:	CARTERS AUTO SERVICE INCORPORATED 1999 507 S ASHLEY ST CARTERS AUTO SERVICE INCORPORATED 2000 507 S ASHLEY ST CARTERS AUTO SERVICE INC 2001 507 S ASHLEY ST TC AUTO SERVICE LLC 2004 507 S ASHLEY ST TC AUTO SERVICE LLC 2005	EDR US Hist Auto Stat	

Database(s)

C9 SW < 1/8	509 S ASHLEY ST ANN ARBOR, MI 48103		EDR US Hist Auto Stat	1015529849 N/A
0.087 mi. 461 ft.	Site 3 of 5 in cluster C			
Relative:	EDR Historical Auto Stati	ons.		
Lower	Name:	TC AUTO SERVICE		
Lonei	Year:	2001		
Actual: 819 ft.	Address:	509 S ASHLEY ST		
	Name:	TC AUTO SERVICE		
	Year:	2002		
	Address:	509 S ASHLEY ST		
	Name:	TC AUTO SERVICE		
	Year:	2003		
	Address:	509 S ASHLEY ST		
	Name:	T C AUTO SERVICE		
	Year:	2005		
	Address:	509 S ASHLEY ST		
	Name:	CARTERS AUTO SERVICE INC		
	Year:	2006		
	Address:	509 S ASHLEY ST		
	Name:	ASHLEY AUTO SERVICE		
	Year:	2007		
	Address:	509 S ASHLEY ST		
	Name:	ASHLEY AUTO SERVICE		
	Year:	2008		
	Address:	509 S ASHLEY ST		
	Name:	CARTERS AUTO SERVICE INC		
	Year:			
	Address:	509 S ASHLEY ST		
	Name:	T C AUTO SVC LLC		
	Year:	2010		
	Address:	509 S ASHLEY ST		
	Name:	TC AUTO SERVICE LLC		
	Year:	2011		
	Address:	509 S ASHLEY ST		
	Name:	TC AUTO SERVICE LLC		
	Year:	2012		
	Address:	509 S ASHLEY ST		

Database(s) EPA I

.			
C10 SW	ASHLEY AUTO SERVICE LLC 509 S ASHLEY ST	RCRA NonGen / NLR FINDS	1000282878 MID016708968
< 1/8	ANN ARBOR, MI 48103		1112010100000
0.087 mi. 461 ft.	Site 4 of 5 in cluster C		
Relative:	RCRA NonGen / NLR:		
Lower	Date form received by agency	r:09/10/2012	
	Facility name:	ASHLEY AUTO SERVICE LLC	
Actual: 819 ft.	Facility address:	509 S ASHLEY ST	
01911.	EPA ID:	ANN ARBOR, MI 48103	
	Contact:	MID016708968 RICK LYONS	
	Contact address:	Not reported	
		Not reported	
	Contact country:	Not reported	
	Contact telephone:	(734) 878-1474	
	Contact email:	Not reported	
	EPA Region:	05	
	Classification: Description:	Non-Generator Handler: Non-Generators do not presently generate hazardous waste	
	Description.	Trancier. Non-Generators do not presently generate nazardous waste	
	Owner/Operator Summary:		
	Owner/operator name:	NO ACTIVE O/OP AS NOT GENERATING WASTE	
	Owner/operator address:	Not reported	
		Not reported	
	Owner/operator country: Owner/operator telephone:	Not reported Not reported	
	Legal status:	Private	
	Owner/Operator Type:	Owner	
	Owner/Op start date:	07/21/2012	
	Owner/Op end date:	Not reported	
	Owner/operator name:	NO ACTIVE O/OP AS NOT GENERATING WASTE	
	Owner/operator address:	Not reported	
		Not reported	
	Owner/operator country:	Not reported	
	Owner/operator telephone: Legal status:	Not reported Private	
	Owner/Operator Type:	Operator	
	Owner/Op start date:	07/21/2012	
	Owner/Op end date:	Not reported	
	Handler Activities Summary:		
	U.S. importer of hazardous wa	aste: No	
	Mixed waste (haz. and radioa		
	Recycler of hazardous waste:		
	Transporter of hazardous was		
	Treater, storer or disposer of I Underground injection activity		
	On-site burner exemption:	No	
	Furnace exemption:	No	
	Used oil fuel burner:	No	
	Used oil processor:	No	
	User oil refiner:	No	
	Used oil fuel marketer to burn		
	Used oil Specification markete		
	Used oil transfer facility:	No	

Database(s)

EDR ID Number EPA ID Number

SHLEY AUTO SERVICE LLO	(Continued) 1000282878
Used oil transporter:	No
Historical Generators:	
Date form received by ag	ncy:06/05/2012
Facility name:	ASHLEY AUTO SERVICE LLC
Classification:	Not a generator, verified
Date form received by ag	ancy: 07/12/2011
Facility name:	ASHLEY AUTO SERVICE LLC
Classification:	Not a generator, verified
Date form received by ag	ency: 04/11/2009
Facility name:	ASHLEY AUTO SERVICE LLC
Classification:	Not a generator, verified
Date form received by ag	ency: 08/19/2002
Facility name:	ASHLEY AUTO SERVICE LLC
Classification:	Not a generator, verified
Date form received by ag	ency: 05/12/1987
Facility name:	ASHLEY AUTO SERVICE LLC
Classification:	Small Quantity Generator
Hazardous Waste Summary	
Waste code:	D001
Waste name:	IGNITABLE HAZARDOUS WASTES ARE THOSE WASTES WHICH HAVE A FLASHPOINT OF LESS THAN 140 DEGREES FAHRENHEIT AS DETERMINED BY A PENSKY-MARTENS CLOSED CUP FLASH POINT TESTER. ANOTHER METHOD OF DETERMINING THE FLASH POINT OF A WASTE IS TO REVIEW THE MATERIAL SAFETY DATA SHEET, WHICH CAN BE OBTAINED FROM THE MANUFACTURER OR DISTRIBUTOR OF THE MATERIAL. LACQUER THINNER IS AN EXAMPLE OF A COMMONLY USED SOLVENT WHICH WOULD BE CONSIDERED AS IGNITABLE HAZARDOUS WASTE.
Violation Status:	No violations found
FINDS:	
Registry ID:	110001844443
	nfo is a national information system that supports the Resource
	vation and Recovery Act (RCRA) program through the tracking of
	and activities related to facilities that generate, transport,
	at, store, or dispose of hazardous waste. RCRAInfo allows RCRA
progra	n staff to track the notification, permit, compliance, and

corrective action activities required under RCRA.

Database(s)

C11	A & L PARTS INC		LUST	U000714612
SW	521 S ASHLEY		UST	N/A
< 1/8 0.098 mi.	ANN ARBOR, MI 48104		BEA	
516 ft.	Site 5 of 5 in cluster C			
Deletive	LUST:			
Relative: Lower	Facility ID:	00015177		
	Source:	STATE OF MICHIGAN		
Actual:	Owner Name:	A & L Parts Inc		
819 ft.	Owner Address:	529 S Main St		
	Owner City,St,Zip:	Ann Arbor, MI 48104-2920		
	Owner Contact:	Not reported		
	Owner Phone:	(734) 665-4411		
	Country:	USA		
	District: Site Name:	Jackson District Office A&I Parts		
	Latitude:	42.27567		
	Longitude:	-83.74987		
	Date of Collection:	01/11/2001		
	Method of Collection:	Address Matching-House Number		
	Accuracy:	100		
	Accuracy Value Unit:	FEET		
	Horizontal Data:	NAD83		
	Point Line Area:	POINT		
	Desc Category:	Plant Entrance (Freight)		
	Leak Number:	C-0564-92		
	Release Date:	04/08/1992		
	Substance Released:	Not reported		
	Release Status:	Closed		
	Release Closed Date:	11/12/1992		
	UST:			
	Facility ID:	00015177		
	Facility Type:	CLOSED		
	Latitude:	42.27567		
	Longitude:	-83.74987		
	Owner Name:	A & L PARTS INC		
	Owner Address: Owner City,St,Zip:	529 S MAIN ST ANN ARBOR, MI 48104-2920		
	Owner Country:	USA		
	Owner Contact:	Not reported		
	Owner Phone:	(734) 665-4411		
	Contact:	ROBERT WINKLE		
	Contact Phone:	(734) 665-4411		
	Date of Collection:	01/11/2001		
	Accuracy:	100		
	Accuracy Value Unit:	FEET		
	Horizontal Datum: Source:	NAD83 STATE OF MICHIGAN		
	Source: Point Line Area:	POINT		
	Desc Category:	Plant Entrance (Freight)		
	Method of Collection:	Address Matching-House Number		
	Tank ID:	1		
	Tank Status:	kemoved from Ground		
	Capacity:	6000		
	Install Date:	04/07/1976		
	Product:	Gasoline		

Database(s)

EDR ID Number EPA ID Number

U000714612

A & L PARTS INC (Continued)

Remove Date:	04/08/1992
Tank Release Detection:	Not reported
Pipe Realease Detection	: Not reported
Piping Material:	Galvanized Steel
Piping Type:	Not reported
Construction Material:	Asphalt Coated or Bare Steel, Cathodically Protected Steel
Impressed Device:	No

Tank ID:	2
Tank Status:	Removed from Ground
Capacity:	6000
Install Date:	04/07/1976
Product:	Gasoline
Remove Date:	04/08/1992
Tank Release Detection:	Not reported
Pipe Realease Detection	: Not reported
Piping Material:	Galvanized Steel
Piping Type:	Not reported
Construction Material:	Asphalt Coated or Bare Steel, Cathodically Protected Steel
Impressed Device:	No

BEA:

Secondary Address:	Not reported
BEA Number:	577
District:	Jackson
Date Received:	09/29/2004
Submitter Name:	Morningside Ann Arbor LLC
Petition Determination:	Affirmed
Petition Disclosure:	1
Category:	No Hazardous Substance(s)
Determination 20107A:	No Request
Reviewer:	katkov
Division Assigned:	Environmental Response Division

B12 A AND L PARTS INC South 529 S MAIN ST ANN ARBOR, MI 48104 < 1/8 0.103 mi. 545 ft. Site 3 of 3 in cluster B RCRA NonGen / NLR: **Relative:** Date form received by agency: 12/31/2001 Lower Facility name: A AND L PARTS INC Actual: Facility address: 529 S MAIN ST 821 ft. ANN ARBOR, MI 48104 EPA ID: MID016708299 Contact: ROBERT WINKLE Contact address: 529 S MAIN ST ANN ARBOR, MI 48104

 Contact country:
 US

 Contact telephone:
 (313) 665-4411

 Contact email:
 Not reported

 EPA Region:
 05

 Classification:
 Non-Generator

 Description:
 Handler: Non-Generators do not presently generate hazardous waste

RCRA NonGen / NLR 1000309441 FINDS MID016708299

Database(s)

EDR ID Number EPA ID Number

A AND L PARTS INC (Continued)

Owner/Operator Summary: Owner/operator name: Owner/operator address: Owner/operator country: Owner/operator telephone: Legal status: Owner/Operator Type: Owner/Op start date: Owner/Op end date:	NO ACTIVE O/OP AS NOT GENERATING WASTE Not reported Not reported Not reported Not reported Private Owner 01/01/2002 Not reported
Owner/operator name: Owner/operator address: Owner/operator country: Owner/operator telephone: Legal status: Owner/Operator Type:	NO ACTIVE O/OP AS NOT GENERATING WASTE Not reported Not reported Not reported Not reported Private Operator
Owner/Op start date: Owner/Op end date:	01/01/2002 Not reported
Handler Activities Summary: U.S. importer of hazardous w Mixed waste (haz. and radioa Recycler of hazardous waste Transporter of hazardous waste Treater, storer or disposer of Underground injection activity On-site burner exemption: Furnace exemption: Used oil fuel burner: Used oil fuel burner: Used oil fuel burner: Used oil fuel marketer to burr Used oil specification market Used oil transfer facility: Used oil transporter:	Active): No Ste: No HW: No Y: No No No
Historical Generators: Date form received by agency Facility name:	y: 05/12/1987 A AND L PARTS INC
Classification:	Small Quantity Generator
Hazardous Waste Summary: Waste code: Waste name:	D001 IGNITABLE HAZARDOUS WASTES ARE THOSE WASTES WHICH HAVE A FLASHPOINT OF LESS THAN 140 DEGREES FAHRENHEIT AS DETERMINED BY A PENSKY-MARTENS CLOSED CUP FLASH POINT TESTER. ANOTHER METHOD OF DETERMINING THE FLASH POINT OF A WASTE IS TO REVIEW THE MATERIAL SAFETY DATA SHEET, WHICH CAN BE OBTAINED FROM THE MANUFACTURER OR DISTRIBUTOR OF THE MATERIAL. LACQUER THINNER IS AN EXAMPLE OF A COMMONLY USED SOLVENT WHICH WOULD BE CONSIDERED AS IGNITABLE HAZARDOUS WASTE.
Violation Status:	No violations found

Database(s)

	A AND L PARTS INC (Cont	inued)	1000309441
	FINDS:		
	Registry ID:	110003586094	
	Cons even and t prog	Information System Alnfo is a national information system that supports the Resource servation and Recovery Act (RCRA) program through the tracking of ts and activities related to facilities that generate, transport, rreat, store, or dispose of hazardous waste. RCRAInfo allows RCRA ram staff to track the notification, permit, compliance, and ective action activities required under RCRA.	
13 SSE < 1/8 0.122 mi. 646 ft.	551 S FOURTH ANN ARBOR CITY, MI 4810	D4	S110300723 N/A
Relative: Lower	BEA: Secondary Address:	Not reported	
Actual:	BEA Number: District:	1020 Jackson	
833 ft.	Date Received: Submitter Name: Petition Determination: Petition Disclosure: Category: Determination 20107A: Reviewer: Division Assigned:	03/17/2010 Prestige Properties Ann Arbor LLC Affirmed 1 No Hazardous Substance(s)	
D14 North 1/8-1/4 0.138 mi.	SIR SPEEDY 350 S MAIN ST ANN ARBOR, MI 48104	RCRA-CESQG FINDS	1004724989 MIR000022152
729 ft.	Site 1 of 2 in cluster D		
Relative: Higher	RCRA-CESQG: Date form received by a		
Actual: 838 ft.	Facility name: Facility address: EPA ID: Contact: Contact address: Contact country: Contact telephone: Contact telephone: Contact email: EPA Region: Classification: Description:	SIR SPEEDY 350 S MAIN ST ANN ARBOR, MI 48104 MIR000022152 BASSEM KHAFAGI 350 S MAIN ST ANN ARBOR, MI 48104 US (313) 997-9100 Not reported 05 Conditionally Exempt Small Quantity Generator Handler: generates 100 kg or less of hazardous waste per calendar month, and accumulates 1000 kg or less of hazardous waste per calendar month, and accumulates 1000 kg or less of hazardous waste per calendar	
		month, and accumulates 1000 kg or less of hazardous waste at any time or generates 1 kg or less of acutely hazardous waste per calendar month, and accumulates at any time: 1 kg or less of acutely hazardous	,

EDR ID Number Database(s) EPA ID Number

R SPEEDY (Continued)		1004724
	waste; or 100 kg or less of any residue or contaminated soil, waste or other debris resulting from the cleanup of a spill, into or on any land or water, of acutely hazardous waste; or generates 100 kg or less of any residue or contaminated soil, waste or other debris resulting from the cleanup of a spill, into or on any land or water, of acutely hazardous waste during any calendar month, and accumulates at any time: 1 kg or less of acutely hazardous waste; or 100 kg or less of	
	any residue or contaminated soil, waste or other debris resulting from the cleanup of a spill, into or on any land or water, of acutely hazardous waste	
Owner/Operator Summary:		
Owner/operator name:	KHAFAGI BASSEM	
Owner/operator address:	Not reported	
	Not reported	
Owner/operator country:	Not reported	
Owner/operator telephone:	Not reported	
Legal status:	Private	
Owner/Operator Type:	Owner	
Owner/Op start date:	01/01/1970	
Owner/Op end date:	Not reported	
Owner/operator name:	KHAFAGI BASSEM	
Owner/operator address:	Not reported	
	Not reported	
Owner/operator country:	Not reported	
Owner/operator telephone:	Not reported	
Legal status:	Private	
Owner/Operator Type:	Operator	
Owner/Op start date:	01/01/1970	
Owner/Op end date:	Not reported	
Handler Activities Summary:		
U.S. importer of hazardous w	aste: No	
Mixed waste (haz. and radioa	ctive): No	
Recycler of hazardous waste	No	
Transporter of hazardous was	ste: No	
Treater, storer or disposer of	HW: No	
Underground injection activity	r: No	
On-site burner exemption:	No	
Furnace exemption:	No	
Used oil fuel burner:	No	
Used oil processor:	No	
User oil refiner:	No	
Used oil fuel marketer to burr		
Used oil Specification market		
Used oil transfer facility:	No	
	No	
Used oil transporter:		

Waste code: Waste name:

IGNITABLE HAZARDOUS WASTES ARE THOSE WASTES WHICH HAVE A FLASHPOINT OF LESS THAN 140 DEGREES FAHRENHEIT AS DETERMINED BY A PENSKY-MARTENS CLOSED CUP FLASH POINT TESTER. ANOTHER METHOD OF DETERMINING THE FLASH POINT OF A WASTE IS TO REVIEW THE MATERIAL SAFETY DATA SHEET, WHICH CAN BE OBTAINED FROM THE MANUFACTURER OR DISTRIBUTOR OF THE

Pollutants:

Not reported

MAP FINDINGS

EDR ID Number Site Database(s) **EPA ID Number** SIR SPEEDY (Continued) 1004724989 MATERIAL. LACQUER THINNER IS AN EXAMPLE OF A COMMONLY USED SOLVENT WHICH WOULD BE CONSIDERED AS IGNITABLE HAZARDOUS WASTE. Violation Status: No violations found FINDS: Registry ID: 110003700184 Environmental Interest/Information System RCRAInfo is a national information system that supports the Resource Conservation and Recovery Act (RCRA) program through the tracking of events and activities related to facilities that generate, transport, and treat, store, or dispose of hazardous waste. RCRAInfo allows RCRA program staff to track the notification, permit, compliance, and corrective action activities required under RCRA. D15 EDR US Hist Auto Stat 1015442454 North 350 S MAIN ST N/A 1/8-1/4 ANN ARBOR, MI 48104 0.141 mi. Site 2 of 2 in cluster D 742 ft. EDR Historical Auto Stations: **Relative:** Name: ESG AUTOMOTIVE INC Higher Year: 2008 Actual: Address: 350 S MAIN ST 838 ft. 16 EATON CORPORATION SHWS S108632632 **315 SOUTH FIRST STREET** WNW N/A ANN ARBOR, MI 48103 1/8-1/4 0.149 mi. 787 ft. SHWS: **Relative:** Facility ID: 81000540 Lower Facility Status: Interim Response conducted Actual: Source: Not reported 820 ft. SAM Score: 35 SAM Score Date: 03/27/2007 Township: 02S Range: 06E Section: 29 Quarter: Not reported Quarter/Quarter: Not reported

Database(s)

EDR ID Number EPA ID Number

E17	MAIN MADISON PROPERTI	ES	BEA	S106096714
South 1/8-1/4	552 - 564 S MAIN ST ANN ARBOR CITY, MI 48104			N/A
0.152 mi. 800 ft.	Site 1 of 3 in cluster E			
Relative: Lower Actual: 819 ft.	BEA: Secondary Address: BEA Number: District: Date Received: Submitter Name: Petition Determination: Petition Disclosure: Category: Determination 20107A: Reviewer: Division Assigned:	Not reported 487 Jackson 09/19/2003 Main Madison Center LLC No Request 0 No Hazardous Substance(s) No Request hisket Storage Tank Division		
E18 South 1/8-1/4 0.154 mi.	JAPANESE AUTO 563 S MAIN ST ANN ARBOR, MI 48104		LUST UST WDS	U003758793 N/A
811 ft.	Site 2 of 3 in cluster E			
Relative: Lower	LUST: Facility ID: Source:	00040309 STATE OF MICHIGAN		
Actual: 819 ft.	Owner Name: Owner Address: Owner City,St,Zip: Owner Contact: Owner Phone: Country: District: Site Name: Latitude: Longitude: Date of Collection: Method of Collection: Accuracy: Accuracy Value Unit: Horizontal Data: Point Line Area: Desc Category: Leak Number: Release Date: Substance Released: Release Status: Release Closed Date:	City of Ann Arbor PO Box 8647 100 N Fifth Ave Ann Arbor, MI 48107 Not reported (734) 794-6000 USA Jackson District Office Japanese Auto 42.27446 -83.74882 01/11/2001 Address Matching-House Number 100 FEET NAD83 POINT Plant Entrance (Freight) C-1301-99 01/04/2000 Unknown,Unknown Open Not reported		
	UST: Facility ID: Facility Type: Latitude: Longitude: Owner Name: Owner Address:	00040309 CLOSED 42.27446 -83.74882 CITY OF ANN ARBOR PO BOX 8647 100 N FIETH AVE		

PO BOX 8647 100 N FIFTH AVE

ANN ARBOR, MI 48107

Owner Address: Owner City,St,Zip:

Database(s)

EDR ID Number EPA ID Number

U003758793

JAPANESE AUTO (Continued)

Tank ID:	1
Tank Status:	Removed from Ground
Capacity:	2000
Install Date:	Not reported
Product:	Used Oil
Remove Date:	12/15/1999
Tank Release Detection:	Not reported
Pipe Realease Detection:	Not reported
Piping Material:	Unknown
Piping Type:	Not reported
Construction Material:	Asphalt Coated or Bare Steel
Impressed Device:	No

WDS:

ND3.	
Site Id:	MIG000016014
WMD Id:	455423
Site Specific Name:	JAPANESE AUTO PRO SERVICE
Mailing Address:	563 S MAIN ST
Mailing City/State/Zip:	48104
Mailing County:	WASHTENAW

E19 South 1/8-1/4 0.154 mi. 811 ft.	563 S MAIN ST ANN ARBOR, MI 48104 Site 3 of 3 in cluster E	EDR US Hist Auto Stat	1015554919 N/A
Relative:	EDR Historical Auto Stati	ons:	
Lower	Name:	JAPANESE AUTO PROFESSIONAL SERVICE LIMITED	
	Year:	1999	
Actual: 819 ft.	Address:	563 S MAIN ST	
	Name:	JAPANESE AUTO PROFESSIONAL SERVICE LIMITED	
	Year:	2000	
	Address:	563 S MAIN ST	
	Name:	JAPANESE AUTO PRFSNL SRVC	
	Year:	2001	
	Address:	563 S MAIN ST	

Database(s)

EDR ID Number EPA ID Number

1015554919

(Continued)	
Name:	JAPANESE AUTO PRFSNL SRVC LTD
Year:	2003
Address:	563 S MAIN ST
Name:	JAPANESE AUTO PRFSNL SRVC LTD
Year:	2004
Address:	563 S MAIN ST
Name:	JAPANESE AUTO PROFESSIONAL SERVICE L
Year:	2005
Address:	563 S MAIN ST
Name:	JAPANESE AUTO PROFESSIONAL SERVICE L
Year:	2006
Address:	563 S MAIN ST
Name:	JAPANESE AUTO PROFESSIONAL SERVICE L
Year:	2007
Address:	563 S MAIN ST
Name:	JAPANESE AUTO PROFESSIONAL SERVICE
Year:	2008
Address:	563 S MAIN ST
Name:	JAPANESE AUTO PROFESSIONAL SERVICE L
Year:	2009
Address:	563 S MAIN ST
Name:	JAPANESE AUTO PROFESSIONAL SVC
Year:	2010
Address:	563 S MAIN ST
Name:	JAPANESE AUTO PROFESSIONAL SERVICE
Year:	2011
Address:	563 S MAIN ST
Name:	JAPANESE AUTO PROFESSIONAL SERVICE
Year:	2012
Address:	563 S MAIN ST

20 NE 1/8-1/4 0.161 mi. 851 ft.	CITY OF ANN ARBOR 350 S 5TH AVE ANN ARBOR, MI 48104	
Relative: Higher	RCRA-SQG: Date form received by agen	cy:03/11/2008
	Facility name:	CITY OF ANN ARBOR
Actual: 854 ft.	Facility address:	350 S 5TH AVE
0 5 4 II.		ANN ARBOR, MI 48104
	EPA ID:	MIK153212360
	Contact:	ADRIAN IRAOLA
	Contact address:	350 S 5TH AVE
		ANN ARBOR, MI 48104
	Contact country:	US
	Contact telephone:	(734) 649-0415
	Contact email:	Not reported

RCRA-SQG 1010784675 MIK153212360

Database(s) E

EDR ID Number EPA ID Number

CITY OF ANN ARBOR (Continued) 1010784675		1010784675
EPA Region: Classification: Description:	05 Small Small Quantity Generator Handler: generates more than 100 and less than 1000 kg of hazardous waste during any calendar month and accumulates less than 6000 kg of hazardous waste at any time; or generates 100 kg or less of hazardous waste during any calendar month, and accumulates more than 1000 kg of hazardous waste at any time	
Owner/Operator Summary: Owner/operator name: Owner/operator address:	NO ACTIVE O/OP AS NOT GENERATING WASTE Not reported Not reported	
Owner/operator country: Owner/operator telephone: Legal status: Owner/Operator Type: Owner/Op start date: Owner/Op end date:	Not reported Not reported Private Operator 01/01/2009 Not reported	
Owner/operator name: Owner/operator address:	NO ACTIVE O/OP AS NOT GENERATING WASTE Not reported	
Owner/operator country: Owner/operator telephone: Legal status: Owner/Operator Type: Owner/Op start date: Owner/Op end date:	Not reported Not reported Not reported Private Owner 01/01/2009 Not reported	
Handler Activities Summary: U.S. importer of hazardous wa Mixed waste (haz. and radioar Recycler of hazardous waste: Transporter of hazardous wass Treater, storer or disposer of H Underground injection activity On-site burner exemption: Furnace exemption: Used oil fuel burner: Used oil fuel burner: Used oil processor: User oil refiner: Used oil fuel marketer to burn Used oil Specification marketer Used oil transfer facility: Used oil transporter:	aste: No ctive): No No te: No HW: No No No No No No No No No No	
Hazardous Waste Summary: Waste code: Waste name:	D001 IGNITABLE HAZARDOUS WASTES ARE THOSE WASTES WHICH HAV LESS THAN 140 DEGREES FAHRENHEIT AS DETERMINED BY A PEN CLOSED CUP FLASH POINT TESTER. ANOTHER METHOD OF DETER FLASH POINT OF A WASTE IS TO REVIEW THE MATERIAL SAFETY D WHICH CAN BE OBTAINED FROM THE MANUFACTURER OR DISTRIB MATERIAL LACOULED THINNED IS AN EXAMPLE OF A COMMONIVAL	SKY-MARTENS RMINING THE ATA SHEET, BUTOR OF THE

MATERIAL. LACQUER THINNER IS AN EXAMPLE OF A COMMONLY USED SOLVENT

WHICH WOULD BE CONSIDERED AS IGNITABLE HAZARDOUS WASTE.

Mar ID				
Map ID Direction	l	MAP FINDINGS		
Distance Elevation	Site		Database(s)	EDR ID Number EPA ID Number
				1010794675
	CITY OF ANN ARBOR (Continue Violation Status:	No violations found		1010784675
F21 South 1/8-1/4 0.185 mi.	CLARK RETAIL ENTERPRISES 601 S MAIN ST ANN ARBOR, MI 48104	NC	RCRA-CESQG FINDS	1000529630 MID985620996
978 ft.	Site 1 of 3 in cluster F			
Relative: Lower Actual: 819 ft.	RCRA-CESQG: Date form received by agence Facility name: Facility address: EPA ID: Mailing address: Contact: Contact address: Contact country: Contact telephone: Contact telephone: Contact email: EPA Region: Classification: Description:	y: 10/03/2001 CLARK RETAIL ENTERPRISES INC 601 S MAIN ST ANN ARBOR, MI 48104 MID985620996 3003 BUTTERFIELD RD OAK BROOK, IL 60523 ERIC LARSON 601 S MAIN ST ANN ARBOR, MI 48104 US (734) 669-6155 Not reported 05 Conditionally Exempt Small Quantity Generator Handler: generates 100 kg or less of hazardous waste month, and accumulates 1000 kg or less of hazardous waste month, and accumulates at any time: 1 kg or less of a waste; or 100 kg or less of any residue or contaminat other debris resulting from the cleanup of a spill, into land or water, of acutely hazardous waste; or generat of any residue or contaminated soil, waste or other de from the cleanup of a spill, into or on any land or wate hazardous waste during any calendar month, and acc time: 1 kg or less of acutely hazardous waste; or 100 any residue or contaminated soil, waste or other debris the cleanup of a spill, into or on any land or water, of hazardous waste	is waste at any time; per calendar acutely hazardous ted soil, waste or or on any tes 100 kg or less ebris resulting er, of acutely cumulates at any kg or less of ris resulting from	
	Owner/Operator Summary: Owner/operator name: Owner/operator address: Owner/operator country: Owner/operator telephone: Legal status: Owner/Operator Type: Owner/Op start date: Owner/Op end date:	CLARK RETAIL ENTERPRISES INC Not reported Not reported Not reported Private Owner 10/03/2002 Not reported		
	Owner/operator name: Owner/operator address: Owner/operator country: Owner/operator telephone: Legal status: Owner/Operator Type: Owner/Op start date:	ROBERT & ALMA BRAUN TRUST (PROP OWNER) Not reported Not reported Not reported Not reported Private Owner 01/02/1997		

Database(s)

EDR ID Number EPA ID Number

CLARK RETAIL ENTERPRISES INC (Continued)

User oil refiner:

Used oil fuel marketer to burner:

Used oil Specification marketer:

Used oil transfer facility:

		· · · · ·
Owne	r/Op end date:	Not reported
Owne	r/operator name:	ROBERT & ALMA BRAUN TRUST (PROP OWNER)
	r/operator address:	Not reported
e inte	oporator addresse.	Not reported
Owne	r/operator country:	Not reported
	r/operator telephone:	Not reported
	status:	Private
	r/Operator Type:	Operator
	r/Op start date:	01/02/1997
	r/Op end date:	Not reported
0		
	r/operator name:	CLARK REFINING & MARKETING INC
Owne	r/operator address:	Not reported
		Not reported
	r/operator country:	Not reported
	r/operator telephone:	Not reported
0	status:	Private
	r/Operator Type:	Owner
	r/Op start date:	01/02/1997
Owne	r/Op end date:	Not reported
Owne	r/operator name:	CLARK RETAIL ENTERPRISES INC
	/operator address:	Not reported
		Not reported
Owne	r/operator country:	Not reported
	/operator telephone:	Not reported
	status:	Private
0	r/Operator Type:	Operator
	r/Op start date:	10/03/2002
	r/Op end date:	Not reported
-		
	r/operator name:	CLARK REFINING & MARKETING INC
Owne	r/operator address:	Not reported
		Not reported
	r/operator country:	Not reported
	r/operator telephone:	Not reported
	status:	Private
	r/Operator Type:	Operator
	r/Op start date:	01/02/1997
Owne	r/Op end date:	Not reported
Llondlor	Activitico Cummonu	
	Activities Summary: nporter of hazardous w	aste: No
	-	
	waste (haz. and radioa ler of hazardous waste	
	porter of hazardous waste	
	r, storer or disposer of ground injection activity	
	e burner exemption:	No
	ce exemption: oil fuel burner:	No
		No
	oil processor:	No

No

No

No

No

Map ID Direction		MAP FINDINGS		
Distance				EDR ID Number
Elevation	Site		Database(s)	EPA ID Number

CLARK RETAIL ENTERPRISES INC (Continued) 1000529630		
Used oil transpor	ter: No	
Historical Generator Date form receive Facility name: Classification:	rs: ed by agency:08/12/1991 CLARK RETAIL ENTERPRISES INC Small Quantity Generator	
Hazardous Waste S Waste code: Waste name:	Summary: D001 IGNITABLE HAZARDOUS WASTES ARE THOSE WASTES WHI LESS THAN 140 DEGREES FAHRENHEIT AS DETERMINED B CLOSED CUP FLASH POINT TESTER. ANOTHER METHOD O FLASH POINT OF A WASTE IS TO REVIEW THE MATERIAL SA WHICH CAN BE OBTAINED FROM THE MANUFACTURER OR MATERIAL. LACQUER THINNER IS AN EXAMPLE OF A COMM WHICH WOULD BE CONSIDERED AS IGNITABLE HAZARDOU	(A PENSKY-MARTENS F DETERMINING THE FETY DATA SHEET, DISTRIBUTOR OF THE IONLY USED SOLVENT
Violation Status:	No violations found	
FINDS:		
Registry ID:	110003662091	
Environmental Interest/Information System RCRAInfo is a national information system that supports the Resource Conservation and Recovery Act (RCRA) program through the tracking of events and activities related to facilities that generate, transport, and treat, store, or dispose of hazardous waste. RCRAInfo allows RCRA program staff to track the notification, permit, compliance, and corrective action activities required under RCRA.		

F22 South 1/8-1/4 0.185 mi. 978 ft.	601 S MAIN ANN ARBOR CITY, MI Site 2 of 3 in cluster F	
Relative:	BEA:	
Lower	Secondary Address:	Not reported
	BEA Number:	627
Actual:	District:	Jackson
819 ft.	Date Received:	05/25/2005
	Submitter Name:	Krishna Associates LLC
	Petition Determination:	No Request
	Petition Disclosure:	0
	Category:	Same Hazardous Substance(s)
	Determination 20107A:	No Request
	Reviewer:	hisket
	Division Assigned:	Storage Tank Division

BEA U003561510 N/A

Database(s)

F23 South 1/8-1/4 0.185 mi. 978 ft.	BRAUM FAMILY AGENCY 601 S MAIN ST ANN ARBOR, MI 48104 Site 3 of 3 in cluster F		LUST UST WDS	U003561591 N/A
Relative: Lower Actual: 819 ft.	LUST: Facility ID: Source: Owner Name: Owner Address: Owner City,St,Zip: Owner Contact: Owner Phone: Country: District: Site Name: Latitude: Longitude: Date of Collection: Method of Collection: Accuracy: Accuracy Value Unit: Horizontal Data: Point Line Area: Desc Category: Leak Number: Release Date:	00009879 STATE OF MICHIGAN Krishna Associates LLC 5640 Haggerty Rd Canton, MI 48187 Not reported (734) 981-4626 USA Jackson District Office Hop In #505 42.27370 -83.74888 10/21/2003 GPS Code Meas. Standard Positioning Service SA Off 100 FEET NAD83 POINT Plant Entrance (Freight) C-0381-94 04/26/1994		
	Substance Released: Release Status: Release Closed Date:	Gasoline Open Not reported		
	UST: Facility ID: Facility Type: Latitude: Longitude: Owner Name: Owner Address: Owner City,St,Zip: Owner Country: Owner Contact: Owner Phone: Contact: Contact Phone: Date of Collection: Accuracy: Accuracy Value Unit: Horizontal Datum: Source: Point Line Area: Desc Category: Method of Collection: Tank ID: Tank Status: Capacity: Install Date: Product:	00009879 ACTIVE 42.27370 -83.74888 KRISHNA ASSOCIATES LLC 5640 HAGGERTY RD CANTON, MI 48187 USA Not reported (734) 981-4626 Ras Anghan (734) 330-1028 10/21/2003 100 FEET NAD83 STATE OF MICHIGAN POINT Plant Entrance (Freight) GPS Code Meas. Standard Positioning Service SA Off 1 Removed from Ground 6000 04/28/1960 Gasoline		

Map ID Direction Distance Elevation Site

MAP FINDINGS

Database(s)

EDR ID Number EPA ID Number

U003561591

BRAUM FAMILY AGENCY (Continued)

Remove Date:	09/01/1996
Tank Release Detection:	Not reported
Pipe Realease Detection	: Not reported
Piping Material:	Fiberglass reinforced plastic
Piping Type:	Pressure
Construction Material:	Asphalt Coated or Bare Steel, Lined Interier
Impressed Device:	No

Tank ID:	2
Tank Status:	Removed from Ground
Capacity:	6000
Install Date:	04/28/1960
Product:	Gasoline
Remove Date:	09/01/1996
Tank Release Detection:	Not reported
Pipe Realease Detection	: Not reported
Piping Material:	Fiberglass reinforced plastic
Piping Type:	Pressure
Construction Material:	Asphalt Coated or Bare Steel, Lined Interier
Impressed Device:	No

Tank ID:	3
Tank Status:	Removed from Ground
Capacity:	3000
Install Date:	04/28/1960
Product:	Gasoline
Remove Date:	09/01/1996
Tank Release Detection:	Not reported
Pipe Realease Detection	Not reported
Piping Material:	Fiberglass reinforced plastic
Piping Type:	Pressure
Construction Material:	Asphalt Coated or Bare Steel, Lined Interier
Impressed Device:	No

Tank ID:	4
Tank Status:	Removed from Ground
Capacity:	3000
Install Date:	04/28/1960
Product:	Gasoline
Remove Date:	09/01/1996
Tank Release Detection:	Not reported
Pipe Realease Detection	: Not reported
Piping Material:	Fiberglass reinforced plastic
Piping Type:	Pressure
Construction Material:	Asphalt Coated or Bare Steel, Lined Interier
Impressed Device:	No

Tank ID:	5
Tank Status:	Removed from Ground
Capacity:	2000
Install Date:	04/28/1960
Product:	Gasoline
Remove Date:	09/01/1996

Database(s)

EDR ID Number EPA ID Number

U003561591

BRAUM FAMILY AGENCY (Continued)

Tank Release Detection:	Not reported		
Pipe Realease Detection: Not reported			
Piping Material:	Fiberglass reinforced plastic		
Piping Type:	Pressure		
Construction Material:	Asphalt Coated or Bare Steel		
Impressed Device:	No		

Tank ID:	6
Tank Status:	Currently In Use
Capacity:	6000
Install Date:	09/20/1996
Product:	Gasoline
Remove Date:	Not reported
Tank Release Detection:	Automatic Tank Gauging, Inventory Control, Tank Tightness Testing
Pipe Realease Detection	: Automatic Line Leak Detectors, Interstitial Monitoring Double Walled
	Piping
Piping Material:	Double Walled, Fiberglass reinforced plastic
Piping Type:	Pressure
Construction Material:	Composite(Steel w/Fiberglass), Double Walled, Epoxy Coated Steel
Impressed Device:	No

Tank ID:	7
Tank Status:	Currently In Use
Capacity:	12000
Install Date:	09/20/1996
Product:	Gasoline
Remove Date:	Not reported
Tank Release Detection:	Automatic Tank Gauging, Inter Monitoring Double Walled Tank, Inventory
	Control
Pipe Realease Detection	: Automatic Line Leak Detectors, Interstitial Monitoring Double Walled
	Piping
Piping Material:	Double Walled, Fiberglass reinforced plastic
Piping Type:	Pressure
Construction Material:	Composite(Steel w/Fiberglass), Double Walled, Epoxy Coated Steel
Impressed Device:	No

Tank ID:	1
Tank Status:	Closed in Ground
Capacity:	550
Install Date:	Not reported
Product:	Used Oil
Remove Date:	10/09/1996
Tank Release Detection:	Not reported
Pipe Realease Detection	Not reported
Piping Material:	Not reported
Piping Type:	Not reported
Construction Material:	Asphalt Coated or Bare Steel
Impressed Device:	No

۱Λ/	ng	•
v v	D_{O}	•

Site Id:	MID985620996
WMD Id:	405952
Site Specific Name:	CLARK # 2119
Mailing Address:	3003 BUTTERFIELD RD

Database(s)

	BRAUM FAMILY AGENCY (Continued)			U003561591
	Mailing City/State/Zip: Mailing County:	60523 Not reported		
24 SSE 1/8-1/4 0.188 mi. 991 ft.	FINGERLE LUMBER CO 202 E MADISON ANN ARBOR, MI 48104		JST JST	U000266241 N/A
Relative: Lower	LUST: Facility ID:	00021201		
Actual: 819 ft.	Source: Owner Name: Owner Address: Owner City,St,Zip: Owner Contact: Owner Phone: Country: District: Site Name: Latitude: Longitude: Date of Collection: Method of Collection: Accuracy: Accuracy Value Unit: Horizontal Data: Point Line Area: Desc Category: Leak Number: Release Date: Substance Released: Release Status:	STATE OF MICHIGAN Fingerle Lumber Co 617 South 5th Avenue Ann Arbor, MI 48104-2905 Not reported (734) 663-5771 USA Jackson District Office Fingerle Lumber 42.27394 -83.74704 01/11/2001 Address Matching-House Number 100 FEET NAD83 POINT Plant Entrance (Freight) C-2746-90 12/19/1990 Not reported Closed		
	Release Closed Date: UST: Facility ID: Facility Type: Latitude: Longitude: Owner Name: Owner Address: Owner Country: Owner Country: Owner Contact: Owner Phone: Contact Phone: Date of Collection: Accuracy: Accuracy Value Unit: Horizontal Datum: Source: Point Line Area: Desc Category: Method of Collection:	03/19/1997 00021201 ACTIVE 42.27394 -83.74704 FINGERLE LUMBER CO 617 SOUTH 5TH AVENUE ANN ARBOR, MI 48104-2905 USA Not reported (734) 663-5771 Lawrence J Fingerle (734) 663-5771 01/11/2001 100 FEET NAD83 STATE OF MICHIGAN POINT Plant Entrance (Freight) Address Matching-House Number		

Database(s)

EDR ID Number EPA ID Number

U000266241

FINGERLE LUMBER CO (Continued)

Tank ID:	1
Tank Status:	Removed from Ground
Capacity:	1000
Install Date:	03/18/1967
Product:	Diesel
Remove Date:	12/19/1990
Tank Release Detection:	Not reported
Pipe Realease Detection	: Not reported
Piping Material:	Galvanized Steel
Piping Type:	Not reported
Construction Material:	Asphalt Coated or Bare Steel
Impressed Device:	No

Tank ID:	2
Tank Status:	Currently In Use
Capacity:	3000
Install Date:	12/21/1990
Product:	Diesel
Remove Date:	Not reported
Tank Release Detection:	Inventory Control, Interstitial Monitoring Double Walled Tank
Pipe Realease Detection	: Automatic Line Leak Detectors
Piping Material:	Fiberglass Reinforced Plastic
Piping Type:	Suction: Valve at Tank
Construction Material:	Cathodically Protected Steel, Double Walled
Impressed Device:	No

G25 ARMEN CLEANERS

G25 SSW 1/8-1/4 0.201 mi. 1063 ft.	ARMEN CLEANERS 603 S. ASHLEY STREET ANN ARBOR, MI 48103 Site 1 of 4 in cluster G	
Actual: 821 ft.	Site 1 or 4 in cluster G CERCLIS: Site ID: EPA ID: Facility County: Short Name: Congressional District: IFMS ID: SMSA Number: USGC Hydro Unit: Federal Facility: DMNSN Number: Site Orphan Flag: RCRA ID: USGS Quadrangle: Site Init By Prog: NFRAP Flag: Parent ID: RST Code: EPA Region: Classification: Site Settings Code: NPL Status: DMNSN Unit Code: RBRAC Code: RResp Fed Agency Code:	0508741 MIN000508741 WASHTENAW ARMEN CLEANERS 15 B56K Not reported Not reported

CERCLIS 1006812544 MIN000508741

Database(s)

			1006812544
	ARMEN CLEANERS (Continued)		
	Non NPL Status:	Removal Only Site (No Site Assessment Work Needed)	
	Non NPL Status Date:	02/03/03	
	Site Fips Code: CC Concurrence Date:	26161 / /	
	CC Concurrence FY:	Not reported	
	Alias EPA ID:	Not reported	
	Site FUDS Flag:	Not reported	
	CERCLIS Site Contact Name(s	s):	
	Contact ID:	5272229.00000	
	Contact Name:	JON GULCH	
	Contact Tel:	(734) 692-7686	
	Contact Title: Contact Email:	On-Scene Coordinator (OSC) Not reported	
	Contact Email.	Norreported	
	Alias Comments:	Not reported	
		Department of Environmental Quality (MDEQ) asked for assistance in	
		g a Site Assessment and possible Time Critical Removal. The site is commercial laundry facility that uses Tetracholoroethylene. MDEQ has	
		d emergency response actions to mitigate indoor levels of PERC that are	
		ng out of the groundwater beneath several houses.	
26 South	D AND E COLLISION 629 S MAIN ST	RCRA NonGen / NLR FINDS	1000309034 MID044973758
1/8-1/4	ANN ARBOR, MI 48104		1112044010100
0.210 mi.			
1108 ft.			
Relative:	RCRA NonGen / NLR:		
Lower	Date form received by agend	cy: 12/31/2001	
	Facility name:	D AND E COLLISION	
Actual: 821 ft.	Facility address:	629 S MAIN ST	
02111.		ANN ARBOR, MI 48104	
	EPA ID: Contact:	MID044973758 ROBERT JONES	
	Contact address:	629 S MAIN ST	
		ANN ARBOR, MI 48104	
	Contact country:	US	
	Contact telephone:	(313) 665-5841	
	Contact email:	Not reported	
	EPA Region:	05	
	Classification: Description:	Non-Generator Handler: Non-Generators do not presently generate hazardous waste	
	Description.	nandici. Non ocherators do not presently generate nazardous waste	
	Owner/Operator Summary:		
	Owner/operator name:	NO ACTIVE O/OP AS NOT GENERATING WASTE	
	Owner/operator address:	Not reported	
	Owner/operator country:	Not reported Not reported	
	Owner/operator telephone:	Not reported	
	Legal status:	Private	
	Owner/Operator Type:	Owner	
	Owner/Op start date:	01/01/2002	
	Owner/Op end date:	Not reported	
	Owner/operator name:	NO ACTIVE O/OP AS NOT GENERATING WASTE	
	Owner/operator address:	Not reported	

D AND E COLLISION (Continued)

MAP FINDINGS

Database(s)

EDR ID Number EPA ID Number

· · · · · · · · · · · · · · · · · · ·	
	Not reported
Owner/operator country:	Not reported
Owner/operator telephone:	Not reported
Legal status:	Private
Owner/Operator Type:	Operator
Owner/Op start date:	01/01/2002
Owner/Op end date:	Not reported
Handler Activities Summary:	
U.S. importer of hazardous v	waste: No
Mixed waste (haz. and radio	
Recycler of hazardous waste	
Transporter of hazardous wa	
Treater, storer or disposer of	
Underground injection activit	
On-site burner exemption:	No
Furnace exemption:	No
Used oil fuel burner:	No
Used oil processor:	No
User oil refiner:	No
Used oil fuel marketer to bur	
Used oil Specification marke	
Used oil transfer facility:	No
Used oil transporter:	No
Facility name: Classification:	D AND E COLLISION Small Quantity Generator
Hazardous Waste Summary:	
Waste code:	D001
Waste name:	IGNITABLE HAZARDOUS WASTES ARE THOSE WASTES WHICH HAVE A FLASHPOINT OF
	LESS THAN 140 DEGREES FAHRENHEIT AS DETERMINED BY A PENSKY-MARTENS CLOSED CUP FLASH POINT TESTER. ANOTHER METHOD OF DETERMINING THE FLASH POINT OF A WASTE IS TO REVIEW THE MATERIAL SAFETY DATA SHEET, WHICH CAN BE OBTAINED FROM THE MANUFACTURER OR DISTRIBUTOR OF THE MATERIAL. LACQUER THINNER IS AN EXAMPLE OF A COMMONLY USED SOLVENT
	WHICH WOULD BE CONSIDERED AS IGNITABLE HAZARDOUS WASTE.
Violation Status:	No violations found
FINDS:	
Registry ID:	110003594209
Conservat	o is a national information system that supports the Resource tion and Recovery Act (RCRA) program through the tracking of
	d activities related to facilities that generate, transport,
	store, or dispose of hazardous waste. RCRAInfo allows RCRA
	staff to track the notification, permit, compliance, and
corrective	action activities required under RCRA.

Database(s)

27 NW 1/8-1/4 0.210 mi. 1108 ft.	GT PRODUCTS INC 315 S. 1ST ST. ANN ARBOR, MI 48104	RCRA-CESQG FINDS	1000128636 MID044256089
Relative: Lower Actual: 820 ft.	RCRA-CESQG: Date form received by agency Facility name: Facility address: EPA ID: Mailing address: Contact: Contact address: Contact country: Contact telephone: Contact telephone: Contact email: EPA Region: Land type: Classification: Description:	/: 06/06/2006 MORNINGSIDE ANN ARBOR COMMERCIAL LLC 315 S 1ST ST ANN ARBOR, MI 48104 MID044256089 223 W ERIE ST CHICAGO, IL 60610 RONALD MUCHA 315 S 1ST ST ANN ARBOR, MI 48104 US (312) 280-7770 Not reported 05 Private Conditionally Exempt Small Quantity Generator Handler: generates 100 kg or less of hazardous waste per calendar month, and accumulates 1000 kg or less of hazardous waste per calendar month, and accumulates 1000 kg or less of hazardous waste per calendar month, and accumulates 1000 kg or less of hazardous waste per calendar month, and accumulates at any time: 1 kg or less of acutely hazardous waste; or 100 kg or less of any residue or contaminated soil, waste or other debris resulting from the cleanup of a spill, into or on any land or water, of acutely hazardous waste; or generates 100 kg or less of any residue or contaminated soil, waste or other debris resulting from the cleanup of a spill, into or on any land or water, of acutely hazardous waste during any calendar month, and accumulates at any time: 1 kg or less of acutely hazardous waste; or 100 kg or less of any residue or contaminated soil, waste or other debris resulting from the cleanup of a spill, into or on any land or water, of acutely hazardous waste during any calendar month, and accumulates at any time: 1 kg or less of acutely hazardous waste; or 100 kg or less of any residue or contaminated soil, waste or other debris resulting from the cleanup of a spill, into or on any land or water, of acutely hazardous waste	
	Owner/Operator Summary: Owner/operator name: Owner/operator address: Owner/operator country: Owner/operator telephone: Legal status: Owner/Operator Type: Owner/Op start date: Owner/Op end date: Owner/operator name: Owner/operator name: Owner/operator country: Owner/operator telephone: Legal status: Owner/Operator Type: Owner/Op start date: Owner/Op start date:	MORNINGSIDE ANN ARBOR COMMERCIAL LLC Not reported Not reported Not reported Private Operator 12/01/2004 Not reported MORNINGSIDE ANN ARBOR COMMERCIAL LLC Not reported Not reported Not reported Not reported Private Owner 12/01/2004 Not reported	

Database(s)

EDR ID Number EPA ID Number

GT PRODUCTS INC (Continued)

Handler Activities Summary: U.S. importer of hazardous waste: No Mixed waste (haz. and radioactive): No Recycler of hazardous waste: No Transporter of hazardous waste: No Treater, storer or disposer of HW: No Underground injection activity: No On-site burner exemption: No Furnace exemption: No Used oil fuel burner: No Used oil processor: No User oil refiner: No Used oil fuel marketer to burner: No Used oil Specification marketer: No Used oil transfer facility: No Used oil transporter: No Historical Generators: Date form received by agency: 03/01/2006 Facility name: MORNINGSIDE ANN ARBOR COMMERCIAL LLC Site name: EATON CORPORATION Classification: Not a generator, verified Date form received by agency: 06/15/2005 Facility name: MORNINGSIDE ANN ARBOR COMMERCIAL LLC Classification: Not a generator, verified Date form received by agency: 05/06/2004 MORNINGSIDE ANN ARBOR COMMERCIAL LLC Facility name: Classification: Large Quantity Generator Date form received by agency: 03/01/2004 MORNINGSIDE ANN ARBOR COMMERCIAL LLC Facility name: EATON CORPORATION Site name: Classification: Large Quantity Generator Date form received by agency: 06/10/2003 MORNINGSIDE ANN ARBOR COMMERCIAL LLC Facility name: Classification: Large Quantity Generator Date form received by agency: 05/15/2002 Facility name: MORNINGSIDE ANN ARBOR COMMERCIAL LLC Classification: Large Quantity Generator Date form received by agency: 03/01/2002 Facility name: MORNINGSIDE ANN ARBOR COMMERCIAL LLC Site name: EATON CORPORATION Classification: Large Quantity Generator Date form received by agency: 03/05/2001 MORNINGSIDE ANN ARBOR COMMERCIAL LLC Facility name: Classification: Large Quantity Generator Date form received by agency: 03/23/1998 MORNINGSIDE ANN ARBOR COMMERCIAL LLC Facility name: Classification: Small Quantity Generator

Database(s)

Date form received by agency	r 11/19/1980	
Facility name:	MORNINGSIDE ANN ARBOR COMMERCIAL LLC	
Classification:	Not a generator, verified	
Date form received by agency	::08/18/1980	
Facility name:	MORNINGSIDE ANN ARBOR COMMERCIAL LLC	
Classification:	Large Quantity Generator	
Hazardous Waste Summary:		
Waste code:	D001	
Waste name:	IGNITABLE HAZARDOUS WASTES ARE THOSE WASTES WHICH HAVE A FLASHP LESS THAN 140 DEGREES FAHRENHEIT AS DETERMINED BY A PENSKY-MARTE CLOSED CUP FLASH POINT TESTER. ANOTHER METHOD OF DETERMINING THI FLASH POINT OF A WASTE IS TO REVIEW THE MATERIAL SAFETY DATA SHEET, WHICH CAN BE OBTAINED FROM THE MANUFACTURER OR DISTRIBUTOR OF TH	NS E ,
	MATERIAL. LACQUER THINNER IS AN EXAMPLE OF A COMMONLY USED SOLVE WHICH WOULD BE CONSIDERED AS IGNITABLE HAZARDOUS WASTE.	INT
Facility Line Descined Nations of	Vieletiene	
Facility Has Received Notices of Regulation violated:		
Area of violation:	FR - 265.54(d) Generators - General	
Date violation determined:	08/20/2003	
Date achieved compliance:	01/29/2004	
Violation lead agency:	EPA	
Enforcement action:	WRITTEN INFORMAL	
Enforcement action date:	12/17/2003	
Enf. disposition status:	Not reported	
Enf. disp. status date:	Not reported	
Enforcement lead agency:		
Proposed penalty amount:		
Final penalty amount:	Not reported	
Paid penalty amount:	Not reported	
Regulation violated:	Not reported	
Area of violation:	Generators - Pre-transport	
Date violation determined:	03/04/1998	
Date achieved compliance:	04/08/1999	
Violation lead agency:	State	
Enforcement action:	WRITTEN INFORMAL	
Enforcement action date:	03/04/1998	
Enf. disposition status:	Not reported	
Enf. disp. status date:	Not reported	
Enforcement lead agency:	State	
Proposed penalty amount:	Not reported	
Final penalty amount: Paid penalty amount:	Not reported Not reported	
Regulation violated:	Not reported	
Area of violation:	LDR - General	
Date violation determined:	02/27/1998	
Date achieved compliance:	04/08/1999	
Violation lead agency:	EPA	
Enforcement action:	WRITTEN INFORMAL	
Enforcement action date:	03/04/1998	
Enf. disposition status:	Not reported	
Enf. disp. status date:	Not reported	

Database(s)

EDR ID Number EPA ID Number

GT PRODUCTS INC (Continued)

1000128636

Enforcement lead agency: Proposed penalty amount: Final penalty amount: Paid penalty amount:	State Not reported Not reported Not reported		
Evaluation Action Summary: Evaluation date: Evaluation: Area of violation: Date achieved compliance: Evaluation lead agency:	08/20/2003 COMPLIANCE EVALUATION INSPECTION ON-SITE Generators - General 01/29/2004 EPA		
Evaluation date: Evaluation: Area of violation: Date achieved compliance: Evaluation lead agency:	02/27/1998 COMPLIANCE EVALUATION INSPECTION ON-SITE LDR - General 04/08/1999 EPA		
Evaluation date: Evaluation: Area of violation: Date achieved compliance: Evaluation lead agency:	02/27/1998 COMPLIANCE EVALUATION INSPECTION ON-SITE Generators - Pre-transport 04/08/1999 State		
FINDS:			
Registry ID:	110002117245		
Environmental Interest/Information System NCDB (National Compliance Data Base) supports implementation of the Federal Insecticide, Fungicide, and Rodenticide Act (FIFRA) and the Toxic Substances Control Act (TSCA). The system tracks inspections in regions and states with cooperative agreements, enforcement actions, and settlements.			
US EPA TRIS (Toxics Release Inventory System) contains information from facilities on the amounts of over 300 listed toxic chemicals that these facilities release directly to air, water, land, or that are transported off-site.			
RCRAInfo is a national information system that supports the Resource Conservation and Recovery Act (RCRA) program through the tracking o events and activities related to facilities that generate, transport, and treat, store, or dispose of hazardous waste. RCRAInfo allows RCRA program staff to track the notification, permit, compliance, and corrective action activities required under RCRA.			

HAZARDOUS WASTE BIENNIAL REPORTER

Database(s)

H28 NNW 1/8-1/4 0.212 mi.	PAINTERS SUPPLY AND EQUIP 211 W LIBERTY ST ANN ARBOR, MI 48104	MENT CO	RCRA NonGen / NLR FINDS	1004724985 MIR000022046
1119 ft.	Site 1 of 4 in cluster H			
Relative: Lower	RCRA NonGen / NLR: Date form received by agency	1: 06/09/2003		
20110.	Facility name:	PAINTERS SUPPLY AND EQUIPMENT CO		
Actual: 828 ft.	Facility address:	211 W LIBERTY ST ANN ARBOR, MI 48104		
	EPA ID:	MIR000022046		
	Mailing address:			
	Contact:	TAYLOR, MI 48180 DONALD WITT		
	Contact address:	211 W LIBERTY ST		
		ANN ARBOR, MI 48104		
	Contact country:	US		
	Contact telephone:	(313) 946-1282		
	Contact email:	Not reported		
	EPA Region:	05		
	Classification:	Non-Generator	narota hazardaya waata	
	Description:	Handler: Non-Generators do not presently ge		
	Owner/Operator Summary:			
	Owner/operator name:	NO ACTIVE O/OP AS NOT GENERATING W	/ASTE	
	Owner/operator address:	Not reported Not reported		
	Owner/operator country:	Not reported		
	Owner/operator telephone:	Not reported		
	Legal status:	Private		
	Owner/Operator Type:	Owner		
	Owner/Op start date: Owner/Op end date:	06/10/2003 Not reported		
	Owner/Op end date.	Not reported		
	Owner/operator name:	NO ACTIVE O/OP AS NOT GENERATING W	/ASTE	
	Owner/operator address:	Not reported		
	- · · · · · ·	Not reported		
	Owner/operator country:	Not reported		
	Owner/operator telephone:	Not reported		
	Legal status: Owner/Operator Type:	Private Operator		
	Owner/Op start date:	06/10/2003		
	Owner/Op end date:	Not reported		
	Liendlen Astivities Orecord			
	Handler Activities Summary:	asto: No		
	U.S. importer of hazardous w Mixed waste (haz. and radioa			
	Recycler of hazardous waste			
	Transporter of hazardous waste			
	Treater, storer or disposer of			
	Underground injection activity			
	On-site burner exemption:	No		
	Furnace exemption:	No		
	Used oil fuel burner:	No		
	Used oil processor:	No		
	User oil refiner:	No No		
	Used oil fuel marketer to burn	ier: No		

Historical Generators:					
Date form received by agency:03/03/1997					
Facility name:	PAINTERS SUPPLY AND EQUIPMENT CO				
Classification:	Conditionally Exempt Small Quantity Generator				
Hazardous Waste Summa	ary:				
Waste code:	D001				
Waste name:	IGNITABLE HAZARDOUS WASTES ARE THOSE WASTES WHICH HAVE A FLASHPOINT OF LESS THAN 140 DEGREES FAHRENHEIT AS DETERMINED BY A PENSKY-MARTENS CLOSED CUP FLASH POINT TESTER. ANOTHER METHOD OF DETERMINING THE FLASH POINT OF A WASTE IS TO REVIEW THE MATERIAL SAFETY DATA SHEET, WHICH CAN BE OBTAINED FROM THE MANUFACTURER OR DISTRIBUTOR OF THE MATERIAL. LACQUER THINNER IS AN EXAMPLE OF A COMMONLY USED SOLVENT WHICH WOULD BE CONSIDERED AS IGNITABLE HAZARDOUS WASTE.				
Violation Status:	No violations found				
FINDS:					
Registry ID:	110003700086				
Environmental Interest	/Information System				
RCR	AInfo is a national information system that supports the Resource				
Cons	servation and Recovery Act (RCRA) program through the tracking of				
ever	ts and activities related to facilities that generate, transport,				

29 NW 1/8-1/4 0.214 mi. 1130 ft.	MORNINGSIDE ANN ARBOR LL 305 W LIBERTY ST ANN ARBOR, MI 48103	_C RCRA-C	ESQG	1010564624 MIK784869687
Relative:	RCRA-CESQG:			
Lower	Date form received by agen	cy:04/06/2007		
	Facility name:	MORNINGSIDE ANN ARBOR LLC		
Actual:	Facility address:	305 W LIBERTY ST		
819 ft.		ANN ARBOR, MI 48103		
	EPA ID:	MIK784869687		
	Mailing address:	202 E WASHINGTON ST		
	_	ANN ARBOR, MI 48104		
	Contact:	RONALD MUCHA		
	Contact address:	305 W LIBERTY ST		
		ANN ARBOR, MI 48103		
	Contact country:			
	Contact telephone:	(734) 761-8449		
	Contact email:	Not reported		
	EPA Region:	05 Osa di Garanta Francisca Osa di Osa di ta Osa ang tan		
	Classification:	Conditionally Exempt Small Quantity Generator		
	Description:	Handler: generates 100 kg or less of hazardous waste per calenda	ar	

and treat, store, or dispose of hazardous waste. RCRAInfo allows RCRA

program staff to track the notification, permit, compliance, and

corrective action activities required under RCRA.

EDR ID Number Database(s) EPA ID Number

MORNINGSIDE ANN ARBOR LLC (Continued)

1010564624

month, and accumulates 1000 kg or less of hazardous waste at any time; or generates 1 kg or less of acutely hazardous waste per calendar month, and accumulates at any time: 1 kg or less of acutely hazardous waste; or 100 kg or less of any residue or contaminated soil, waste or other debris resulting from the cleanup of a spill, into or on any land or water, of acutely hazardous waste; or generates 100 kg or less of any residue or contaminated soil, waste or other debris resulting from the cleanup of a spill, into or on any land or water, of acutely hazardous waste; or other debris resulting from the cleanup of a spill, into or on any land or water, of acutely hazardous waste during any calendar month, and accumulates at any time: 1 kg or less of acutely hazardous waste; or 100 kg or less of any residue or contaminated soil, waste or other debris resulting from the cleanup of a spill, into or on any land or water, of acutely hazardous waste; or any residue or contaminated soil, waste or other debris resulting from the cleanup of a spill, into or on any land or water, of acutely hazardous waste; any time: 1 kg or less of acutely hazardous waste; or 100 kg or less of any residue or contaminated soil, waste or other debris resulting from the cleanup of a spill, into or on any land or water, of acutely hazardous waste

Owner/Operator Summary:	
Owner/operator name:	MORNINGSIDE ANN ARBOR LLC
Owner/operator address:	Not reported
	Not reported

Owner/operator country:	Not rep
Owner/operator telephone:	Not rep
Legal status:	Private
Owner/Operator Type:	Operato
Owner/Op start date:	12/01/2
Owner/Op end date:	Not rep
Owner/operator name:	MORNI

Not reported Not reported Not reported Private Operator 12/01/2004 Not reported MORNINGSIDE ANN ARBOR LLC Not reported

	Not reported
Owner/operator country:	Not reported
Owner/operator telephone:	Not reported
Legal status:	Private
Owner/Operator Type:	Owner
Owner/Op start date:	12/01/2004
Owner/Op end date:	Not reported

Handler Activities Summary:

Owner/operator address:

andier Activities Summary.	
U.S. importer of hazardous waste:	No
Mixed waste (haz. and radioactive):	No
Recycler of hazardous waste:	No
Transporter of hazardous waste:	No
Treater, storer or disposer of HW:	No
Underground injection activity:	No
On-site burner exemption:	No
Furnace exemption:	No
Used oil fuel burner:	No
Used oil processor:	No
User oil refiner:	No
Used oil fuel marketer to burner:	No
Used oil Specification marketer:	No
Used oil transfer facility:	No
Used oil transporter:	No

Hazardous Waste Summary:

D001

Waste code: Waste name:

IGNITABLE HAZARDOUS WASTES ARE THOSE WASTES WHICH HAVE A FLASHPOINT OF LESS THAN 140 DEGREES FAHRENHEIT AS DETERMINED BY A PENSKY-MARTENS

Map ID	
Direction	
Distance	
Elevation	Site

EDR ID Number Database(s) EPA ID Number

MORNINGSIDE ANN ARBOR LLC (Continued)

CLOSED CUP FLASH POINT TESTER. ANOTHER METHOD OF DETERMINING THE FLASH POINT OF A WASTE IS TO REVIEW THE MATERIAL SAFETY DATA SHEET, WHICH CAN BE OBTAINED FROM THE MANUFACTURER OR DISTRIBUTOR OF THE MATERIAL. LACQUER THINNER IS AN EXAMPLE OF A COMMONLY USED SOLVENT WHICH WOULD BE CONSIDERED AS IGNITABLE HAZARDOUS WASTE.

Violation Status:

No violations found

H30 NNW 1/8-1/4 0.215 mi. 1133 ft. Relative: Lower Actual: 827 ft.	INW 221 W LIBERTY ST /8-1/4 ANN ARBOR CITY, MI 48103 .215 mi.		BEA	S106521766 N/A
H31 NNW 1/8-1/4 0.215 mi. 1133 ft. Relative: Lower Actual: 827 ft.	Division Assigned: LIBERTY STREET 221 W LIBERTY ANN ARBOR, MI 999999 Site 3 of 4 in cluster H LUST: Facility ID: Source: Owner Name: Owner Address: Owner Address: Owner Contact: Owner Contact: Owner Phone: Country: District: Site Name: Latitude: Longitude: Date of Collection: Method of Collection: Method of Collection: Accuracy: Accuracy Value Unit: Horizontal Data: Point Line Area: Desc Category: Leak Number: Release Date: Substance Released:	Storage Tank Division 50005381 STATE OF MICHIGAN OWNER ADDRESS UNKNOWN Not Recorded Not Recorded, XX 99999 Not reported USA Jackson District Office Liberty Street 42.27939 -83.75013 Not reported Interpolation-Map 15 METERS NAD83 POINT Not reported C-0534-04 07/13/2004 Not reported	LUST	S108986888 N/A

Database(s)

	LIBERTY STREET (Continued)		
	Release Status: Oper		
	· · · · ·	reported	
H32 NNW 1/8-1/4 0.217 mi.	226 WEST LIBERTY 226 WEST LIBERTY ANN ARBOR, MI 48104	US BROWNFIELDS	1009806364 N/A
1147 ft.	Site 4 of 4 in cluster H		
Relative: Lower	US BROWNFIELDS: Recipient name:	Washtenaw County	
Actual: 827 ft.	Grant type: Property name: Property #: Parcel size: Property Description: Latitude: Longitude: HCM label: Map scale: Point of reference: Datum: ACRES property ID: Start date: Completed date: Acres cleaned up: Cleanup funding: Cleanup funding source: Assessment funding: Assessment funding: Redev. funding source: Redevelopment start date: Assessment funding entity: Cleanup funding entity: Current owner: Did owner change: Cleanup required: Video available: Institutional controls required: IC Category proprietary controls: IC cat. info. devices: IC cat. enforcement permit tools: IC cat. enforcement permit tools: IC cat. enforcement permit tools: IC in place date: IC in place: State/tribal program date: State/tribal NFA date: Air contaminated:	Assessment 226 WEST LIBERTY 09-09-29-224-002 0.2 Mainly an Auto Repair and Body Shop 42.2799 -83.75088 Not reported Not	
	Air contaminated: Air cleaned: Asbestos found:	Not reported Not reported Not reported	

Database(s)

EDR ID Number EPA ID Number

1009806364

226 WEST LIBERTY (Continued)

Asbestos cleaned:	Not reported
Controled substance found:	Not reported
Controled substance cleaned:	Not reported
Drinking water affected:	Not reported
Drinking water cleaned:	Not reported
Groundwater affected:	Not reported
Groundwater cleaned:	Not reported
Lead contaminant found:	Y
Lead cleaned up:	Not reported
No media affected:	Not reported
Unknown media affected:	Not reported
Other cleaned up:	Not reported
Other metals found: Other metals cleaned:	Not reported
	Not reported
Other contaminants found:	Not reported
Other contams found description:	•
PAHs found: PAHs cleaned up:	Not reported
PCBs found:	Not reported Not reported
PCBs cleaned up:	Not reported
Petro products found:	Not reported
Petro products round:	Not reported
Sediments found:	Not reported
Sediments cleaned:	Not reported
Soil affected:	Not reported
Soil cleaned up:	Not reported
Surface water cleaned:	Not reported
Unknown found:	Not reported
VOCs found:	Not reported
VOCs cleaned:	Not reported
Cleanup other description:	Not reported
Num. of cleanup and re-dev. jobs	
Past use greenspace acreage:	Not reported
Past use residential acreage:	Not reported
Past use commercial acreage:	0.2
Past use industrial acreage:	Not reported
Future use greenspace acreage:	Not reported
Future use residential acreage:	Not reported
Future use commercial acreage:	0.2
Future use industrial acreage:	Not reported
Greenspace acreage and type:	Not reported
Superfund Fed. landowner flag:	Not reported
Recipient name:	Washtenaw County
Grant type:	Assessment
Property name:	226 WEST LIBERTY
Property #:	09-09-29-224-002
Parcel size:	0.2
Property Description:	Mainly an Auto Repair and Body Shop
Latitude:	42.2799
Longitude:	-83.75088
HCM label:	Not reported
Map scale: Point of reference:	Not reported Not reported
Datum:	North American Datum of 1983
ACRES property ID:	37481
Start date:	Not reported

Not reported

96583901 Private

0

Ν

Yes

No

Yes

Not reported

Not reported Not reported

Not reported

Not reported

Not reported

Not reported

Not reported Not reported

Not reported

Not reported

Not reported

Not reported

Not reported

Not reported

Not reported Not reported

Not reported

Not reported

Not reported

Not reported

Not reported

Not reported

Υ

Ν

No

5525

Database(s)

EDR ID Number **EPA ID Number**

226 WEST LIBERTY (Continued)

Cleanup funding source:

Redev. funding source:

Accomplishment type:

Accomplishment count:

Ownership entity: Current owner:

Did owner change:

Cleanup required:

IC cat. info. devices:

IC cat. gov. controls:

State/tribal program date:

Controled substance found: Controled substance cleaned:

Drinking water affected:

Drinking water cleaned:

Groundwater affected:

Groundwater cleaned: Lead contaminant found:

Unknown media affected:

Other contaminants found:

Other contams found description: Not reported

Lead cleaned up: No media affected:

Other cleaned up:

PAHs found:

PCBs found:

PAHs cleaned up:

PCBs cleaned up:

Petro products found:

Petro products cleaned:

Other metals found:

Other metals cleaned:

State/tribal program ID:

State/tribal NFA date:

Air contaminated:

Asbestos found:

Asbestos cleaned:

IC in place date:

IC in place:

Air cleaned:

Video available:

Photo available:

Cooperative agreement #:

Institutional controls required:

IC Category proprietary controls:

IC cat. enforcement permit tools:

Assessment funding source: Redevelopment funding:

Redev. funding entity name:

Redevelopment start date:

Assessment funding entity: Cleanup funding entity:

Assessment funding:

Completed date:

Acres cleaned up:

Cleanup funding:

Grant type:

Private/Other Funding PMA Consultants, LLC Phase II Environmental Assessment Dr. Gui Ponce de Leon

Database(s)

EDR ID Number EPA ID Number

226 WEST LIBERTY (Continued)

Sediments found: Not reported Sediments cleaned: Not reported Soil affected: Not reported Not reported Soil cleaned up: Surface water cleaned: Not reported Unknown found: Not reported VOCs found: Not reported VOCs cleaned: Not reported Cleanup other description: Not reported Num. of cleanup and re-dev. jobs:Not reported Past use greenspace acreage: Not reported Past use residential acreage: Not reported Past use commercial acreage: 0.2 Past use industrial acreage: Not reported Future use greenspace acreage: Not reported Future use residential acreage: Not reported Future use commercial acreage: 0.2 Future use industrial acreage: Not reported Greenspace acreage and type: Not reported Superfund Fed. landowner flag: Not reported Recipient name: Washtenaw County Grant type: Assessment Property name: 226 WEST LIBERTY Property #: 09-09-29-224-002 Parcel size: 0.2 Property Description: Mainly an Auto Repair and Body Shop Latitude: 42.2799 Longitude: -83.75088 HCM label: Not reported Map scale: Not reported Point of reference: Not reported North American Datum of 1983 Datum: ACRES property ID: 37481 Start date: Not reported Completed date: Not reported Acres cleaned up: Not reported Cleanup funding: Not reported Cleanup funding source: Not reported Assessment funding: 1500 Assessment funding source: US EPA - Brownfields Assessment Cooperative Agreement Redevelopment funding: Not reported Redev. funding source: Not reported Not reported Redev. funding entity name: Redevelopment start date: Not reported Assessment funding entity: Not reported Cleanup funding entity: Not reported Grant type: Ρ Accomplishment type: Phase I Environmental Assessment Accomplishment count: 1 Cooperative agreement #: 96583901 Ownership entity: Private Dr. Gui Ponce de Leon Current owner: Did owner change: Ν Cleanup required: Yes Video available: No Photo available: Yes

Database(s)

EDR ID Number EPA ID Number

(,		
Institutional controls required:	Ν	
IC Category proprietary controls:	Not	reported
IC cat. info. devices:	Not	reported
IC cat. gov. controls:	Not	reported
IC cat. enforcement permit tools:	Not	reported
IC in place date:		reported
IC in place:	No	
State/tribal program date:	Not	reported
State/tribal program ID:	Not	reported
State/tribal NFA date:	Not	reported
Air contaminated:	Not	reported
Air cleaned:	Not	reported
Asbestos found:	Not	reported
Asbestos cleaned:		reported
Controled substance found:	Not	reported
Controled substance cleaned:	Not	reported
Drinking water affected:	Not	reported
Drinking water cleaned:	Not	reported
Groundwater affected:	Not	reported
Groundwater cleaned:	Not	reported
Lead contaminant found:	Y	
Lead cleaned up:		reported
No media affected:	Not	reported
Unknown media affected:	Not	reported
Other cleaned up:	Not	reported
Other metals found:	Not	reported
Other metals cleaned:	Not	reported
Other contaminants found:	Not	reported
Other contams found description:	Not	reported
PAHs found:	Not	reported
PAHs cleaned up:		reported
PCBs found:	Not	reported
PCBs cleaned up:	Not	reported
Petro products found:	Not	reported
Petro products cleaned:	Not	reported
Sediments found:	Not	reported
Sediments cleaned:		reported
Soil affected:		reported
Soil cleaned up:	Not	reported
Surface water cleaned:		reported
Unknown found:		reported
VOCs found:	Not	reported
VOCs cleaned:		reported
Cleanup other description:		reported
Num. of cleanup and re-dev. jobs:	Not	reported
Past use greenspace acreage:	Not	reported
Past use residential acreage:	Not	reported
Past use commercial acreage:	0.2	
Past use industrial acreage:		reported
Future use greenspace acreage:	Not	reported
Future use residential acreage:		reported
Future use commercial acreage:	0.2	
Future use industrial acreage:	Not	reported
Greenspace acreage and type:		reported
Superfund Fed. landowner flag:	Not	reported

Database(s)

33 SSE 1/8-1/4 0.223 mi. 1175 ft.	FINGERLE LUMBER CO 617 SOUTH FIFTH AVENUE ANN ARBOR CITY, MI 48104			AUL	S109846094 N/A
Relative: Lower	AUL: Status:	Recorded			
	Status: Site Name: Property: Land Use Restriction Type: Program Type: Program Support Assigned User: Program Support Assigned Date: Legal Description Of Property: Based On The Deq Ref #: MDEQ Reference Number: Property Or Description Restricted Area: Lead Division: File Name Of Hyperlinked Legal Doc: Mapped Polygons Area In Acres: Mapped Polygons Area In Square Miles: Date Data Entry Started: Date Data Entry Finished: Individual Or Staff Assoc With The Mappi Program Used To Map Restricted Featur Map Comments: Comment: Date Legal Paperwork Stamped/Filed/Re Commercial I Land Use Restriction: Commercial Ii Land Use Restriction: Commercial Ii Land Use Restriction: Commercial Ii Land Use Restriction: Industrial Land Use Restriction: Residential Land Use Restriction: Multiple Land-Use Restriction: Groundwater Consumption Restrictions: Site Specific Restrictions: Groundwater Consumption Restrictions: Special Well Construction Requirements: Special Building Restrictions: Excavation And Soil Movement Restrictio Soil Movement Requirements: There Is A Restriction On All Construction Monitoring Well Protected, No Tampering	Not reported Fingerle Lumber RC Part 213 Nicholas Ekel 1/6/2011 09:45: Migrated 11121304550 RC-RRD-213-04 Migrated STD U:\\KERMIT\111 1.260699999999 0.0019 3/18/2011 00:00 3/18/2011 00:00 3/18/2011 00:00 ing: es: gister Of Deeds: 0 0 0 0 0 0 0 1 1 1 0 0 0 0 0 0 0 0 0	52.313 I-550 121304550.PDF 39999 :00 :00 Nicholas Ekel ArcINFO 9.3 & IcoMAP 4.2 20110106 - LRUR is NOT mapped in mapped in KERMIT - Nick Ekel Request received on 7/16/2004 2/26/1997 00:00:00	KERMI	Γ - Nick Ekel 20110318 - LRUR is
	There Is An Exposure Barrier In Place: There Is A Health And Safety Plan: There Is A Permanent Marker On The Sit	e:	0 0 0		

EDR Historical Cleaners:

Name: Year:

Address:

ARMEN CLEANERS

630 S ASHLEY ST

2005

Relative: Lower

Actual:

823 ft.

MAP FINDINGS

Database(s)

G34 SSW 1/8-1/4 0.224 mi.	ARMEN CLEANERS 630 S ASHLEY ANN ARBOR, MI 48103		SHWS DRYCLEANERS BROWNFIELDS WDS	S108228925 N/A
1185 ft.	Site 2 of 4 in cluster G			
Relative: Lower	SHWS: Facility ID: 8100000			
Actual:	Facility Status: Interim Source: Not repo			
823 ft.	SAM Score: 48 SAM Score Date: 08/18/20 Township: 02S Range: 06E Section: 29 Quarter: SW Quarter: SE Pollutants: PCE			
	DRYCLEANERS:			
	Establishment#:	8100025		
	DCM #:	1		
	DCM Type:	Perc		
	Total lb:	35		
	Establishment#:	8100025		
	DCM #:	2		
	DCM Type:	Petro		
	Total lb:	95		
	BROWNFIELD:			
	Facility ID:	Not reported		
	Region:	1		
	Status:	Not reported		
	Properry Use:	Not reported		
	Use at Time of Listing: BEA:	Not reported No		
	Ernie Id Number:	81000005		
	WDS:			
	Site Id:	MID016708935		
	WMD Id:	394498		
	Site Specific Name:	ARMEN CLEANERS 630 S ASHLEY ST		
	Mailing Address: Mailing City/State/Zip:	48103		
	Mailing County:	WASHTENAW		
G35			EDR US Hist Cleaners	1015082974
SSW 1/8-1/4	630 S ASHLEY ST ANN ARBOR, MI 48103			N/A
0.224 mi. 1185 ft.	Site 3 of 4 in cluster G			

Database(s)

EDR ID Number EPA ID Number

	(Continued)		1015082974
	Name:	ARMEN CLEANERS	
	Year:	2006	
	Address:	630 S ASHLEY ST	
	Name:	ARMEN CLEANERS	
	Year:	2010	
	Address:	630 S ASHLEY ST	
	Name: Year:	ARMEN CLEANERS 2011	
	Address:	630 S ASHLEY ST	
	Name:	ARMEN CLEANERS	
	Year:	2012	
	Address:	630 S ASHLEY ST	
G36	ARMEN'S CLEANERS	CERC-NFRAP	1000206972
SSW	630 S ASHLEY	RCRA NonGen / NLR	MID016708935
1/8-1/4	ANN ARBOR, MI 48103	FINDS	
0.224 mi. 1185 ft.	Site 4 of 4 in cluster G	UST	
1105 11.	Sile 4 01 4 in cluster G		
Relative:	CERC-NFRAP:		
Lower	Site ID:	0502410	
• • •	Federal Facility:	Not a Federal Facility	
Actual: 823 ft.	NPL Status:	Not on the NPL	
	Non NPL Status: Program Priority:	NFRAP-Site does not qualify for the NPL based on existing information	
	Description:	Great Lakes	
	CERCLIS-NFRAP Asses	sment History:	
	Action:	SITE INSPECTION	
	Date Started:	11	
	Date Completed:	03/16/90	
	Priority Level:	NFRAP-Site does not qualify for the NPL based on existing information	
	Action:	ARCHIVE SITE	
	Date Started:	/ /	
	Date Completed:	03/16/90 Not reported	
	Priority Level:	Not reported	
	Action:	PRELIMINARY ASSESSMENT	
	Date Started:		
	Date Completed:	03/31/86	
	Priority Level:	Higher priority for further assessment	
	Action: Date Started:	DISCOVERY	
	Date Completed:	12/31/85	
	Priority Level:	Not reported	
	T HORKY LEVEL	Heropoleu	
	RCRA NonGen / NLR:		
	Date form received by	agency: 12/29/2011	
	Facility name:	ARMEN CLEANERS	
	Facility address:	630 S ASHLEY	

Database(s)

EDR ID Number EPA ID Number

1000206972

ARMEN'S CLEANERS (Continued) ANN ARBOR, MI 48103 EPA ID: MID016708935 630 S ASHLEY ST Mailing address: ANN ARBOR, MI 48103 Contact: FRED AMARSI Contact address: Not reported Not reported Not reported Contact country: Contact telephone: (313) 663-4131 Contact email: Not reported EPA Region: 05 Classification: Non-Generator Description: Handler: Non-Generators do not presently generate hazardous waste Owner/Operator Summary: NO ACTIVE O/OP AS NOT GENERATING WASTE Owner/operator name: Owner/operator address: Not reported Not reported Owner/operator country: Not reported Owner/operator telephone: Not reported Legal status: Private Owner/Operator Type: Owner Owner/Op start date: 05/02/2009 Owner/Op end date: Not reported Owner/operator name: NO ACTIVE O/OP AS NOT GENERATING WASTE Owner/operator address: Not reported Not reported Owner/operator country: Not reported Owner/operator telephone: Not reported Legal status: Private Owner/Operator Type: Operator Owner/Op start date: 05/02/2009 Owner/Op end date: Not reported

Handler Activities Summary:

U.S. importer of hazardous waste:	No
Mixed waste (haz. and radioactive):	No
Recycler of hazardous waste:	No
Transporter of hazardous waste:	No
Treater, storer or disposer of HW:	No
Underground injection activity:	No
On-site burner exemption:	No
Furnace exemption:	No
Used oil fuel burner:	No
Used oil processor:	No
User oil refiner:	No
Used oil fuel marketer to burner:	No
Used oil Specification marketer:	No
Used oil transfer facility:	No
Used oil transporter:	No

Historical Generators:

Date form received by agency: 10/03/1986Facility name:ARMEN CLEANERSClassification:Small Quantity Generator

Database(s)

EDR ID Number EPA ID Number

1000206972

ARMEN'S CLEANERS (Continued)

Hazardous Waste Summary:

Waste	code:
Waste	name:

D001 IGNITABLE HAZARDOUS WASTES ARE THOSE WASTES WHICH HAVE A FLASHPOINT OF LESS THAN 140 DEGREES FAHRENHEIT AS DETERMINED BY A PENSKY-MARTENS CLOSED CUP FLASH POINT TESTER. ANOTHER METHOD OF DETERMINING THE FLASH POINT OF A WASTE IS TO REVIEW THE MATERIAL SAFETY DATA SHEET, WHICH CAN BE OBTAINED FROM THE MANUFACTURER OR DISTRIBUTOR OF THE MATERIAL. LACQUER THINNER IS AN EXAMPLE OF A COMMONLY USED SOLVENT WHICH WOULD BE CONSIDERED AS IGNITABLE HAZARDOUS WASTE.

Violation Status:

Registry ID:

No violations found

FINDS:

110003586129

Environmental Interest/Information System

RCRAInfo is a national information system that supports the Resource Conservation and Recovery Act (RCRA) program through the tracking of events and activities related to facilities that generate, transport, and treat, store, or dispose of hazardous waste. RCRAInfo allows RCRA program staff to track the notification, permit, compliance, and corrective action activities required under RCRA.

CERCLIS (Comprehensive Environmental Response, Compensation, and Liability Information System) is the Superfund database that is used to support management in all phases of the Superfund program. The system contains information on all aspects of hazardous waste sites, including an inventory of sites, planned and actual site activities, and financial information.

UST:

Facility ID:	00012850
Facility Type:	ACTIVE
Latitude:	42.27358
Longitude:	-83.75020
Owner Name:	ARMEN CLEANERS INC
Owner Address:	630 S ASHLEY ST
Owner City,St,Zip:	ANN ARBOR, MI 48103-4908
Owner Country:	USA
Owner Contact:	Not reported
Owner Phone:	(734) 663-4131
Contact:	FRED AMARSI
Contact Phone:	(734) 663-4131
Date of Collection:	01/11/2001
Accuracy:	100
Accuracy Value Unit:	FEET
Horizontal Datum:	NAD83
Source:	STATE OF MICHIGAN
Point Line Area:	POINT
Desc Category:	Plant Entrance (Freight)
Method of Collection:	Address Matching-House Number
Tank ID:	1
Tank Status:	Temporarily out of Use
Capacity:	1000

Map ID		MAP FINDINGS		
Direction Distance Elevation	Site		Database(s)	EDR ID Number EPA ID Number
	ARMEN'S CLEANERS (Coi	ntinued)		1000206972
	Install Date: Product: Remove Date: Tank Release Detection Pipe Realease Detection Piping Material: Piping Type: Construction Material: Impressed Device:	Not reported Hazardous Substance Not reported n: Not reported		
l37 NW 1/8-1/4 0.234 mi.	J B'S AUTO SERVICE 325 WEST LIBERTY ST ANN ARBOR, MI 48103		UST	U004192816 N/A
1236 ft. Relative: Lower		IER ADDRESS UNKNOWN		
Actual: 817 ft.	Active Tanks: 3	eported		
I38 NW 1/8-1/4 0.234 mi.	325 W LIBERTY ST ANN ARBOR, MI 48103	EC	DR US Hist Auto Stat	1015426760 N/A
1236 ft.	Site 2 of 3 in cluster I			
Relative: Lower	EDR Historical Auto Statio Name:	J BS AUTO SERVICE		
Actual: 817 ft.	Year: Address:	1999 325 W LIBERTY ST		
	Name: Year: Address:	J BS AUTO SERVICE 2000 325 W LIBERTY ST		
	Name: Year: Address:	JBS AUTO SERVICE 2001 325 W LIBERTY ST		
	Name: Year: Address:	JBS AUTO SERVICE 2002 325 W LIBERTY ST		
	Name: Year: Address:	J BS AUTO SERVICE 2003 325 W LIBERTY ST		

Database(s)

I39 NW 1/8-1/4 0.237 mi. 1249 ft.	MODERN CAR WASH 318 W LIBERTY ST ANN ARBOR, MI 48103 Site 3 of 3 in cluster I		UST	U002303306 N/A
1245 11.				
Relative:	UST:			
Lower	Facility ID:	00016297		
Actual:	Facility Type: Latitude:	CLOSED 42.27948		
817 ft.	Longitude: Owner Name: Owner Address: Owner City,St,Zip: Owner Country: Owner Contact: Owner Phone: Contact: Contact Phone: Date of Collection: Accuracy: Accuracy: Horizontal Datum:	-83.75158 DONALD DEWHIRST 3496 DALEVIEW DR ANN ARBOR, MI 48105-9686 USA Not reported (313) 323-7994 DONALD DEWHIRST (734) 995-0117 01/11/2001 100 FEET NAD83		
	Source:	STATE OF MICHIGAN		
	Point Line Area:	POINT		
	Desc Category:	Plant Entrance (Freight)		
	Method of Collection:	Address Matching-House Number		
	Tank ID: Tank Status: Capacity: Install Date: Product: Remove Date: Tank Release Detection: Pipe Realease Detection Piping Material: Piping Type: Construction Material: Impressed Device: Tank ID:	1 Removed from Ground 1000 04/25/1966 Gasoline 11/13/1995 Not reported		
	Tank ID: Tank Status:	2 Removed from Ground		
	Capacity:	600		
	Install Date:	01/01/1966		
	Product:	Gasoline		
	Remove Date:	11/13/1995		
	Tank Release Detection:			
	Pipe Realease Detection			
	Piping Material:	Unknown		
	Piping Type:	Not reported		
	Construction Material:	Unknown		
	Impressed Device:	No		

Database(s)

40			4004705400
40 SE	UNIVERSITY OF MICHIGAN 330 PACKARD RD	RCRA-CESQG FINDS	1004725196 MIR000033894
1/8-1/4	ANN ARBOR, MI 48104		MII(000055054
0.238 mi.			
1257 ft.			
Relative:	RCRA-CESQG:		
Higher	Date form received by agency	:08/03/1998	
	Facility name:	UNIVERSITY OF MICHIGAN	
Actual: 860 ft.	Facility address:	330 PACKARD RD	
000 11.	EPA ID:	ANN ARBOR, MI 48104 MIR000033894	
	Mailing address:	1655 DEAN RD	
		ANN ARBOR, MI 48109	
	Contact:	TIMOTHY CULLEN	
	Contact address:	330 PACKARD RD	
	_	ANN ARBOR, MI 48104	
	Contact country:	US	
	Contact telephone: Contact email:	(734) 763-4568	
	EPA Region:	Not reported 05	
	Classification:	Conditionally Exempt Small Quantity Generator	
	Description:	Handler: generates 100 kg or less of hazardous waste per calendar	
		month, and accumulates 1000 kg or less of hazardous waste at any time;	
		or generates 1 kg or less of acutely hazardous waste per calendar	
		month, and accumulates at any time: 1 kg or less of acutely hazardous	
		waste; or 100 kg or less of any residue or contaminated soil, waste or other debris resulting from the cleanup of a spill, into or on any	
		land or water, of acutely hazardous waste; or generates 100 kg or less	
		of any residue or contaminated soil, waste or other debris resulting	
		from the cleanup of a spill, into or on any land or water, of acutely	
		hazardous waste during any calendar month, and accumulates at any	
		time: 1 kg or less of acutely hazardous waste; or 100 kg or less of	
		any residue or contaminated soil, waste or other debris resulting from the cleanup of a spill, into or on any land or water, of acutely	
		hazardous waste	
	Owner/Operator Summary:		
	Owner/operator name:	THE REGENTS OF THE UNIV OF MI	
	Owner/operator address:	Not reported	
	o <i>i i i i i</i>	Not reported	
	Owner/operator country: Owner/operator telephone:	Not reported	
	Legal status:	Not reported State	
	Owner/Operator Type:	Operator	
	Owner/Op start date:	01/01/1970	
	Owner/Op end date:	Not reported	
	Owner/operator name:	THE REGENTS OF THE UNIV OF MI	
	Owner/operator address:	Not reported	
		Not reported	
	Owner/operator country:	Not reported	
	Owner/operator telephone:	Not reported	
	Legal status: Owner/Operator Type:	State Owner	
	Owner/Op start date:	01/01/1970	
	Owner/Op end date:	Not reported	
	·		

Database(s)

EDR ID Number EPA ID Number

UNIVERSITY OF MICHIGAN (C	ntinued)	1004725196
Handler Activities Summary: U.S. importer of hazardous Mixed waste (haz. and radii Recycler of hazardous was Transporter of hazardous wa Treater, storer or disposer of Underground injection activ On-site burner exemption: Furnace exemption: Used oil fuel burner: Used oil fuel burner: Used oil processor: User oil refiner: Used oil fuel marketer to bu Used oil Specification mark Used oil transfer facility: Used oil transporter:	inctive): No : No ste: No HW: No /: No No No No No No No No No	
Historical Generators: Date form received by ager Facility name: Classification:	y: 01/01/1980 UNIVERSITY OF MICHIGAN Not a generator, verified	
Hazardous Waste Summary:		
Waste code:	D001	
Waste name:	IGNITABLE HAZARDOUS WASTES ARE THOSE W LESS THAN 140 DEGREES FAHRENHEIT AS DETE CLOSED CUP FLASH POINT TESTER. ANOTHER FLASH POINT OF A WASTE IS TO REVIEW THE M WHICH CAN BE OBTAINED FROM THE MANUFAC MATERIAL. LACQUER THINNER IS AN EXAMPLE WHICH WOULD BE CONSIDERED AS IGNITABLE I	ERMINED BY A PENSKY-MARTENS METHOD OF DETERMINING THE ATERIAL SAFETY DATA SHEET, TURER OR DISTRIBUTOR OF THE OF A COMMONLY USED SOLVENT
Violation Status:	No violations found	
FINDS:		
Registry ID:	110003706981	
Conserva events and treat	nation System is a national information system that supports the Reso on and Recovery Act (RCRA) program through the trac activities related to facilities that generate, transport, store, or dispose of hazardous waste. RCRAInfo allows aff to track the notification, permit, compliance, and	king of

corrective action activities required under RCRA.

Database(s)

EDR ID Number EPA ID Number

41 NE 1/8-1/4 0.239 mi. 1262 ft.	SEVA INC 314 E LIBERTY ST ANN ARBOR, MI 48104	RCRA-CESQG	1014924971 MIK593761067
Relative: Higher Actual: 855 ft.	RCRA-CESQG: Date form received by agence Facility name: Facility address: EPA ID: Contact: Contact address: Contact country: Contact telephone: Contact telephone: Contact email: EPA Region: Classification: Description:	y: 05/12/2011 SEVA INC 314 E LIBERTY ST ANN ARBOR, MI 48104 MIK593761067 AIKIA LAHTA Not reported Not reported Not reported (734) 662-2285 SEVAREST@AOL.COM 05 Conditionally Exempt Small Quantity Generator Handler: generates 100 kg or less of hazardous waste per calendar month, and accumulates 1000 kg or less of hazardous waste per calendar month, and accumulates 1000 kg or less of hazardous waste per calendar month, and accumulates at any time: 1 kg or less of acutely hazardous waste; or 100 kg or less of any residue or contaminated soil, waste or other debris resulting from the cleanup of a spill, into or on any land or water, of acutely hazardous waste; or generates 100 kg or less of any residue or contaminated soil, waste or other debris resulting from the cleanup of a spill, into or on any land or water, of acutely hazardous waste during any calendar month, and accumulates at any time: 1 kg or less of acutely hazardous waste; or 100 kg or less of any residue or contaminated soil, waste or other debris resulting from the cleanup of a spill, into or on any land or water, of acutely hazardous waste during any calendar month, and accumulates at any time: 1 kg or less of acutely hazardous waste; or 100 kg or less of any residue or contaminated soil, waste or other debris resulting from the cleanup of a spill, into or on any land or water, of acutely hazardous waste	
	Owner/Operator Summary: Owner/operator name: Owner/operator address: Owner/operator country: Owner/operator telephone: Legal status: Owner/Operator Type: Owner/Op start date: Owner/Op end date: Owner/operator name: Owner/operator name: Owner/operator address: Owner/operator country: Owner/operator telephone: Legal status: Owner/Operator Type: Owner/Op start date: Owner/Op start date: Owner/Op end date:	MAREN JACKSON Not reported Not reported Not reported Private Owner 04/01/2011 Not reported MAREN JACKSON Not reported Not reported Not reported Not reported Not reported Private Operator 04/01/2011 Not reported	

U.S. importer of hazardous waste: No

Database(s)

EDR ID Number **EPA ID Number**

1009828827

N/A

SEVA INC (Continued)

Mixed waste (haz. and radioactive):	No
Recycler of hazardous waste:	No
Transporter of hazardous waste:	No
Treater, storer or disposer of HW:	No
Underground injection activity:	No
On-site burner exemption:	No
Furnace exemption:	No
Used oil fuel burner:	No
Used oil processor:	No
User oil refiner:	No
Used oil fuel marketer to burner:	No
Used oil Specification marketer:	No
Used oil transfer facility:	No
Used oil transporter:	No

Hazardous Waste Summary:

Waste code: Waste name:

D001

IGNITABLE HAZARDOUS WASTES ARE THOSE WASTES WHICH HAVE A FLASHPOINT OF LESS THAN 140 DEGREES FAHRENHEIT AS DETERMINED BY A PENSKY-MARTENS CLOSED CUP FLASH POINT TESTER. ANOTHER METHOD OF DETERMINING THE FLASH POINT OF A WASTE IS TO REVIEW THE MATERIAL SAFETY DATA SHEET, WHICH CAN BE OBTAINED FROM THE MANUFACTURER OR DISTRIBUTOR OF THE MATERIAL. LACQUER THINNER IS AN EXAMPLE OF A COMMONLY USED SOLVENT WHICH WOULD BE CONSIDERED AS IGNITABLE HAZARDOUS WASTE.

US BROWNFIELDS

Violation Status:

Recipient name:

Property name:

Grant type:

Property #:

Parcel size:

Latitude:

Longitude:

HCM label:

Map scale:

Start date:

Completed date:

Datum:

No violations found

J42 200 SOUTH ASHLEY STREET NNW **200 SOUTH ASHLEY STREET** 1/4-1/2 ANN ARBOR, MI 48104

0.268 mi. 1417 ft. Site 1 of 3 in cluster J

US BROWNFIELDS: Relative:

Lower Actual:

833 ft.

Washtenaw County Assessment 200 SOUTH ASHLEY STREET 09-09-29-146-006 0.1 Property Description: Main use as a gasoline station and car rental business 42.28064 -83.74931 Address Matching-House Number 1:24,000 Center of a Facility or Station Point of reference: North American Datum of 1983 ACRES property ID: 21901 Not reported Not reported Not reported Acres cleaned up: Cleanup funding: Not reported Cleanup funding source: Not reported Assessment funding: 1500 Assessment funding source: US EPA - Brownfields Assessment Cooperative Agreement Redevelopment fundina: Not reported Redev. funding source: Not reported Redev. funding entity name: Not reported Redevelopment start date: Not reported

Database(s)

EDR ID Number EPA ID Number

200 SOUTH ASHLEY STREET (Continued)

Assessment funding entity: EPA Cleanup funding entity: Not reported Grant type: Ρ Accomplishment type: Phase I Environmental Assessment Accomplishment count: 1 96583901 Cooperative agreement #: Ownership entity: Private Current owner: Gui Ponce de Leon Did owner change: Ν Cleanup required: Yes Video available: No Photo available: Yes Institutional controls required: U IC Category proprietary controls: Not reported IC cat. info. devices: Not reported IC cat. gov. controls: Not reported IC cat. enforcement permit tools: Not reported IC in place date: Not reported IC in place: Unknown State/tribal program date: Not reported State/tribal program ID: Not reported State/tribal NFA date: Not reported Not reported Air contaminated: Air cleaned: Not reported Asbestos found: Not reported Not reported Asbestos cleaned: Controled substance found: Not reported Controled substance cleaned: Not reported Drinking water affected: Not reported Not reported Drinking water cleaned: Groundwater affected: Not reported Groundwater cleaned: Not reported Lead contaminant found: Not reported Lead cleaned up: Not reported Not reported No media affected: Not reported Unknown media affected: Not reported Other cleaned up: Other metals found: Not reported Other metals cleaned: Not reported Other contaminants found: Not reported Other contams found description: Not reported Not reported PAHs found: PAHs cleaned up: Not reported PCBs found: Not reported PCBs cleaned up: Not reported Petro products found: Υ Petro products cleaned: Υ Sediments found: Not reported Sediments cleaned: Not reported Soil affected: Y Soil cleaned up: Υ Surface water cleaned: Not reported Not reported Unknown found: VOCs found: Not reported VOCs cleaned: Not reported Cleanup other description: Not reported Num. of cleanup and re-dev. jobs: Not reported

Map ID Direction Distance Elevation Site MAP FINDINGS

Database(s)

EDR ID Number EPA ID Number

200 SOUTH ASHLEY STREET (Continued)

Past use greenspace acreage: Not reported Not reported Past use residential acreage: Past use commercial acreage: 0.1 Past use industrial acreage: Not reported Future use greenspace acreage: Not reported Future use residential acreage: Not reported Future use commercial acreage: Not reported Future use industrial acreage: Not reported Greenspace acreage and type: Not reported Superfund Fed. landowner flag: Not reported Washtenaw County Recipient name: Grant type: Assessment Property name: 200 SOUTH ASHLEY STREET Property #: 09-09-29-146-006 Parcel size: 0.1 Property Description: Main use as a gasoline station and car rental business Latitude: 42.28064 Longitude: -83.74931 Address Matching-House Number HCM label: Map scale: 1:24,000 Point of reference: Center of a Facility or Station North American Datum of 1983 Datum: ACRES property ID: 21901 Start date: Not reported Completed date: Not reported Acres cleaned up: Not reported Cleanup funding: Not reported Cleanup funding source: Not reported Assessment funding: 5650 US EPA - Brownfields Assessment Cooperative Agreement Assessment funding source: Not reported Redevelopment funding: Redev. funding source: Not reported Redev. funding entity name: Not reported Redevelopment start date: Not reported Assessment funding entity: EPA Cleanup funding entity: Not reported Grant type: Ρ Accomplishment type: Phase II Environmental Assessment Accomplishment count: 0 Cooperative agreement #: 96583901 Ownership entity: Private Current owner: Gui Ponce de Leon Did owner change: Ν Cleanup required: Yes Video available: No Photo available: Yes Institutional controls required: U IC Category proprietary controls: Not reported IC cat. info. devices: Not reported IC cat. gov. controls: Not reported IC cat. enforcement permit tools: Not reported IC in place date: Not reported IC in place: Unknown State/tribal program date: Not reported State/tribal program ID: Not reported State/tribal NFA date: Not reported

Database(s)

EDR ID Number EPA ID Number

200 SOUTH ASHLEY STREET (Continued)

Air contaminated:	Not reported
Air cleaned:	Not reported
Asbestos found:	Not reported
Asbestos cleaned:	Not reported
Controled substance found:	Not reported
Controled substance round:	Not reported
Drinking water affected:	Not reported
Drinking water cleaned:	Not reported
Groundwater affected:	Not reported
Groundwater cleaned:	
Lead contaminant found:	Not reported
	Not reported
Lead cleaned up:	Not reported
No media affected:	Not reported
Unknown media affected:	Not reported
Other cleaned up:	Not reported
Other metals found:	Not reported
Other metals cleaned:	Not reported
Other contaminants found:	Not reported
Other contams found description:	
PAHs found:	Not reported
PAHs cleaned up:	Not reported
PCBs found:	Not reported
PCBs cleaned up:	Not reported
Petro products found:	Y
Petro products cleaned:	Y
Sediments found:	Not reported
Sediments cleaned:	Not reported
Soil affected:	Y
Soil cleaned up:	Y
Surface water cleaned:	Not reported
Unknown found:	Not reported
VOCs found:	Not reported
VOCs cleaned:	Not reported
Cleanup other description:	Not reported
Num. of cleanup and re-dev. jobs	:Not reported
Past use greenspace acreage:	Not reported
Past use residential acreage:	Not reported
Past use commercial acreage:	0.1
Past use industrial acreage:	Not reported
Future use greenspace acreage:	Not reported
Future use residential acreage:	Not reported
Future use commercial acreage:	Not reported
Future use industrial acreage:	Not reported
Greenspace acreage and type:	Not reported
Superfund Fed. landowner flag:	Not reported
capenana i ca. landownor hay.	. tor reported

J43BUDGET RENT A CARNNW200 S ASHLEY ST1/4-1/2ANN ARBOR, MI 481040.268 mi....1417 ft.Site 2 of 3 in cluster JRelative:LUST:LUST:LowerFacility ID:

Lower	Facility ID:	00037272
	Source:	STATE OF MICHIGAN
Actual:	Owner Name:	Budget Rent A Car System Inc
833 ft.	Owner Address:	4225 Naperville Rd
	Owner City,St,Zip:	Lisle, IL 60532

LUST U001148628 UST N/A

Database(s)

EDR ID Number EPA ID Number

BUDGET RENT A CAR (Continued)

Owner Contact: Not reported (630) 955-7203 Owner Phone: USA Country: District: Jackson District Office Site Name: Budget Rent-a-car 42.28033 Latitude: Longitude: -83.75003 Date of Collection: 01/11/2001 Method of Collection: Address Matching-House Number Accuracy: 100 Accuracy Value Unit: FEET Horizontal Data: NAD83 Point Line Area: POINT Desc Category: Plant Entrance (Freight) Leak Number: C-0508-93 04/28/1993 Release Date: Substance Released: Gasoline **Release Status:** Closed 08/05/1993 Release Closed Date: UST: Facility ID: 00037272 Facility Type: CLOSED Latitude: 42.28033 Longitude: -83.75003 Owner Name: BUDGET RENT A CAR SYSTEM INC Owner Address: 4225 NAPERVILLE RD Owner City, St, Zip: LISLE, IL 60532 **Owner Country:** USA Not reported **Owner Contact:** Owner Phone: (630) 955-7203 Contact: DAVID MCDONALD Contact Phone: (734) 941-8198 01/11/2001 Date of Collection: Accuracy: 100 Accuracy Value Unit: FEET Horizontal Datum: NAD83 Source: STATE OF MICHIGAN Point Line Area: POINT Desc Category: Plant Entrance (Freight) Method of Collection: Address Matching-House Number Tank ID: Tank Status: **Removed from Ground** Capacity: 6000 Install Date: 04/01/1988 Product: Gasoline,8 04/28/1993 Remove Date: Tank Release Detection: Not reported Pipe Realease Detection: Not reported Piping Material: Galvanized Steel Piping Type: Pressure Construction Material: Double Walled, Fiberglass Reinforced plastic Impressed Device: No

U001148628

Database(s)

J44 NNW 1/4-1/2	BUDGET RENT A CAR 200 S ASHLEY ST ANN ARBOR, MI 48104		BEA WDS	S108414364 N/A
0.268 mi.				
1417 ft.	Site 3 of 3 in cluster J			
Relative: Lower Actual: 833 ft.	BEA: Secondary Address: BEA Number: District: Date Received: Submitter Name: Petition Determination: Petition Disclosure: Category: Determination 20107A: Reviewer: Division Assigned:	1 No Hazardous Substance(s)		
	WDS:			
	Site Id: WMD Id: Site Specific Name: Mailing Address: Mailing City/State/Zip: Mailing County:	MIG000019366 453592 BUDGET RENT A CAR 200 S ASHLEY ST 48104 WASHTENAW		
45 NNW 1/4-1/2 0.285 mi. 1506 ft.	ANN ARBOR IMPLEMENT (210 S 1ST ST ANN ARBOR, MI 48104	20	LUST UST WDS	U000715216 N/A
Relative:	LUST:	00025555		
Lower	Facility ID: Source:	00035555 STATE OF MICHIGAN		
Actual: 821 ft.	Owner Name: Owner Address: Owner City,St,Zip: Owner Contact: Owner Phone: Country: District: Site Name: Latitude: Longitude: Date of Collection: Method of Collection: Accuracy: Accuracy Value Unit: Horizontal Data: Point Line Area: Desc Category: Leak Number: Release Date: Substance Released: Release Status: Release Closed Date:	Ann Arbor Implement Co 3614 Windwheel Pt Pinckney, MI 48169-8437 Not reported (734) 663-2495 USA Jackson District Office Ann Arbor Implement 42.28031 -83.75120 01/11/2001 Address Matching-House Number 100 FEET NAD83 POINT Plant Entrance (Freight) C-0744-93 06/11/1993 Gasoline Closed 10/06/1993		

Database(s)

EDR ID Number **EPA ID Number**

ANN ARBOR IMPLEMENT CO (Continued)

UST:

SI:	
Facility ID:	00035555
Facility Type:	CLOSED
Latitude:	42.28031
Longitude:	-83.75120
Owner Name:	ANN ARBOR IMPLEMENT CO
Owner Address:	3614 WINDWHEEL PT
Owner City,St,Zip:	PINCKNEY, MI 48169-8437
Owner Country:	USA
Owner Contact:	Not reported
Owner Phone:	(734) 663-2495
Contact:	PAUL E. LOHR
Contact Phone:	(734) 663-2495
Date of Collection:	01/11/2001
Accuracy:	100
Accuracy Value Unit:	FEET
Horizontal Datum:	NAD83
Source:	STATE OF MICHIGAN
Point Line Area:	POINT
Desc Category:	Plant Entrance (Freight)
Method of Collection:	Address Matching-House Number
Tank ID:	1
Tank Status:	Removed from Ground
Capacity:	1000
Install Date:	01/01/1976
Product:	Gasoline
Remove Date:	06/11/1993
Tank Release Detection:	Not reported
Pipe Realease Detection:	Not reported
Piping Material:	Galvanized Steel
Piping Type:	Suction: Valve at Tank
Construction Material:	Asphalt Coated or Bare Steel
Impressed Device:	No

WDS:

Site Id:	MIG000040501
WMD Id:	417046
Site Specific Name:	ANN ARBOR IMPLEMENT
Mailing Address:	210 S 1ST ST
Mailing City/State/Zip:	48104
Mailing County:	WASHTENAW

46 South

1584 ft.

40	
South	127 ADAMS AVE
1/4-1/2	ANN ARBOR CITY, MI
0.300 mi.	

BEA: Relative: Secondary Address: Not reported Lower BEA Number: 752 Actual: District: Jackson 827 ft. Date Received: 06/28/2006 **Global Ventures LLC** Submitter Name: Petition Determination: No Request Petition Disclosure: 0

BEA S108084204 N/A

U000715216

Map ID		MAP FINDINGS		
Direction Distance Elevation	Site		Database(s)	EDR ID Number EPA ID Number
	(Continued) Category: Determination 20107A: Reviewer: Division Assigned:	No Hazardous Substance(s) No Request katkov Environmental Response Division		S108084204
K47 NNW 1/4-1/2 0.314 mi. 1659 ft.	396-424 W. WASHINGTON/A 396-424 W. WASHINGTON S ANN ARBOR, MI 48103 Site 1 of 2 in cluster K		SHWS	S110126804 N/A
Relative: Lower	SHWS: Facility ID: 81000 Facility Status: Evalu)555 ation conducted		
Actual: 812 ft.	Source:Not reSAM Score:36SAM Score Date:05/31Township:02SRange:06ESection:29Quarter:Not reQuarter/Quarter:Not re	eported /2005 eported		
K48 NW 1/4-1/2 0.323 mi.	PARKS & RECREATION BL 415 W WASHINGTON ST ANN ARBOR, MI 48103	DG	LUST UST	U000266403 N/A
1704 ft.	Site 2 of 2 in cluster K			
Relative: Lower	LUST: Facility ID:	00008428		
	Source:	STATE OF MICHIGAN		
Actual: 809 ft.	Owner Name: Owner Address:	City of Ann Arbor PO Box 8647 100 N Fifth Ave		
	Owner City,St,Zip:	Ann Arbor, MI 48107		
	Owner Contact: Owner Phone:	Not reported (734) 794-6000		
	Country:	USA		
	District: Site Name:	Jackson District Office Parks & Recreation Bldg		
	Latitude:	42.28043		
	Longitude: Date of Collection:	-83.75225 01/11/2001		
	Method of Collection:	Address Matching-House Number		
	Accuracy:	100		
	Accuracy Value Unit: Horizontal Data:	FEET NAD83		
	Point Line Area: Desc Category:	POINT Plant Entrance (Freight)		
	Leak Number:	C-0371-92		
	Release Date: Substance Released:	03/06/1992 Gasoline		
	Release Status:	Open		
	Release Closed Date:	Not reported		

Database(s)

EDR ID Number EPA ID Number

PARKS & RECREATION BLDG (Continued)

ARKS & RECREATION BLD	G (Continued)
Leak Number:	C-0549-89
Release Date:	09/19/1989
Substance Released:	Not reported
Release Status:	Open
Release Closed Date:	Not reported
Leak Number:	C-1222-89
Release Date:	
	12/20/1989
Substance Released:	Not reported
Release Status:	Open
Release Closed Date:	Not reported
UST:	
Facility ID:	00008428
Facility Type:	CLOSED
Latitude:	42.28043
Longitude:	-83.75225
Owner Name:	CITY OF ANN ARBOR
Owner Address:	PO BOX 8647 100 N FIFTH AVE
Owner City,St,Zip:	ANN ARBOR, MI 48107
Owner Country:	USA
Owner Contact:	Not reported
Owner Phone:	(734) 794-6000
Contact:	DANIEL J. CULLEN
Contact Phone:	(734) 994-6696
Date of Collection:	01/11/2001
Accuracy:	100
Accuracy Value Unit:	FEET
Horizontal Datum:	NAD83
Source:	STATE OF MICHIGAN
Point Line Area:	POINT
Desc Category:	Plant Entrance (Freight)
Method of Collection:	Address Matching-House Number
Tank ID:	1
Tank Status:	Removed from Ground
Capacity:	6000
Install Date:	04/02/1982
Product:	Gasoline
Remove Date:	02/19/1993
Tank Release Detection:	
Pipe Realease Detection	•
Piping Material:	Bare Steel, Galvanized Steel
Piping Type:	Suction: No Valve At Tank
Construction Material:	Asphalt Coated or Bare Steel
Impressed Device:	No
Tank ID:	2
Tank Status:	∠ Removed from Ground
Capacity:	6000
Install Date:	04/02/1982
Product:	Gasoline
Remove Date:	02/19/1993
Tank Release Detection:	
	-
Pipe Realease Detection Piping Material:	Galvanized Steel
Piping Material. Piping Type:	Suction: No Valve At Tank
י יאיי איזעי איזעי.	Contraine and At Talk

U000266403

Database(s)

EDR ID Number **EPA ID Number**

Construction Material: Asphalt Coated or Bare Steel Impressed Device: No

Tank ID: 3 Tank Status: **Removed from Ground** 1000 Capacity: Install Date: 04/02/1982 Product: Diesel Remove Date: 12/19/1989 Tank Release Detection: Not reported Pipe Realease Detection: Not reported Piping Material: Galvanized Steel Piping Type: Not reported Construction Material: Asphalt Coated or Bare Steel Impressed Device: No

Not reported

L49 **U OF M ARGUS BUILDING** WNW **400 FOURTH ST** 1/4-1/2 ANN ARBOR, MI 48103 0.328 mi.

1731 ft. Site 1 of 2 in cluster L

Pollutants:

SHWS:

Relative:

Facility ID: Lower Facility Status: Actual: Source: 824 ft. SAM Score: Township: Range: Section: Quarter:

81000105 See Leaking Underground Storage Tank Site Database Not reported 37 SAM Score Date: 11/01/2006 02S 06E 29 Not reported Quarter/Quarter: Not reported

L50 WNW 1/4-1/2 0.328 mi. 1731 ft.	U OF M ARGUS BLDG 400 4TH ST ANN ARBOR, MI 48103 Site 2 of 2 in cluster L		LUST	S100427038 N/A
Relative: Lower Actual: 824 ft.	LUST: Facility ID: Source: Owner Name: Owner Address: Owner City,St,Zip: Owner Contact: Owner Phone: Country: District: Site Name: Latitude: Longitude: Date of Collection:	50000735 STATE OF MICHIGAN Nrt Owner Unknown Unknown, MI 99999 Not reported Not reported USA Jackson District Office U Of M Argus Bldg. 42.27787 -83.75504 01/11/2001		

U000266403

SHWS S109029760 N/A

Database(s)

EDR ID Number EPA ID Number

U OF M ARGUS BLDG (Continued)

Method of Collection:	Address Matching-House Number
Accuracy:	100
Accuracy Value Unit:	FEET
Horizontal Data:	NAD83
Point Line Area:	POINT
Desc Category:	Plant Entrance (Freight)
Leak Number:	C-0290-90
Release Date:	02/14/1990

Leak Number:	C-0290-90
Release Date:	02/14/1990
Substance Released:	Not reported
Release Status:	Open
Release Closed Date:	Not reported

51 CAMPUS AUTO

202 S DIVISION ST
ANN ARBOR, MI 48104

Contact: Contact Phone:

Relative: Higher Actual: 864 ft.	LUST: Facility ID: Source: Owner Name: Owner Address: Owner City,St,Zip: Owner Contact: Owner Phone: Country: District: Site Name: Latitude: Longitude: Date of Collection: Method of Collection:	00038007 STATE OF MICHIGAN John P & Nancy W Donwes 202 S Division St Ann Arbor, MI 48104-2202 Not reported (734) 761-3768 USA Jackson District Office Campus Auto Rental 42.28018 -83.74428 01/11/2001 Address Matching-House Number
	Accuracy: Accuracy Value Unit: Horizontal Data:	100 FEET NAD83
	Point Line Area: Desc Category:	POINT Plant Entrance (Freight)
	Leak Number: Release Date: Substance Released: Release Status: Release Closed Date:	C-1075-94 09/22/1994 Gasoline Closed 02/27/1995
	UST: Facility ID: Facility Type: Latitude: Longitude: Owner Name: Owner Address: Owner City,St,Zip: Owner Country: Owner Contact: Owner Phone:	00038007 CLOSED 42.28018 -83.74428 JOHN P & NANCY W DONWES 202 S DIVISION ST ANN ARBOR, MI 48104-2202 USA Not reported (734) 761-3768

NANCY W DOWNES

(734) 761-3768

S100427038

LUST U002303282 UST N/A BEA

Database(s)

EDR ID Number EPA ID Number

CAMPUS AUTO (Continued)

Date of Collection:	01/11/2001
Accuracy:	100
Accuracy Value Unit:	FEET
Horizontal Datum:	NAD83
Source:	STATE OF MICHIGAN
Point Line Area:	POINT
Desc Category:	Plant Entrance (Freight)
Method of Collection:	Address Matching-House Number
Tank ID: Tank Status: Capacity: Install Date: Product: Remove Date: Tank Release Detection Pipe Realease Detection Piping Material: Piping Type: Construction Material: Impressed Device:	
BEA: Secondary Address: BEA Number: District: Date Received: Submitter Name: Petition Determination: Petition Determination: Petition Disclosure: Category: Determination 20107A: Reviewer: Division Assigned:	Not reported 6 Jackson 10/09/1995 Great Lakes Bancorp Affirmed 1 No Hazardous Substance(s) Pending temppm Environmental Response Division
Secondary Address:	Not reported
BEA Number:	611
District:	Jackson
Date Received:	03/17/2005
Submitter Name:	McKinley Financial Center LLC
Petition Determination:	No Request
Petition Disclosure:	0
Category:	No Hazardous Substance(s)
Determination 20107A:	No Request
Reviewer:	massonp
Division Assigned:	Environmental Response Division
Secondary Address:	Not reported
BEA Number:	612
District:	Jackson
Date Received:	03/17/2005
Submitter Name:	Division Street Parking LLC
Petition Determination:	No Request
Petition Disclosure:	0
Category:	No Hazardous Substance(s)
Determination 20107A:	No Request
Reviewer:	massonp

U002303282

Database(s)

EDR ID Number EPA ID Number

U002303282

CAMPUS AUTO (Continued)

Division Assigned:

Environmental Response Division

M52 COMERICA BANK

NNE 1/4-1/2 0.346 mi.	300 E HURON ST ANN ARBOR, MI 48226	
1825 ft.	Site 1 of 4 in cluster M	
Relative:	LUST:	00005700
Higher	Facility ID: Source:	00035726 STATE OF MICHIGAN
Actual:	Owner Name:	Comerica Inc
848 ft.	Owner Address:	211 W FORT ST
	Owner City,St,Zip:	DETROIT, MI 48226
	Owner Contact: Owner Phone:	Not reported
	Country:	(313) 788-5697 USA
	District:	Jackson District Office
	Site Name:	Comerica Bank Property
	Latitude:	42.28118
	Longitude:	-83.74563
	Date of Collection:	01/11/2001
	Method of Collection:	Address Matching-House Number
	Accuracy:	100
	Accuracy Value Unit:	FEET
	Horizontal Data: Point Line Area:	NAD83 POINT
	Desc Category:	Plant Entrance (Freight)
	2000 Calego.y.	
	Leak Number:	C-0439-85
	Release Date:	10/08/1991
	Substance Released:	Not reported
	Release Status:	Closed
	Release Closed Date:	03/24/1993
	UST:	
	Facility ID:	00035726
	Facility Type: Latitude:	CLOSED 42.28118
	Longitude:	-83.74563
	Owner Name:	COMERICA INC
	Owner Address:	211 W FORT ST
	Owner City,St,Zip:	DETROIT, MI 48226
	Owner Country:	USA
	Owner Contact:	Not reported
	Owner Phone:	(313) 788-5697

LUST U000715355

UST N/A

Database(s)

EDR ID Number EPA ID Number

COMERICA BANK (Continued)

Contact:	ROBERT L. EDER
Contact Phone:	(517) 788-5697
Date of Collection:	01/11/2001
Accuracy:	100
Accuracy Value Unit:	FEET
Horizontal Datum:	NAD83
Source:	STATE OF MICHIGAN
Point Line Area:	POINT
	STATE OF MICHIGAN
Desc Category:	Plant Entrance (Freight)
Method of Collection:	Address Matching-House Number

Tank ID:	1
Tank Status:	Removed from Ground
Capacity:	1000
Install Date:	01/01/1974
Product:	Gasoline
Remove Date:	09/24/1991
Tank Release Detection:	Not reported
Pipe Realease Detection	Not reported
Piping Material:	Galvanized Steel
Piping Type:	Suction: No Valve At Tank
Construction Material:	Asphalt Coated or Bare Steel
Impressed Device:	No

Tank ID:	2
Tank Status:	Removed from Ground
Capacity:	1000
Install Date:	01/01/1974
Product:	Gasoline
Remove Date:	09/24/1991
Tank Release Detection:	Not reported
Pipe Realease Detection	: Not reported
Piping Material:	Galvanized Steel
Piping Type:	Not reported
Construction Material:	Asphalt Coated or Bare Steel
Impressed Device:	No

Tank ID:	3
Tank Status:	Removed from Ground
Capacity:	3000
Install Date:	01/01/1974
Product:	Gasoline
Remove Date:	09/24/1991
Tank Release Detection:	Not reported
Pipe Realease Detection	: Not reported
Piping Material:	Galvanized Steel
Piping Type:	Not reported
Construction Material:	Asphalt Coated or Bare Steel
Impressed Device:	No

Tank ID:	4
Tank Status:	Removed from Ground
Capacity:	1000
Install Date:	Not reported

U000715355

MAP FINDINGS

Database(s)

EDR ID Number EPA ID Number

U000715355

	Remove Date:	10/10/1991	
	Tank Release Detection	•	
	Pipe Realease Detection	•	
	Piping Material:	Bare Steel	
	Piping Type:	Suction: No Valve At Tank	
	Construction Material:	Asphalt Coated or Bare Steel	
	Impressed Device:	No	
	Tank ID:	5	
	Tank Status:	Removed from Ground	
	Capacity:	1000	
	Install Date:	Not reported	
	Product:	Used Oil	
	Remove Date:	10/10/1991	
	Tank Release Detection		
	Pipe Realease Detection	•	
	Piping Material:	Bare Steel	
	Piping Type:	Suction: No Valve At Tank	
	Construction Material:	Asphalt Coated or Bare Steel	
	Impressed Device:	No	
M53	CITY OF ANN ARBOR		LUST U000266115
NNE	100 NORTH 5TH AVENUE		UST N/A
1/4-1/2	ANN ARBOR, MI 48107		
0.348 mi.			
1836 ft.	Site 2 of 4 in cluster M		
Polotivo	LUST:		
Relative:	Facility ID:	00010246	
Higher	Source:	STATE OF MICHIGAN	
Actual:	Owner Name:		
848 ft.		City of Ann Arbor	
04011.	Owner Address:	PO Box 8647 100 N Fifth Ave	
	Owner City,St,Zip:	Ann Arbor, MI 48107	
	Owner Contact:	Not reported	
	Owner Phone:	(734) 794-6000	
	Country:	USA	
	District:	Jackson District Office	
	Site Name:	City Hall	
	Latitude:	42.28222	
	Longitude:	-83.74487	
	Date of Collection:	03/13/2002	
	Method of Collection:	GPS Code Meas. Standard Positioning Service SA Off	
	Accuracy:	10	
	Accuracy Value Unit:	METERS	
	Horizontal Data:	NAD83	
	Point Line Area:	POINT	
	Desc Category:	Plant Entrance (Freight)	
	Dece Category.		
	Leak Number:	C-0155-11	
	Release Date:	09/28/2011	
	Substance Released:	Diesel	
	Release Status:	Closed	
	Release Status: Release Closed Date:		
	Release Closed Date:	01/30/2012	
	UST:	00010246	

COMERICA BANK (Continued)

Product:

Facility ID:

00010246

Heating Oil

Database(s)

EDR ID Number EPA ID Number

U000266115

CITY OF ANN ARBOR (Continued)

Facility Type: CLOSED 42.28222 Latitude: Longitude: -83.74487 Owner Name: CITY OF ANN ARBOR **Owner Address:** PO BOX 8647 100 N FIFTH AVE Owner City, St, Zip: ANN ARBOR, MI 48107 **Owner Country:** USA Owner Contact: Not reported Owner Phone: (734) 794-6000 Contact: D L Dunn Contact Phone: (734) 994-2815 03/13/2002 Date of Collection: Accuracy: 10 Accuracy Value Unit: METERS Horizontal Datum: NAD83 Source: STATE OF MICHIGAN Point Line Area: POINT Desc Category: Plant Entrance (Freight) Method of Collection: GPS Code Meas. Standard Positioning Service SA Off Tank ID: 1 **Removed from Ground** Tank Status: 8300 Capacity: Install Date: 04/11/1966 Product: Diesel Remove Date: 09/15/1991 Tank Release Detection: Not reported Pipe Realease Detection: Not reported Piping Material: Unknown Piping Type: Not reported Asphalt Coated or Bare Steel Construction Material: Impressed Device: No Tank ID: 2 Tank Status: **Removed from Ground** Capacity: 3000 Install Date: 09/15/1991 Product: Diesel Remove Date: 09/21/2011 Tank Release Detection: Automatic Tank Gauging, Inter Monitoring Double Walled Tank Pipe Realease Detection: Interstitial Monitoring/Second Containment **Piping Material: Double Walled** Piping Type: Suction: Valve at Tank Construction Material: **Double Walled** Impressed Device: No

M54 **COMERICA BANK** NNE 312-314 E HURON 1/4-1/2 ANN ARBOR, MI 48326 0.350 mi. 1850 ft. Site 3 of 4 in cluster M LUST: **Relative:** Facility ID: 00035696 Higher Source: STATE OF MICHIGAN Actual: Owner Name: Comerica Bank 850 ft. **Owner Address:** 3701 Hamlin Rd MC 2220

LUST U000715327 UST N/A WDS

TC3594421.2s Page 83

Database(s)

EDR ID Number EPA ID Number

COMERICA BANK (Continued)

Owner City, St, Zip: Auburn Hills, MI 48326 **Owner Contact:** Maureen Jordan Owner Phone: (248) 371-4500 Country: **ÙSA** District: Jackson District Office Comerica Bank Site Name: Latitude: 42.28118 Longitude: -83.74545 Date of Collection: 01/11/2001 Method of Collection: Address Matching-House Number Accuracy: 100 Accuracy Value Unit: FEET Horizontal Data: NAD83 Point Line Area: POINT Desc Category: Plant Entrance (Freight) Leak Number: C-2100-91 10/09/1991 Release Date: Substance Released: Unknown **Release Status:** Closed Release Closed Date: 03/24/1993 UST: Facility ID: 00035696 Facility Type: CLOSED Latitude: 42.28118 Longitude: -83.74545 Owner Name: COMERICA BANK **Owner Address:** 3701 HAMLIN RD MC 2220 Owner City, St, Zip: AUBURN HILLS, MI 48326 USA Owner Country: Owner Contact: Maureen Jordan Owner Phone: (248) 371-4500 Contact: Robert L Eder Contact Phone: (517) 788-5697 Date of Collection: 01/11/2001 Accuracy: 100 Accuracy Value Unit: FEET Horizontal Datum: NAD83 STATE OF MICHIGAN Source: Point Line Area: POINT Desc Category: Plant Entrance (Freight) Method of Collection: Address Matching-House Number Tank ID: 1 **Tank Status: Removed from Ground** Capacity: 1500 Install Date: Not reported Used Oil Product: 09/24/1991 Remove Date: Tank Release Detection: Not reported Pipe Realease Detection: Not reported Piping Material: Bare Steel Suction: No Valve At Tank Piping Type: Construction Material: Asphalt Coated or Bare Steel Impressed Device: No

Database(s)

EDR ID Number EPA ID Number

U000715327

COMERICA BANK (Continued)

Tank ID:	2
Tank Status:	Removed from Ground
Capacity:	1500
Install Date:	Not reported
Product:	Used Oil
Remove Date:	09/24/1991
Tank Release Detection:	Not reported
Pipe Realease Detection	: Not reported
Piping Material:	Bare Steel
Piping Type:	Suction: No Valve At Tank
Construction Material:	Asphalt Coated or Bare Steel
Impressed Device:	No

WDS:

Site Id:	MIP200000569
WMD Id:	436033
Site Specific Name:	COMERICA INC
Mailing Address:	312-314 N HURON ST
Mailing City/State/Zip:	48104
Mailing County:	WASHTENAW

M55 NNE 1/4-1/2 0.353 mi. 1863 ft.	CITY OF ANN ARBOR FIRE DEPT 111 N 5TH AVE ANN ARBOR, MI 48104 Site 4 of 4 in cluster M	RCF	RA-CESQG FINDS LUST UST WDS	1000828449 MID985655208
1863 ft. Relative: Higher Actual: 847 ft.	Site 4 of 4 in cluster M RCRA-CESQG: Date form received by agency Facility name: Facility address: EPA ID: Contact: Contact address: Contact country: Contact telephone: Contact email: EPA Region: Classification: Description:	:09/19/2007 CITY OF ANN ARBOR FIRE DEPT 111 N 5TH AVE ANN ARBOR, MI 48104 MID985655208 MIKE MASTEN 111 N 5TH AVE ANN ARBOR, MI 48104 US (734) 994-2773 Not reported 05 Conditionally Exempt Small Quantity Generator Handler: generates 100 kg or less of hazardous waste per ca month, and accumulates 1000 kg or less of hazardous waste per ca month, and accumulates 1000 kg or less of hazardous waste per cal month, and accumulates 1000 kg or less of acutely h waste; or 100 kg or less of acutely hazardous waste per cal month, and accumulates at any time: 1 kg or less of acutely f waste; or 100 kg or less of any residue or contaminated soil, other debris resulting from the cleanup of a spill, into or on ar land or water, of acutely hazardous waste; or generates 100 of any residue or contaminated soil, waste or other debris res from the cleanup of a spill, into or on any land or water, of ac hazardous waste during any calendar month, and accumulate time: 1 kg or less of acutely hazardous waste; or 100 kg or le any residue or contaminated soil, waste or other debris result the cleanup of a spill, into or on any land or water, of acutely hazardous waste	alendar e at any time; lendar hazardous waste or ny kg or less sulting cutely tes at any ess of lting from	

Database(s)

EDR ID Number EPA ID Number

CITY OF ANN ARBOR FIRE DEPT (Continued)

Owner/Operator Summary:	
Owner/operator name:	CITY OF ANN ARBOR FIRE DEPT
Owner/operator address:	Not reported
	Not reported
Owner/operator country:	Not reported
Owner/operator telephone:	Not reported
Legal status:	Municipal
Owner/Operator Type:	Operator
Owner/Op start date:	01/01/1978
Owner/Op end date:	Not reported
Owner/operator name:	CITY OF ANN ARBOR FIRE DEPT
Owner/operator address:	Not reported
·	Not reported
Owner/operator country:	Not reported
Owner/operator telephone:	Not reported
Legal status:	Municipal
Owner/Operator Type:	Owner
Owner/Op start date:	01/01/1978
Owner/Op end date:	Not reported
Handler Activities Summary:	
U.S. importer of hazardous w	
Mixed waste (haz. and radioa	
Recycler of hazardous waste	
Transporter of hazardous was	
Treater, storer or disposer of	
Underground injection activity	
On-site burner exemption:	No
Furnace exemption:	No
Used oil fuel burner:	No
Used oil processor:	No
User oil refiner:	No
Used oil fuel marketer to burr	
Used oil Specification market	
Used oil transfer facility:	No
Used oil transporter:	No
Historical Generators:	
Date form received by agenc	v: 12/31/2001
Facility name:	CITY OF ANN ARBOR FIRE DEPT
Classification:	Not a generator, verified
Date form received by agency	
Facility name:	CITY OF ANN ARBOR FIRE DEPT
Classification:	Small Quantity Generator
Hazardous Waste Summary:	
Waste code:	D001
Waste name:	IGNITABLE HAZARDOUS WASTES ARE THOSE WASTES WHICH HAVE A FLASHPOINT OF
	LESS THAN 140 DEGREES FAHRENHEIT AS DETERMINED BY A PENSKY-MARTENS
	CLOSED CUP FLASH POINT TESTER. ANOTHER METHOD OF DETERMINING THE
	FLASH POINT OF A WASTE IS TO REVIEW THE MATERIAL SAFETY DATA SHEET,
	WHICH CAN BE OBTAINED FROM THE MANUFACTURER OR DISTRIBUTOR OF THE

1000828449

MATERIAL. LACQUER THINNER IS AN EXAMPLE OF A COMMONLY USED SOLVENT

EDR ID Number Database(s) EPA ID Number

	FIRE DEPT (Continued) 10008284
	WHICH WOULD BE CONSIDERED AS IGNITABLE HAZARDOUS WASTE.
Violation Status:	No violations found
FINDS:	
Registry ID:	110009393398
Environmental Inte	erest/Information System RCRAInfo is a national information system that supports the Resource
	Conservation and Recovery Act (RCRA) program through the tracking of
	events and activities related to facilities that generate, transport,
	and treat, store, or dispose of hazardous waste. RCRAInfo allows RCRA
	program staff to track the notification, permit, compliance, and corrective action activities required under RCRA.
LUST: Facility ID:	00012808
Source:	STATE OF MICHIGAN
Owner Name:	City Of Ann Arbor
Owner Address:	111 N 5th Ave
Owner City,St,Zip	Ann Arbor, MI 48104-1405
Owner Contact:	Not reported
Owner Phone:	(734) 994-2772
Country:	USA
District: Site Name:	Jackson District Office Ann Arbor Fire Station #1
Latitude:	42.28154
Longitude:	-83.74628
Date of Collection	
Method of Collect	
Accuracy:	100
Accuracy Value U	nit: FEET
Horizontal Data:	NAD83
Point Line Area:	POINT
Desc Category:	Plant Entrance (Freight)
Leak Number:	C-1558-92
Release Date:	09/10/1992
Substance Releas	
Release Status: Release Closed D	Closed ate: 11/25/1992
UST:	
Facility ID:	00012808
Facility Type:	CLOSED
Latitude:	42.28154
Longitude: Owner Name:	-83.74628 CITY OF ANN ARBOR
Owner Name: Owner Address:	111 N 5TH AVE
Owner City,St,Zip	
Owner Country:	USA
Owner Contact:	Not reported
Owner Phone:	(734) 994-2772
Contact:	DENNIS HASLEY
Contact Phone:	(734) 994-4907
Date of Collection	01/11/2001

Database(s)

EDR ID Number EPA ID Number

CITY OF ANN ARBOR FIRE DEPT (Continued)

Tank ID:	1
Tank Status:	Closed in Ground
Capacity:	300
Install Date:	03/19/1977
Product:	Used Oil
Remove Date:	09/15/1991
Tank Release Detection:	Not reported
Pipe Realease Detection:	Not reported
Piping Material:	Galvanized Steel
Piping Type:	Not reported
Construction Material:	Fiberglass Reinforced plastic,Lined Interier
Impressed Device:	No

Tank ID:	2
Tank Status:	Removed from Ground
Capacity:	1000
Install Date:	03/19/1977
Product:	Gasoline
Remove Date:	08/08/1992
Tank Release Detection:	Not reported
Pipe Realease Detection	: Not reported
Piping Material:	Galvanized Steel
Piping Type:	Suction: No Valve At Tank
Construction Material:	Fiberglass Reinforced plastic, Lined Interier
Impressed Device:	No

Tank ID:	3
Tank Status:	Removed from Ground
Capacity:	3000
Install Date:	03/19/1977
Product:	Diesel, DIESEL
Remove Date:	08/08/1992
Tank Release Detection:	Not reported
Pipe Realease Detection	Not reported
Piping Material:	Galvanized Steel
Piping Type:	Suction: No Valve At Tank
Construction Material:	Fiberglass Reinforced plastic,Lined Interier
Impressed Device:	No

WDS:

Site Id:	MID985655208
WMD Id:	408074
Site Specific Name:	CITY OF ANN ARBOR FIRE DEPT
Mailing Address:	111 N 5TH AVE
Mailing City/State/Zip:	48104
Mailing County:	WASHTENAW

1000828449

Database(s)

EDR ID Number EPA ID Number

56 SSE 1/4-1/2 0.355 mi. 1872 ft	BUHR BUILDING 200 HILL ST ANN ARBOR, MI 48104		LUST UST	U000715340 N/A
SSE 1/4-1/2	200 HILL ST ANN ARBOR, MI 48104	00035710 STATE OF MICHIGAN The Regents of the University of Michigan 1239 Kipke Dr OSEH DEPT Ann Arbor, MI 48109 Timothy R Cullen (734) 763-5267 USA Jackson District Office U Of M Buhr Building 42.27155 -83.74733 01/11/2001 Address Matching-House Number 100 FEET NAD83 POINT Plant Entrance (Freight) C-1018-94 09/14/1994 Other Open Not reported C-2623-91 12/13/1991 Unknown Closed 08/23/1994 00035710 CLOSED 42.27155 -83.74733 THE REGENTS OF THE UNIVERSITY OF MICHIGAN 1239 KIPKE DR OSEH DEPT ANN ARBOR, MI 48109 USA Timothy R Cullen (734) 763-5267 TERRANCE G ALEXANDER (734) 936-1920		
	Date of Collection: Accuracy: Accuracy Value Unit: Horizontal Datum: Source: Point Line Area: Desc Category: Method of Collection:	01/11/2001 100 FEET NAD83 STATE OF MICHIGAN POINT Plant Entrance (Freight) Address Matching-House Number		
		, , , , , , , , , , , , , , , , , , ,		

Database(s)

EDR ID Number EPA ID Number

U000715340

BUHR BUILDING (Continued)

Tank ID:	1
Tank Status:	Removed from Ground
Capacity:	6000
Install Date:	Not reported
Product:	HYDRAULIC/OIL
Remove Date:	01/23/1992
Tank Release Detection:	Not reported
Pipe Realease Detection	: Not reported
Piping Material:	Bare Steel
Piping Type:	Suction: No Valve At Tank
Construction Material:	Asphalt Coated or Bare Steel
Impressed Device:	No

Tank ID:	2
Tank Status:	Removed from Ground
Capacity:	2000
Install Date:	Not reported
Product:	Used Oil
Remove Date:	09/14/1994
Tank Release Detection:	Not reported
Pipe Realease Detection	: Not reported
Piping Material:	Bare Steel
Piping Type:	Not reported
Construction Material:	Asphalt Coated or Bare Steel
Impressed Device:	No

ANN ARBOR CO 324 E HURON ST 57 NNE

1/4-1/2	ANN ARBOR, MI	48104
0.355 mi.		
1876 ft.		

Relative:

Relative:	LUST:	
Higher	Facility ID:	00011653
-	Source:	STATE OF MICHIGAN
Actual:	Owner Name:	AT&T Michigan
851 ft.	Owner Address:	308 S Akard Ste 1700
	Owner City,St,Zip:	Dallas, TX 75202
	Owner Contact:	Lisa Espinosa
	Owner Phone:	(877) 648-2073
	Country:	USA
	District:	Jackson District Office
	Site Name:	Michigan Bell Telephone
	Latitude:	42.28132
	Longitude:	-83.74544
	Date of Collection:	10/21/2003
	Method of Collection:	GPS Code Meas. Standard Positioning Service SA Off
	Accuracy:	10
	Accuracy Value Unit:	METERS
	Horizontal Data:	NAD83
	Point Line Area:	POINT
	Desc Category:	Plant Entrance (Freight)
	Leak Number:	C-2440-91
	Release Date:	11/20/1991
	Substance Released:	Unknown,Unknown
	Release Status:	Closed

LUST U000266343 UST N/A WDS

Database(s)

EDR ID Number EPA ID Number

ANN ARBOR CO (Continued)

Release Closed Date:	11/16/1992
UST:	
Facility ID:	00011653
Facility Type:	ACTIVE
Latitude:	42.28132
Longitude:	-83.74544
Owner Name:	AT&T MICHIGAN
Owner Address:	308 S AKARD STE 1700
Owner City,St,Zip:	DALLAS, TX 75202
Owner Country:	USA
Owner Contact:	Lisa Espinosa
Owner Phone:	(877) 648-2073
Contact:	Envrionmental Management (Cheryl Allen)
Contact Phone:	(866) 492-6836
Date of Collection:	10/21/2003
Accuracy:	10
Accuracy Value Unit:	METERS
Horizontal Datum:	NAD83
Source:	STATE OF MICHIGAN
Point Line Area:	POINT
Desc Category:	Plant Entrance (Freight)
Method of Collection:	GPS Code Meas. Standard Positioning Service SA Off
Tank ID:	1
Tank Status:	Removed from Ground
Capacity:	15000
Install Date:	05/08/1968
Product:	Diesel
Remove Date:	11/15/1991
Tank Release Detection:	Automatic Tank Gauging, Manual Tank Gauging
Pipe Realease Detection	: Interstitial Monitoring/Second Containment
Piping Material:	Cathodically Protected
Piping Type:	Suction: Valve at Tank
Construction Material:	Asphalt Coated or Bare Steel, Cathodically Protected Steel
Impressed Device:	No
Tank ID:	2
Tank Status:	Z Removed from Ground
Capacity:	15000
Install Date:	05/08/1968

Tank ID:	2
Tank Status:	Removed from Ground
Capacity:	15000
Install Date:	05/08/1968
Product:	Diesel
Remove Date:	11/15/1991
Tank Release Detection:	Automatic Tank Gauging, Manual Tank Gauging
Pipe Realease Detection:	Interstitial Monitoring/Second Containment
Piping Material:	Cathodically Protected
Piping Type:	Suction: Valve at Tank
Construction Material:	Asphalt Coated or Bare Steel, Cathodically Protected Steel
Impressed Device:	No

Tank ID:	3
Tank Status:	Removed from Ground
Capacity:	6000
Install Date:	05/08/1976
Product:	Kerosene
Remove Date:	07/09/1991

Database(s)

EDR ID Number EPA ID Number

U000266343

ANN ARBOR CO (Continued)

Tank Release Detection	: Not reported
Pipe Realease Detection	n: Not reported
Piping Material:	Unknown
Piping Type:	Not reported
Construction Material:	Asphalt Coated or Bare Steel, Cathodically Protected Steel
Impressed Device:	No

Tank ID:	4
Tank Status:	Currently In Use
Capacity:	20000
Install Date:	05/14/1992
Product:	Kerosene
Remove Date:	Not reported
Tank Release Detection:	Automatic Tank Gauging, Inter Monitoring Double Walled Tank, Inter Monitoring/Second Containment, Inventory Control, Tank Tightness Testing, Vapor Monitoring
Pipe Realease Detection	5, T 5
Piping Material:	Double Walled, Fiberglass reinforced plastic, Secondary Containment
Piping Type:	Suction: Valve at Tank
Construction Material:	Double Walled, Fiberglass Reinforced plastic
Impressed Device:	No

WDS:

Site Id:	MIT270011018
WMD Id:	414461
Site Specific Name:	AMERITECH CORP
Mailing Address:	105 E BETHUNE ST
Mailing City/State/Zip:	48202
Mailing County:	WAYNE

N58ASHLEY TERRANCE DEVELOPMENTNNW208 WEST HURON STREET1/4-1/2ANN ARBOR, MI 48025

0.359 mi. 1898 ft.

Site 1 of 2 in cluster N

Relative:	LUST:	
Lower	Facility ID:	00041872
	Source:	STATE OF MICHIGAN
Actual:	Owner Name:	Ashley Terrace Holdings LLC
828 ft.	Owner Address:	30600 Telegraph RdSuite 4290
	Owner City,St,Zip:	Bingham Farms, MI 48025
	Owner Contact:	Not reported
	Owner Phone:	(248) 203-6458
	Country:	USA
	District:	Jackson District Office
	Site Name:	Ashley Terrance Development
	Latitude:	42.28161
	Longitude:	-83.75020
	Date of Collection:	10/07/2006
	Method of Collection:	GPS Code Meas. Standard Positioning Service SA Off
	Accuracy:	40
	Accuracy Value Unit:	FEET
	Horizontal Data:	NAD83
	Point Line Area:	POINT
	Desc Category:	Plant Entrance (Freight)

LUST U004051408 UST N/A

Database(s)

EDR ID Number EPA ID Number

ASHLEY TERRANCE DEVELOPMENT (Continued)

Leak Number:	C-0249-06
Release Date:	07/24/2006
Substance Released:	Gasoline,Diesel
Release Status:	Closed
Release Closed Date:	01/08/2008
UST:	
	00044070
Facility ID:	00041872
Facility Type:	CLOSED
Latitude:	42.28161
Longitude:	
Owner Name:	ASHLEY TERRACE HOLDINGS LLC
Owner Address:	30600 TELEGRAPH RDSUITE 4290
Owner City,St,Zip:	BINGHAM FARMS, MI 48025
Owner Country:	USA
Owner Contact:	Not reported
Owner Phone:	(248) 203-6458
Contact:	Jim Hehle
Contact Phone:	(248) 203-6458
Date of Collection:	10/07/2006
Accuracy:	40
Accuracy Value Unit:	FEET
Horizontal Datum:	NAD83
Source:	STATE OF MICHIGAN
Point Line Area:	POINT
Desc Category:	Plant Entrance (Freight)
Method of Collection:	GPS Code Meas. Standard Positioning Service SA Off
Tools ID:	4
Tank ID:	1 Demoved from Cround
Tank Status:	Removed from Ground
Tank Status: Capacity:	Removed from Ground 1000
Tank Status: Capacity: Install Date:	Removed from Ground 1000 Not reported
Tank Status: Capacity: Install Date: Product:	Removed from Ground 1000 Not reported Gasoline
Tank Status: Capacity: Install Date: Product: Remove Date:	Removed from Ground 1000 Not reported Gasoline 07/12/2006
Tank Status: Capacity: Install Date: Product: Remove Date: Tank Release Detection:	Removed from Ground 1000 Not reported Gasoline 07/12/2006 Not reported
Tank Status: Capacity: Install Date: Product: Remove Date: Tank Release Detection: Pipe Realease Detection	Removed from Ground 1000 Not reported Gasoline 07/12/2006 Not reported Not reported
Tank Status: Capacity: Install Date: Product: Remove Date: Tank Release Detection: Pipe Realease Detection Piping Material:	Removed from Ground 1000 Not reported Gasoline 07/12/2006 Not reported Not reported Unknown
Tank Status: Capacity: Install Date: Product: Remove Date: Tank Release Detection: Pipe Realease Detection Piping Material: Piping Type:	Removed from Ground 1000 Not reported Gasoline 07/12/2006 Not reported Not reported Unknown Not reported
Tank Status: Capacity: Install Date: Product: Remove Date: Tank Release Detection: Pipe Realease Detection Piping Material: Piping Type: Construction Material:	Removed from Ground 1000 Not reported Gasoline 07/12/2006 Not reported Not reported Unknown Not reported Unknown
Tank Status: Capacity: Install Date: Product: Remove Date: Tank Release Detection: Pipe Realease Detection Piping Material: Piping Type:	Removed from Ground 1000 Not reported Gasoline 07/12/2006 Not reported Not reported Unknown Not reported
Tank Status: Capacity: Install Date: Product: Remove Date: Tank Release Detection: Pipe Realease Detection Piping Material: Piping Type: Construction Material:	Removed from Ground 1000 Not reported Gasoline 07/12/2006 Not reported Not reported Unknown Not reported Unknown
Tank Status: Capacity: Install Date: Product: Remove Date: Tank Release Detection: Pipe Realease Detection Piping Material: Piping Type: Construction Material: Impressed Device:	Removed from Ground 1000 Not reported Gasoline 07/12/2006 Not reported Not reported Unknown Not reported Unknown
Tank Status: Capacity: Install Date: Product: Remove Date: Tank Release Detection: Pipe Realease Detection Piping Material: Piping Type: Construction Material: Impressed Device: Tank ID:	Removed from Ground 1000 Not reported Gasoline 07/12/2006 Not reported Not reported Unknown Not reported Unknown No
Tank Status: Capacity: Install Date: Product: Remove Date: Tank Release Detection: Pipe Realease Detection Piping Material: Piping Type: Construction Material: Impressed Device: Tank ID: Tank ID: Tank Status:	Removed from Ground 1000 Not reported Gasoline 07/12/2006 Not reported Not reported Unknown Not reported Unknown No 2 Removed from Ground
Tank Status: Capacity: Install Date: Product: Remove Date: Tank Release Detection: Pipe Realease Detection Piping Material: Piping Type: Construction Material: Impressed Device: Tank ID:	Removed from Ground 1000 Not reported Gasoline 07/12/2006 Not reported Not reported Unknown Not reported Unknown No 2 Removed from Ground 650
Tank Status:Capacity:Install Date:Product:Remove Date:Tank Release Detection:Pipe Realease DetectionPiping Material:Piping Type:Construction Material:Impressed Device:Tank ID:Tank Status:Capacity:Install Date:	Removed from Ground 1000 Not reported Gasoline 07/12/2006 Not reported Not reported Unknown Not reported Unknown No 2 Removed from Ground 650 Not reported
Tank Status: Capacity: Install Date: Product: Remove Date: Tank Release Detection: Pipe Realease Detection Piping Material: Piping Type: Construction Material: Impressed Device: Tank ID: Tank ID: Tank Status: Capacity: Install Date: Product:	Removed from Ground 1000 Not reported Gasoline 07/12/2006 Not reported Not reported Unknown Not reported Unknown No 2 Removed from Ground 650 Not reported Gasoline
Tank Status: Capacity: Install Date: Product: Remove Date: Tank Release Detection: Pipe Realease Detection Piping Material: Piping Type: Construction Material: Impressed Device: Tank ID: Tank ID: Tank Status: Capacity: Install Date: Product: Remove Date:	Removed from Ground 1000 Not reported Gasoline 07/12/2006 Not reported Unknown Not reported Unknown No 2 Removed from Ground 650 Not reported Gasoline 07/12/2006
Tank Status:Capacity:Install Date:Product:Remove Date:Tank Release Detection:Pipe Realease DetectionPiping Material:Piping Type:Construction Material:Impressed Device:Tank ID:Tank Status:Capacity:Install Date:Product:Remove Date:Tank Release Detection:	Removed from Ground 1000 Not reported Gasoline 07/12/2006 Not reported Unknown Not reported Unknown No 2 Removed from Ground 650 Not reported Gasoline 07/12/2006 Not reported Soline 07/12/2006 Not reported Soline 07/12/2006 Not reported Soline
Tank Status:Capacity:Install Date:Product:Remove Date:Tank Release Detection:Pipe Realease DetectionPiping Material:Piping Type:Construction Material:Impressed Device:Tank ID:Tank Status:Capacity:Install Date:Product:Remove Date:Tank Release Detection:Pipe Realease Detection:	Removed from Ground 1000 Not reported Gasoline 07/12/2006 Not reported Unknown Not reported Unknown No 2 Removed from Ground 650 Not reported Gasoline 07/12/2006 Not reported Soline 07/12/2006 Not reported Soline 07/12/2006 Not reported Soline 07/12/2006 Not reported Soline 07/12/2006 Not reported Soline 07/12/2006 Not reported Soline 07/12/2006 Not reported Soline 07/12/2006 Soline So
Tank Status:Capacity:Install Date:Product:Remove Date:Tank Release Detection:Pipe Realease DetectionPiping Material:Piping Type:Construction Material:Impressed Device:Tank ID:Tank Status:Capacity:Install Date:Product:Remove Date:Tank Release Detection:Pipe Realease Detection:Pipe Realease Detection:Pipe Realease Detection:Piping Material:	Removed from Ground 1000 Not reported Gasoline 07/12/2006 Not reported Unknown Not reported Unknown No 2 Removed from Ground 650 Not reported Gasoline 07/12/2006 Not reported Soline 07/12/2006 Not reported Gasoline 07/12/2006 Not reported Not reported Not reported Mot reported Not re
Tank Status:Capacity:Install Date:Product:Remove Date:Tank Release Detection:Pipe Realease DetectionPiping Material:Piping Type:Construction Material:Impressed Device:Tank ID:Tank Status:Capacity:Install Date:Product:Remove Date:Tank Release Detection:Pipe Realease Detection:Pipe Realease Detection:Pipe Realease Detection:Piping Material:Piping Type:	Removed from Ground 1000 Not reported Gasoline 07/12/2006 Not reported Unknown Not reported Unknown No 2 Removed from Ground 650 Not reported Gasoline 07/12/2006 Not reported Soline 07/12/2006 Not reported Not reported
Tank Status:Capacity:Install Date:Product:Remove Date:Tank Release Detection:Pipe Realease DetectionPiping Material:Piping Type:Construction Material:Impressed Device:Tank ID:Tank Status:Capacity:Install Date:Product:Remove Date:Tank Release Detection:Pipe Realease Detection:Pipe Realease Detection:Pipe Realease Detection:Piping Material:	Removed from Ground 1000 Not reported Gasoline 07/12/2006 Not reported Unknown Not reported Unknown No 2 Removed from Ground 650 Not reported Gasoline 07/12/2006 Not reported Soline 07/12/2006 Not reported Gasoline 07/12/2006 Not reported Not reported Not reported Mot reported Not re

Horizontal Data:

Point Line Area:

Desc Category:

Leak Number:

Release Date:

NAD83

POINT

C-3069-91

03/19/1991

Plant Entrance (Freight)

MAP FINDINGS

Database(s)

EDR ID Number EPA ID Number

N59 NNW 1/4-1/2 0.359 mi.	204 W HURON ANN ARBOR CITY, MI 4810	4	BEA	S107466504 N/A
1898 ft.	Site 2 of 2 in cluster N			
Relative: Lower	BEA: Secondary Address:	Not reported		
	BEA Number:	669		
Actual: 828 ft.	District: Date Received: Submitter Name: Petition Determination: Petition Disclosure: Category: Determination 20107A: Reviewer: Division Assigned: Secondary Address: BEA Number: District: Date Received: Submitter Name: Petition Determination: Petition Disclosure: Category:	1 No Hazardous Substance(s) No Request katkov Environmental Response Division Not reported 670 Jackson 11/22/2005 Ashley Terrace Condominiums LLC Affirmed 1 No Hazardous Substance(s)		
60	Determination 20107A: Reviewer: Division Assigned: 	katkov Environmental Response Division	 LUST	U000714759
80 NNW 1/4-1/2 0.362 mi. 1913 ft.	117 N FIRST ST ANN ARBOR, MI 48104	VERONIF	UST	N/A
Relative: Lower	LUST: Facility ID: Source:	00035012 STATE OF MICHIGAN		
Actual: 819 ft.	Owner Name: Owner Address: Owner City,St,Zip: Owner Contact: Owner Phone: Country: District: Site Name: Latitude: Longitude: Date of Collection: Method of Collection: Accuracy: Accuracy Value Unit: Horizontal Data:	Wcp Investments Partnership 425 N Main St Ann Arbor, MI 48104-1157 Not reported (734) 663-3213 USA Jackson District Office Wcp Investments Partnership 42.28171 -83.75113 01/11/2001 Address Matching-House Number 100 FEET NAD83		

Database(s)

EDR ID Number EPA ID Number

WCP INVESTMENTS PARTNERSHIP (Continued)

-		- ()
	Substance Released:	Unknown
	Release Status:	Closed
	Release Closed Date:	08/06/1993
	о т .	
0:	ST:	00005040
	Facility ID:	00035012
	Facility Type:	CLOSED
	Latitude:	42.28171
	Longitude:	-83.75113
	Owner Name:	WCP INVESTMENTS PARTNERSHIP
	Owner Address:	425 N MAIN ST
	Owner City,St,Zip:	ANN ARBOR, MI 48104-1157
	Owner Country:	USA
	Owner Contact:	Not reported
	Owner Phone:	(734) 663-3213
	Contact:	THOMAS PORTER
	Contact Phone:	(734) 663-3213
	Date of Collection:	01/11/2001
	Accuracy:	100
	Accuracy Value Unit:	FEET
	Horizontal Datum:	NAD83
	Source:	STATE OF MICHIGAN
	Point Line Area:	POINT
	Desc Category:	Plant Entrance (Freight)
	Method of Collection:	Address Matching-House Number
		Address Matching-House Number
	Tank ID:	1
	Tank Status:	kemoved from Ground
	Capacity:	15000
	Install Date:	Not reported
	Product:	UNK
		07/06/1991
	Remove Date:	
	Tank Release Detection:	•
	Pipe Realease Detection:	•
	Piping Material:	Bare Steel,Unknown
	Piping Type:	Not reported
	Construction Material:	Asphalt Coated or Bare Steel, Unknown
	Impressed Device:	No

U000714759

61 NNW 1/4-1/2 0.384 mi. 2026 ft.	ILLIS AUTO SERVICE 401 W HURON ST ANN ARBOR, MI 48103		LUST WDS	1
Relative:	LUST:			
Lower	Facility ID:	50001678		
	Source:	STATE OF MICHIGAN		
Actual:	Owner Name:	Nrt Owner		
800 ft.	Owner Address:	Unknown		
	Owner City,St,Zip:	Unknown, MI 99999		
	Owner Contact:	Not reported		
	Owner Phone:	Not reported		
	Country:	USA		
	District:	Jackson District Office		
	Site Name:	Illi's Service		
	Latitude:	42.28138		

-83.75292

Latitude: Longitude: 1000951246 N/A

62

MAP FINDINGS

Database(s)

EDR ID Number **EPA ID Number**

ILLIS AUTO SERVICE (Continued)

Date of Collection:	01/11/2001
Method of Collection:	Address Matching-House Number
Accuracy:	100
Accuracy Value Unit:	FEET
Horizontal Data:	NAD83
Point Line Area:	POINT
Desc Category:	Plant Entrance (Freight)
Leak Number:	C-0445-85
Release Date:	10/06/1988
Substance Released:	Not reported
Release Status:	Closed
Release Closed Date:	08/08/1994
WDS: Site Id: WMD Id: Site Specific Name: Mailing Address: Mailing City/State/Zip: Mailing County:	MIG000020521 453032 ILLIS AUTO SERVICE 401 W HURON ST 48103 WASHTENAW

1000951246

LUST U003866613 UST N/A WDS

UNIVERSITY FUEL MART North 300 N MAIN ST 1/4-1/2 ANN ARBOR, MI 48104 0.453 mi. 2394 ft. LUST: Relative: Facility ID: 00005725 Lower Source: STATE OF MICHIGAN Actual: Owner Name: Baydoun Ann Arbor LLC 824 ft. Owner Address: 300 N Main St Owner City, St, Zip: Ann Arbor, MI 48104 **Owner Contact:** Not reported Owner Phone: 734-747-8210 Country: USA Jackson District Office District: Amoco Station #5172 Site Name: 42.28339 Latitude: Longitude: -83.74827 Date of Collection: 01/11/2001 Method of Collection: Address Matching-House Number Accuracy: 100 Accuracy Value Unit: FEET Horizontal Data: NAD83 POINT Point Line Area: Desc Category: Plant Entrance (Freight) Leak Number: C-0372-92 03/03/1992 Release Date: Substance Released: Gasoline **Release Status:** Closed Release Closed Date: 10/10/1996 UST:

Facility ID:	00005725
Facility Type:	ACTIVE
Latitude:	42.28339

Database(s)

EDR ID Number **EPA ID Number**

UNIVERSITY FUEL MART (Continued)

Longitude: -83.74827 BAYDOUN ANN ARBOR LLC Owner Name: Owner Address: 300 N MAIN ST Owner City, St, Zip: ANN ARBOR, MI 48104 **Owner Country:** USA **Owner Contact:** Not reported Owner Phone: 734-747-8210 Abdoulh Baydoun Contact: Contact Phone: 313-747-8210 Date of Collection: 01/11/2001 Accuracy: 100 Accuracy Value Unit: FEET Horizontal Datum: NAD83 Source: STATE OF MICHIGAN Point Line Area: POINT Desc Category: Plant Entrance (Freight) Method of Collection: Address Matching-House Number Tank ID: 1 Tank Status: **Removed from Ground** Capacity: 6000 Install Date: 04/28/1958 Product: Gasoline Remove Date: 11/01/1988 Tank Release Detection: Not reported Pipe Realease Detection: Not reported Galvanized Steel Piping Material: Piping Type: Not reported Construction Material: Asphalt Coated or Bare Steel, Cathodically Protected Steel, Lined Interier No

Impressed Device:

Tank ID:	2
Tank Status:	Removed from Ground
Capacity:	6000
Install Date:	04/28/1962
Product:	Gasoline
Remove Date:	05/24/2003
Tank Release Detection:	Not reported
Pipe Realease Detection	: Not reported
Piping Material:	Flexible Piping, Enviroflex
Piping Type:	Pressure
Construction Material:	Cathodically Protected Steel, Lined Interior
Impressed Device:	Yes

Tank ID: 3 Tank Status: **Removed from Ground** Capacity: 8000 Install Date: 04/28/1984 Product: Gasoline Remove Date: 05/24/2003 Tank Release Detection: Automatic Tank Gauging Pipe Realease Detection: Automatic Line Leak Detectors Piping Material: Flexible Piping Piping Type: Pressure

Database(s)

EDR ID Number EPA ID Number

UNIVERSITY FUEL MART (Continued)

Construction Material:	Cathodically Protected Steel, Lined Interior
Impressed Device:	Yes

Tank ID:	4
Tank Status:	Removed from Ground
Capacity:	10000
Install Date:	04/28/1970
Product:	Gasoline
Remove Date:	05/23/2003
Tank Release Detection:	Automatic Tank Gauging
Pipe Realease Detection:	: Automatic Line Leak Detectors
Piping Material:	Flexible Piping
Piping Type:	Pressure
Construction Material:	Cathodically Protected Steel, Lined Interior
Impressed Device:	Yes

Tank ID:	5
Tank Status:	Currently In Use
Capacity:	12000
Install Date:	05/30/2003
Product:	Gasoline
Remove Date:	Not reported
Tank Release Detection:	Automatic Tank Gauging, Inter Monitoring Double Walled Tank, Tank
	Tightness Testing
Pipe Realease Detection	: Automatic Line Leak Detectors, Interstitial Monitoring Double Walled
	Piping
Piping Material:	Double Walled
Piping Type:	Pressure
Construction Material:	Double Walled, Fiberglass Reinforced plastic
Impressed Device:	No

Tank ID:	6
Tank Status:	Currently In Use
Capacity:	6000
Install Date:	05/30/2003
Product:	Gasoline
Remove Date:	Not reported
Tank Release Detection:	Automatic Tank Gauging, Inter Monitoring Double Walled Tank, Tank
	Tightness Testing
Pipe Realease Detection	: Automatic Line Leak Detectors, Interstitial Monitoring Double Walled
	Piping
Piping Material:	Double Walled
Piping Type:	Pressure
Construction Material:	Double Walled, Fiberglass Reinforced plastic
Impressed Device:	No

WDS:

Site Id:	MID985607571
WMD Id:	404649
Site Specific Name:	AMOCO OIL CO 5172
Mailing Address:	P O BOX 352917
Mailing City/State/Zip:	43635
Mailing County:	Not reported

Owner City,St,Zip:

MAP FINDINGS

Database(s)

EDR ID Number EPA ID Number

O63 ENE 1/4-1/2 0.463 mi. 2446 ft.	212 -216 S STATE ST ANN ARBOR CITY, MI 4810 Site 1 of 3 in cluster O	14	BEA	S106676482 N/A
Relative: Higher Actual: 874 ft.	BEA: Secondary Address: BEA Number: District: Date Received: Submitter Name: Petition Determination: Petition Disclosure: Category: Determination 20107A: Reviewer: Division Assigned:	Not reported 592 Jackson 11/29/2004 H & K Campus Properties LLC No Request 0 No Hazardous Substance(s) No Request massonp Environmental Response Division		
O64 ENE 1/4-1/2 0.463 mi.	FORMER MAX GOLDMAN T 212-218 S STATE ST ANN ARBOR, MI 48302 Site 2 of 3 in cluster O	RUST PROPERTY	LUST UST	U002303288 N/A
2446 ft. Relative: Higher Actual: 874 ft.	LUST: Facility ID: Source: Owner Name: Owner Address: Owner City,St,Zip: Owner Contact: Owner Phone: Country: District: Site Name: Latitude: Longitude: Date of Collection: Method of Collection: Accuracy: Accuracy Value Unit: Horizontal Data: Point Line Area: Desc Category: Leak Number:	00038476 STATE OF MICHIGAN H & K Campus Properties LLC 3910 Telegraph RdSuite #201 Bloomfield Hills, MI 48302 Not reported (248) 203-6923 USA Jackson District Office Max Goldman Irrevocable Trust 42.28000 -83.74105 01/11/2001 Address Matching-House Number 100 FEET NAD83 POINT Plant Entrance (Freight) C-0428-95		
	Release Date: Substance Released: Release Status: Release Closed Date: UST: Facility ID: Facility Type: Latitude: Longitude: Owner Name: Owner Address: Owner City St Zip:	04/20/1995 Gasoline Closed 08/04/1995 00038476 CLOSED 42.28000 -83.74105 H & K CAMPUS PROPERTIES LLC 3910 TELEGRAPH RDSUITE #201 BLOOMELEL D HILLS MI 48302		

BLOOMFIELD HILLS, MI 48302

Database(s)

EDR ID Number EPA ID Number

FORMER MAX GOLDMAN TRUST PROPERTY (Continued)

Owner Country: USA **Owner Contact:** Not reported Owner Phone: (248) 203-6923 Contact: Mr Howard Frehsee (248) 203-6923 Contact Phone: Date of Collection: 01/11/2001 100 Accuracy: Accuracy Value Unit: FEET Horizontal Datum: NAD83 Source: STATE OF MICHIGAN POINT Point Line Area: Plant Entrance (Freight) Desc Category: Method of Collection: Address Matching-House Number

Tank ID: 1 **Closed in Ground** Tank Status: Capacity: 1500 Install Date: 01/01/1956 Product: Gasoline Remove Date: 04/21/1995 Tank Release Detection: Not reported Pipe Realease Detection: Not reported Piping Material: Bare Steel Piping Type: Suction: No Valve At Tank Construction Material: Asphalt Coated or Bare Steel Impressed Device: No

Tank ID:	2
Tank Status:	Closed in Ground
Capacity:	1500
Install Date:	01/01/1956
Product:	Gasoline
Remove Date:	04/21/1995
Tank Release Detection:	Not reported
Pipe Realease Detection	Not reported
Piping Material:	Bare Steel
Piping Type:	Suction: No Valve At Tank
Construction Material:	Asphalt Coated or Bare Steel
Impressed Device:	No

Tank ID:	3
Tank Status:	Closed in Ground
Capacity:	1500
Install Date:	01/01/1956
Product:	Gasoline
Remove Date:	04/21/1995
Tank Release Detection:	Not reported
Pipe Realease Detection:	Not reported
Piping Material:	Bare Steel
Piping Type:	Suction: No Valve At Tank
Construction Material:	Asphalt Coated or Bare Steel
Impressed Device:	No

4

Tank ID:

Database(s)

EDR ID Number **EPA ID Number**

FORMER MAX GOLDMAN TRUST PROPERTY (Continued)

Tank Status: Closed in Ground 1500 Capacity: Install Date: 01/01/1956 Product: Gasoline Remove Date: 04/21/1995 Tank Release Detection: Not reported Pipe Realease Detection: Not reported Piping Material: Bare Steel Piping Type: Suction: No Valve At Tank Construction Material: Asphalt Coated or Bare Steel Impressed Device: No

Tank ID:

Tank ID:	5
Tank Status:	Non-Registered Tank
Capacity:	550
Install Date:	Not reported
Product:	Non Regulated substance
Remove Date:	Not reported
Tank Release Detection:	Not reported
Pipe Realease Detection	: Not reported
Piping Material:	Unknown
Piping Type:	Not reported
Construction Material:	Unknown
Impressed Device:	No

O65 H AND K CAMPUS PROPERTIES ENE 212-216 SOUTH STATE STREET

1/4-1/2	ANN ARBOR, MI 48104
0.463 mi.	
2446 ft.	Site 3 of 3 in cluster O

Relative:

SHWS: Facility ID: 81000543 Higher Facility Status: Evaluation conducted Actual: Source: Not reported 874 ft. SAM Score: 27 SAM Score Date: 05/25/2005 Township: 02S Range: 06E Section: 29 Quarter: Not reported Quarter/Quarter: Not reported Pollutants: Not reported

66

North 1/4-1/2 0.464 mi. 2450 ft.

Relative: Lower	BEA: Secondary Address: BEA Number:	Not reported
Actual:	District:	Jackson
819 ft.	Date Received:	01/04/2002

110 MILLER

ANN ARBOR CITY, MI

N/A

SHWS S110126794

BEA S108084201 N/A

(Continued)

Submitter Name:

Petition Determination: Affirmed

MAP FINDINGS

Ann Arbor Real Estate Group LLC

Database(s)

EDR ID Number EPA ID Number

S108084201

	Petition Determination: Petition Disclosure: Category: Determination 20107A: Reviewer: Division Assigned:	1 No Hazardous Substance(s)		
67 NNE 1/4-1/2 0.499 mi. 2637 ft.	DE LONG BBQ PIT 314 DETROIT ST ANN ARBOR, MI 48104		LUST UST AUL BEA WDS	U003790732 N/A
Relative: Lower	LUST: Facility ID: Source:	00040666 STATE OF MICHIGAN		
Actual: 832 ft.	Owner Name: Owner Address: Owner City,St,Zip: Owner Contact: Owner Phone: Country: District: Site Name: Latitude: Longitude: Date of Collection: Method of Collection: Accuracy: Accuracy Value Unit: Horizontal Data: Point Line Area: Desc Category: Leak Number: Release Date: Substance Released: Release Status: Release Closed Date:	Mav Corporation Mav Corporation 484 Deer Street Plymouth, MI 48170 Not reported (734) 930-6700 USA Jackson District Office De Long Bbq Pit 42.28385 -83.74625 10/05/2004 Address Matching-House Number 100 FEET NAD83 POINT Plant Entrance (Freight) C-0160-01 03/14/2001 Other Closed 08/07/2001		
	UST: Facility ID: Facility Type: Latitude: Longitude: Owner Name: Owner Address: Owner Country: Owner Country: Owner Contact: Owner Phone: Contact: Contact Phone: Date of Collection: Accuracy: Accuracy Value Unit: Horizontal Datum:	00040666 CLOSED 42.28385 -83.74625 MAV CORPORATION 484 DEER STREET PLYMOUTH, MI 48170 USA Not reported (734) 930-6700 ROB ALDRICH (734) 930-6700 10/05/2004 100 FEET NAD83		

NAD83

Horizontal Datum:

Database(s)

EDR ID Number EPA ID Number

DE LONG BBQ PIT (Continued)

Source:	STATE OF MICHIGAN
Point Line Area:	POINT
Desc Category:	Plant Entrance (Freight)
Method of Collection:	Address Matching-House Number

Tank ID:	1
Tank Status:	Removed from Ground
Capacity:	1500
Install Date:	Not reported
Product:	Gasoline
Remove Date:	05/21/2001
Tank Release Detection:	Not reported
Pipe Realease Detection:	Not reported
Piping Material:	Unknown
Piping Type:	Not reported
Construction Material:	Asphalt Coated or Bare Steel
Impressed Device:	No

2
Removed from Ground
1500
Not reported
Gasoline
05/21/2001
Not reported
Not reported
Unknown
Not reported
Asphalt Coated or Bare Steel
No

Tank ID:	3
Tank Status:	Removed from Ground
Capacity:	10000
Install Date:	Not reported
Product:	Gasoline
Remove Date:	05/21/2001
Tank Release Detection:	Not reported
Pipe Realease Detection:	Not reported
Piping Material:	Unknown
Piping Type:	Not reported
Construction Material:	Asphalt Coated or Bare Steel
Impressed Device:	No

Tank ID:	4
Tank Status:	Closed in Ground
Capacity:	1500
Install Date:	Not reported
Product:	Gasoline
Remove Date:	06/16/2002
Tank Release Detection:	Not reported
Pipe Realease Detection:	Not reported
Piping Material:	Unknown
Piping Type:	Not reported

Database(s)

EDR ID Number EPA ID Number

U003790732

DE LONG BBQ PIT (Continued)

Date Received:

Submitter Name:

Petition Determination: Denied

03/07/2001

MAV Development Company

Construction Material:	Asphalt Coated or Bare Steel
Impressed Device:	No

AUL:

	Status:	Recorded	
	Site Name:	Not reported	
	Property:	Delong BBQ Pit	
	Land Use Restriction Type:	NCA	
	Program Type:	Part 213	
	Program Support Assigned User:	Nicholas Swartz	
	Program Support Assigned Date:	5/15/2009 12:05:	:03.167
	Legal Description Of Property:	Not reported	
	Based On The Deq Ref #:	12121304282	
	MDEQ Reference Number:	NCA-RRD-213-0)4-282
	Property Or Description Restricted Area:	DeLong BBQ Pit	
	Lead Division:	STD	
	File Name Of Hyperlinked Legal Doc:	U:\\KERMIT\\121	121304282.pdf
	Mapped Polygons Area In Acres:	5.380000000000	00001E-2
	Mapped Polygons Area In Square Miles:	0.0001	
	Date Data Entry Started:	5/15/2009 00:00:	:00
	Date Data Entry Finished:	5/15/2009 00:00:	:00
	Individual Or Staff Assoc With The Mapp	ing:	Nicholas Swartz
	Program Used To Map Restricted Featur	es:	ArcInfo 9.3 and IcoMap 4.2
	Map Comments:		Property polygon is NOT mapped in KERMIT as of 10/09/2008. LUR is
			mapped in KERMIT as of 20090515 - Nick Swartz
	Comment:		Request received on 7/16/2004. 6/26/08, C&E Section received corrected
			copies. 8/13/2008, Linda scanned for plotting and linking.
	Date Legal Paperwork Stamped/Filed/Re	gister Of Deeds:	7/23/2001 00:00:00
	Commercial I Land Use Restriction:	0	
	Commercial li Land Use Restriction:	0	
	Commercial lii Land Use Restriction:	1	
	Commercial Iv Land Use Restriction:	1	
	Industrial Land Use Restriction:	0	
	Residential Land Use Restriction:	0	
	Recreational Land Use Restriction:	0	
	Multiple Land-Use Restrictions:	0	
	Site Specific Restrictions:	0	
	Groundwater Consumption Restrictions:	0	
	Groundwater Contact Restrictions:	0	
	Special Well Construction Requirements	: 0	
	Special Building Restrictions:	0	
	Excavation And Soil Movement Restriction	ons:	0
	Soil Movement Requirements:		0
	There Is A Restriction On All Constructio	n:	0
	Monitoring Well Protected, No Tampering	g Or Removal:	0
	There Is An Exposure Barrier In Place:	-	0
	There Is A Health And Safety Plan:		0
	There Is A Permanent Marker On The Si	te:	0
В	EA:		
	Secondary Address: Not reported		
	BEA Number: 279		
	District: Jackson		

Map ID		MAP FINDINGS		
Direction Distance Elevation	Site		Database(s)	EDR ID Number EPA ID Number
	DE LONG BBQ PIT (Contin	ued)		U003790732
	Petition Disclosure:	1 No Hozardovo Substance/o)		
	Category: Determination 20107A: Reviewer:			
	Division Assigned:	massonp Storage Tank Division		
	WDS:			
	Site Id: WMD Id:	MIK219723194 463439		
	Site Specific Name: Mailing Address:	M A V DEVELOPMENT CO 314 DETROIT ST		
	Mailing City/State/Zip: Mailing County:	48104 WASHTENAW		
	Walling County.	W.G.H.LIWW		
68	CITY GAS WORKS		EDR MGP	1008408080
NNE 1/2-1	BEAKES STREET ANN ARBOR, MI 48104			N/A
0.794 mi.				
4193 ft.				
4193 ft. Relative: Lower	Manufactured Gas Plants:	Alternate Name: ANN ARBOR GAS CO. No additional informat	tion available	
Relative:	Manufactured Gas Plants:		tion available	
Relative: Lower Actual:	Manufactured Gas Plants:	Alternate Name:ANN ARBOR GAS CO. No additional informat	DEL SHWS	U000266410 N/A
Relative: Lower Actual: 783 ft. 69 West 1/2-1 0.821 mi.		Alternate Name:ANN ARBOR GAS CO. No additional informat		U000266410 N/A
Relative: Lower Actual: 783 ft. 69 West 1/2-1	MONTGOMERY PUMPING S 432 MONTGOMERY ANN ARBOR, MI 48107 DELETED HWS:	Alternate Name:ANN ARBOR GAS CO. No additional informat	DEL SHWS LUST UST	
Relative: Lower Actual: 783 ft. 69 West 1/2-1 0.821 mi. 4333 ft. Relative: Higher	MONTGOMERY PUMPING S 432 MONTGOMERY ANN ARBOR, MI 48107 DELETED HWS: Facility ID: 8100	Alternate Name:ANN ARBOR GAS CO. No additional informat	DEL SHWS LUST UST	
Relative: Lower Actual: 783 ft. 69 West 1/2-1 0.821 mi. 4333 ft. Relative:	MONTGOMERY PUMPING S 432 MONTGOMERY ANN ARBOR, MI 48107 DELETED HWS: Facility ID: 8100 Status: Delis	Alternate Name:ANN ARBOR GAS CO. No additional informat	DEL SHWS LUST UST	
Relative: Lower Actual: 783 ft. 69 West 1/2-1 0.821 mi. 4333 ft. Relative: Higher Actual:	MONTGOMERY PUMPING S 432 MONTGOMERY ANN ARBOR, MI 48107 DELETED HWS: Facility ID: 8100 Status: Delis LUST: Facility ID:	Alternate Name:ANN ARBOR GAS CO. No additional informat STATION 0314 ted - no longer meets criteria specified in rules 00010243	DEL SHWS LUST UST	
Relative: Lower Actual: 783 ft. 69 West 1/2-1 0.821 mi. 4333 ft. Relative: Higher Actual:	MONTGOMERY PUMPING S 432 MONTGOMERY ANN ARBOR, MI 48107 DELETED HWS: Facility ID: 8100 Status: Delis LUST:	Alternate Name:ANN ARBOR GAS CO. No additional informat STATION 0314 ted - no longer meets criteria specified in rules	DEL SHWS LUST UST	
Relative: Lower Actual: 783 ft. 69 West 1/2-1 0.821 mi. 4333 ft. Relative: Higher Actual:	MONTGOMERY PUMPING S 432 MONTGOMERY ANN ARBOR, MI 48107 DELETED HWS: Facility ID: 8100 Status: Delis LUST: Facility ID: Source: Owner Name: Owner Address:	Alternate Name:ANN ARBOR GAS CO. No additional informat STATION 0314 ted - no longer meets criteria specified in rules 00010243 STATE OF MICHIGAN City of Ann Arbor PO Box 8647 100 N Fifth Ave	DEL SHWS LUST UST	
Relative: Lower Actual: 783 ft. 69 West 1/2-1 0.821 mi. 4333 ft. Relative: Higher Actual:	MONTGOMERY PUMPING S 432 MONTGOMERY ANN ARBOR, MI 48107 DELETED HWS: Facility ID: 8100 Status: Delis LUST: Facility ID: Source: Owner Name:	Alternate Name:ANN ARBOR GAS CO. No additional informat STATION 0314 ted - no longer meets criteria specified in rules 00010243 STATE OF MICHIGAN City of Ann Arbor	DEL SHWS LUST UST	
Relative: Lower Actual: 783 ft. 69 West 1/2-1 0.821 mi. 4333 ft. Relative: Higher Actual:	MONTGOMERY PUMPING S 432 MONTGOMERY ANN ARBOR, MI 48107 DELETED HWS: Facility ID: 8100 Status: Delis LUST: Facility ID: Source: Owner Name: Owner Address: Owner City, St, Zip: Owner Contact: Owner Phone:	Alternate Name:ANN ARBOR GAS CO. No additional informat STATION 0314 ted - no longer meets criteria specified in rules 00010243 STATE OF MICHIGAN City of Ann Arbor PO Box 8647 100 N Fifth Ave Ann Arbor, MI 48107 Not reported (734) 794-6000	DEL SHWS LUST UST	
Relative: Lower Actual: 783 ft. 69 West 1/2-1 0.821 mi. 4333 ft. Relative: Higher Actual:	MONTGOMERY PUMPING S 432 MONTGOMERY ANN ARBOR, MI 48107 DELETED HWS: Facility ID: 8100 Status: Delis LUST: Facility ID: Source: Owner Name: Owner Address: Owner City, St, Zip: Owner Contact:	Alternate Name:ANN ARBOR GAS CO. No additional informat STATION 0314 ted - no longer meets criteria specified in rules 00010243 STATE OF MICHIGAN City of Ann Arbor PO Box 8647 100 N Fifth Ave Ann Arbor, MI 48107 Not reported	DEL SHWS LUST UST	
Relative: Lower Actual: 783 ft. 69 West 1/2-1 0.821 mi. 4333 ft. Relative: Higher Actual:	MONTGOMERY PUMPING S 432 MONTGOMERY ANN ARBOR, MI 48107 DELETED HWS: Facility ID: 8100 Status: Delis LUST: Facility ID: 8100 Status: Delis LUST: Facility ID: Source: Owner Name: Owner Address: Owner City, St, Zip: Owner Contact: Owner Contact: Owner Phone: Country: District: Site Name:	Alternate Name:ANN ARBOR GAS CO. No additional informat STATION 0314 ted - no longer meets criteria specified in rules 00010243 STATE OF MICHIGAN City of Ann Arbor PO Box 8647 100 N Fifth Ave Ann Arbor, MI 48107 Not reported (734) 794-6000 USA Jackson District Office Ann Arbor, Montgomery Pumping St	DEL SHWS LUST UST	
Relative: Lower Actual: 783 ft. 69 West 1/2-1 0.821 mi. 4333 ft. Relative: Higher Actual:	MONTGOMERY PUMPING S 432 MONTGOMERY ANN ARBOR, MI 48107 DELETED HWS: Facility ID: 8100 Status: Delis LUST: Facility ID: Source: Owner Name: Owner Address: Owner City, St, Zip: Owner Contact: Owner Phone: Country: District:	Alternate Name:ANN ARBOR GAS CO. No additional informat STATION 0314 ted - no longer meets criteria specified in rules 00010243 STATE OF MICHIGAN City of Ann Arbor PO Box 8647 100 N Fifth Ave Ann Arbor, MI 48107 Not reported (734) 794-6000 USA Jackson District Office	DEL SHWS LUST UST	
Relative: Lower Actual: 783 ft. 69 West 1/2-1 0.821 mi. 4333 ft. Relative: Higher Actual:	MONTGOMERY PUMPING S 432 MONTGOMERY ANN ARBOR, MI 48107 DELETED HWS: Facility ID: 8100 Status: Delis LUST: Facility ID: 8100 Status: Delis LUST: Facility ID: Source: Owner Name: Owner Address: Owner City,St,Zip: Owner Contact: Owner Chone: Country: District: Site Name: Latitude: Longitude: Date of Collection:	Alternate Name:ANN ARBOR GAS CO. No additional informat STATION 0314 ted - no longer meets criteria specified in rules 00010243 STATE OF MICHIGAN City of Ann Arbor PO Box 8647 100 N Fifth Ave Ann Arbor, MI 48107 Not reported (734) 794-6000 USA Jackson District Office Ann Arbor, Montgomery Pumping St 42.27864 -83.76463 01/11/2001	DEL SHWS LUST UST	
Relative: Lower Actual: 783 ft. 69 West 1/2-1 0.821 mi. 4333 ft. Relative: Higher Actual:	MONTGOMERY PUMPING S 432 MONTGOMERY ANN ARBOR, MI 48107 DELETED HWS: Facility ID: 8100 Status: Delis LUST: Facility ID: 8100 Status: Delis LUST: Facility ID: Source: Owner Name: Owner Address: Owner City,St,Zip: Owner Contact: Owner Chone: Country: District: Site Name: Latitude: Longitude: Date of Collection: Method of Collection:	Alternate Name:ANN ARBOR GAS CO. No additional informat STATION 0314 ted - no longer meets criteria specified in rules 00010243 STATE OF MICHIGAN City of Ann Arbor PO Box 8647 100 N Fifth Ave Ann Arbor, MI 48107 Not reported (734) 794-6000 USA Jackson District Office Ann Arbor, Montgomery Pumping St 42.27864 -83.76463 01/11/2001 Address Matching-House Number	DEL SHWS LUST UST	
Relative: Lower Actual: 783 ft. 69 West 1/2-1 0.821 mi. 4333 ft. Relative: Higher Actual:	MONTGOMERY PUMPING S 432 MONTGOMERY ANN ARBOR, MI 48107 DELETED HWS: Facility ID: 8100 Status: Delis LUST: Facility ID: 8100 Status: Delis LUST: Facility ID: Source: Owner Name: Owner Address: Owner City,St,Zip: Owner Contact: Owner Phone: Country: District: Site Name: Latitude: Longitude: Date of Collection: Method of Collection: Accuracy: Accuracy Value Unit:	Alternate Name:ANN ARBOR GAS CO. No additional informat STATION 0314 ted - no longer meets criteria specified in rules 00010243 STATE OF MICHIGAN City of Ann Arbor PO Box 8647 100 N Fifth Ave Ann Arbor, MI 48107 Not reported (734) 794-6000 USA Jackson District Office Ann Arbor, Montgomery Pumping St 42.27864 -83.76463 01/11/2001 Address Matching-House Number 100 FEET	DEL SHWS LUST UST	
Relative: Lower Actual: 783 ft. 69 West 1/2-1 0.821 mi. 4333 ft. Relative: Higher Actual:	MONTGOMERY PUMPING S 432 MONTGOMERY ANN ARBOR, MI 48107 DELETED HWS: Facility ID: 8100 Status: Delis LUST: Facility ID: 8100 Status: Delis LUST: Facility ID: Source: Owner Name: Owner Address: Owner City, St, Zip: Owner Contact: Owner Phone: Country: District: Site Name: Latitude: Longitude: Date of Collection: Method of Collection: Accuracy:	Alternate Name:ANN ARBOR GAS CO. No additional informat STATION 0314 ted - no longer meets criteria specified in rules 00010243 STATE OF MICHIGAN City of Ann Arbor PO Box 8647 100 N Fifth Ave Ann Arbor, MI 48107 Not reported (734) 794-6000 USA Jackson District Office Ann Arbor, Montgomery Pumping St 42.27864 -83.76463 01/11/2001 Address Matching-House Number 100	DEL SHWS LUST UST	

Database(s)

EDR ID Number EPA ID Number

MONTGOMERY PUMPING STATION (Continued)

Leak Number: Release Date: Substance Released: Release Status: Release Closed Date:	C-2234-91 10/11/1991 Unknown Closed 08/20/1992
UST:	
Facility ID: Facility Type: Latitude: Longitude: Owner Name: Owner Address: Owner City,St,Zip: Owner Country: Owner Contact: Owner Phone: Contact: Contact Phone: Date of Collection: Accuracy: Accuracy: Accuracy Value Unit: Horizontal Datum: Source: Point Line Area: Desc Category: Method of Collection:	00010243 CLOSED 42.27864 -83.76463 CITY OF ANN ARBOR PO BOX 8647 100 N FIFTH AVE ANN ARBOR, MI 48107 USA Not reported (734) 794-6000 DANIEL J. CULLEN (734) 994-6696 01/11/2001 100 FEET NAD83 STATE OF MICHIGAN POINT Plant Entrance (Freight) Address Matching-House Number
	Address Matching-House Number
Tank ID: Tank Status: Capacity: Install Date: Product: Remove Date: Tank Release Detection: Pipe Realease Detection: Piping Material: Piping Type: Construction Material: Impressed Device:	•

WDS:

Site Id:	MIG000029069
WMD Id:	448371
Site Specific Name:	CITY OF ANN ARBOR
Mailing Address:	432 MONTGOMERY AVE
Mailing City/State/Zip:	48103
Mailing County:	WASHTENAW

Database(s)

EDR ID Number EPA ID Number

70 North 1/2-1 0.848 mi. 4478 ft.	815 WILDT ST 815 WILDT ST. ANN ARBOR, MI 48103	SHWS BEA WDS	S105768029 N/A
Relative: Lower Actual: 804 ft.	SHWS:Facility ID:81000560Facility Status:Evaluation conductedSource:Not reportedSAM Score:29SAM Score Date:06/02/2005Township:02SRange:06ESection:20Quarter:Not reportedQuarter:Not reportedPollutants:Not reported		
	BEA: Secondary Address: Ann Arbor, MI BEA Number: 295 District: Jackson Date Received: 06/07/2001 Submitter Name: Wildt LLC Petition Determination: Affirmed Petition Disclosure: 1 Category: No Hazardous Substance(s) Determination 20107A: No Request Reviewer: lipinskl Division Assigned: Environmental Response Division WDS: Site Id: MIG000004678 WMD Id: 458532 Site Specific Name: ANN ARBOR BEARING & MFG CO Mailing Address: 815 WILDT ST Mailing County: WASHTENAW		
71 North 1/2-1 0.883 mi. 4662 ft.	ALLEN CREEK DRAIN 912 N MAIN ST ANN ARBOR, MI	SHWS WDS	S103086312 N/A
Relative: Lower Actual: 782 ft.	SHWS:Facility ID:81000094Facility Status:Interim Response in progressSource:Not reportedSAM Score:28SAM Score Date:06/18/2004Township:02SRange:06ESection:20Quarter:SEQuarter:SEPollutants:Benzene; Ethylbenzene; Toluene; Xylenes		

Database(s)

EDR ID Number EPA ID Number

	ALLEN CREEK DRAIN (Continue		S103086312	
	WDS: Site Id: WMD Id: Site Specific Name: Mailing Address: Mailing City/State/Zip: Mailing County:	MIG000043698 426688 SHEFFIELD PHARMACEUTICALS 912 N MAIN ST 48104 WASHTENAW		
72 NNE 1/2-1 0.935 mi. 4936 ft.	MICH CON BROADWAY ST 841 BROADWAY STREET ANN ARBOR, MI 48105		Shws Brownfields Wds	S108417361 N/A
Relative: Lower	SHWS: Facility ID: 81000025			
Actual: 761 ft.	Facility Status:Interim ReSource:PetroleumSAM Score:44SAM Score Date:07/14/2004Township:02SRange:06ESection:20Quarter:SWQuarter/Quarter:SE	& Coal Products		
	BROWNFIELD: Facility ID: Region: Status: Properry Use: Use at Time of Listing: BEA: Ernie Id Number:	Not reported 1 Not reported Not reported No 81000025		
	WDS: Site Id: WMD Id: Site Specific Name: Mailing Address: Mailing City/State/Zip: Mailing County:	MIR000019620 411146 DTE ENERGY/MICHCON BROADWAY STATION 1 ENERGY PLZ 48226 WAYNE		
	Site Id: WMD Id: Site Specific Name: Mailing Address: Mailing City/State/Zip: Mailing County:	MIG000043564 441690 WASHTENAW COUNTY DRAIN COMM 841 BROADWAY ST 48105 WASHTENAW		

Map ID Direction		MAP FINDINGS		
Distance Elevation	Site		Database(s)	EDR ID Number EPA ID Number
73 NNE 1/2-1 0.980 mi. 5177 ft.	THE ANN ARBOR GAS CO BROADWAY STREET ANN ARBOR, MI 48104		EDR MGP	1008408081 N/A
Relative: Lower	Manufactured Gas Plants:	Alternate Name: THE WASHTENAW GAS CO. The former utilizing both the coal carbonization and carburetted water g		luced gas

operated from approximately 1899 to the early 1940s

L.

Actual: 781 ft. Count: 24 records.

ORPHAN SUMMARY

City	EDR ID	Site Name	Site Address	Zip	Database(s)
ANN ARBOR	U000266166	SHELL STATION	1251ST N MAPLE & MILLER		LUST, UST
ANN ARBOR	U000266169	MARATHON UNIT #1793	1300TH N MAPLE & MILLER		LUST, UST
ANN ARBOR	S110126793	HIDEAWAY LANE	2000TH & 2018 TRAVER RD	48104	SHWS
ANN ARBOR	S109094187		202ND & S DIVISION	48104	BEA
ANN ARBOR	S107812200		2235TH & S STATE	48104	BEA
ANN ARBOR	S112241521	UNKNOWN	2565TH & S 2601ST STATE ST	48104	BEA
ANN ARBOR	S107031682		S 331ST & S 5TH	48104	BEA
ANN ARBOR	1011854970	202 AND 212 SOUTH DIVISION	202 AND 212 SOUTH DIVISION	48104	US BROWNFIELDS, FINDS
ANN ARBOR	S103086285	MICH CON BEAKES ST	BEAKES & SUMMIT STS	48104	SHWS
ANN ARBOR	1015731350	M14 ROLLOVER	S BOUND RAMP	48103	CERCLIS
ANN ARBOR	S107031683	EATON CORP - ANN ARBOR	SW COR OF FIRST S & W LIBERTY	48103	BEA
ANN ARBOR	S103595056	UNIV OF MICH HOSPITAL FULLER RD	FULLER RD	48103	SHWS
ANN ARBOR	S103095426	UM NORTH CAMPUS LANDFILL AREA	HURON PKWY	48104	SHWS
ANN ARBOR	U000266453	ST JOSEPH MERCY HEALTH SYSTEM	5301 E HURON RIVER DR	48105	LUST, UST
ANN ARBOR	1011862613	COUNTY OF WASHTENAW ROAD COMMISSI	LIBERTY ROAD NEAR HONEY RUN	48103	RCRA NonGen / NLR
ANN ARBOR	U004182007	LIBERTY STREET	221 W LIBERTY	48103	UST
ANN ARBOR	S110532133	MADISON & MAIN STREETS	MADISON & MAIN STS		BROWNFIELDS
ANN ARBOR	S110482796		626 N MAIN	48103	BEA
ANN ARBOR	U003758877	ANN ARBOR PIPE & SUPPLY	20295 STATE		LUST, UST
ANN ARBOR	S103595047	AVFUEL BULK FACILITY	STATE AND ELLSWORTH RDS	48104	SHWS
ANN ARBOR	S109845799	BRIARWOOD SERVICE CENTER-AMOCO	3230 S STATE ST	48104	AUL
ANN ARBOR	1001202468	MI DEPT/TRANSPORTATION	USHY 23 UNDERANNARBORPLYMOUTH	48105	RCRA NonGen / NLR, FINDS
ANN ARBOR	1003871798	UNIVERSITY OF MICHIGAN LANDFILL #1	WASHINGTON HTS	48104	CERC-NFRAP
ANN ARBOR	S103595057	UNIVERSITY OF MICH LF NO 1	WASHINGTON HTS	48104	SHWS

_

GOVERNMENT RECORDS SEARCHED / DATA CURRENCY TRACKING

To maintain currency of the following federal and state databases, EDR contacts the appropriate governmental agency on a monthly or quarterly basis, as required.

Number of Days to Update: Provides confirmation that EDR is reporting records that have been updated within 90 days from the date the government agency made the information available to the public.

STANDARD ENVIRONMENTAL RECORDS

Federal NPL site list

NPL: National Priority List

National Priorities List (Superfund). The NPL is a subset of CERCLIS and identifies over 1,200 sites for priority cleanup under the Superfund Program. NPL sites may encompass relatively large areas. As such, EDR provides polygon coverage for over 1,000 NPL site boundaries produced by EPA's Environmental Photographic Interpretation Center (EPIC) and regional EPA offices.

Date of Government Version: 02/01/2013 Date Data Arrived at EDR: 03/01/2013 Date Made Active in Reports: 03/13/2013 Number of Days to Update: 12 Source: EPA Telephone: N/A Last EDR Contact: 04/10/2013 Next Scheduled EDR Contact: 07/22/2013 Data Release Frequency: Quarterly

NPL Site Boundaries

Sources:

EPA's Environmental Photographic Interpretation Center (EPIC) Telephone: 202-564-7333

EPA Region 1 Telephone 617-918-1143

EPA Region 3 Telephone 215-814-5418

EPA Region 4 Telephone 404-562-8033

EPA Region 5 Telephone 312-886-6686

EPA Region 10 Telephone 206-553-8665

Proposed NPL: Proposed National Priority List Sites

A site that has been proposed for listing on the National Priorities List through the issuance of a proposed rule in the Federal Register. EPA then accepts public comments on the site, responds to the comments, and places on the NPL those sites that continue to meet the requirements for listing.

EPA Region 6

EPA Region 7

EPA Region 8

EPA Region 9

Telephone: 214-655-6659

Telephone: 913-551-7247

Telephone: 303-312-6774

Telephone: 415-947-4246

Date of Government Version: 02/01/2013 Date Data Arrived at EDR: 03/01/2013 Date Made Active in Reports: 03/13/2013 Number of Days to Update: 12 Source: EPA Telephone: N/A Last EDR Contact: 04/10/2013 Next Scheduled EDR Contact: 07/22/2013 Data Release Frequency: Quarterly

NPL LIENS: Federal Superfund Liens

Federal Superfund Liens. Under the authority granted the USEPA by CERCLA of 1980, the USEPA has the authority to file liens against real property in order to recover remedial action expenditures or when the property owner received notification of potential liability. USEPA compiles a listing of filed notices of Superfund Liens.

Date of Government Version: 10/15/1991 Date Data Arrived at EDR: 02/02/1994 Date Made Active in Reports: 03/30/1994 Number of Days to Update: 56 Source: EPA Telephone: 202-564-4267 Last EDR Contact: 08/15/2011 Next Scheduled EDR Contact: 11/28/2011 Data Release Frequency: No Update Planned

Federal Delisted NPL site list

DELISTED NPL: National Priority List Deletions

The National Oil and Hazardous Substances Pollution Contingency Plan (NCP) establishes the criteria that the EPA uses to delete sites from the NPL. In accordance with 40 CFR 300.425.(e), sites may be deleted from the NPL where no further response is appropriate.

Date of Government Version: 02/01/2013 Date Data Arrived at EDR: 03/01/2013 Date Made Active in Reports: 03/13/2013 Number of Days to Update: 12 Source: EPA Telephone: N/A Last EDR Contact: 04/10/2013 Next Scheduled EDR Contact: 07/22/2013 Data Release Frequency: Quarterly

Federal CERCLIS list

CERCLIS: Comprehensive Environmental Response, Compensation, and Liability Information System CERCLIS contains data on potentially hazardous waste sites that have been reported to the USEPA by states, municipalities, private companies and private persons, pursuant to Section 103 of the Comprehensive Environmental Response, Compensation, and Liability Act (CERCLA). CERCLIS contains sites which are either proposed to or on the National Priorities List (NPL) and sites which are in the screening and assessment phase for possible inclusion on the NPL.

Date of Government Version: 02/04/2013 Date Data Arrived at EDR: 03/01/2013 Date Made Active in Reports: 03/13/2013 Number of Days to Update: 12 Source: EPA Telephone: 703-412-9810 Last EDR Contact: 04/05/2013 Next Scheduled EDR Contact: 06/10/2013 Data Release Frequency: Quarterly

FEDERAL FACILITY: Federal Facility Site Information listing

A listing of National Priority List (NPL) and Base Realignment and Closure (BRAC) sites found in the Comprehensive Environmental Response, Compensation and Liability Information System (CERCLIS) Database where EPA Federal Facilities Restoration and Reuse Office is involved in cleanup activities.

Date of Government Version: 07/31/2012 Date Data Arrived at EDR: 10/09/2012 Date Made Active in Reports: 12/20/2012 Number of Days to Update: 72 Source: Environmental Protection Agency Telephone: 703-603-8704 Last EDR Contact: 04/10/2013 Next Scheduled EDR Contact: 07/22/2013 Data Release Frequency: Varies

Federal CERCLIS NFRAP site List

CERCLIS-NFRAP: CERCLIS No Further Remedial Action Planned

Archived sites are sites that have been removed and archived from the inventory of CERCLIS sites. Archived status indicates that, to the best of EPA's knowledge, assessment at a site has been completed and that EPA has determined no further steps will be taken to list this site on the National Priorities List (NPL), unless information indicates this decision was not appropriate or other considerations require a recommendation for listing at a later time. This decision does not necessarily mean that there is no hazard associated with a given site; it only means that, based upon available information, the location is not judged to be a potential NPL site.

Date of Government Version: 02/05/2013 Date Data Arrived at EDR: 03/01/2013 Date Made Active in Reports: 03/13/2013 Number of Days to Update: 12 Source: EPA Telephone: 703-412-9810 Last EDR Contact: 04/05/2013 Next Scheduled EDR Contact: 03/11/2013 Data Release Frequency: Quarterly

Federal RCRA CORRACTS facilities list

CORRACTS: Corrective Action Report

CORRACTS identifies hazardous waste handlers with RCRA corrective action activity.

GOVERNMENT RECORDS SEARCHED / DATA CURRENCY TRACKING

Date of Government Version: 02/12/2013 Date Data Arrived at EDR: 02/21/2013 Date Made Active in Reports: 02/27/2013 Number of Days to Update: 6 Source: EPA Telephone: 800-424-9346 Last EDR Contact: 04/03/2013 Next Scheduled EDR Contact: 07/15/2013 Data Release Frequency: Quarterly

Federal RCRA non-CORRACTS TSD facilities list

RCRA-TSDF: RCRA - Treatment, Storage and Disposal

RCRAInfo is EPA's comprehensive information system, providing access to data supporting the Resource Conservation and Recovery Act (RCRA) of 1976 and the Hazardous and Solid Waste Amendments (HSWA) of 1984. The database includes selective information on sites which generate, transport, store, treat and/or dispose of hazardous waste as defined by the Resource Conservation and Recovery Act (RCRA). Transporters are individuals or entities that move hazardous waste from the generator offsite to a facility that can recycle, treat, store, or dispose of the waste. TSDFs treat, store, or dispose of the waste.

Date of Government Version: 02/12/2013 Date Data Arrived at EDR: 02/15/2013 Date Made Active in Reports: 02/27/2013 Number of Days to Update: 12 Source: Environmental Protection Agency Telephone: 312-886-6186 Last EDR Contact: 04/03/2013 Next Scheduled EDR Contact: 07/15/2013 Data Release Frequency: Quarterly

Federal RCRA generators list

RCRA-LQG: RCRA - Large Quantity Generators

RCRAInfo is EPA's comprehensive information system, providing access to data supporting the Resource Conservation and Recovery Act (RCRA) of 1976 and the Hazardous and Solid Waste Amendments (HSWA) of 1984. The database includes selective information on sites which generate, transport, store, treat and/or dispose of hazardous waste as defined by the Resource Conservation and Recovery Act (RCRA). Large quantity generators (LQGs) generate over 1,000 kilograms (kg) of hazardous waste, or over 1 kg of acutely hazardous waste per month.

Date of Government Version: 02/12/2013 Date Data Arrived at EDR: 02/15/2013 Date Made Active in Reports: 02/27/2013 Number of Days to Update: 12 Source: Environmental Protection Agency Telephone: 312-886-6186 Last EDR Contact: 04/03/2013 Next Scheduled EDR Contact: 07/15/2013 Data Release Frequency: Quarterly

RCRA-SQG: RCRA - Small Quantity Generators

RCRAInfo is EPA's comprehensive information system, providing access to data supporting the Resource Conservation and Recovery Act (RCRA) of 1976 and the Hazardous and Solid Waste Amendments (HSWA) of 1984. The database includes selective information on sites which generate, transport, store, treat and/or dispose of hazardous waste as defined by the Resource Conservation and Recovery Act (RCRA). Small quantity generators (SQGs) generate between 100 kg and 1,000 kg of hazardous waste per month.

Date of Government Version: 02/12/2013 Date Data Arrived at EDR: 02/15/2013 Date Made Active in Reports: 02/27/2013 Number of Days to Update: 12 Source: Environmental Protection Agency Telephone: 312-886-6186 Last EDR Contact: 04/03/2013 Next Scheduled EDR Contact: 07/15/2013 Data Release Frequency: Quarterly

RCRA-CESQG: RCRA - Conditionally Exempt Small Quantity Generators

RCRAInfo is EPA's comprehensive information system, providing access to data supporting the Resource Conservation and Recovery Act (RCRA) of 1976 and the Hazardous and Solid Waste Amendments (HSWA) of 1984. The database includes selective information on sites which generate, transport, store, treat and/or dispose of hazardous waste as defined by the Resource Conservation and Recovery Act (RCRA). Conditionally exempt small quantity generators (CESQGs) generate less than 100 kg of hazardous waste, or less than 1 kg of acutely hazardous waste per month.

Date of Government Version: 02/12/2013 Date Data Arrived at EDR: 02/15/2013 Date Made Active in Reports: 02/27/2013 Number of Days to Update: 12 Source: Environmental Protection Agency Telephone: 312-886-6186 Last EDR Contact: 04/03/2013 Next Scheduled EDR Contact: 07/15/2013 Data Release Frequency: Varies

Federal institutional controls / engineering controls registries

US ENG CONTROLS: Engineering Controls Sites List

A listing of sites with engineering controls in place. Engineering controls include various forms of caps, building foundations, liners, and treatment methods to create pathway elimination for regulated substances to enter environmental media or effect human health.

Date of Government Version: 12/19/2012	Source: Environmental Protection Agency
Date Data Arrived at EDR: 12/26/2012	Telephone: 703-603-0695
Date Made Active in Reports: 02/27/2013	Last EDR Contact: 03/11/2013
Number of Days to Update: 63	Next Scheduled EDR Contact: 06/24/2013
	Data Release Frequency: Varies

US INST CONTROL: Sites with Institutional Controls

A listing of sites with institutional controls in place. Institutional controls include administrative measures, such as groundwater use restrictions, construction restrictions, property use restrictions, and post remediation care requirements intended to prevent exposure to contaminants remaining on site. Deed restrictions are generally required as part of the institutional controls.

Date of Government Version: 12/19/2012 Date Data Arrived at EDR: 12/26/2012 Date Made Active in Reports: 02/27/2013 Number of Days to Update: 63 Source: Environmental Protection Agency Telephone: 703-603-0695 Last EDR Contact: 03/11/2013 Next Scheduled EDR Contact: 06/24/2013 Data Release Frequency: Varies

LUCIS: Land Use Control Information System

LUCIS contains records of land use control information pertaining to the former Navy Base Realignment and Closure properties.

Date of Government Version: 12/09/2005 Date Data Arrived at EDR: 12/11/2006 Date Made Active in Reports: 01/11/2007 Number of Days to Update: 31 Source: Department of the Navy Telephone: 843-820-7326 Last EDR Contact: 02/18/2013 Next Scheduled EDR Contact: 06/03/2013 Data Release Frequency: Varies

Federal ERNS list

ERNS: Emergency Response Notification System

Emergency Response Notification System. ERNS records and stores information on reported releases of oil and hazardous substances.

Date of Government Version: 12/31/2012 Date Data Arrived at EDR: 01/17/2013 Date Made Active in Reports: 02/15/2013 Number of Days to Update: 29 Source: National Response Center, United States Coast Guard Telephone: 202-267-2180 Last EDR Contact: 04/02/2013 Next Scheduled EDR Contact: 07/15/2013 Data Release Frequency: Annually

State- and tribal - equivalent CERCLIS

SHWS: Contaminated Sites

State Hazardous Waste Sites. State hazardous waste site records are the states' equivalent to CERCLIS. These sites may or may not already be listed on the federal CERCLIS list. Priority sites planned for cleanup using state funds (state equivalent of Superfund) are identified along with sites where cleanup will be paid for by potentially responsible parties. Available information varies by state.

Date of Government Version: 01/28/2013	Source: Department of Natural Resources & Environment
Date Data Arrived at EDR: 01/30/2013	Telephone: 517-373-9541
Date Made Active in Reports: 02/28/2013	Last EDR Contact: 01/30/2013
Number of Days to Update: 29	Next Scheduled EDR Contact: 05/13/2013
	Data Release Frequency: Semi-Annually

State and tribal landfill and/or solid waste disposal site lists

SWF/LF: Solid Waste Facilities Database

Solid Waste Facilities/Landfill Sites. SWF/LF type records typically contain an inventory of solid waste disposal facilities or landfills in a particular state. Depending on the state, these may be active or inactive facilities or open dumps that failed to meet RCRA Subtitle D Section 4004 criteria for solid waste landfills or disposal sites.

Date of Government Version: 01/03/2013	Source: Department of Natural Resources & Environment
Date Data Arrived at EDR: 01/03/2013	Telephone: 517-335-4035
Date Made Active in Reports: 01/14/2013	Last EDR Contact: 04/02/2013
Number of Days to Update: 11	Next Scheduled EDR Contact: 07/15/2013
	Data Release Frequency: Semi-Annually

State and tribal leaking storage tank lists

LUST: Leaking Underground Storage Tank Sites Leaking Underground Storage Tank Incident Reports. LUST records contain an inventory of reported leaking underground storage tank incidents. Not all states maintain these records, and the information stored varies by state.

Date of Government Version: 02/01/2013	Source: Department of Natural Resources & Environment
Date Data Arrived at EDR: 02/19/2013	Telephone: 517-373-9837
Date Made Active in Reports: 03/29/2013	Last EDR Contact: 02/19/2013
Number of Days to Update: 38	Next Scheduled EDR Contact: 06/03/2013
	Data Release Frequency: Annually

INDIAN LUST R9: Leaking Underground Storage Tanks on Indian Land LUSTs on Indian land in Arizona, California, New Mexico and Nevada

Date of Government Version: 03/01/2013 Date Data Arrived at EDR: 03/01/2013 Date Made Active in Reports: 04/12/2013 Number of Days to Update: 42 Source: Environmental Protection Agency Telephone: 415-972-3372 Last EDR Contact: 04/29/2013 Next Scheduled EDR Contact: 08/12/2013 Data Release Frequency: Quarterly

INDIAN LUST R7: Leaking Underground Storage Tanks on Indian Land LUSTs on Indian land in Iowa, Kansas, and Nebraska

Date of Government Version: 12/31/2012	Source: EPA Region 7
Date Data Arrived at EDR: 02/28/2013	Telephone: 913-551-7003
Date Made Active in Reports: 04/12/2013	Last EDR Contact: 04/29/2013
Number of Days to Update: 43	Next Scheduled EDR Contact: 08/12/2013
	Data Release Frequency: Varies

INDIAN LUST R6: Leaking Underground Storage Tanks on Indian Land LUSTs on Indian land in New Mexico and Oklahoma.

Date of Government Version: 09/12/2011 Date Data Arrived at EDR: 09/13/2011 Date Made Active in Reports: 11/11/2011 Number of Days to Update: 59 Source: EPA Region 6 Telephone: 214-665-6597 Last EDR Contact: 04/29/2013 Next Scheduled EDR Contact: 08/12/2013 Data Release Frequency: Varies

INDIAN LUST R10: Leaking Underground Storage Tanks on Indian Land LUSTs on Indian land in Alaska, Idaho, Oregon and Washington.

Date of Government Version: 02/05/2013	Source: EPA Region 10
Date Data Arrived at EDR: 02/06/2013	Telephone: 206-553-2857
Date Made Active in Reports: 04/12/2013	Last EDR Contact: 04/29/2013
Number of Days to Update: 65	Next Scheduled EDR Contact: 08/12/2013
	Data Release Frequency: Quarterly

GOVERNMENT RECORDS SEARCHED / DATA CURRENCY TRACKING

INDIAN LUST R8: Leaking Underground Storage Tanks on Indian Land LUSTs on Indian land in Colorado, Montana, North Dakota, South Dakota, Utah and Wyoming.		
Date of Government Version: 08/27/2012 Date Data Arrived at EDR: 08/28/2012 Date Made Active in Reports: 10/16/2012 Number of Days to Update: 49	Source: EPA Region 8 Telephone: 303-312-6271 Last EDR Contact: 04/29/2013 Next Scheduled EDR Contact: 08/12/2013 Data Release Frequency: Quarterly	
INDIAN LUST R1: Leaking Underground Storage Tanks on Indian Land A listing of leaking underground storage tank locations on Indian Land.		
Date of Government Version: 09/28/2012 Date Data Arrived at EDR: 11/01/2012 Date Made Active in Reports: 04/12/2013 Number of Days to Update: 162	Source: EPA Region 1 Telephone: 617-918-1313 Last EDR Contact: 05/01/2013 Next Scheduled EDR Contact: 08/12/2013 Data Release Frequency: Varies	
INDIAN LUST R4: Leaking Underground Storage Tanks on Indian Land LUSTs on Indian land in Florida, Mississippi and North Carolina.		
Date of Government Version: 02/06/2013 Date Data Arrived at EDR: 02/08/2013 Date Made Active in Reports: 04/12/2013 Number of Days to Update: 63	Source: EPA Region 4 Telephone: 404-562-8677 Last EDR Contact: 04/29/2013 Next Scheduled EDR Contact: 08/12/2013 Data Release Frequency: Semi-Annually	
State and tribal registered storage tank lists		
UST 2: Underground Storage Tank Listing A listing of underground storage tank site locat	tions that have unknown owner information.	
Date of Government Version: 02/07/2013 Date Data Arrived at EDR: 02/08/2013 Date Made Active in Reports: 03/04/2013 Number of Days to Update: 24	Source: Department of Environmental Quality Telephone: 517-335-7211 Last EDR Contact: 04/23/2013 Next Scheduled EDR Contact: 08/05/2013 Data Release Frequency: Annually	
UST: Underground Storage Tank Facility List Registered Underground Storage Tanks. UST's are regulated under Subtitle I of the Resource Conservation and Recovery Act (RCRA) and must be registered with the state department responsible for administering the UST program. Available information varies by state program.		

Date of Government Version: 02/01/2013	Source: Department of Natural Resources & Environment
Date Data Arrived at EDR: 02/19/2013	Telephone: 517-335-4035
Date Made Active in Reports: 03/29/2013	Last EDR Contact: 02/19/2013
Number of Days to Update: 38	Next Scheduled EDR Contact: 06/03/2013
	Data Release Frequency: Annually
AST: Aboveground Tanks	
Registered Aboveground Storage Tanks.	

Date of Government Version: 02/21/2013 Date Data Arrived at EDR: 02/26/2013 Date Made Active in Reports: 03/29/2013 Number of Days to Update: 31 Source: Department of Natural Resources & Environment Telephone: 517-373-8168 Last EDR Contact: 02/18/2013 Next Scheduled EDR Contact: 06/03/2013 Data Release Frequency: No Update Planned

INDIAN UST R1: Underground Storage Tanks on Indian Land

The Indian Underground Storage Tank (UST) database provides information about underground storage tanks on Indian land in EPA Region 1 (Connecticut, Maine, Massachusetts, New Hampshire, Rhode Island, Vermont and ten Tribal Nations).

GOVERNMENT RECORDS SEARCHED / DATA CURRENCY TRACKING

Date Data Arrived a	t Version: 09/28/2012 t EDR: 11/07/2012 n Reports: 04/12/2013	Source: EPA, Region 1 Telephone: 617-918-1313 Last EDR Contact: 04/29/2013
Number of Days to	•	Next Scheduled EDR Contact: 08/12/2013 Data Release Frequency: Varies
The Indian Undergro		ndian Land database provides information about underground storage tanks on Indian gia, Kentucky, Mississippi, North Carolina, South Carolina, Tennessee
Date Data Arrived a	n Reports: 04/12/2013	Source: EPA Region 4 Telephone: 404-562-9424 Last EDR Contact: 04/29/2013 Next Scheduled EDR Contact: 08/12/2013 Data Release Frequency: Semi-Annually
The Indian Undergro		ndian Land database provides information about underground storage tanks on Indian nd Wisconsin and Tribal Nations).
Date Data Arrived a	n Reports: 11/05/2012	Source: EPA Region 5 Telephone: 312-886-6136 Last EDR Contact: 04/29/2013 Next Scheduled EDR Contact: 08/12/2013 Data Release Frequency: Varies
The Indian Undergro		ndian Land database provides information about underground storage tanks on Indian klahoma, New Mexico, Texas and 65 Tribes).
Date Data Arrived a	n Reports: 06/14/2011	Source: EPA Region 6 Telephone: 214-665-7591 Last EDR Contact: 04/29/2013 Next Scheduled EDR Contact: 08/12/2013 Data Release Frequency: Semi-Annually
The Indian Undergro		ndian Land database provides information about underground storage tanks on Indian , Nebraska, and 9 Tribal Nations).
Date Data Arrived a	Reports: 04/12/2013	Source: EPA Region 7 Telephone: 913-551-7003 Last EDR Contact: 04/29/2013 Next Scheduled EDR Contact: 08/12/2013 Data Release Frequency: Varies
The Indian Undergro		ndian Land database provides information about underground storage tanks on Indian rth Dakota, South Dakota, Utah, Wyoming and 27 Tribal Nations).
Date Data Arrived a	Reports: 10/16/2012	Source: EPA Region 8 Telephone: 303-312-6137 Last EDR Contact: 04/29/2013 Next Scheduled EDR Contact: 08/12/2013 Data Release Frequency: Quarterly

The Indian Underground Storage Tank (UST) database provides information about underground storage tanks on Indian land in EPA Region 10 (Alaska, Idaho, Oregon, Washington, and Tribal Nations).

Date of Government Version: 02/05/2013 Date Data Arrived at EDR: 02/06/2013 Date Made Active in Reports: 04/12/2013 Number of Days to Update: 65 Source: EPA Region 10 Telephone: 206-553-2857 Last EDR Contact: 04/29/2013 Next Scheduled EDR Contact: 08/12/2013 Data Release Frequency: Quarterly

INDIAN UST R9: Underground Storage Tanks on Indian Land

The Indian Underground Storage Tank (UST) database provides information about underground storage tanks on Indian land in EPA Region 9 (Arizona, California, Hawaii, Nevada, the Pacific Islands, and Tribal Nations).

Date of Government Version: 02/21/2013 Date Data Arrived at EDR: 02/26/2013 Date Made Active in Reports: 04/12/2013 Number of Days to Update: 45 Source: EPA Region 9 Telephone: 415-972-3368 Last EDR Contact: 04/29/2013 Next Scheduled EDR Contact: 08/12/2013 Data Release Frequency: Quarterly

FEMA UST: Underground Storage Tank Listing A listing of all FEMA owned underground storage tanks.

Date of Government Version: 01/01/2010 Date Data Arrived at EDR: 02/16/2010 Date Made Active in Reports: 04/12/2010 Number of Days to Update: 55

Source: FEMA Telephone: 202-646-5797 Last EDR Contact: 04/18/2013 Next Scheduled EDR Contact: 07/29/2013 Data Release Frequency: Varies

State and tribal institutional control / engineering control registries

AUL: Engineering and Institutional Controls

A listing of sites with institutional and/or engineering controls in place.

Date of Government Version: 03/28/2012	Source: Department of Natural Resources & Environment
Date Data Arrived at EDR: 03/28/2012	Telephone: 517-373-4828
Date Made Active in Reports: 04/20/2012	Last EDR Contact: 03/04/2013
Number of Days to Update: 23	Next Scheduled EDR Contact: 06/17/2013
	Data Release Frequency: Varies

State and tribal voluntary cleanup sites

INDIAN VCP R1: Voluntary Cleanup Priority Listing

A listing of voluntary cleanup priority sites located on Indian Land located in Region 1.

Date of Government Version: 09/28/2012	Source: EPA, Region 1
Date Data Arrived at EDR: 10/02/2012	Telephone: 617-918-1102
Date Made Active in Reports: 10/16/2012	Last EDR Contact: 04/05/2013
Number of Days to Update: 14	Next Scheduled EDR Contact: 07/15/2013
	Data Release Frequency: Varies

INDIAN VCP R7: Voluntary Cleanup Priority Lisitng

A listing of voluntary cleanup priority sites located on Indian Land located in Region 7.

Date of Government Version: 03/20/2008 Date Data Arrived at EDR: 04/22/2008 Date Made Active in Reports: 05/19/2008 Number of Days to Update: 27 Source: EPA, Region 7 Telephone: 913-551-7365 Last EDR Contact: 04/20/2009 Next Scheduled EDR Contact: 07/20/2009 Data Release Frequency: Varies

State and tribal Brownfields sites

BROWNFIELDS: Brownfields and USTfield Site Database

All state funded Part 201 and 213 sites, as well as LUST sites that have been redeveloped by private entities using the BEA process. Be aware that this is not a list of all of the potential brownfield sites in Michigan.

Date of Government Version: 07/27/2012 Date Data Arrived at EDR: 07/31/2012 Date Made Active in Reports: 09/20/2012 Number of Days to Update: 51 Source: Department of Natural Resources & Environment Telephone: 517-373-4805 Last EDR Contact: 04/29/2013 Next Scheduled EDR Contact: 08/12/2013 Data Release Frequency: Varies

BROWNFIELDS 2: Brownfields Building and Land Site Locations

A listing of brownfield building and land site locations. The listing is a collaborative effort of Michigan Economic Development Corporation, Michigan Economic Developers Association, Detrot Edison, Detroit Area Commercial Board of Realtors

Date of Government Version: 04/09/2007 Date Data Arrived at EDR: 04/10/2007 Date Made Active in Reports: 05/01/2007 Number of Days to Update: 21 Source: Economic Development Corporation Telephone: 888-522-0103 Last EDR Contact: 03/04/2013 Next Scheduled EDR Contact: 06/17/2013 Data Release Frequency: Varies

ADDITIONAL ENVIRONMENTAL RECORDS

Local Brownfield lists

US BROWNFIELDS: A Listing of Brownfields Sites

Brownfields are real property, the expansion, redevelopment, or reuse of which may be complicated by the presence or potential presence of a hazardous substance, pollutant, or contaminant. Cleaning up and reinvesting in these properties takes development pressures off of undeveloped, open land, and both improves and protects the environment. Assessment, Cleanup and Redevelopment Exchange System (ACRES) stores information reported by EPA Brownfields grant recipients on brownfields properties assessed or cleaned up with grant funding as well as information on Targeted Brownfields Assessments performed by EPA Regions. A listing of ACRES Brownfield sites is obtained from Cleanups in My Community. Cleanups in My Community provides information on Brownfields properties for which information is reported back to EPA, as well as areas served by Brownfields grant programs.

Date of Government Version: 12/10/2012 Date Data Arrived at EDR: 12/11/2012 Date Made Active in Reports: 12/20/2012 Number of Days to Update: 9 Source: Environmental Protection Agency Telephone: 202-566-2777 Last EDR Contact: 03/26/2013 Next Scheduled EDR Contact: 07/08/2013 Data Release Frequency: Semi-Annually

Local Lists of Landfill / Solid Waste Disposal Sites

DEBRIS REGION 9: Torres Martinez Reservation Illegal Dump Site Locations A listing of illegal dump sites location on the Torres Martinez Indian Reservation located in eastern Riverside County and northern Imperial County, California.

Date of Government Version: 01/12/2009	Source: EPA, Region 9
Date Data Arrived at EDR: 05/07/2009	Telephone: 415-947-4219
Date Made Active in Reports: 09/21/2009	Last EDR Contact: 04/29/2013
Number of Days to Update: 137	Next Scheduled EDR Contact: 08/12/2013
	Data Release Frequency: No Update Planned

ODI: Open Dump Inventory

An open dump is defined as a disposal facility that does not comply with one or more of the Part 257 or Part 258 Subtitle D Criteria.

Source: Environmental Protection Agency Telephone: 800-424-9346
Last EDR Contact: 06/09/2004
 Next Scheduled EDR Contact: N/A Data Release Frequency: No Update Planned

SWRCY: Recycling Facilities A listing of recycling center locations.		
Date of Government Version: 11/24/2009 Date Data Arrived at EDR: 09/30/2010 Date Made Active in Reports: 10/28/2010 Number of Days to Update: 28	Source: Department of Natural Resources & Environment Telephone: 517-241-5719 Last EDR Contact: 04/05/2013 Next Scheduled EDR Contact: 07/15/2013 Data Release Frequency: Varies	
HIST LF: Inactive Solid Waste Facilities The database contains historical information and is no longer updated.		
Date of Government Version: 03/01/1997 Date Data Arrived at EDR: 02/28/2003 Date Made Active in Reports: 03/06/2003 Number of Days to Update: 6	Source: Department of Natural Resources & Environment Telephone: 517-335-4034 Last EDR Contact: 02/28/2003 Next Scheduled EDR Contact: N/A Data Release Frequency: No Update Planned	
INDIAN ODI: Report on the Status of Open Dumps on Indian Lands Location of open dumps on Indian land.		
Date of Government Version: 12/31/1998 Date Data Arrived at EDR: 12/03/2007 Date Made Active in Reports: 01/24/2008 Number of Days to Update: 52	Source: Environmental Protection Agency Telephone: 703-308-8245 Last EDR Contact: 02/05/2013 Next Scheduled EDR Contact: 05/20/2013 Data Release Frequency: Varies	
Local Lists of Hazardous waste / Contaminated Sites		
US CDL: Clandestine Drug Labs A listing of clandestine drug lab locations. The U.S. Department of Justice ("the Department") provides this web site as a public service. It contains addresses of some locations where law enforcement agencies reported they found chemicals or other items that indicated the presence of either clandestine drug laboratories or dumpsites. In most cases, the source of the entries is not the Department, and the Department has not verified the entry and does not guarantee its accuracy. Members of the public must verify the accuracy of all entries by, for example, contacting local law enforcement and local health departments.		

Date of Government Version: 11/14/2012	Source: Drug Enforcement Administration
Date Data Arrived at EDR: 12/11/2012	Telephone: 202-307-1000
Date Made Active in Reports: 02/15/2013	Last EDR Contact: 03/04/2013
Number of Days to Update: 66	Next Scheduled EDR Contact: 06/17/2013
	Data Release Frequency: Quarterly

DEL SHWS: Delisted List of Contaminated Sites

Sites that have been delisted or deleted from the List of Contaminated Sites. The available documentation for the site does not support it's listing or the site no longer meets criteria specified in rules.

Date of Government Version: 02/01/2013 Date Data Arrived at EDR: 02/01/2013 Date Made Active in Reports: 02/28/2013 Number of Days to Update: 27 Source: Department of Natural Resources & Environment Telephone: 517-373-9541 Last EDR Contact: 04/29/2013 Next Scheduled EDR Contact: 08/12/2013 Data Release Frequency: Varies

CDL: Clandestine Drug Lab Listing A listing of clandestine drug lab locations.

Date of Government Version: 10/20/2008 Date Data Arrived at EDR: 11/18/2008 Date Made Active in Reports: 11/21/2008 Number of Days to Update: 3 Source: Department of Community Health Telephone: 517-373-3740 Last EDR Contact: 04/29/2013 Next Scheduled EDR Contact: 08/12/2013 Data Release Frequency: Varies

US HIST CDL: National Clandestine Laboratory Register

A listing of clandestine drug lab locations. The U.S. Department of Justice ("the Department") provides this web site as a public service. It contains addresses of some locations where law enforcement agencies reported they found chemicals or other items that indicated the presence of either clandestine drug laboratories or dumpsites. In most cases, the source of the entries is not the Department, and the Department has not verified the entry and does not guarantee its accuracy. Members of the public must verify the accuracy of all entries by, for example, contacting local law enforcement and local health departments.

Date of Government Version: 09/01/2007 Date Data Arrived at EDR: 11/19/2008 Date Made Active in Reports: 03/30/2009 Number of Days to Update: 131

Source: Drug Enforcement Administration Telephone: 202-307-1000 Last EDR Contact: 03/23/2009 Next Scheduled EDR Contact: 06/22/2009 Data Release Frequency: No Update Planned

Local Land Records

LIENS 2: CERCLA Lien Information

A Federal CERCLA ('Superfund') lien can exist by operation of law at any site or property at which EPA has spent Superfund monies. These monies are spent to investigate and address releases and threatened releases of contamination. CERCLIS provides information as to the identity of these sites and properties.

Date of Government Version: 02/16/2012 Date Data Arrived at EDR: 03/26/2012 Date Made Active in Reports: 06/14/2012 Number of Days to Update: 80

Source: Environmental Protection Agency Telephone: 202-564-6023 Last EDR Contact: 04/29/2013 Next Scheduled EDR Contact: 08/12/2013 Data Release Frequency: Varies

LIENS: Lien List

An Environmental Lien is a charge, security, or encumbrance upon title to a property to secure the payment of a cost, damage, debt, obligation, or duty arising out of response actions, cleanup, or other remediation of hazardous substances or petroleum products upon a property, including (but not limited to) liens imposed pursuant to CERCLA 42 USC * 9607(1) and similar state or local laws. In other words: a lien placed upon a property's title due to an environmental condition

Date of Government Version: 12/03/2012 Date Data Arrived at EDR: 01/23/2013 Date Made Active in Reports: 02/28/2013 Number of Days to Update: 36

Source: Department of Natural Resources & Environment Telephone: 517-373-9837 Last EDR Contact: 04/26/2013 Next Scheduled EDR Contact: 08/05/2013 Data Release Frequency: Varies

Records of Emergency Release Reports

HMIRS: Hazardous Materials Information Reporting System

Hazardous Materials Incident Report System. HMIRS contains hazardous material spill incidents reported to DOT.

Date of Government Version: 12/31/2012	Source: U.S. Department of Transportation
Date Data Arrived at EDR: 01/03/2013	Telephone: 202-366-4555
Date Made Active in Reports: 02/27/2013	Last EDR Contact: 04/02/2013
Number of Days to Update: 55	Next Scheduled EDR Contact: 07/15/2013
	Data Release Frequency: Annually

PEAS: Pollution Emergency Alerting System

Environmental pollution emergencies reported to the Department of Environmental Quality such as tanker accidents, pipeline breaks, and release of reportable quantities of hazardous substances.

Date of Government Version: 12/31/2012	Source: Department of Natural Resources & Environment
Date Data Arrived at EDR: 01/10/2013	Telephone: 517-373-8427
Date Made Active in Reports: 02/28/2013	Last EDR Contact: 03/11/2013
Number of Days to Update: 49	Next Scheduled EDR Contact: 06/24/2013
	Data Release Frequency: Quarterly

Other Ascertainable Records

RCRA NonGen / NLR: RCRA - Non Generators

RCRAInfo is EPA's comprehensive information system, providing access to data supporting the Resource Conservation and Recovery Act (RCRA) of 1976 and the Hazardous and Solid Waste Amendments (HSWA) of 1984. The database includes selective information on sites which generate, transport, store, treat and/or dispose of hazardous waste as defined by the Resource Conservation and Recovery Act (RCRA). Non-Generators do not presently generate hazardous waste.

Date of Government Version: 02/12/2013	Source: Environmental Protection Agency
Date Data Arrived at EDR: 02/15/2013	Telephone: 312-886-6186
Date Made Active in Reports: 02/27/2013	Last EDR Contact: 04/03/2013
Number of Days to Update: 12	Next Scheduled EDR Contact: 07/15/2013
	Data Release Frequency: Varies

DOT OPS: Incident and Accident Data

Department of Transporation, Office of Pipeline Safety Incident and Accident data.

Date of Government Version: 07/31/2012	Source: Department of Transporation, Office of Pipeline Safety
Date Data Arrived at EDR: 08/07/2012	Telephone: 202-366-4595
Date Made Active in Reports: 09/18/2012	Last EDR Contact: 02/05/2013
Number of Days to Update: 42	Next Scheduled EDR Contact: 05/20/2013
	Data Release Frequency: Varies

DOD: Department of Defense Sites

This data set consists of federally owned or administered lands, administered by the Department of Defense, that have any area equal to or greater than 640 acres of the United States, Puerto Rico, and the U.S. Virgin Islands.

Date of Government Version: 12/31/2005 Date Data Arrived at EDR: 11/10/2006 Date Made Active in Reports: 01/11/2007 Number of Days to Update: 62 Source: USGS Telephone: 888-275-8747 Last EDR Contact: 04/19/2013 Next Scheduled EDR Contact: 07/29/2013 Data Release Frequency: Semi-Annually

FUDS: Formerly Used Defense Sites

The listing includes locations of Formerly Used Defense Sites properties where the US Army Corps of Engineers is actively working or will take necessary cleanup actions.

Date of Government Version: 12/31/2011
Date Data Arrived at EDR: 02/26/2013
Date Made Active in Reports: 03/13/2013
Number of Days to Update: 15

Source: U.S. Army Corps of Engineers Telephone: 202-528-4285 Last EDR Contact: 03/11/2013 Next Scheduled EDR Contact: 06/24/2013 Data Release Frequency: Varies

CONSENT: Superfund (CERCLA) Consent Decrees

Major legal settlements that establish responsibility and standards for cleanup at NPL (Superfund) sites. Released periodically by United States District Courts after settlement by parties to litigation matters.

Date of Government Version: 12/31/2011	Source: Department of Justice, Consent Decree Library
Date Data Arrived at EDR: 01/15/2013	Telephone: Varies
Date Made Active in Reports: 03/13/2013	Last EDR Contact: 04/01/2013
Number of Days to Update: 57	Next Scheduled EDR Contact: 07/15/2013
	Data Release Frequency: Varies

ROD: Records Of Decision

Record of Decision. ROD documents mandate a permanent remedy at an NPL (Superfund) site containing technical and health information to aid in the cleanup.

Date of Government Version: 12/18/2012 Date Data Arrived at EDR: 03/13/2013 Date Made Active in Reports: 04/12/2013 Number of Days to Update: 30 Source: EPA Telephone: 703-416-0223 Last EDR Contact: 03/13/2013 Next Scheduled EDR Contact: 06/24/2013 Data Release Frequency: Annually

UMTRA: Uranium Mill Tailings Sites

Uranium ore was mined by private companies for federal government use in national defense programs. When the mills shut down, large piles of the sand-like material (mill tailings) remain after uranium has been extracted from the ore. Levels of human exposure to radioactive materials from the piles are low; however, in some cases tailings were used as construction materials before the potential health hazards of the tailings were recognized.

Date of Government Version: 09/14/2010 Date Data Arrived at EDR: 10/07/2011 Date Made Active in Reports: 03/01/2012 Number of Days to Update: 146	Source: Department of Energy Telephone: 505-845-0011 Last EDR Contact: 02/25/2013 Next Scheduled EDR Contact: 06/10/2013 Data Release Frequency: Varies	
US MINES: Mines Master Index File Contains all mine identification numbers issue violation information.	ed for mines active or opened since 1971. The data also includes	
Date of Government Version: 08/18/2011 Date Data Arrived at EDR: 09/08/2011 Date Made Active in Reports: 09/29/2011 Number of Days to Update: 21	Source: Department of Labor, Mine Safety and Health Administration Telephone: 303-231-5959 Last EDR Contact: 03/06/2013 Next Scheduled EDR Contact: 06/17/2013 Data Release Frequency: Semi-Annually	
TRIS: Toxic Chemical Release Inventory System Toxic Release Inventory System. TRIS identi Iand in reportable quantities under SARA Title	fies facilities which release toxic chemicals to the air, water and e III Section 313.	
Date of Government Version: 12/31/2009 Date Data Arrived at EDR: 09/01/2011 Date Made Active in Reports: 01/10/2012 Number of Days to Update: 131	Source: EPA Telephone: 202-566-0250 Last EDR Contact: 02/26/2013 Next Scheduled EDR Contact: 06/10/2013 Data Release Frequency: Annually	
	es manufacturers and importers of chemical substances included on the includes data on the production volume of these substances by plant	
Date of Government Version: 12/31/2006 Date Data Arrived at EDR: 09/29/2010 Date Made Active in Reports: 12/02/2010 Number of Days to Update: 64	Source: EPA Telephone: 202-260-5521 Last EDR Contact: 03/28/2013 Next Scheduled EDR Contact: 07/08/2013 Data Release Frequency: Every 4 Years	
FTTS: FIFRA/ TSCA Tracking System - FIFRA (Federal Insecticide, Fungicide, & Rodenticide Act)/TSCA (Toxic Substances Control Act) FTTS tracks administrative cases and pesticide enforcement actions and compliance activities related to FIFRA, TSCA and EPCRA (Emergency Planning and Community Right-to-Know Act). To maintain currency, EDR contacts the Agency on a quarterly basis.		
Date of Government Version: 04/09/2009 Date Data Arrived at EDR: 04/16/2009 Date Made Active in Reports: 05/11/2009 Number of Days to Update: 25	Source: EPA/Office of Prevention, Pesticides and Toxic Substances Telephone: 202-566-1667 Last EDR Contact: 02/25/2013 Next Scheduled EDR Contact: 06/10/2013 Data Release Frequency: Quarterly	
FTTS INSP: FIFRA/ TSCA Tracking System - FIFRA (Federal Insecticide, Fungicide, & Rodenticide Act)/TSCA (Toxic Substances Control Act) A listing of FIFRA/TSCA Tracking System (FTTS) inspections and enforcements.		
Date of Government Version: 04/09/2009 Date Data Arrived at EDR: 04/16/2009 Date Made Active in Reports: 05/11/2009 Number of Days to Update: 25	Source: EPA Telephone: 202-566-1667 Last EDR Contact: 02/25/2013 Next Scheduled EDR Contact: 06/10/2013 Data Release Frequency: Quarterly	

HIST FTTS: FIFRA/TSCA Tracking System Administrative Case Listing

A complete administrative case listing from the FIFRA/TSCA Tracking System (FTTS) for all ten EPA regions. The information was obtained from the National Compliance Database (NCDB). NCDB supports the implementation of FIFRA (Federal Insecticide, Fungicide, and Rodenticide Act) and TSCA (Toxic Substances Control Act). Some EPA regions are now closing out records. Because of that, and the fact that some EPA regions are not providing EPA Headquarters with updated records, it was decided to create a HIST FTTS database. It included records that may not be included in the newer FTTS database updates. This database is no longer updated.

Date of Government Version: 10/19/2006	Source: Environmental Protection Agency
Date Data Arrived at EDR: 03/01/2007	Telephone: 202-564-2501
Date Made Active in Reports: 04/10/2007	Last EDR Contact: 12/17/2007
Number of Days to Update: 40	Next Scheduled EDR Contact: 03/17/2008
	Data Release Frequency: No Update Planned

HIST FTTS INSP: FIFRA/TSCA Tracking System Inspection & Enforcement Case Listing

A complete inspection and enforcement case listing from the FIFRA/TSCA Tracking System (FTTS) for all ten EPA regions. The information was obtained from the National Compliance Database (NCDB). NCDB supports the implementation of FIFRA (Federal Insecticide, Fungicide, and Rodenticide Act) and TSCA (Toxic Substances Control Act). Some EPA regions are now closing out records. Because of that, and the fact that some EPA regions are not providing EPA Headquarters with updated records, it was decided to create a HIST FTTS database. It included records that may not be included in the newer FTTS database updates. This database is no longer updated.

Date of Government Version: 10/19/2006	Source: Environmental Protection Agency
Date Data Arrived at EDR: 03/01/2007	Telephone: 202-564-2501
Date Made Active in Reports: 04/10/2007	Last EDR Contact: 12/17/2008
Number of Days to Update: 40	Next Scheduled EDR Contact: 03/17/2008
	Data Release Frequency: No Update Planned

SSTS: Section 7 Tracking Systems

Section 7 of the Federal Insecticide, Fungicide and Rodenticide Act, as amended (92 Stat. 829) requires all registered pesticide-producing establishments to submit a report to the Environmental Protection Agency by March 1st each year. Each establishment must report the types and amounts of pesticides, active ingredients and devices being produced, and those having been produced and sold or distributed in the past year.

Date of Government Version: 12/31/2009 Date Data Arrived at EDR: 12/10/2010 Date Made Active in Reports: 02/25/2011 Number of Days to Update: 77 Source: EPA Telephone: 202-564-4203 Last EDR Contact: 04/29/2013 Next Scheduled EDR Contact: 08/12/2013 Data Release Frequency: Annually

ICIS: Integrated Compliance Information System

The Integrated Compliance Information System (ICIS) supports the information needs of the national enforcement and compliance program as well as the unique needs of the National Pollutant Discharge Elimination System (NPDES) program.

Date of Government Version: 07/20/2011 Date Data Arrived at EDR: 11/10/2011 Date Made Active in Reports: 01/10/2012 Number of Days to Update: 61 Source: Environmental Protection Agency Telephone: 202-564-5088 Last EDR Contact: 04/15/2013 Next Scheduled EDR Contact: 07/29/2013 Data Release Frequency: Quarterly

PADS: PCB Activity Database System

PCB Activity Database. PADS Identifies generators, transporters, commercial storers and/or brokers and disposers of PCB's who are required to notify the EPA of such activities.

Date of Government Version: 11/01/2010	Source: EPA
Date Data Arrived at EDR: 11/10/2010	Telephone: 202-566-0500
Date Made Active in Reports: 02/16/2011	Last EDR Contact: 04/19/2013
Number of Days to Update: 98	Next Scheduled EDR Contact: 07/29/2013
	Data Release Frequency: Annually

MLTS: Material Licensing Tracking System

MLTS is maintained by the Nuclear Regulatory Commission and contains a list of approximately 8,100 sites which possess or use radioactive materials and which are subject to NRC licensing requirements. To maintain currency, EDR contacts the Agency on a quarterly basis.

Date of Government Version: 06/21/2011	Source: Nuclear Regulatory Commission
Date Data Arrived at EDR: 07/15/2011	Telephone: 301-415-7169
Date Made Active in Reports: 09/13/2011	Last EDR Contact: 03/11/2013
Number of Days to Update: 60	Next Scheduled EDR Contact: 06/24/2013
	Data Release Frequency: Quarterly

RADINFO: Radiation Information Database

The Radiation Information Database (RADINFO) contains information about facilities that are regulated by U.S. Environmental Protection Agency (EPA) regulations for radiation and radioactivity.

Date of Government Version: 01/08/2013 Date Data Arrived at EDR: 01/09/2013 Date Made Active in Reports: 04/12/2013 Number of Days to Update: 93

Source: Environmental Protection Agency Telephone: 202-343-9775 Last EDR Contact: 04/11/2013 Next Scheduled EDR Contact: 07/22/2013 Data Release Frequency: Quarterly

FINDS: Facility Index System/Facility Registry System

Facility Index System. FINDS contains both facility information and 'pointers' to other sources that contain more detail. EDR includes the following FINDS databases in this report: PCS (Permit Compliance System), AIRS (Aerometric Information Retrieval System), DOCKET (Enforcement Docket used to manage and track information on civil judicial enforcement cases for all environmental statutes), FURS (Federal Underground Injection Control), C-DOCKET (Criminal Docket System used to track criminal enforcement actions for all environmental statutes), FFIS (Federal Facilities Information System), STATE (State Environmental Laws and Statutes), and PADS (PCB Activity Data System).

Date of Government Version: 10/23/2011 Date Data Arrived at EDR: 12/13/2011 Date Made Active in Reports: 03/01/2012 Number of Days to Update: 79

Source: EPA Telephone: (312) 353-2000 Last EDR Contact: 03/12/2013 Next Scheduled EDR Contact: 06/24/2013 Data Release Frequency: Quarterly

RAATS: RCRA Administrative Action Tracking System

RCRA Administration Action Tracking System. RAATS contains records based on enforcement actions issued under RCRA pertaining to major violators and includes administrative and civil actions brought by the EPA. For administration actions after September 30, 1995, data entry in the RAATS database was discontinued. EPA will retain a copy of the database for historical records. It was necessary to terminate RAATS because a decrease in agency resources made it impossible to continue to update the information contained in the database.

Date of Government Version: 04/17/1995 Date Data Arrived at EDR: 07/03/1995 Date Made Active in Reports: 08/07/1995 Number of Days to Update: 35

Source: EPA Telephone: 202-564-4104 Last EDR Contact: 06/02/2008 Next Scheduled EDR Contact: 09/01/2008 Data Release Frequency: No Update Planned

RMP: Risk Management Plans

When Congress passed the Clean Air Act Amendments of 1990, it required EPA to publish regulations and guidance for chemical accident prevention at facilities using extremely hazardous substances. The Risk Management Program Rule (RMP Rule) was written to implement Section 112(r) of these amendments. The rule, which built upon existing industry codes and standards, requires companies of all sizes that use certain flammable and toxic substances to develop a Risk Management Program, which includes a(n): Hazard assessment that details the potential effects of an accidental release, an accident history of the last five years, and an evaluation of worst-case and alternative accidental releases; Prevention program that includes safety precautions and maintenance, monitoring, and employee training measures; and Emergency response program that spells out emergency health care, employee training measures and procedures for informing the public and response agencies (e.g the fire department) should an accident occur.

Date of Government Version: 05/08/2012 Date Data Arrived at EDR: 05/25/2012 Date Made Active in Reports: 07/10/2012 Number of Days to Update: 46 Source: Environmental Protection Agency Telephone: 202-564-8600 Last EDR Contact: 04/29/2013 Next Scheduled EDR Contact: 08/12/2013 Data Release Frequency: Varies

BRS: Biennial Reporting System

The Biennial Reporting System is a national system administered by the EPA that collects data on the generation and management of hazardous waste. BRS captures detailed data from two groups: Large Quantity Generators (LQG) and Treatment, Storage, and Disposal Facilities.

Date of Government Version: 12/31/2011	Source: EPA/NTIS
Date Data Arrived at EDR: 02/26/2013	Telephone: 800-424-9346
Date Made Active in Reports: 04/19/2013	Last EDR Contact: 02/26/2013
Number of Days to Update: 52	Next Scheduled EDR Contact: 06/10/2013
	Data Release Frequency: Biennially

UIC: Underground Injection Wells Database

A listing of underground injection well locations. The UIC Program is responsible for regulating the construction, operation, permitting, and closure of injection wells that place fluids underground for storage or disposal.

Date of Government Version: 01/30/2013 Date Data Arrived at EDR: 01/31/2013 Date Made Active in Reports: 02/28/2013 Number of Days to Update: 28 Source: Department of Natural Resources & Environment Telephone: 517-241-1515 Last EDR Contact: 04/29/2013 Next Scheduled EDR Contact: 08/12/2013 Data Release Frequency: Varies

DRYCLEANERS: Drycleaning Establishments A listing of drycleaning facilities in Michigan.

> Date of Government Version: 10/22/2012 Date Data Arrived at EDR: 10/24/2012 Date Made Active in Reports: 11/28/2012 Number of Days to Update: 35

Source: Department of Natural Resources & Environment Telephone: 517-335-4586 Last EDR Contact: 04/19/2013 Next Scheduled EDR Contact: 08/05/2013 Data Release Frequency: Annually

NPDES: List of Active NPDES Permits

General information regarding NPDES (National Pollutant Discharge Elimination System) permits and NPDES Storm Water permits.

Date of Government Version: 01/08/2013 Date Data Arrived at EDR: 01/09/2013 Date Made Active in Reports: 02/28/2013 Number of Days to Update: 50 Source: Department of Natural Resources & Environment Telephone: 517-241-1300 Last EDR Contact: 04/10/2013 Next Scheduled EDR Contact: 07/22/2013 Data Release Frequency: Varies

AIRS: Permit and Emissions Inventory Data Permit and emissions inventory data.

Date of Government Version: 01/09/2013 Date Data Arrived at EDR: 01/10/2013 Date Made Active in Reports: 03/05/2013 Number of Days to Update: 54 Source: Department of Natural Resources & Environment Telephone: 517-373-7074 Last EDR Contact: 03/25/2013 Next Scheduled EDR Contact: 07/08/2013 Data Release Frequency: Varies

BEA: BASELINE ENVIRONMENTAL ASSESSMENT DATABASE

A Baseline Environmental Assessment (BEA) allows people to purchase or begin operating at a facility without being held liable for existing contamination. BEAs are used to gather enough information about the property being transferred so that existing contamination can be distinguished from any new releases that might occur after the new owner or operator takes over the property.

Date of Government Version: 02/25/2013 Date Data Arrived at EDR: 02/26/2013 Date Made Active in Reports: 04/02/2013 Number of Days to Update: 35

Source: Department of Natural Resources & Environment Telephone: 517-373-9541 Last EDR Contact: 02/18/2013 Next Scheduled EDR Contact: 06/03/2013 Data Release Frequency: Semi-Annually

INDIAN RESERV: Indian Reservations

This map layer portrays Indian administered lands of the United States that have any area equal to or greater than 640 acres.

Date of Government Version: 12/31/2005	Source: USGS
Date Data Arrived at EDR: 12/08/2006	Telephone: 202-208-3710
Date Made Active in Reports: 01/11/2007	Last EDR Contact: 04/19/2013
Number of Days to Update: 34	Next Scheduled EDR Contact: 07/29/2013
	Data Release Frequency: Semi-Annually

SCRD DRYCLEANERS: State Coalition for Remediation of Drycleaners Listing

The State Coalition for Remediation of Drycleaners was established in 1998, with support from the U.S. EPA Office of Superfund Remediation and Technology Innovation. It is comprised of representatives of states with established drycleaner remediation programs. Currently the member states are Alabama, Connecticut, Florida, Illinois, Kansas, Minnesota, Missouri, North Carolina, Oregon, South Carolina, Tennessee, Texas, and Wisconsin.

Date of Government Version: 03/07/2011 Date Data Arrived at EDR: 03/09/2011 Date Made Active in Reports: 05/02/2011 Number of Days to Update: 54 Source: Environmental Protection Agency Telephone: 615-532-8599 Last EDR Contact: 04/23/2013 Next Scheduled EDR Contact: 08/05/2013 Data Release Frequency: Varies

US AIRS MINOR: Air Facility System Data A listing of minor source facilities.

> Date of Government Version: 11/15/2012 Date Data Arrived at EDR: 11/16/2012 Date Made Active in Reports: 02/15/2013 Number of Days to Update: 91

Source: EPA Telephone: 202-564-5962 Last EDR Contact: 04/01/2013 Next Scheduled EDR Contact: 07/15/2013 Data Release Frequency: Annually

EPA WATCH LIST: EPA WATCH LIST

EPA maintains a "Watch List" to facilitate dialogue between EPA, state and local environmental agencies on enforcement matters relating to facilities with alleged violations identified as either significant or high priority. Being on the Watch List does not mean that the facility has actually violated the law only that an investigation by EPA or a state or local environmental agency has led those organizations to allege that an unproven violation has in fact occurred. Being on the Watch List does not represent a higher level of concern regarding the alleged violations that were detected, but instead indicates cases requiring additional dialogue between EPA, state and local agencies - primarily because of the length of time the alleged violation has gone unaddressed or unresolved.

Date of Government Version: 07/31/2012 Date Data Arrived at EDR: 08/13/2012 Date Made Active in Reports: 09/18/2012 Number of Days to Update: 36 Source: Environmental Protection Agency Telephone: 617-520-3000 Last EDR Contact: 02/12/2013 Next Scheduled EDR Contact: 05/27/2013 Data Release Frequency: Quarterly

US FIN ASSUR: Financial Assurance Information

All owners and operators of facilities that treat, store, or dispose of hazardous waste are required to provide proof that they will have sufficient funds to pay for the clean up, closure, and post-closure care of their facilities.

Date of Government Version: 11/20/2012 Date Data Arrived at EDR: 11/30/2012 Date Made Active in Reports: 02/27/2013 Number of Days to Update: 89	Source: Environmental Protection Agency Telephone: 202-566-1917 Last EDR Contact: 02/19/2013 Next Scheduled EDR Contact: 06/03/2013 Data Release Frequency: Quarterly
PCB TRANSFORMER: PCB Transformer Registra The database of PCB transformer registration	tion Database is that includes all PCB registration submittals.
Date of Government Version: 02/01/2011 Date Data Arrived at EDR: 10/19/2011 Date Made Active in Reports: 01/10/2012 Number of Days to Update: 83	Source: Environmental Protection Agency Telephone: 202-566-0517 Last EDR Contact: 02/01/2013 Next Scheduled EDR Contact: 05/13/2013 Data Release Frequency: Varies

COAL ASH: Coal Ash Disposal Sites

Coal fired power plants in Southeast Michigan that have coal ash handling on site.

Dat	te of Government Version: 04/21/2011	Source: Department of Natural Resources & Environment
Dat	te Data Arrived at EDR: 04/21/2011	Telephone: 586-753-3754
Dat	te Made Active in Reports: 05/13/2011	Last EDR Contact: 04/08/2013
Nu	mber of Days to Update: 22	Next Scheduled EDR Contact: 07/22/2013
		Data Release Frequency: Varies

COAL ASH DOE: Sleam-Electric Plan Operation Data

A listing of power plants that store ash in surface ponds.

Date of Government Version: 12/31/2005	
Date Data Arrived at EDR: 08/07/2009	
Date Made Active in Reports: 10/22/2009	
Number of Days to Update: 76	

Source: Department of Energy Telephone: 202-586-8719 Last EDR Contact: 04/18/2013 Next Scheduled EDR Contact: 07/29/2013 Data Release Frequency: Varies

COAL ASH EPA: Coal Combustion Residues Surface Impoundments List

A listing of coal combustion residues surface impoundments with high hazard potential ratings.

Date of Government Version: 08/17/2010	Source: Environmental Protection Agency
Date Data Arrived at EDR: 01/03/2011	Telephone: N/A
Date Made Active in Reports: 03/21/2011	Last EDR Contact: 03/15/2013
Number of Days to Update: 77	Next Scheduled EDR Contact: 06/24/2013
	Data Release Frequency: Varies

Financial Assurance 1: Financial Assurance Information Listing Financial assurance information.

Date of Government Version: 01/08/2013	Source: Department of Natural Resources & Environment
Date Data Arrived at EDR: 01/10/2013	Telephone: 517-335-6610
Date Made Active in Reports: 02/28/2013	Last EDR Contact: 04/08/2013
Number of Days to Update: 49	Next Scheduled EDR Contact: 07/22/2013
	Data Release Frequency: Varies

WDS: Waste Data System

The Waste Data System (WDS) tracks activities at facilities regulated by the Solid Waste, Scrap Tire, Hazardous Waste, and Liquid Industrial Waste programs.

Date of Government Version: 02/15/2013 Date Data Arrived at EDR: 02/15/2013 Date Made Active in Reports: 02/28/2013 Number of Days to Update: 13 Source: Department oF Natural Resources & Environment Telephone: 517-373-9875 Last EDR Contact: 02/15/2013 Next Scheduled EDR Contact: 06/10/2013 Data Release Frequency: Quarterly

US AIRS (AFS): Aerometric Information Retrieval System Facility Subsystem (AFS)

The database is a sub-system of Aerometric Information Retrieval System (AIRS). AFS contains compliance data on air pollution point sources regulated by the U.S. EPA and/or state and local air regulatory agencies. This information comes from source reports by various stationary sources of air pollution, such as electric power plants, steel mills, factories, and universities, and provides information about the air pollutants they produce. Action, air program, air program pollutant, and general level plant data. It is used to track emissions and compliance data from industrial plants.

Date of Government Version: 11/15/2012 Date Data Arrived at EDR: 11/16/2012 Date Made Active in Reports: 02/15/2013 Number of Days to Update: 91 Source: EPA Telephone: 202-564-5962 Last EDR Contact: 04/01/2013 Next Scheduled EDR Contact: 07/15/2013 Data Release Frequency: Annually

2020 COR ACTION: 2020 Corrective Action Program List

The EPA has set ambitious goals for the RCRA Corrective Action program by creating the 2020 Corrective Action Universe. This RCRA cleanup baseline includes facilities expected to need corrective action. The 2020 universe contains a wide variety of sites. Some properties are heavily contaminated while others were contaminated but have since been cleaned up. Still others have not been fully investigated yet, and may require little or no remediation. Inclusion in the 2020 Universe does not necessarily imply failure on the part of a facility to meet its RCRA obligations.

Date of Government Version: 11/11/2011 Date Data Arrived at EDR: 05/18/2012 Date Made Active in Reports: 05/25/2012 Number of Days to Update: 7 Source: Environmental Protection Agency Telephone: 703-308-4044 Last EDR Contact: 02/15/2013 Next Scheduled EDR Contact: 05/27/2013 Data Release Frequency: Varies

Financial Assurance 2: Financial Assurance Information Listing

A listing of financial assurance information for solid waste facilities. Financial assurance is intended to ensure that resources are available to pay for the cost of closure, post-closure care, and corrective measures if the owner or operator of a regulated facility is unable or unwilling to pay.

Date of Government Version: 01/05/2011Source: Department of Natural Resources & EnvironmentDate Data Arrived at EDR: 01/07/2011Telephone: 517-335-4034Date Made Active in Reports: 02/14/2011Last EDR Contact: 04/01/2013Number of Days to Update: 38Next Scheduled EDR Contact: 07/15/2013Data Release Frequency: Varies

PRP: Potentially Responsible Parties

A listing of verified Potentially Responsible Parties

Date of Government Version: 12/02/2012	Source: EPA
Date Data Arrived at EDR: 01/03/2013	Telephone: 202-564-6023
Date Made Active in Reports: 03/13/2013	Last EDR Contact: 04/04/2013
Number of Days to Update: 69	Next Scheduled EDR Contact: 07/15/2013
	Data Release Frequency: Quarterly

FEDLAND: Federal and Indian Lands

Federally and Indian administrated lands of the United States. Lands included are administrated by: Army Corps of Engineers, Bureau of Reclamation, National Wild and Scenic River, National Wildlife Refuge, Public Domain Land, Wilderness, Wilderness Study Area, Wildlife Management Area, Bureau of Indian Affairs, Bureau of Land Management, Department of Justice, Forest Service, Fish and Wildlife Service, National Park Service.

Date of Government Version: 12/31/2005 Date Data Arrived at EDR: 02/06/2006 Date Made Active in Reports: 01/11/2007 Number of Days to Update: 339 Source: U.S. Geological Survey Telephone: 888-275-8747 Last EDR Contact: 04/19/2013 Next Scheduled EDR Contact: 07/29/2013 Data Release Frequency: N/A

EDR HIGH RISK HISTORICAL RECORDS

EDR Exclusive Records

EDR MGP: EDR Proprietary Manufactured Gas Plants

The EDR Proprietary Manufactured Gas Plant Database includes records of coal gas plants (manufactured gas plants) compiled by EDR's researchers. Manufactured gas sites were used in the United States from the 1800's to 1950's to produce a gas that could be distributed and used as fuel. These plants used whale oil, rosin, coal, or a mixture of coal, oil, and water that also produced a significant amount of waste. Many of the byproducts of the gas production, such as coal tar (oily waste containing volatile and non-volatile chemicals), sludges, oils and other compounds are potentially hazardous to human health and the environment. The byproduct from this process was frequently disposed of directly at the plant site and can remain or spread slowly, serving as a continuous source of soil and groundwater contamination.

Date of Government Version: N/A Date Data Arrived at EDR: N/A Date Made Active in Reports: N/A Number of Days to Update: N/A Source: EDR, Inc. Telephone: N/A Last EDR Contact: N/A Next Scheduled EDR Contact: N/A Data Release Frequency: No Update Planned

EDR US Hist Auto Stat: EDR Exclusive Historic Gas Stations

EDR has searched selected national collections of business directories and has collected listings of potential gas station/filling station/service station sites that were available to EDR researchers. EDR's review was limited to those categories of sources that might, in EDR's opinion, include gas station/filling station/service station establishments. The categories reviewed included, but were not limited to gas, gas station, gasoline station, filling station, auto, automobile repair, auto service station, service station, etc. This database falls within a category of information EDR classifies as "High Risk Historical Records", or HRHR. EDR's HRHR effort presents unique and sometimes proprietary data about past sites and operations that typically create environmental concerns, but may not show up in current government records searches.

Date of Government Version: N/A Date Data Arrived at EDR: N/A Date Made Active in Reports: N/A Number of Days to Update: N/A Source: EDR, Inc. Telephone: N/A Last EDR Contact: N/A Next Scheduled EDR Contact: N/A Data Release Frequency: Varies

EDR US Hist Cleaners: EDR Exclusive Historic Dry Cleaners

EDR has searched selected national collections of business directories and has collected listings of potential dry cleaner sites that were available to EDR researchers. EDR's review was limited to those categories of sources that might, in EDR's opinion, include dry cleaning establishments. The categories reviewed included, but were not limited to dry cleaners, cleaners, laundry, laundromat, cleaning/laundry, wash & dry etc. This database falls within a category of information EDR classifies as "High Risk Historical Records", or HRHR. EDR's HRHR effort presents unique and sometimes proprietary data about past sites and operations that typically create environmental concerns, but may not show up in current government records searches.

Date of Government Version: N/A Date Data Arrived at EDR: N/A Date Made Active in Reports: N/A Number of Days to Update: N/A Source: EDR, Inc. Telephone: N/A Last EDR Contact: N/A Next Scheduled EDR Contact: N/A Data Release Frequency: Varies

EDR US Hist Auto Stat: EDR Proprietary Historic Gas Stations - Cole

Date of Government Version: N/A Date Data Arrived at EDR: N/A Date Made Active in Reports: N/A Number of Days to Update: N/A Source: N/A Telephone: N/A Last EDR Contact: N/A Next Scheduled EDR Contact: N/A Data Release Frequency: Varies

EDR US Hist Cleaners: EDR Proprietary Historic Dry Cleaners - Cole

Date of Government Version: N/A Date Data Arrived at EDR: N/A Date Made Active in Reports: N/A Number of Days to Update: N/A Source: N/A Telephone: N/A Last EDR Contact: N/A Next Scheduled EDR Contact: N/A Data Release Frequency: Varies

OTHER DATABASE(S)

Depending on the geographic area covered by this report, the data provided in these specialty databases may or may not be complete. For example, the existence of wetlands information data in a specific report does not mean that all wetlands in the area covered by the report are included. Moreover, the absence of any reported wetlands information does not necessarily mean that wetlands do not exist in the area covered by the report.

CT MANIFEST: Hazardous Waste Manifest Data Facility and manifest data. Manifest is a document that lists and tracks hazardous waste from the generator through transporters to a tsd facility. Date of Government Version: 02/18/2013 Source: Department of Energy & Environmental Protection Date Data Arrived at EDR: 02/18/2013 Telephone: 860-424-3375 Date Made Active in Reports: 03/21/2013 Last EDR Contact: 02/18/2013 Number of Days to Update: 31 Next Scheduled EDR Contact: 06/03/2013 Data Release Frequency: Annually NJ MANIFEST: Manifest Information Hazardous waste manifest information. Date of Government Version: 12/31/2011 Source: Department of Environmental Protection Date Data Arrived at EDR: 07/19/2012 Telephone: N/A Date Made Active in Reports: 08/28/2012 Last EDR Contact: 04/19/2013 Number of Days to Update: 40 Next Scheduled EDR Contact: 07/29/2013 Data Release Frequency: Annually NY MANIFEST: Facility and Manifest Data Manifest is a document that lists and tracks hazardous waste from the generator through transporters to a TSD facility. Date of Government Version: 02/01/2013 Source: Department of Environmental Conservation Date Data Arrived at EDR: 02/07/2013 Telephone: 518-402-8651 Date Made Active in Reports: 03/15/2013 Last EDR Contact: 02/07/2013 Number of Days to Update: 36 Next Scheduled EDR Contact: 05/20/2013 Data Release Frequency: Annually PA MANIFEST: Manifest Information Hazardous waste manifest information. Date of Government Version: 12/31/2011 Source: Department of Environmental Protection Date Data Arrived at EDR: 07/23/2012 Telephone: 717-783-8990 Date Made Active in Reports: 09/18/2012 Last EDR Contact: 04/23/2013 Next Scheduled EDR Contact: 08/05/2013 Number of Days to Update: 57 Data Release Frequency: Annually **RI MANIFEST: Manifest information** Hazardous waste manifest information Date of Government Version: 12/31/2011 Source: Department of Environmental Management Date Data Arrived at EDR: 06/22/2012 Telephone: 401-222-2797 Date Made Active in Reports: 07/31/2012 Last EDR Contact: 02/25/2013 Number of Days to Update: 39 Next Scheduled EDR Contact: 06/10/2013 Data Release Frequency: Annually

WI MANIFEST: Manifest Information Hazardous waste manifest information.

> Date of Government Version: 12/31/2011 Date Data Arrived at EDR: 07/19/2012 Date Made Active in Reports: 09/27/2012 Number of Days to Update: 70

Source: Department of Natural Resources Telephone: N/A Last EDR Contact: 03/18/2013 Next Scheduled EDR Contact: 07/01/2013 Data Release Frequency: Annually

Oil/Gas Pipelines: This data was obtained by EDR from the USGS in 1994. It is referred to by USGS as GeoData Digital Line Graphs from 1:100,000-Scale Maps. It was extracted from the transportation category including some oil, but primarily gas pipelines.

Electric Power Transmission Line Data Source: Rextag Strategies Corp. Telephone: (281) 769-2247

U.S. Electric Transmission and Power Plants Systems Digital GIS Data

Sensitive Receptors: There are individuals deemed sensitive receptors due to their fragile immune systems and special sensitivity to environmental discharges. These sensitive receptors typically include the elderly, the sick, and children. While the location of all sensitive receptors cannot be determined, EDR indicates those buildings and facilities - schools, daycares, hospitals, medical centers, and nursing homes - where individuals who are sensitive receptors are likely to be located.

AHA Hospitals: Source: American Hospital Association, Inc. Telephone: 312-280-5991 The database includes a listing of hospitals based on the American Hospital Association's annual survey of hospitals. Medical Centers: Provider of Services Listing Source: Centers for Medicare & Medicaid Services Telephone: 410-786-3000 A listing of hospitals with Medicare provider number, produced by Centers of Medicare & Medicaid Services, a federal agency within the U.S. Department of Health and Human Services. Nursing Homes Source: National Institutes of Health Telephone: 301-594-6248 Information on Medicare and Medicaid certified nursing homes in the United States. **Public Schools** Source: National Center for Education Statistics Telephone: 202-502-7300 The National Center for Education Statistics' primary database on elementary and secondary public education in the United States. It is a comprehensive, annual, national statistical database of all public elementary and secondary schools and school districts, which contains data that are comparable across all states. **Private Schools** Source: National Center for Education Statistics Telephone: 202-502-7300 The National Center for Education Statistics' primary database on private school locations in the United States. Daycare Centers: Day Care Centers, Group & Family Homes Source: Bureau of REgulatory Services Telephone: 517-373-8300

Flood Zone Data: This data, available in select counties across the country, was obtained by EDR in 2003 & 2011 from the Federal Emergency Management Agency (FEMA). Data depicts 100-year and 500-year flood zones as defined by FEMA.

NWI: National Wetlands Inventory. This data, available in select counties across the country, was obtained by EDR in 2002 and 2005 from the U.S. Fish and Wildlife Service.

State Wetlands Data: Wetlands Inventory

Source: Department of Natural Resources Telephone: 517-241-2254

Scanned Digital USGS 7.5' Topographic Map (DRG)

Source: United States Geologic Survey

A digital raster graphic (DRG) is a scanned image of a U.S. Geological Survey topographic map. The map images

are made by scanning published paper maps on high-resolution scanners. The raster image

is georeferenced and fit to the Universal Transverse Mercator (UTM) projection.

STREET AND ADDRESS INFORMATION

© 2010 Tele Atlas North America, Inc. All rights reserved. This material is proprietary and the subject of copyright protection and other intellectual property rights owned by or licensed to Tele Atlas North America, Inc. The use of this material is subject to the terms of a license agreement. You will be held liable for any unauthorized copying or disclosure of this material.

GEOCHECK ®- PHYSICAL SETTING SOURCE ADDENDUM

TARGET PROPERTY ADDRESS

BAKER COMMONS 106 PACKARD ANN ARBOR, MI 48104

TARGET PROPERTY COORDINATES

Latitude (North):	42.2767 - 42° 16' 36.12''
Longitude (West):	83.7486 - 83° 44' 54.96''
Universal Tranverse Mercator:	Zone 17
UTM X (Meters):	273341.6
UTM Y (Meters):	4683943.5
Elevation:	838 ft. above sea level

USGS TOPOGRAPHIC MAP

Target Property Map:	42083-C6 ANN ARBOR EAST, MI
Most Recent Revision:	1983
West Map:	42083-C7 ANN ARBOR WEST, MI
Most Recent Revision:	1983

EDR's GeoCheck Physical Setting Source Addendum is provided to assist the environmental professional in forming an opinion about the impact of potential contaminant migration.

Assessment of the impact of contaminant migration generally has two principal investigative components:

- Groundwater flow direction, and
 Groundwater flow velocity.

Groundwater flow direction may be impacted by surface topography, hydrology, hydrogeology, characteristics of the soil, and nearby wells. Groundwater flow velocity is generally impacted by the nature of the geologic strata.

GROUNDWATER FLOW DIRECTION INFORMATION

Groundwater flow direction for a particular site is best determined by a qualified environmental professional using site-specific well data. If such data is not reasonably ascertainable, it may be necessary to rely on other sources of information, such as surface topographic information, hydrologic information, hydrogeologic data collected on nearby properties, and regional groundwater flow information (from deep aquifers).

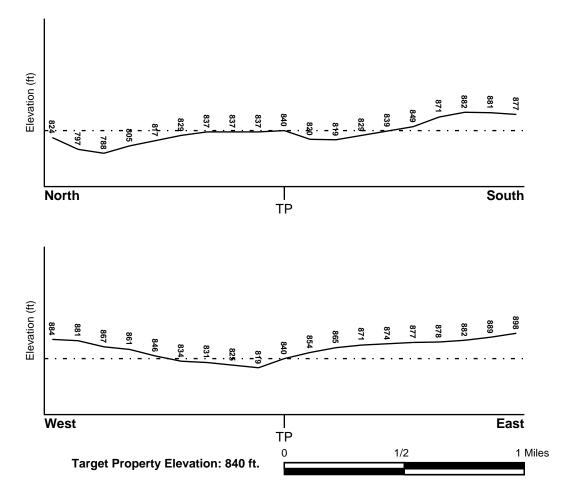
TOPOGRAPHIC INFORMATION

Surface topography may be indicative of the direction of surficial groundwater flow. This information can be used to assist the environmental professional in forming an opinion about the impact of nearby contaminated properties or, should contamination exist on the target property, what downgradient sites might be impacted.

TARGET PROPERTY TOPOGRAPHY

General Topographic Gradient: General WSW

SURROUNDING TOPOGRAPHY: ELEVATION PROFILES



Source: Topography has been determined from the USGS 7.5' Digital Elevation Model and should be evaluated on a relative (not an absolute) basis. Relative elevation information between sites of close proximity should be field verified.

HYDROLOGIC INFORMATION

Surface water can act as a hydrologic barrier to groundwater flow. Such hydrologic information can be used to assist the environmental professional in forming an opinion about the impact of nearby contaminated properties or, should contamination exist on the target property, what downgradient sites might be impacted.

Refer to the Physical Setting Source Map following this summary for hydrologic information (major waterways and bodies of water).

FEMA FLOOD ZONE

Target Property County WASHTENAW, MI	FEMA Flood Electronic Data Not Available
Flood Plain Panel at Target Property:	Not Reported
Additional Panels in search area:	Not Reported
NATIONAL WETLAND INVENTORY	NWI Electronic
NWI Quad at Target Property ANN ARBOR EAST	Data Coverage YES - refer to the Overview Map and Detail Map

HYDROGEOLOGIC INFORMATION

Hydrogeologic information obtained by installation of wells on a specific site can often be an indicator of groundwater flow direction in the immediate area. Such hydrogeologic information can be used to assist the environmental professional in forming an opinion about the impact of nearby contaminated properties or, should contamination exist on the target property, what downgradient sites might be impacted.

Site-Specific Hydrogeological Data*:

Search Radius:	•	1.25 miles
Status:		Not found

AQUIFLOW®

Search Radius: 1.000 Mile.

EDR has developed the AQUIFLOW Information System to provide data on the general direction of groundwater flow at specific points. EDR has reviewed reports submitted by environmental professionals to regulatory authorities at select sites and has extracted the date of the report, groundwater flow direction as determined hydrogeologically, and the depth to water table.

	LOCATION	GENERAL DIRECTION
MAP ID	FROM TP	GROUNDWATER FLOW
1	0 - 1/8 Mile North	ENE
A2	1/4 - 1/2 Mile NNW	NNW
A3	1/4 - 1/2 Mile NNW	Ν
5	1/4 - 1/2 Mile SE	NNW
8	1/2 - 1 Mile SSE	NE
9	1/2 - 1 Mile NNE	ENE
11	1/2 - 1 Mile South	VARIES
12	1/2 - 1 Mile SSW	Not Reported
13	1/2 - 1 Mile North	Not Reported

For additional site information, refer to Physical Setting Source Map Findings.

GROUNDWATER FLOW VELOCITY INFORMATION

Groundwater flow velocity information for a particular site is best determined by a qualified environmental professional using site specific geologic and soil strata data. If such data are not reasonably ascertainable, it may be necessary to rely on other sources of information, including geologic age identification, rock stratigraphic unit and soil characteristics data collected on nearby properties and regional soil information. In general, contaminant plumes move more quickly through sandy-gravelly types of soils than silty-clayey types of soils.

GEOLOGIC INFORMATION IN GENERAL AREA OF TARGET PROPERTY

Geologic information can be used by the environmental professional in forming an opinion about the relative speed at which contaminant migration may be occurring.

ROCK STRATIGRAPHIC UNIT

GEOLOGIC AGE IDENTIFICATION

Era:	Paleozoic	Category:	Stratified Sequence
System:	Mississippian		
Series:	Osagean and Kinderhookian Series		
Code:	M1 (decoded above as Era, System & S	Series)	

Geologic Age and Rock Stratigraphic Unit Source: P.G. Schruben, R.E. Arndt and W.J. Bawiec, Geology of the Conterminous U.S. at 1:2,500,000 Scale - a digital representation of the 1974 P.B. King and H.M. Beikman Map, USGS Digital Data Series DDS - 11 (1994).

DOMINANT SOIL COMPOSITION IN GENERAL AREA OF TARGET PROPERTY

The U.S. Department of Agriculture's (USDA) Soil Conservation Service (SCS) leads the National Cooperative Soil Survey (NCSS) and is responsible for collecting, storing, maintaining and distributing soil survey information for privately owned lands in the United States. A soil map in a soil survey is a representation of soil patterns in a landscape. Soil maps for STATSGO are compiled by generalizing more detailed (SSURGO) soil survey maps. The following information is based on Soil Conservation Service STATSGO data.

Soil Component Name:	BOYER	
Soil Surface Texture:	sandy loam	
Hydrologic Group:	Class B - Moderate infiltration rates. Deep and moderately deep, moderately well and well drained soils with moderately coarse textures.	
Soil Drainage Class:	Well drained. Soils have intermediate water holding capacity. Depth to water table is more than 6 feet.	
Hydric Status: Soil does not meet the requirements for a hydric soil.		
Corrosion Potential - Uncoated Steel: LOW		

Depth to Bedrock Min:	> 60 inches
-----------------------	-------------

Depth to Bedrock Max: > 60 inches

	Soil Layer Information						
Boundary Classification							
Layer	Upper	Lower	Soil Texture Class	AASHTO Group	Unified Soil	Permeability Rate (in/hr)	Soil Reaction (pH)
1	0 inches	7 inches	sandy loam	Granular materials (35 pct. or less passing No. 200), Silty, or Clayey Gravel and Sand.	COARSE-GRAINED SOILS, Sands, Sands with fines, Silty Sand.	Max: 6.00 Min: 2.00	Max: 7.30 Min: 5.60
2	7 inches	18 inches	loamy sand	Granular materials (35 pct. or less passing No. 200), Silty, or Clayey Gravel and Sand.	COARSE-GRAINED SOILS, Sands, Sands with fines, Silty Sand.	Max: 6.00 Min: 2.00	Max: 7.30 Min: 5.60
3	18 inches	34 inches	sandy loam	Granular materials (35 pct. or less passing No. 200), Silty, or Clayey Gravel and Sand.	COARSE-GRAINED SOILS, Sands, Sands with fines, Clayey sand.	Max: 6.00 Min: 2.00	Max: 7.80 Min: 5.60
4	34 inches	60 inches	gravelly - sand	Granular materials (35 pct. or less passing No. 200), Stone Fragments, Gravel and Sand.	COARSE-GRAINED SOILS, Sands, Clean Sands, Poorly graded sand.	Max: 20.00 Min: 20.00	Max: 8.40 Min: 7.40

OTHER SOIL TYPES IN AREA

Based on Soil Conservation Service STATSGO data, the following additional subordinant soil types may appear within the general area of target property.

Soil Surface Textures:	loamy sand muck loam
Surficial Soil Types:	loamy sand muck loam
Shallow Soil Types:	silty clay loam sandy loam clay loam
Deeper Soil Types:	sand sand and gravel stratified clay loam loam

coarse sand muck

LOCAL / REGIONAL WATER AGENCY RECORDS

EDR Local/Regional Water Agency records provide water well information to assist the environmental professional in assessing sources that may impact ground water flow direction, and in forming an opinion about the impact of contaminant migration on nearby drinking water wells.

WELL SEARCH DISTANCE INFORMATION

DATABASE	SEARCH DISTANCE (miles)		
Federal USGS	1.000		
Federal FRDS PWS	Nearest PWS within 1 mile		
State Database	1.000		

FEDERAL USGS WELL INFORMATION

		LOCATION
MAP ID	WELL ID	FROM TP
No Wells Found		

FEDERAL FRDS PUBLIC WATER SUPPLY SYSTEM INFORMATION

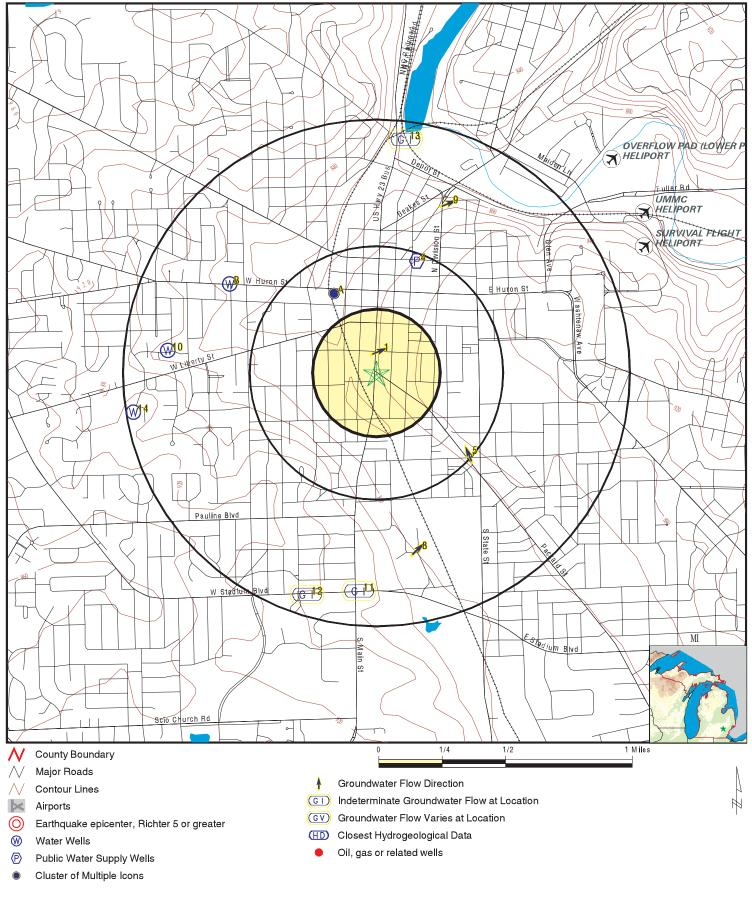
MAP ID	WELL ID	LOCATION FROM TP
4	MI0003940	1/4 - 1/2 Mile NNE

Note: PWS System location is not always the same as well location.

STATE DATABASE WELL INFORMATION

MAP ID	WELL ID	LOCATION FROM TP
B6	MI3000000052296	1/2 - 1 Mile WNW
B7	MI300000052297	1/2 - 1 Mile WNW
10	MI300000051895	1/2 - 1 Mile West
14	MI300000051505	1/2 - 1 Mile West

PHYSICAL SETTING SOURCE MAP - 3594421.2s



SITE NAME:Baker CommonsCLIENT:Environmental Resources Group, Inc.ADDRESS:106 Packard Ann Arbor MI 48104CONTACT:Penny M. DwoinenLAT/LONG:42.2767 / 83.7486INQUIRY #:3594421.2sDATE:May 01, 2013 3:51 pm

Map ID Direction Distance Elevation					Database	EDR ID Number
1 North 0 - 1/8 Mile Higher	Deepest V	tter Flow: t Water Table Depth: Vater Table Depth: Vater Table Depth:	810318 ENE 20 112 Not Reported 12/1991		AQUIFLOW	39436
A2 NNW 1/4 - 1/2 Mile Lower	Deepest V	iter Flow: it Water Table Depth: Vater Table Depth: Vater Table Depth:	810148 NNW Not Reported Not Reported 6 04/23/1996		AQUIFLOW	45873
A3 NNW 1/4 - 1/2 Mile Lower	Deepest V	ater Flow: t Water Table Depth: Vater Table Depth: Vater Table Depth:	810075 N 6.16 6.90 Not Reported 04/1990		AQUIFLOW	63226
4 NNE 1/4 - 1/2 Mile Higher					FRDS PWS	MI0003940
Pwsid: State: Pws name:		MI0003940 MI LOCH ALPINE S/	ANITARY AUTH	Epa region: County: HORITY	05 Washtenaw	
Population S PWS Source Pws type:		1590 Groundwater CWS	-	Pwssvcconn:	530	
Status: Facility id: Facility name		Active 2182 WELL 1		Owner type:	Local_Govt	
Facility type: Treatment of Contact nam Original nam	bjective: ne:	Well iron removal GEYER, DAN GEYER, DAN		Treatment process:	filtration, pressure sa	and
Contact pho Contact add Contact city: Contact zip:	ne: ress2:	734-426-4545 Not Reported ANN ARBOR 48103		Contact address1:	4530 West Huron Ri	iver Drive
Facility id: Facility name Facility type: Treatment of		2183 WELL 2 Well iron removal		Treatment process:	filtration, pressure sa	and

Facility id: Facility name: Facility type: Treatment objective:	3200 WELL 3 Well iron removal	Treatment process:	filtration, pressure sand
Facility id: Facility name: Facility type: Treatment objective:	4102 DISTRIBUTION SYSTEM Distribution_system_zone iron removal	Treatment process:	filtration, pressure sand
Facility id: Facility name: Facility type: Treatment objective:	6843 LOCH ALPINE DR WEST Storage iron removal	Treatment process:	filtration, pressure sand
Facility id: Facility name: Facility type: Treatment objective:	8249 IRON REMOVAL PLANT Treatment_plant iron removal	Treatment process:	filtration, pressure sand
Facility id: Facility name: Facility type: Treatment objective:	2182 WELL 1 Well disinfection	Treatment process:	hypochlorination, pre
Facility id: Facility name: Facility type: Treatment objective:	2183 WELL 2 Well disinfection	Treatment process:	hypochlorination, pre
Facility id: Facility name: Facility type: Treatment objective:	3200 WELL 3 Well disinfection	Treatment process:	hypochlorination, pre
Facility id: Facility name: Facility type: Treatment objective:	4102 DISTRIBUTION SYSTEM Distribution_system_zone disinfection	Treatment process:	hypochlorination, pre
Facility id: Facility name: Facility type: Treatment objective:	6843 LOCH ALPINE DR WEST Storage disinfection	Treatment process:	hypochlorination, pre
Facility id: Facility name: Facility type: Treatment objective:	8249 IRON REMOVAL PLANT Treatment_plant disinfection	Treatment process:	hypochlorination, pre
Facility id: Facility name: Facility type: Treatment objective:	2182 WELL 1 Well manganese removal	Treatment process:	filtration, greensand

	Facility id:	2183			
	Facility name:	WELL 2			
	Facility type:	Well	Treatme	ent process:	filtration, greensand
	Treatment objective:	manganese removal			
	Facility id:	3200			
	Facility name:	WELL 3			
	Facility type:	Well	Treatme	ent process:	filtration, greensand
	Treatment objective:	manganese removal			-
	Facility id:	4102			
	Facility name:	DISTRIBUTION SYSTEM			
	Facility type:	Distribution_system_zone	Treatme	ent process:	filtration, greensand
	Treatment objective:	manganese removal			
	Facility id:	6843			
	Facility name:	LOCH ALPINE DR WEST			
	Facility type:	Storage	Treatme	ent process:	filtration, greensand
	Treatment objective:	manganese removal			
	Facility id:	8249			
	Facility name:	IRON REMOVAL PLANT			
	Facility type:	Treatment_plant	Treatme	ent process:	filtration, greensand
	Treatment objective:	manganese removal			
	PWS ID:	MI0003940			
	Date Initiated:		tivated	Not Reported	
	PWS Name:	LOCH ALPINE SANITARY AUTH		Not Reported	
	i wo name.	LOCH ALPINE SANITARY AUTH	-		
		4530 WEST HURON RIVER DRI			
		ANN ARBOR, MI 48103	•=		
	Addressee / Facility:	Not Reported			
	Facility Latitude:	42 16 59		Facility Longitude:	083 44 44
	City Served:	Not Reported		Longitudo.	
	Treatment Class:	Treated		Population:	1233
	Vieletiene information net m	an anta d			
	Violations information not re	еропеа.			
E	NFORCEMENT INFORMAT	ION:			
	System Name:	LOCH ALPINE SANITARY AUTH	ю		
	Violation Type:	Monitoring, Routine Major (TCR)			
	Contaminant:	COLIFORM (TCR)			
	Compliance Period:	1994-07-01 - 1994-07-31			
	Violation ID:	9440001			
	Enforcement Date:	1994-08-10		Enf. Action:	State Violation/Reminder Notice
	System Name:	LOCH ALPINE SANITARY AUTH	ю		
	Violation Type:	Monitoring, Routine Major (TCR)			
	Contaminant:	COLIFORM (TCR)			
	Compliance Period:	1994-07-01 - 1994-07-31			
	Violation ID:	9440001			
	Enforcement Date:	1994-08-10		Enf. Action:	State Public Notif Requested

Map ID Direction						
Distance Elevation					Database	EDR ID Number
5 SE 1/4 - 1/2 Mile Higher	Site ID: Groundwater Flow: Shallowest Water Table Depth: Deepest Water Table Depth: Average Water Table Depth: Date:	810427 NNW Not Reported Not Reported 25.3 09/24/1996			AQUIFLOW	39435
B6 WNW 1/2 - 1 Mile Lower				I	MI WELLS	MI300000052296
Wellid: County: Town range: Owner name: Well addr: Well depth: Well type: Wssn:	81000010160 Washtenaw 02S 05E COMMUNITY DE 1000 HURON RIV 183 Household 0		Import id: Township: Section: ANN AR	Not R Scio 3	eported	
Well num: Const date: Case dia: Case depth: Screen frm: Screen to: Swl: Test depth: Test hours:	Not Reported 2000-02-16 14:08 5 175 173 183 106 116 2	3:45.000	Driller id: Case type:	524 PVC F	Plastic	
Test rate: Grouted: Latitude: Longitude: Methd coll:	10 1 42.28178523 -83.7598847 Address Matching	g-House Numb	Test methd: Pmp cpcity: er	Unkno 0	own	
Elevation: Elev methd: Elev flag: Swl flag:	837 Topographoc Maj Not Reported Not Reported	o Interpolation	Depth flag:	Not R	eported	
Elev dem: Elev miv: Aq flag: Pct aq:	833 837 Not Reported 16		Elev dif: Aq code:	4 Drift V	Vell	
Pct aq d: Pct maq: Pct maq r: Pct cm d:	16 0 0 56		Pct aq r: Pct maq d: Pct cm: Pct cm r:	0 0 56 0		
Pct pcm: Pct pcm r: Pct na d: Pct flag: D r type:	28 0 0 Not Reported Not Reported		Pct pcm d: Pct na: Pct na r: Rock top: Spc cpcity:	28 0 0 -1 0		
A thicknes: A pct maq: A pct cm: A thickns2:	8 0 0 77		A pct aq: A pct pcm: A pct na: A pct na: A pct aq2:	0 100 0 12		

A pct maq2:	0	A pct pcm2:	10
A pct cm2:	78	A pct na2:	0
A hit swl:	F	A hit top:	F
A hit rock:	F	A sc lith1:	Clay & Sand
A sc Imod1:	Fine	A sc Imag1:	PCM
A sc lpct1:	80	A sc lith2:	Clay
A sc Imod2:	Not Reported	A sc Imaq2:	CM
A sc lpct2:	20	Pct aq 1:	0
Pct mag 1:	0	Pct cm 1:	100
Pct pcm 1:	0	Pct na 1:	0
Pct ag 2:	0	Pct mag 2:	0
Pct cm 2:	60	Pct pcm 2:	40
Pct na 2:	0	Pct aq 3:	40 0
Pct mag 3:	0	Pct cm 3:	0
Pct pcm 3:	100	Pct na 3:	0
	0		0
Pct aq 4: Pct cm 4:	25	Pct maq 4:	0 75
	0	Pct pcm 4:	70
Pct na 4:		Pct aq 5:	
Pct maq 5:	0	Pct cm 5:	30
Pct pcm 5:	0	Pct na 5:	0
Pct aq 6:	60	Pct maq 6:	0
Pct cm 6:	40	Pct pcm 6:	0
Pct na 6:	0	Pct aq 7:	0
Pct maq 7:	0	Pct cm 7:	100
Pct pcm 7:	0	Pct na 7:	0
Pct aq 8:	0	Pct maq 8:	0
Pct cm 8:	0	Pct pcm 8:	0
Pct na 8:	0	Pct aq 9:	0
Pct maq 9:	0	Pct cm 9:	0
Pct pcm 9:	0	Pct na 9:	0
Pct aq 10:	0	Pct maq 10:	0
Pct cm 10:	0	Pct pcm 10:	0
Pct na 10:	0	Pct aq 11:	0
Pct maq 11:	0	Pct cm 11:	0
Pct pcm 11:	0	Pct na 11:	0
Pct aq 12:	0	Pct maq 12:	0
Pct cm 12:	0	Pct pcm 12:	0
Pct na 12:	0	Pct aq 13:	0
Pct maq 13:	0	Pct cm 13:	0
Pct pcm 13:	0	Pct na 13:	0
Within sec:	N	Loc match:	Y
Aq code 1:	Not Reported		
Hit swl:	Not Reported		
Athk2:	0		
Horiz Conduct:	0		
Vert Conduct:	0		
T2:	0		
D50plek:	0		

B7 WNW 1/2 - 1 Mile Lower

MI WELLS MI300000052297

Wellid:	81000010161	Import id:	Not Reported
County:	Washtenaw	Township:	Scio
Town range:	02S 05E	Section:	3
Owner name:	COMM. DEV. GROUP OF ANN	ARBOR	
Well addr:	1000 HURON RIVER		
Well depth:	184		
Well type:	Household		
Wssn:	0		
Well num:	Not Reported	Driller id:	524
Const date:	2000-02-16 14:17:27.000	Case type:	PVC Plastic
Case dia:	5		
Case depth:	179		
Screen frm:	179		
Screen to:	184		
Swl:	106		
Test depth:	107		
Test hours:	2		
Test rate:	12	Test methd:	Unknown
Grouted:	1	Pmp cpcity:	0
Latitude:	42.28178523		
Longitude:	-83.7598847		
Methd coll:	Address Matching-House Numb	er	
Elevation:	837		
Elev methd:	Topographoc Map Interpolation	Depth flag:	Not Reported
Elev flag:	Not Reported		
Swl flag:	Not Reported		
Elev dem:	833	Elev dif:	4
Elev miv:	837	Aq code:	Drift Well
Aq flag:	Not Reported		
Pct aq:	37		
Pct aq d:	37	Pct aq r:	0
Pct maq:	0	Pct maq d:	0
Pct maq r:	0	Pct cm:	59
Pct cm d:	59	Pct cm r:	0
Pct pcm:	4	Pct pcm d:	4
Pct pcm r:	0	Pct na:	0
Pct na d:	0	Pct na r:	0
Pct flag:	Not Reported	Rock top:	-1
D r type:	Not Reported	Spc cpcity:	0
A thicknes:	7	A pct aq:	0
A pct maq:	0	A pct pcm:	100
A pct cm:	0	A pct na:	0
A thickns2:	78	A pct aq2:	3
A pct maq2:	0	A pct pcm2:	9
A pct cm2:	88	A pct na2:	0
A hit swl:	F	A hit top:	F
A hit rock:	F	A sc lith1:	Clay Sand Gravel
A sc Imod1:	Not Reported	A sc Imaq1:	PCM
A sc lpct1:	100	A sc lith2:	Not Reported
A sc Imod2:	Not Reported	A sc Imaq2:	Not Reported
A sc lpct2:	0	Pct aq 1:	0
Pct maq 1:	0	Pct cm 1:	100
Pct pcm 1:	0	Pct na 1:	0
Pct aq 2:	0	Pct maq 2:	0
Pct cm 2:	100	Pct pcm 2:	0
Pct na 2:	0	Pct aq 3:	100
Pct maq 3:	0	Pct cm 3:	0
Pct pcm 3:	0	Pct na 3:	0
Pct aq 4:	100	Pct maq 4:	0
Pct cm 4:	0	Pct pcm 4:	0
Pct na 4:	0	Pct aq 5:	100
Pct maq 5:	0	Pct cm 5:	0
Pct pcm 5:	0	Pct na 5:	0

Pct aq 6: Pct cm 6: Pct na 6: Pct maq 7: Pct pcm 7: Pct aq 8: Pct cm 8: Pct na 8: Pct maq 9: Pct pcm 9: Pct aq 10: Pct aq 10: Pct cm 10: Pct na 10: Pct maq 11: Pct pcm 11: Pct aq 12: Pct aq 12: Pct maq 13: Pct pcm 13: Within sec: Aq code 1: Hit swl: Athk2: Horiz Conduct: T2: D50plek:			Pct maq 6: Pct pcm 6: Pct aq 7: Pct aq 7: Pct na 7: Pct maq 8: Pct pcm 8: Pct aq 9: Pct cm 9: Pct maq 10: Pct pcm 10: Pct pcm 10: Pct aq 11: Pct aq 11: Pct maq 12: Pct maq 12: Pct aq 13: Pct cm 13: Pct na 13: Loc match:	0 0 100 0 0 0 0 0 0 0 0 0 0 0 0 0 0 0 0	
8 SSE 1/2 - 1 Mile Higher	Site ID: Groundwater Flow: Shallowest Water Table Depth: Deepest Water Table Depth: Average Water Table Depth: Date:	810159 NE Not Reported Not Reported 7 09/30/1996		AQUIFLO	N 45907
9 NNE 1/2 - 1 Mile Lower	Site ID: Groundwater Flow: Shallowest Water Table Depth: Deepest Water Table Depth: Average Water Table Depth: Date:	810292 ENE Not Reported Not Reported 7 01/10/1992		AQUIFLO	N 39428
10 West 1/2 - 1 Mile Higher				MIWELLS	MI300000051895
Wellid: County: Town range: Owner name: Well addr: Well depth: Well depth: Well type: Wssn: Well num: Const date: Case dia:	81000005043 Washtenaw 02S 06E CITY OF ANN AF ANN ARBOR WE 173 Type I public 220 ANN ARBOR WE 1962-01-01 00:00 28	ill #1 Montgo		81727630301 Ann Arbor 30 0 Unknown	

Case depth:	132		
Screen frm:	0		
Screen to:	0		
Swl:	999.99		
Test depth:	0		
Test hours:	0		
Test rate:	1250	Test methd:	Unknown
Grouted:	1	Pmp cpcity:	1250
Latitude:	42.277985	1 1 9	
Longitude:	-83.764646		
Methd coll:	GPS Code Measurement Differe	ential (DGPS)	
Elevation:	850		
Elev methd:	Topographoc Map Interpolation	Depth flag:	Not Reported
Elev flag:	Not Reported		
Swl flag:	SWL > Well Depth		
Elev dem:	846	Elev dif:	4
Elev miv:	850	Aq code:	Unknown Lithology
Aq flag:	Not Reported		
Pct aq:	0		
Pct aq d:	0	Pct aq r:	0
Pct maq:	0	Pct maq d:	0
Pct maq r:	0	Pct cm:	0
Pct cm d:	0	Pct cm r:	0
Pct pcm:	0	Pct pcm d:	0
Pct pcm r:	0	Pct na:	0
Pct na d:	0	Pct na r:	0
Pct flag:	Not Reported	Rock top:	-3
D r type:	Not Reported	Spc cpcity:	0
A thicknes:	0	A pct aq:	0
A pct maq:	0	A pct pcm:	0
A pct cm:	0	A pct na:	0
A thickns2:	0	A pct aq2:	0
A pct maq2:	0	A pct pcm2:	0
A pct cm2:	0	A pct na2:	0
A hit swl:	F	A hit top:	F
A hit rock:	•	A sc lith1:	Not Reported
A sc Imod1:	Not Reported	A sc Imaq1:	Not Reported
A sc lpct1:	0 Not Reported	A sc lith2:	Not Reported
A sc Imod2:	Not Reported 0	A sc Imaq2:	Not Reported 0
A sc lpct2: Pct mag 1:	0	Pct aq 1: Pct cm 1:	0
Pct pcm 1:	0	Pct na 1:	100
Pct aq 2:	0	Pct maq 2:	0
Pct cm 2:	0	Pct pcm 2:	0
Pct na 2:	100	Pct aq 3:	0
Pct mag 3:	0	Pct cm 3:	0
Pct pcm 3:	0	Pct na 3:	100
Pct aq 4:	0	Pct maq 4:	0
Pct cm 4:	0	Pct pcm 4:	0
Pct na 4:	100	Pct aq 5:	0
Pct maq 5:	0	Pct cm 5:	0
Pct pcm 5:	0	Pct na 5:	100
Pct aq 6:	0	Pct maq 6:	0
Pct cm 6:	0	Pct pcm 6:	0
Pct na 6:	100	Pct aq 7:	0
Pct maq 7:	0	Pct cm 7:	0
Pct pcm 7:	0	Pct na 7:	100
Pct aq 8:	0	Pct maq 8:	0
Pct cm 8:	0	Pct pcm 8:	0
Pct na 8:	0	Pct aq 9:	0
Pct maq 9:	0	Pct cm 9:	0
Pct pcm 9:	0	Pct na 9:	0

Pct aq 10: Pct cm 10: Pct na 10: Pct maq 11: Pct pcm 11: Pct aq 12: Pct cm 12: Pct na 12: Pct maq 13: Pct pcm 13: Within sec: Aq code 1: Hit swl: Athk2: Horiz Conduct T2: D50plek:			Pct maq 10: Pct pcm 10: Pct aq 11: Pct cm 11: Pct na 11: Pct maq 12: Pct pcm 12: Pct aq 13: Pct cm 13: Pct na 13: Loc match:	0 0 0 0 0 0 0 0 0 7	
11 South 1/2 - 1 Mile Higher	Site ID: Groundwater Flow: Shallowest Water Table Depth: Deepest Water Table Depth: Average Water Table Depth: Date:	810343 VARIES 3 7 Not Reported 03/18/1997		AQUIFLOW	63203
12 SSW 1/2 - 1 Mile Higher	Site ID: Groundwater Flow: Shallowest Water Table Depth: Deepest Water Table Depth: Average Water Table Depth: Date:	810260 Not Reported 2 4 Not Reported 09/05/1991		AQUIFLOW	45838
13 North 1/2 - 1 Mile Lower	Site ID: Groundwater Flow: Shallowest Water Table Depth: Deepest Water Table Depth: Average Water Table Depth: Date:	Not Reported Not Reported Not Reported 3.5 12/17/1991		AQUIFLOW	45843
14 West 1/2 - 1 Mile Higher				MI WELLS	MI300000051505
Wellid: County: Town range: Owner name: Well addr: Well depth: Well depth: Well type: Wssn: Well num: Const date: Case dia:	81000005042 Washtenaw 02S 06E SNYDER, DORIS 5 RIDGEMOOR I 112 Household 0 Not Reported 1984-08-31 00:00 4	DR.	Import id: Township: Section: Driller id: Case type:	81727630001 Ann Arbor 30 26 Steel-black	

Case depth:	108		
Screen frm:	108		
Screen to:	112		
Swl: Toot doothy	63		
Test depth:	85		
Test hours:	1	Test methd:	Linknown
Test rate:	20 1		Unknown 0
Grouted: Latitude:	42.2744577482	Pmp cpcity:	0
Longitude:			
Methd coll:	-83.7672956333 Interpolation-Map		
Elevation:	918		
Elev methd:	Topographoc Map Interpolation	Depth flag:	Not Reported
Elev flag:	Not Reported	Deptil hag.	Not Reported
Swl flag:	Not Reported		
Elev dem:	912	Elev dif:	6
Elev miv:	918	Aq code:	Drift Well
Aq flag:	Not Reported		211111101
Pct aq:	52		
Pct aq d:	52	Pct aq r:	0
Pct mag:	0	Pct mag d:	0
Pct mag r:	0	Pct cm:	48
Pct cm d:	48	Pct cm r:	0
Pct pcm:	0	Pct pcm d:	0
Pct pcm r:	0	Pct na:	0
Pct na d:	0	Pct na r:	0
Pct flag:	Not Reported	Rock top:	-1
D r type:	Not Reported	Spc cpcity:	0
A thicknes:	23	A pct aq:	100
A pct maq:	0	A pct pcm:	0
A pct cm:	0	A pct na:	0
A thickns2:	49	A pct aq2:	47
A pct maq2:	0	A pct pcm2:	0
A pct cm2:	53	A pct na2:	0
A hit swl:	F	A hit top:	F
A hit rock:	F	A sc lith1:	Gravel
A sc Imod1:	Water Bearing	A sc Imaq1:	AQ
A sc lpct1:	100	A sc lith2:	Not Reported
A sc Imod2:	Not Reported	A sc Imaq2:	Not Reported
A sc lpct2:	0	Pct aq 1:	5
Pct maq 1:	0	Pct cm 1:	95
Pct pcm 1:	0 100	Pct na 1:	0 0
Pct aq 2: Pct cm 2:	0	Pct maq 2: Pct pcm 2:	0
Pct na 2:	0	Pct aq 3:	70
Pct mag 3:	0	Pct cm 3:	30
Pct pcm 3:	0	Pct na 3:	0
Pct aq 4:	0	Pct maq 4:	0
Pct cm 4:	100	Pct pcm 4:	0
Pct na 4:	0	Pct aq 5:	55
Pct mag 5:	0	Pct cm 5:	45
Pct pcm 5:	0	Pct na 5:	0
Pct aq 6:	0	Pct maq 6:	0
Pct cm 6:	0	Pct pcm 6:	0
Pct na 6:	0	Pct aq 7:	0
Pct maq 7:	0	Pct cm 7:	0
Pct pcm 7:	0	Pct na 7:	0
Pct aq 8:	0	Pct maq 8:	0
Pct cm 8:	0	Pct pcm 8:	0
Pct na 8:	0	Pct aq 9:	0
Pct maq 9:	0	Pct cm 9:	0
Pct pcm 9:	0	Pct na 9:	0

Pct aq 10:	0
Pct cm 10:	0
Pct na 10:	0
Pct maq 11:	0
Pct pcm 11:	0
Pct aq 12:	0
Pct cm 12:	0
Pct na 12:	0
Pct maq 13:	0
Pct pcm 13:	0
Within sec:	Y
Aq code 1:	D
Hit swl:	F
Athk2:	49
Horiz Conduct:	140.81638
Vert Conduct:	.00019
T2:	6900.0026
D50plek:	533.34275

Pct maq 10: Pct pcm 10: Pct aq 11: Pct cm 11: Pct na 11: Pct maq 12:	0 0 0 0 0
Pct pcm 12: Pct aq 13:	0 0
Pct cm 13:	0
Pct na 13:	0
Loc match:	Y

GEOCHECK[®] - PHYSICAL SETTING SOURCE MAP FINDINGS RADON

AREA RADON INFORMATION

State Database: MI Radon

Radon Test Results

48104 12/2/2006 1.3 48104 2/17/2006 1.3 48104 3/28/2006 1.3 48104 1/1/3/2007 1.3 48104 11/13/2007 1.3 48104 11/13/2007 1.3 48104 11/13/2007 1.3 48104 1/1/3/2007 1.3 48104 2/16/1997 1.3 48104 2/28/2005 1.3 48104 2/28/2005 1.3 48104 2/23/2009 1.3 48104 2/23/2009 1.3 48104 2/23/2001 1.2 48104 3/15/2001 1.2 48104 3/2/2001 1.1 48104 9/25/2001 1.1 48104 9/25/2001 1.1 48104 9/25/2001 1.1 48104 9/20200 1.1 48104 9/20200 1.1 48104 9/19/2005 1.9 48104 1/20/2005	Zipcode	Test Date	LT Sign	Result
48104 $2/17/2006$ 1.3 48104 $2/13/2006$ 1.3 48104 $2/13/2007$ 1.3 48104 $11/13/2007$ 1.3 48104 $11/13/2007$ 1.3 48104 $11/13/2007$ 1.3 48104 $2/16/1999$ 1.3 48104 $2/28/2005$ 1.3 48104 $2/28/2005$ 1.3 48104 $2/28/2005$ 1.3 48104 $2/24/2003$ 1.2 48104 $3/15/2001$ 1.2 48104 $3/15/2001$ 1.2 48104 $3/2/2004$ 1.1 48104 $3/2/2000$ 1.1 48104 $9/25/2001$ 1.1 48104 $9/25/2001$ 1.1 48104 $3/20/2004$ 1.1 48104 $9/25/2001$ 1.1 48104 $9/25/2001$ 1.1 48104 $9/25/2001$ 1.1 48104 $9/25/2001$ 1.1 48104 $9/25/2001$ 1.1				
48104 $2/17/2006$ 1.3 48104 $2/13/2006$ 1.3 48104 $2/13/2007$ 1.3 48104 $11/13/2007$ 1.3 48104 $11/13/2007$ 1.3 48104 $11/13/2007$ 1.3 48104 $2/16/1999$ 1.3 48104 $2/28/2005$ 1.3 48104 $2/28/2005$ 1.3 48104 $2/28/2005$ 1.3 48104 $2/24/2003$ 1.2 48104 $3/15/2001$ 1.2 48104 $3/15/2001$ 1.2 48104 $3/2/2004$ 1.1 48104 $3/2/2000$ 1.1 48104 $9/25/2001$ 1.1 48104 $9/25/2001$ 1.1 48104 $3/20/2004$ 1.1 48104 $9/25/2001$ 1.1 48104 $9/25/2001$ 1.1 48104 $9/25/2001$ 1.1 48104 $9/25/2001$ 1.1 48104 $9/25/2001$ 1.1	48104	12/2/2006		1.3
48104 $3/28/2006$ 1.3 48104 $2/13/2006$ 1.3 48104 $11/13/2007$ 1.3 48104 $41/13/2007$ 1.3 48104 $4/18/1997$ 1.3 48104 $2/16/1999$ 1.3 48104 $2/28/2005$ 1.3 48104 $2/28/2005$ 1.3 48104 $2/28/2005$ 1.2 48104 $2/24/2003$ 1.2 48104 $2/24/2003$ 1.2 48104 $3/15/2001$ 1.2 48104 $3/15/2001$ 1.1 48104 $3/15/2001$ 1.1 48104 $3/2/2000$ 1.1 48104 $3/2/2001$ 1.1 48104 $3/20/2004$ 1.1 48104 $4/27/2001$ 1.1 48104 $4/27/2001$ 1.1 48104 $4/20/2006$ 1.9 48104 $4/20/2006$ 1.9 48104 $4/20/2006$ 1.9 48104 $1/25/2003$ 1.9				
48104 $2/13/2006$ 1.3 48104 $11/13/2007$ 1.3 48104 $11/13/2007$ 1.3 48104 $41/18/1997$ 1.3 48104 $2/16/1999$ 1.3 48104 $2/28/2005$ 1.3 48104 $2/23/2009$ 1.3 48104 $2/23/2009$ 1.3 48104 $2/23/2009$ 1.2 48104 $2/24/2003$ 1.2 48104 $3/15/2001$ 1.2 48104 $3/4/1997$ 1.1 48104 $9/25/2001$ 1.1 48104 $3/15/2001$ 1.1 48104 $9/22/2000$ 1.1 48104 $9/22/2000$ 1.1 48104 $4/27/2001$ 1.1 48104 $4/20/2006$ 1.9 48104 $4/20/2006$ 1.9 48104 $3/29/2003$ 1.9 48104 $3/29/2003$ 1.9 48104 $3/29/2003$ 1.9 48104 $1/23/2007$ 1.0 <tr< td=""><td></td><td></td><td></td><td></td></tr<>				
48104 $11/13/2007$ 1.3 48104 $11/13/2007$ 1.3 48104 $41/18/1997$ 1.3 48104 $21/16/1999$ 1.3 48104 $21/28/2002$ 1.3 48104 $21/28/2005$ 1.3 48104 $21/28/2005$ 1.3 48104 $21/28/2003$ 1.2 48104 $21/24/2003$ 1.2 48104 $21/24/2003$ 1.2 48104 $31/5/2001$ 1.2 48104 $31/5/2001$ 1.2 48104 $31/5/2001$ 1.1 48104 $31/5/2001$ 1.1 48104 $31/5/2001$ 1.1 48104 $32/2/2000$ 1.1 48104 $32/2/2000$ 1.1 48104 $32/2/2004$ 1.1 48104 $41/27/2001$ 1.1 48104 $41/20/2005$ 1.9 48104 $37/2006$ 1.9 48104 $32/2/2003$ 1.9 48104 $32/2/2003$ 1.9 48104 $32/2/2003$ 1.9 48104 $12/21/2006$ 1.9 48104 $12/21/2006$ 1.9 48104 $12/25/2003$ 1.9 48104 $12/25/2007$ 1.0 48104 $12/25/2007$ 1.0 48104 $12/25/2007$ 1.9 48104 $12/25/2007$ 1.9 48104 $21/3/2006$ 1.9 48104 $21/3/2006$ 1.9 48104 $21/3/2006$ 1.9 48104				
48104 $11/13/2007$ 1.3 48104 $4/18/1997$ 1.3 48104 $2/16/1999$ 1.3 48104 $2/28/2005$ 1.3 48104 $2/28/2005$ 1.3 48104 $2/28/2009$ 1.3 48104 $2/28/2003$ 1.2 48104 $2/24/2003$ 1.2 48104 $3/15/2001$ 1.2 48104 $3/4/1997$ 1.1 48104 $3/4/1997$ 1.1 48104 $3/4/1997$ 1.1 48104 $3/25/2001$ 1.1 48104 $3/25/2001$ 1.1 48104 $3/25/2001$ 1.1 48104 $3/20/2004$ 1.1 48104 $4/27/2001$ 1.1 48104 $4/27/2001$ 1.1 48104 $4/20/2005$ 1.9 48104 $3/7/2006$ 1.9 48104 $3/7/2006$ 1.9 48104 $3/29/2003$ 1.9 48104 $3/29/2003$ 1.9 48104 $1/25/2003$ 1.9 48104 $1/25/2007$ 1.0 48104 $1/25/2007$ 1.0 48104 $1/25/2007$ 1.0 48104 $1/25/2007$ 1.9 48104 $2/13/2006$ 1.9 48104 $2/13/2006$ 1.9 48104 $2/13/2006$ 1.9 48104 $2/13/2006$ 1.9 48104 $2/13/2006$ 1.9 48104 $2/13/2006$ 1.9 48104 $2/13/2006$				-
48104 $4/18/1997$ 1.3 48104 $2/16/1999$ 1.3 48104 $1/24/2002$ 1.3 48104 $2/28/2005$ 1.3 48104 $2/23/2009$ 1.3 48104 $2/22/2003$ 1.2 48104 $2/24/2003$ 1.2 48104 $2/24/2003$ 1.2 48104 $3/15/2001$ 1.2 48104 $3/4/1997$ 1.1 48104 $3/4/1997$ 1.1 48104 $3/4/1997$ 1.1 48104 $3/2/2004$ 1.1 48104 $3/20/2004$ 1.1 48104 $4/27/2001$ 1.1 48104 $4/27/2001$ 1.1 48104 $4/20/2006$ 1.9 48104 $4/20/2006$ 1.9 48104 $4/20/2006$ 1.9 48104 $3/7/2006$ 1.9 48104 $3/29/2003$ 1.9 48104 $3/29/2003$ 1.9 48104 $1/25/2003$ 1.9 48104 $1/25/2003$ 1.9 48104 $1/25/2003$ 1.9 48104 $1/25/2003$ 1.9 48104 $1/25/2003$ 1.9 48104 $1/25/2007$ 1.0 48104 $1/25/2007$ 1.0 48104 $2/9/2007$ 1.9 48104 $2/9/2007$ 1.9 48104 $2/13/2006$ 1.9 48104 $2/12/2006$ 1.9 48104 $2/12/2006$ 1.9 48104 $2/12/2006$ 1.9 48104 $1/25/2007$ 1.0 </td <td></td> <td></td> <td></td> <td></td>				
48104 $2/16/1999$ 1.3 48104 $1/24/2002$ 1.3 48104 $2/23/2009$ 1.3 48104 $2/23/2009$ 1.3 48104 $2/23/2009$ 1.3 48104 $2/23/2009$ 1.2 48104 $2/24/2003$ 1.2 48104 $3/15/2001$ 1.2 48104 $3/41997$ 1.1 48104 $3/4/1997$ 1.1 48104 $3/4/1997$ 1.1 48104 $3/25/2001$ 1.1 48104 $3/15/2001$ 1.1 48104 $3/20/2004$ 1.1 48104 $3/20/2004$ 1.1 48104 $4/27/2001$ 1.1 48104 $4/20/2005$ 1.9 48104 $4/20/2005$ 1.9 48104 $3/7/2006$ 1.9 48104 $3/29/2003$ 1.9 48104 $3/29/2003$ 1.9 48104 $3/29/2003$ 1.9 48104 $1/25/2007$ 1.0 48104 $1/25/2007$ 1.0 48104 $1/25/2007$ 1.0 48104 $1/25/2007$ 1.0 48104 $1/25/2007$ 1.9 48104 $1/25/2007$ 1.9 48104 $1/25/2007$ 1.9 48104 $1/25/2007$ 1.9 48104 $1/25/2007$ 1.9 48104 $1/25/2007$ 1.9 48104 $1/25/2007$ 1.9 48104 $1/25/2007$ 1.9 48104 $1/25/2007$ 1.9 48104 $1/25/2007$ 1.9				
48104 $1/24/2002$ 1.3 48104 $2/28/2005$ 1.3 48104 $2/28/2009$ 1.3 48104 $6/26/1997$ 1.2 48104 $2/24/2003$ 1.2 48104 $2/24/2003$ 1.2 48104 $3/15/2001$ 1.2 48104 $3/4/1997$ 1.1 48104 $3/4/1997$ 1.1 48104 $3/4/25/2001$ 1.1 48104 $3/15/2001$ 1.1 48104 $3/15/2001$ 1.1 48104 $4/27/2000$ 1.1 48104 $4/27/2001$ 1.1 48104 $4/20/2005$ 1.9 48104 $4/20/2005$ 1.9 48104 $4/20/2005$ 1.9 48104 $3/1/1997$ 1.0 48104 $3/29/2003$ 1.9 48104 $3/29/2003$ 1.9 48104 $3/29/2003$ 1.9 48104 $3/29/2003$ 1.9 48104 $1/25/2007$ 1.0 48104 $1/25/2007$ 1.0 48104 $1/25/2007$ 1.0 48104 $2/13/2006$ 1.0 48104 $2/9/2007$ 1.9 48104 $2/9/2007$ 1.9 48104 $2/9/2007$ 1.9 48104 $2/9/2007$ 1.9 48104 $2/13/2006$ 1.9 48104 $2/13/2006$ 1.9 48104 $2/13/2006$ 1.9 48104 $2/13/2006$ 1.9 48104 $2/13/2006$ <	48104	2/16/1999		
48104 $2/23/2009$ 1.3 48104 $6/26/1997$ 1.2 48104 $2/24/2003$ 1.2 48104 $3/15/2001$ 1.2 48104 $9/25/2001$ 1.2 48104 $3/4/1997$ 1.1 48104 $3/4/1997$ 1.1 48104 $9/25/2001$ 1.1 48104 $9/25/2001$ 1.1 48104 $9/25/2001$ 1.1 48104 $9/25/2001$ 1.1 48104 $9/22/2000$ 1.1 48104 $4/27/2001$ 1.1 48104 $4/27/2001$ 1.1 48104 $4/20/2005$ 1.9 48104 $1/20/2005$ 1.9 48104 $3/7/2006$ 1.9 48104 $3/29/2003$ 1.9 48104 $3/29/2003$ 1.9 48104 $1/25/2007$ 1.0 48104 $1/25/2007$ 1.0 48104 $1/25/2007$ 1.9 48104 $2/13/2006$ 1.0 48104 $2/13/2006$ 1.0 48104 $1/25/2007$ 1.9 48104 $2/13/2006$ 1.0 48104 $2/13/2006$ 1.0 48104 $2/13/2006$ 1.9 48104 $2/13/2006$ 1.9 48104 $2/13/2006$ 1.9 48104 $2/13/2006$ 1.9 48104 $2/13/2006$ 1.9 48104 $2/13/2006$ 1.9 48104 $2/13/2006$ 1.9 48104 $2/13/2006$ 1.9 48104 $2/13/2006$ 1	48104	1/24/2002		
48104 $6/26/1997$ 1.2 48104 $2/24/2003$ 1.2 48104 $3/15/2001$ 1.2 48104 $9/25/2001$ 1.1 48104 $3/4/1997$ 1.1 48104 $3/4/1997$ 1.1 48104 $9/25/2001$ 1.1 48104 $9/25/2001$ 1.1 48104 $9/22/2000$ 1.1 48104 $4/27/2001$ 1.1 48104 $4/27/2001$ 1.1 48104 $4/27/2004$ 1.1 48104 $4/20/2004$ 1.1 48104 $4/20/2005$ 1.9 48104 $1/20/2005$ 1.9 48104 $1/20/2005$ 1.9 48104 $3/7/2006$ 1.9 48104 $3/29/2003$ 1.9 48104 $3/29/2003$ 1.9 48104 $1/25/2007$ 1.0 48104 $1/25/2007$ 1.0 48104 $1/25/2007$ 1.0 48104 $2/13/2006$ 1.9 48104 $1/25/2007$ 1.0 48104 $2/13/2006$ 1.0 48104 $2/13/2006$ 1.9 48104 $2/13/2006$ 1.9 48104 $2/13/2006$ 1.9 48104 $2/13/2006$ 1.9 48104 $2/13/2006$ 1.9 48104 $2/13/2006$ 1.9 48104 $2/13/2006$ 1.9 48104 $2/13/2006$ 1.9 48104 $2/13/2006$ 1.9 48104 $2/13/2006$	48104	2/28/2005		1.3
48104 $2/24/2003$ 1.2 48104 $3/15/2001$ 1.2 48104 $9/25/2001$ 1.1 48104 $6/30/2004$ 1.1 48104 $9/25/2001$ 1.1 48104 $9/25/2001$ 1.1 48104 $9/25/2001$ 1.1 48104 $9/22/2000$ 1.1 48104 $4/27/2001$ 1.1 48104 $4/27/2001$ 1.1 48104 $4/20/2005$ 1.9 48104 $4/20/2005$ 1.9 48104 $4/20/2006$ 1.9 48104 $3/7/2006$ 1.9 48104 $3/29/2003$ 1.9 48104 $3/29/2003$ 1.9 48104 $3/29/2003$ 1.9 48104 $1/25/2007$ 1.0 48104 $1/25/2007$ 1.0 48104 $1/25/2007$ 1.0 48104 $1/25/2007$ 1.9 48104 $1/25/2007$ 1.9 48104 $1/25/2007$ 1.9 48104 $1/25/2007$ 1.9 48104 $2/13/2006$ 1.9 48104 $2/13/2006$ 1.9 48104 $2/13/2006$ 1.9 48104 $2/13/2006$ 1.9 48104 $2/13/2006$ 1.9 48104 $2/13/2006$ 1.9 48104 $2/13/2006$ 1.9 48104 $2/13/2006$ 1.9 48104 $2/13/2006$ 1.9 48104 $2/13/2006$ 1.9 48104 $2/13/20$	48104	2/23/2009		1.3
48104 $3/15/2001$ 1.2 48104 $9/25/2001$ 1.2 48104 $3/4/1997$ 1.1 48104 $6/30/2004$ 1.1 48104 $9/25/2001$ 1.1 48104 $3/15/2001$ 1.1 48104 $9/22/2000$ 1.1 48104 $4/27/2001$ 1.1 48104 $4/27/2001$ 1.1 48104 $4/27/2001$ 1.1 48104 $4/20/2006$ 1.9 48104 $4/20/2006$ 1.9 48104 $4/20/2006$ 1.9 48104 $3/7/2006$ 1.9 48104 $3/2/2003$ 1.9 48104 $3/29/2003$ 1.9 48104 $1/25/2007$ 1.0 48104 $1/25/2007$ 1.0 48104 $1/25/2007$ 1.0 48104 $1/25/2007$ 1.9 48104 $1/25/2007$ 1.9 48104 $1/25/2007$ 1.9 48104 $2/13/2006$ 1.9 48104 $1/25/2007$ 1.0 48104 $2/13/2006$ 1.9 48104 $2/13/2006$ 1.9 48104 $2/13/2006$ 1.9 48104 $2/13/2006$ 1.9 48104 $2/13/2006$ 1.9 48104 $2/13/2006$ 1.9 48104 $2/13/2006$ 1.9 48104 $2/13/2006$ 1.9 48104 $2/13/2006$ 1.9 48104 $2/13/2006$ 1.9 48104 $2/13/2006$	48104	6/26/1997		1.2
48104 $9/25/2001$ 1.2 48104 $3/4/1997$ 1.1 48104 $6/30/2004$ 1.1 48104 $9/25/2001$ 1.1 48104 $9/25/2000$ 1.1 48104 $9/22/2000$ 1.1 48104 $4/27/2001$ 1.1 48104 $3/20/2004$ 1.1 48104 $3/20/2004$ 1.1 48104 $4/15/1997$ 1.0 48104 $9/19/2009$ 1.1 48104 $4/20/2006$ 1.9 48104 $3/7/2006$ 1.9 48104 $3/2/2003$ 1.9 48104 $3/2/2003$ 1.9 48104 $3/29/2003$ 1.9 48104 $1/25/2003$ 1.9 48104 $1/25/2007$ 1.0 48104 $1/25/2007$ 1.0 48104 $1/25/2007$ 1.0 48104 $1/25/2007$ 1.0 48104 $2/13/2006$ 1.0 48104 $2/13/2006$ 1.9 48104 $1/25/2007$ 1.0 48104 $2/13/2006$ 1.9 48104 $2/13/2006$ 1.9 48104 $2/13/2006$ 1.9 48104 $2/13/2006$ 1.9 48104 $2/13/2006$ 1.9 48104 $2/13/2006$ 1.9 48104 $2/13/2006$ 1.9 48104 $2/13/2006$ 1.9 48104 $2/13/2006$ 1.9 48104 $2/13/2006$ 1.9 48104 $2/13/2006$	48104	2/24/2003		1.2
48104 $3/4/1997$ 1.1 48104 $6/30/2004$ 1.1 48104 $9/25/2001$ 1.1 48104 $3/15/2001$ 1.1 48104 $9/22/2000$ 1.1 48104 $4/27/2001$ 1.1 48104 $4/27/2001$ 1.1 48104 $4/27/2001$ 1.1 48104 $4/27/2001$ 1.1 48104 $4/15/1997$ 1.0 48104 $4/15/1997$ 1.0 48104 $4/20/2005$ 1.9 48104 $4/20/2006$ 1.9 48104 $3/7/2006$ 1.9 48104 $3/1/1999$ 1.9 48104 $3/29/2003$ 1.9 48104 $3/29/2003$ 1.9 48104 $1/25/2007$ 1.0 48104 $1/25/2007$ 1.0 48104 $2/13/2006$ 1.0 48104 $2/9/2007$ 1.9 48104 $2/9/2007$ 1.9 48104 $2/9/2007$ 1.9 48104 $2/9/2007$ 1.9 48104 $2/9/2007$ 1.9 48104 $2/9/2007$ 1.9 48104 $2/13/2006$ 1.9 48104 $2/13/2006$ 1.9 48104 $2/13/2006$ 1.9 48104 $2/13/2006$ 1.9 48104 $2/13/2006$ 1.9 48104 $2/13/2006$ 1.9 48104 $2/13/2006$ 1.9 48104 $2/13/2006$ 1.9 48104 $2/13/2006$ 1.9 48104 $2/13/2006$ 1.9 <td>48104</td> <td>3/15/2001</td> <td></td> <td>1.2</td>	48104	3/15/2001		1.2
48104 $6/30/2004$ 1.1 48104 $9/25/2001$ 1.1 48104 $3/15/2001$ 1.1 48104 $9/22/2000$ 1.1 48104 $4/27/2001$ 1.1 48104 $4/27/2001$ 1.1 48104 $4/27/2004$ 1.1 48104 $4/27/2009$ 1.1 48104 $9/19/2009$ 1.1 48104 $9/19/2005$ 1.9 48104 $4/20/2006$ 1.9 48104 $3/7/2006$ 1.9 48104 $3/7/2006$ 1.9 48104 $3/2/2003$ 1.9 48104 $3/29/2003$ 1.9 48104 $3/29/2003$ 1.9 48104 $1/25/2007$ 1.0 48104 $1/25/2007$ 1.0 48104 $1/25/2007$ 1.0 48104 $2/9/2007$ 1.9 48104 $2/9/2007$ 1.9 48104 $2/9/2007$ 1.9 48104 $2/13/2006$ 1.9 48104 $2/13/2006$ 1.9 48104 $2/13/2006$ 1.9 48104 $2/13/2006$ 1.9 48104 $2/13/2006$ 1.9 48104 $2/13/2006$ 1.9 48104 $2/13/2006$ 1.9 48104 $2/13/2006$ 1.9 48104 $2/13/2006$ 1.9 48104 $2/13/2006$ 1.9 48104 $2/13/2006$ 1.9 48104 $2/13/2006$ 1.9 48104 $2/13/2006$ </td <td>48104</td> <td>9/25/2001</td> <td></td> <td>1.2</td>	48104	9/25/2001		1.2
48104 $9/25/2001$ 1.1 48104 $3/15/2001$ 1.1 48104 $9/22/2000$ 1.1 48104 $4/27/2001$ 1.1 48104 $4/27/2004$ 1.1 48104 $4/15/1997$ 1.0 48104 $9/19/2009$ 1.1 48104 $9/19/2005$ 1.9 48104 $4/20/2006$ 1.9 48104 $3/7/2006$ 1.9 48104 $3/7/2006$ 1.9 48104 $5/26/1998$ 1.9 48104 $3/29/2003$ 1.9 48104 $3/29/2003$ 1.9 48104 $1/25/2007$ 1.0 48104 $1/23/2007$ 1.0 48104 $1/25/2007$ 1.0 48104 $2/9/2007$ 1.9 48104 $2/9/2007$ 1.9 48104 $2/9/2007$ 1.9 48104 $2/13/2006$ 1.9 48104 $2/13/2006$ 1.9 48104 $2/13/2006$ 1.9 48104 $2/13/2006$ 1.9 48104 $2/13/2006$ 1.9 48104 $2/13/2006$ 1.9 48104 $2/13/2006$ 1.9 48104 $2/13/2006$ 1.9 48104 $2/13/2006$ 1.9 48104 $2/13/2006$ 1.9 48104 $4/10/2006$ $<$ 0.3 48104 $2/11/2009$ 48104 $2/13/2006$ 1.9 48104 $2/13/2006$ 1.9 48104 $2/13/2006$ <td>48104</td> <td>3/4/1997</td> <td></td> <td>1.1</td>	48104	3/4/1997		1.1
48104 $3/15/2001$ 1.1 48104 $9/22/2000$ 1.1 48104 $4/27/2001$ 1.1 48104 $3/20/2004$ 1.1 48104 $4/15/1997$ 1.0 48104 $9/19/2009$ 1.1 48104 $1/20/2005$ 1.9 48104 $4/20/2006$ 1.9 48104 $3/7/2006$ 1.9 48104 $3/7/2006$ 1.9 48104 $3/7/2006$ 1.9 48104 $3/2/2003$ 1.9 48104 $3/29/2003$ 1.9 48104 $3/29/2003$ 1.9 48104 $1/25/2007$ 1.0 48104 $1/23/2007$ 1.0 48104 $1/25/2007$ 1.0 48104 $2/13/2006$ 1.0 48104 $2/9/2007$ 1.9 48104 $2/9/2007$ 1.9 48104 $2/9/2007$ 1.9 48104 $2/13/2006$ 1.9 48104 $2/13/2006$ 1.9 48104 $2/13/2006$ 1.9 48104 $2/13/2006$ 1.9 48104 $2/13/2006$ 1.9 48104 $2/13/2006$ 1.9 48104 $2/13/2006$ 1.9 48104 $2/13/2006$ 1.9 48104 $2/13/2006$ 1.9 48104 $2/13/2006$ 1.9 48104 $2/13/2006$ 1.9 48104 $2/13/2006$ 1.9 48104 $2/14/2008$ $<$ 0.3 48104 2	48104	6/30/2004		1.1
48104 $9/22/2000$ 1.1 48104 $4/27/2001$ 1.1 48104 $3/20/2004$ 1.1 48104 $4/15/1997$ 1.0 48104 $9/19/2009$ 1.1 48104 $1/20/2005$ 1.9 48104 $4/20/2006$ 1.9 48104 $3/7/2006$ 1.9 48104 $3/7/2006$ 1.9 48104 $3/7/2006$ 1.9 48104 $3/2/2003$ 1.9 48104 $3/29/2003$ 1.9 48104 $3/29/2003$ 1.9 48104 $1/25/2003$ 1.9 48104 $1/23/2007$ 1.0 48104 $1/23/2007$ 1.0 48104 $1/25/2007$ 1.0 48104 $2/13/2006$ 1.0 48104 $2/9/2007$ 1.9 48104 $2/9/2007$ 1.9 48104 $2/13/2006$ 1.9 48104 $2/13/2006$ 1.9 48104 $2/13/2006$ 1.9 48104 $2/13/2006$ 1.9 48104 $2/13/2006$ 1.9 48104 $2/13/2006$ 1.9 48104 $2/13/2006$ 1.9 48104 $2/13/2006$ 1.9 48104 $2/13/2006$ 1.9 48104 $2/13/2006$ 1.9 48104 $2/13/2006$ 1.9 48104 $2/13/2006$ 1.9 48104 $2/13/2006$ 1.9 48104 $2/14/2008$ $<$ 0.3 48104	48104	9/25/2001		1.1
48104 $4/27/2001$ 1.1 48104 $3/20/2004$ 1.1 48104 $4/15/1997$ 1.0 48104 $9/19/2009$ 1.1 48104 $1/20/2005$ 1.9 48104 $4/20/2006$ 1.9 48104 $3/7/2006$ 1.9 48104 $3/7/2006$ 1.9 48104 $3/7/2006$ 1.9 48104 $3/7/2006$ 1.9 48104 $3/2/2003$ 1.9 48104 $3/29/2003$ 1.9 48104 $3/29/2003$ 1.9 48104 $1/25/2007$ 1.0 48104 $1/25/2007$ 1.0 48104 $1/25/2007$ 1.0 48104 $1/25/2007$ 1.9 48104 $1/25/2007$ 1.9 48104 $2/9/2007$ 1.9 48104 $2/9/2007$ 1.9 48104 $2/13/2006$ 1.9 48104 $2/13/2006$ 1.9 48104 $2/13/2006$ 1.9 48104 $2/13/2006$ 1.9 48104 $2/13/2006$ 1.9 48104 $2/13/2006$ 1.9 48104 $2/13/2006$ 1.9 48104 $2/13/2006$ 1.9 48104 $4/10/2006$ $<$ 0.3 48104 $2/14/2008$ $<$ 0.3 48104 $2/14/2008$ $<$	48104	3/15/2001		1.1
48104 $3/20/2004$ 1.1 48104 $4/15/1997$ 1.0 48104 $9/19/2009$ 1.1 48104 $1/20/2005$ 1.9 48104 $4/20/2006$ 1.9 48104 $3/7/2006$ 1.9 48104 $3/7/2006$ 1.9 48104 $2/11/1996$ 1.9 48104 $3/1/1999$ 1.9 48104 $3/2/2003$ 1.9 48104 $3/29/2003$ 1.9 48104 $3/29/2003$ 1.9 48104 $1/25/2007$ 1.0 48104 $1/23/2007$ 1.0 48104 $1/25/2007$ 1.0 48104 $1/25/2007$ 1.9 48104 $2/13/2006$ 1.9 48104 $2/9/2007$ 1.9 48104 $2/9/2007$ 1.9 48104 $2/13/2006$ 1.9 48104 $2/13/2006$ 1.9 48104 $2/13/2006$ 1.9 48104 $2/13/2006$ 1.9 48104 $2/13/2006$ 1.9 48104 $2/13/2006$ 1.9 48104 $2/13/2006$ 1.9 48104 $2/13/2006$ 1.9 48104 $2/13/2006$ 1.9 48104 $2/13/2006$ 1.9 48104 $2/13/2006$ 1.9 48104 $2/13/2006$ 1.9 48104 $2/13/2006$ 1.9 48104 $2/13/2006$ 1.9 48104 $2/13/2006$ 1.9 48104 $2/13/2006$ 1.9 48104 $2/13/2006$ 1.9<	48104	9/22/2000		1.1
48104 $4/15/1997$ 1.0 48104 $9/19/2009$ 1.1 48104 $1/20/2005$ 1.9 48104 $4/20/2006$ 1.9 48104 $3/7/2006$ 1.9 48104 $3/7/2006$ 1.9 48104 $3/7/2006$ 1.9 48104 $3/7/2006$ 1.9 48104 $3/2/2006$ 1.9 48104 $3/2/2003$ 1.9 48104 $3/29/2003$ 1.9 48104 $3/29/2003$ 1.9 48104 $1/25/2007$ 1.0 48104 $1/25/2007$ 1.0 48104 $1/25/2007$ 1.0 48104 $1/25/2007$ 1.9 48104 $2/9/2007$ 1.9 48104 $2/9/2007$ 1.9 48104 $2/13/2006$ 1.9 48104 $2/13/2006$ 1.9 48104 $2/13/2006$ 1.9 48104 $2/13/2006$ 1.9 48104 $2/13/2006$ 1.9 48104 $2/13/2006$ 1.9 48104 $2/13/2006$ 1.9 48104 $2/13/2006$ 1.9 48104 $2/13/2006$ 1.9 48104 $4/10/2006$ $<$ 0.3 48104 $2/14/2008$ $<$	48104	4/27/2001		1.1
48104 $9/19/2009$ 1.1 48104 $1/20/2005$ 1.9 48104 $4/20/2006$ 1.9 48104 $3/7/2006$ 1.9 48104 $12/11/1996$ 1.9 48104 $5/26/1998$ 1.9 48104 $3/1/1999$ 1.9 48104 $3/29/2003$ 1.9 48104 $3/29/2003$ 1.9 48104 $3/29/2003$ 1.9 48104 $1/25/2007$ 1.0 48104 $1/25/2007$ 1.0 48104 $1/25/2007$ 1.0 48104 $1/25/2007$ 1.0 48104 $1/25/2007$ 1.9 48104 $2/9/2007$ 1.9 48104 $2/9/2007$ 1.9 48104 $2/13/2006$ 1.9 48104 $2/13/2006$ 1.9 48104 $2/13/2006$ 1.9 48104 $2/13/2006$ 1.9 48104 $2/13/2006$ 1.9 48104 $2/13/2006$ 1.9 48104 $2/13/2006$ 1.9 48104 $2/13/2006$ 1.9 48104 $2/13/2006$ 1.9 48104 $4/10/2006$ $<$ 0.3 48104 $2/14/2008$ $<$	48104	3/20/2004		1.1
48104 $1/20/2005$ 1.9 48104 $4/20/2006$ 1.9 48104 $3/7/2006$ 1.9 48104 $12/11/1996$ 1.9 48104 $5/26/1998$ 1.9 48104 $3/1/1999$ 1.9 48104 $3/29/2003$ 1.9 48104 $3/29/2003$ 1.9 48104 $3/29/2003$ 1.9 48104 $1/25/2007$ 1.0 48104 $1/23/2007$ 1.0 48104 $2/13/2006$ 1.0 48104 $1/25/2007$ 1.0 48104 $1/25/2007$ 1.9 48104 $2/9/2007$ 1.9 48104 $2/13/2006$ 1.9 48104 $2/13/2006$ 1.9 48104 $2/13/2007$ 1.9 48104 $2/13/2006$ 1.9 48104 $2/13/2006$ 1.9 48104 $2/13/2006$ 1.9 48104 $2/13/2006$ 1.9 48104 $2/13/2006$ 1.9 48104 $2/14/2009$ 1.9 48104 $2/14/2008$ $<$ 0.3 48104 $2/14/2008$ 48104 $2/14/2008$ $<$	48104	4/15/1997		1.0
48104 $4/20/2006$ 1.9 48104 $3/7/2006$ 1.9 48104 $12/11/1996$ 1.9 48104 $5/26/1998$ 1.9 48104 $3/1/1999$ 1.9 48104 $3/29/2003$ 1.9 48104 $3/29/2003$ 1.9 48104 $3/29/2003$ 1.9 48104 $1/25/2007$ 1.0 48104 $1/23/2007$ 1.0 48104 $2/13/2006$ 1.0 48104 $1/25/2007$ 1.0 48104 $1/25/2007$ 1.9 48104 $2/9/2007$ 1.9 48104 $2/13/2006$ 1.9 48104 $2/13/2006$ 1.9 48104 $2/13/2006$ 1.9 48104 $2/13/2007$ 1.9 48104 $2/13/2006$ 1.9 48104 $2/13/2006$ 1.9 48104 $2/11/2009$ 1.9 48104 $4/10/2006$ $<$ 0.3 48104 $2/14/2008$ $<$	48104	9/19/2009		1.1
48104 $3/7/2006$ 1.9 48104 $12/11/1996$ 1.9 48104 $5/26/1998$ 1.9 48104 $3/1/1999$ 1.9 48104 $3/29/2003$ 1.9 48104 $3/29/2003$ 1.9 48104 $3/29/2003$ 1.9 48104 $1/25/2007$ 1.0 48104 $1/23/2007$ 1.0 48104 $2/13/2006$ 1.0 48104 $7/27/2006$ 1.0 48104 $1/25/2007$ 1.0 48104 $1/25/2007$ 1.9 48104 $2/9/2007$ 1.9 48104 $2/13/2006$ 1.9 48104 $2/13/2006$ 1.9 48104 $2/13/2006$ 1.9 48104 $2/13/2007$ 1.9 48104 $2/13/2006$ 1.9 48104 $2/13/2006$ 1.9 48104 $2/11/2009$ 1.9 48104 $2/11/2009$ 1.9 48104 $2/14/2008$ $<$ 0.3 48104 $2/14/2008$	48104	1/20/2005		1.9
48104 $12/11/1996$ 1.9 48104 $5/26/1998$ 1.9 48104 $3/1/1999$ 1.9 48104 $1/25/2003$ 1.9 48104 $3/29/2003$ 1.9 48104 $3/29/2003$ 1.9 48104 $1/25/2007$ 1.0 48104 $1/23/2006$ 1.0 48104 $2/13/2006$ 1.0 48104 $7/27/2006$ 1.0 48104 $1/25/2007$ 1.0 48104 $1/25/2007$ 1.9 48104 $2/9/2007$ 1.9 48104 $2/13/2006$ 1.9 48104 $3/13/2007$ 1.9 48104 $6/28/2000$ 1.9 48104 $2/11/2009$ 1.9 48104 $2/11/2009$ 1.9 48104 $2/14/2008$ $<$ 0.3 48104 $2/14/2008$	48104	4/20/2006		1.9
48104 $5/26/1998$ 1.9 48104 $3/1/1999$ 1.9 48104 $1/25/2003$ 1.9 48104 $3/29/2003$ 1.9 48104 $3/29/2003$ 1.9 48104 $11/9/2002$ 1.9 48104 $11/23/2007$ 1.0 48104 $2/13/2006$ 1.0 48104 $7/27/2006$ 1.0 48104 $10/25/2007$ 1.0 48104 $10/25/2007$ 1.9 48104 $2/9/2007$ 1.9 48104 $2/13/2006$ 1.9 48104 $3/13/2007$ 1.9 48104 $6/28/2000$ 1.9 48104 $2/11/2009$ 1.9 48104 $2/11/2009$ 1.9 48104 $4/10/2006$ $<$ 0.3 48104 $2/14/2008$ $<$	48104	3/7/2006		1.9
48104 $3/1/1999$ 1.9 48104 $1/25/2003$ 1.9 48104 $3/29/2003$ 1.9 48104 $3/29/2003$ 1.9 48104 $11/9/2002$ 1.9 48104 $1/23/2007$ 1.0 48104 $2/13/2006$ 1.0 48104 $7/27/2006$ 1.0 48104 $10/25/2007$ 1.0 48104 $10/25/2007$ 1.9 48104 $2/9/2007$ 1.9 48104 $2/13/2006$ 1.9 48104 $3/13/2007$ 1.9 48104 $6/28/2000$ 1.9 48104 $1/17/2009$ 1.9 48104 $2/11/2009$ 1.9 48104 $4/10/2006$ $<$ 0.3 48104 $2/14/2008$ $<$ 0.3	48104	12/11/1996		1.9
48104 $1/25/2003$ 1.9 48104 $3/29/2003$ 1.9 48104 $11/9/2002$ 1.9 48104 $1/23/2007$ 1.0 48104 $2/13/2006$ 1.0 48104 $7/27/2006$ 1.0 48104 $7/27/2006$ 1.0 48104 $10/25/2007$ 1.0 48104 $1/25/2002$ 1.8 48104 $2/9/2007$ 1.9 48104 $2/13/2006$ 1.9 48104 $3/13/2007$ 1.9 48104 $6/28/2000$ 1.9 48104 $1/17/2009$ 1.9 48104 $2/11/2009$ 1.9 48104 $4/10/2006$ $<$ 0.3 48104 $2/14/2008$ $<$	48104	5/26/1998		1.9
48104 $3/29/2003$ 1.9 48104 $11/9/2002$ 1.9 48104 $1/23/2007$ 1.0 48104 $2/13/2006$ 1.0 48104 $7/27/2006$ 1.0 48104 $10/25/2007$ 1.0 48104 $10/25/2007$ 1.0 48104 $2/9/2007$ 1.9 48104 $2/13/2006$ 1.9 48104 $2/13/2006$ 1.9 48104 $3/13/2007$ 1.9 48104 $6/28/2000$ 1.9 48104 $2/11/2009$ 1.9 48104 $2/11/2009$ 1.9 48104 $4/10/2006$ <	48104	3/1/1999		1.9
$\begin{array}{cccccccccccccccccccccccccccccccccccc$	48104	1/25/2003		1.9
$\begin{array}{cccccccccccccccccccccccccccccccccccc$	48104	3/29/2003		1.9
$\begin{array}{cccccccccccccccccccccccccccccccccccc$	48104	11/9/2002		1.9
$\begin{array}{ccccc} 48104 & 7/27/2006 & 1.0 \\ 48104 & 10/25/2007 & 1.0 \\ 48104 & 1/25/2002 & 1.8 \\ 48104 & 2/9/2007 & 1.9 \\ 48104 & 2/13/2006 & 1.9 \\ 48104 & 3/13/2007 & 1.9 \\ 48104 & 6/28/2000 & 1.9 \\ 48104 & 6/28/2000 & 1.9 \\ 48104 & 1/17/2009 & 1.9 \\ 48104 & 2/11/2009 & 1.9 \\ 48104 & 2/11/2008 & < 0.3 \\ 48104 & 2/14/2008 & < 0.3 \\ \end{array}$	48104	1/23/2007		1.0
$\begin{array}{cccccccccccccccccccccccccccccccccccc$	48104	2/13/2006		1.0
$\begin{array}{cccccccccccccccccccccccccccccccccccc$	48104	7/27/2006		1.0
$\begin{array}{cccccccccccccccccccccccccccccccccccc$	48104	10/25/2007		1.0
48104 2/13/2006 1.9 48104 3/13/2007 1.9 48104 6/28/2000 1.9 48104 1/17/2009 1.9 48104 2/11/2009 1.9 48104 2/11/2009 1.9 48104 2/11/2006 <	48104	1/25/2002		1.8
48104 3/13/2007 1.9 48104 6/28/2000 1.9 48104 1/17/2009 1.9 48104 2/11/2009 1.9 48104 2/11/2009 1.9 48104 2/11/2009 0.3 48104 2/14/2008 <	48104	2/9/2007		1.9
48104 6/28/2000 1.9 48104 1/17/2009 1.9 48104 2/11/2009 1.9 48104 4/10/2006 <	48104	2/13/2006		1.9
48104 1/17/2009 1.9 48104 2/11/2009 1.9 48104 4/10/2006 <	48104	3/13/2007		
48104 2/11/2009 1.9 48104 4/10/2006 <				
48104 4/10/2006 <				
48104 2/14/2008 < 0.3	48104	2/11/2009		1.9
			<	
48104		2/14/2008	<	0.3
	48104			

GEOCHECK[®] - PHYSICAL SETTING SOURCE MAP FINDINGS RADON

AREA RADON INFORMATION

40404	11/24/1997	<	0.3
48104	12/23/1995	<	0.3
48104	12/23/1995	<	0.3
48104 48104	2/13/2006 2/13/2006	<	0.3
	2/13/2006	<	0.3
48104 48104	2/13/2006	<	0.3 0.3
48104	1/12/2004	< <	0.3
48104	3/11/1996	<	0.3
48104	1/18/2007	<	0.3
48104	3/11/2003	<	0.3
48104	4/5/1995		0.5
48104	12/23/1995		0.4
48104	1/11/2002	<	0.3
48104	1/25/2002	<	0.3
48104	3/20/2006	<	0.3
48104	3/30/2002	<	0.3
48104	7/7/1997	<	0.3
48104	8/11/1997	<	0.3
48104	12/23/1995		0.8
48104	12/23/1995		0.8
48104	4/8/1997		0.8
48104	1/24/2009		1.0
48104	9/19/2009		1.0
48104	5/19/1997		0.9
48104	1/20/2003		0.7
48104	9/25/2001		0.8
48104	7/26/2005		0.8
48104	12/5/1997		0.9
48104	11/4/2005		0.7
48104	2/7/2004		0.8
48104	2/6/2006		0.7
48104	11/4/2005		0.6
48104	3/3/2006		0.8
48104	3/31/2007		0.7
48104	1/29/2005		0.9
48104	9/15/2006		0.8
48104	11/21/2007		0.7
48104	8/5/2004		0.9
48104	1/22/2005		0.9
48104	7/27/2006		0.9
48104	2/17/2006		0.9
48104	6/25/2007		0.8
48104	2/17/1995		0.6
48104	6/1/1999		0.8
48104	5/8/2006 9/19/2009		0.9
48104			0.6
48104 48104	9/21/2009 4/2/2009		0.6 0.7
48104	4/2/2009 9/12/2009		0.7
48104	9/12/2009 4/2/2009		0.8
48104	4/2/2009 4/22/1995		0.8
48104	8/19/1996		0.9
48104	12/23/1995		0.5
48104	8/22/1996		0.5
48104	4/14/1997		0.7
48104			0.7

	3/11/1996	0.6
48104	8/29/2001	0.6
48104	4/4/2009	0.9
48104	5/9/2005	1.8
48104	3/27/2006	1.8
48104	4/13/2006	2.9
48104	5/13/2008 2/12/2001	2.9 2.8
48104 48104	10/16/2000	2.8
48104	12/4/1998	2.6
48104	1/12/2009	2.6
48104	6/2/1999	2.0
48104	3/20/2006	2.5
48104	2/13/2006	2.5
48104	1/17/1996	2.5
48104	1/25/2002	2.5
48104	4/24/2006	2.5
48104	2/9/2007	2.5
48104	4/22/1995	2.5
48104	11/9/2009	2.5
48104	9/25/2009	2.5
48104	5/4/2004	2.4
48104	9/13/2004	2.4
48104	2/27/2007	2.4
48104	12/13/2005	2.4
48104	5/11/2006	2.4
48104	4/28/2007	2.4
48104	1/29/2008	2.4
48104	2/6/1995	2.4
48104	2/10/2006	2.2
48104	11/2/2009	2.4
48104	9/16/1999	2.3
48104	5/31/1999	2.3
48104	2/4/2008	2.2
48104	2/10/2001	2.2
48104 48104	5/17/1999 5/19/1997	2.2 2.2
48104	2/8/1999	2.2
48104	3/25/1999	2.2
48104	1/31/2002	2.2
48104	11/1/2001	2.3
48104	3/26/2004	2.3
48104	3/24/1999	2.2
48104	2/5/2009	2.2
48104	1/13/2004	2.3
48104	1/7/2002	2.2
48104	4/13/1998	2.1
48104	2/13/2006	2.3
48104	7/15/2004	2.2
48104	3/11/2006	3.0
48104	5/1/2006	3.0
48104	2/13/2006	3.0
48104	2/22/2007	3.0
48104	2/12/2009	2.9
48104	1/30/2009	2.9
48104	2/14/2002	2.7
48104		

	12/16/1998		2.8
48104	9/13/2001		2.8
48104	2/5/2003		2.7
48104	11/9/2009		3.0
48104	2/21/2009		3.0
48104	2/8/2006		2.7
48104	4/3/2006		2.7
48104	2/13/2006		2.6
48104 48104	5/15/2006 3/7/1996		2.6 2.9
48104	3/5/2008		2.9
48104	5/22/2008		2.0
48104	5/20/2002		2.9
48104	6/20/2002		2.8
48104	1/15/2000		2.0
48104	11/4/2005		2.9
48104	5/22/2009		2.8
48104	1/23/2009		2.7
48104	1/23/2009		2.7
48104	7/23/2009		2.7
48104	3/6/2009		2.7
48104	4/13/2006		3.8
48104	10/27/1994		3.6
48104	1/12/2000		3.6
48104	4/4/2001		3.6
48104	3/21/2009		3.6
48104	4/13/2009		3.6
48104	2/6/2009		3.6
48104	3/16/2009		3.6
48104	5/26/2003		3.5
48104	2/7/2005		3.5
48104	1/23/2009		3.5
48104	8/3/2009		3.5
48104	2/1/2006		3.5
48104	3/22/2001		3.5
48104	2/22/2000	<	0.3
48104	3/30/2009		3.4
48104	8/3/2009		3.4
48104	9/3/1996		3.2
48104	9/25/2001		3.2
48104	10/4/2003 5/22/2006		3.2
48104 48104	5/22/2006		3.2 3.1
48104	3/2/2007		3.1
48104	5/22/1999		3.1
48104	1/5/2009		3.4
48104	6/2/2003		3.3
48104	1/15/2003		3.3
48104	10/21/2008		3.2
48104	5/14/1999	<	0.3
48104	3/6/2006		3.3
48104	3/25/2006		3.3
48104	3/7/2006		3.3
48104	9/23/1999		3.2
48104	6/29/1999		3.2
48104	4/16/1997		3.0
48104			

10101	2/26/1996		3.0
48104	1/23/2009		3.2
48104	6/12/2009		3.2
48104	7/5/2003 3/7/2007		3.0
48104	3/7/2007 1/7/2008		3.3
48104 48104	4/30/2007		3.3 3.3
48104	9/19/2009		0.3
48104	6/30/1997	<	3.9
48104	6/7/1996		3.5
48104	3/15/1999		3.7
48104	3/6/2003		3.1
48104	11/13/2004		3.9
48104	1/28/2003		3.7
48104	7/12/2004		3.7
48104	1/24/2004		3.7
48104	12/28/2009	<	0.3
48104	2/6/2006		3.9
48104	3/30/2006		3.7
48104	5/11/1999		3.3
48104	1/21/2005		3.1
48104	12/14/1998		3.8
48104	1/23/2008		3.4
48104	2/13/1995		3.4
48104	1/18/1999		3.6
48104	6/2/2003		3.6
48104	2/12/2009		3.3
48104	3/2/2009	<	0.3
48104	4/5/1995		1.7
48104	2/6/1996		1.7
48104	10/23/1995		1.7
48104	2/10/2003		1.7
48104	2/10/2007		1.7
48104	2/10/2006 2/9/2009		1.7
48104 48104	2/9/2009 5/1/2009		7.7 7.3
48104	3/25/2009		7.3
48104	5/31/1997		7.2
48104	1/18/2006		7.2
48104	5/12/1999		6.6
48104	2/3/2007		7.5
48104	6/29/1999		7.2
48104	3/25/1997		7.1
48104	12/9/2009		6.8
48104	8/27/1997		6.5
48104	2/2/2006		6.5
48104	3/13/2006		6.5
48104	4/28/1997		6.4
48104	2/9/2007		6.4
48104	5/2/2002		6.3
48104	3/17/2008		6.3
48104	2/6/2009		6.3
48104	1/29/2010		6.3
48104	11/24/2003		6.2
48104	1/28/2005		6.2
48104	6/27/2005		6.2
48104			

	7/18/2001	6.2
48104	4/6/1999	6.2
48104	2/5/2009	6.2
48104	1/27/2009	6.2
48104 48104	10/21/1996	6.1
	10/2/2001	6.1 6.1
48104 48104	5/31/2003 6/3/2006	6.1
48104	1/19/2008	6.1
48104	4/25/1997	6.0
48104	3/15/2005	5.2
48104	1/11/2006	5.2
48104	9/21/2007	5.2
48104	11/4/2005	4.6
48104	4/13/2004	4.6
48104	1/23/2006	4.6
48104	5/28/2001	6.0
48104	5/7/1999	6.0
48104	2/7/2009	5.6
48104	2/13/2006	5.5
48104	1/30/2009	5.2
48104	2/9/2009	5.2
48104	11/13/2001	5.9
48104	6/9/2007	5.5
48104	4/23/2007	5.5
48104	2/13/1995	5.5
48104	3/18/1996	5.1
48104	10/20/2000	4.8
48104	4/7/2009	4.8
48104	6/23/1995	4.7
48104	1/11/2003	4.7
48104	5/18/2007	5.9
48104	1/31/2009	5.9
48104 48104	2/15/1999 3/20/2006	5.4 5.1
48104	2/14/2006	5.1 4.7
48104	11/27/2006	4.7
48104	10/10/1997	5.8
48104	12/10/2001	5.8
48104	10/2/2001	5.8
48104	2/7/2003	5.8
48104	6/18/2003	5.8
48104	2/18/2005	5.8
48104	1/30/2006	5.4
48104	5/18/2007	5.4
48104	2/15/2008	5.4
48104	9/21/2007	5.4
48104	6/11/2009	5.1
48104	11/9/2001	5.0
48104	9/25/1998	4.8
48104	3/29/2007	5.8
48104	3/31/2008	5.8
48104	2/26/2009	5.8
48104	7/21/2001	5.4
48104	8/14/2009	5.4
48104	2/13/2006	5.0
48104		

10101	1/26/2009	4.7
48104	2/27/2006	5.7
48104	5/19/2003	5.3
48104	2/13/2006	5.3
48104	5/8/2006	5.3
48104	1/17/1995	5.0
48104	2/12/2009 3/17/2000	5.0 5.7
48104 48104	1/4/2008	5.3
48104	2/22/1997	4.9
48104	9/21/2007	4.8
48104	11/20/2000	4.8
48104	5/19/1997	4.0 5.6
48104	4/7/1997	5.6
48104	10/29/2001	5.6
48104	6/9/1997	5.2
48104	3/24/2007	7.9
48104	10/11/2008	7.5
48104	10/6/1999	7.5
48104	1/12/2009	7.1
48104	2/8/1999	7.0
48104	11/11/1996	6.7
48104	2/14/2008	6.7
48104	6/19/1997	7.8
48104	6/9/1997	7.8
48104	9/25/2001	7.8
48104	9/16/2005	7.4
48104	4/27/1999	7.0
48104	10/20/2000	6.7
48104	12/21/2009	6.7
48104	4/29/2004	6.6
48104	10/2/2001	7.3
48104	2/23/2002	6.9
48104	10/2/2001	6.9
48104	11/8/2001	2.0
48104	1/25/2002	2.0
48104	5/16/2000	44.9
48104	11/4/2005	23.4
48104	4/25/2006	23.1
48104	3/16/2009	22.9
48104	5/21/2001	22.8
48104	3/16/2009	22.8
48104	10/31/2000	16.9
48104	3/20/1995	16.5
48104	2/10/2006	16.4
48104	3/6/2006	15.9
48104	10/30/1999	14.1
48104 48104	5/14/1999	14.1
48104 48104	9/23/2008 2/17/2009	13.8 13.8
48104 48104	5/2/1994	13.8
48104 48104	5/2/1994 11/5/2001	14.7
48104	2/10/2003	14.4
48104	4/14/2008	13.0
48104	9/23/2008	12.9
48104	9/2/1997	12.9
48104	0/2/1001	12.0
TOTOT		

	7/31/2009	12.7
48104	2/11/1999	12.6
48104	7/21/2001	12.6
48104	2/10/2003	12.5
48104	11/17/2000	9.0
48104	11/11/1996	8.9
48104	6/13/2009	12.3
48104 48104	8/3/2007 11/2/2000	12.2 12.2
48104	2/10/2003	12.2
48104	8/25/1994	10.9
48104	5/24/1999	8.1
48104	4/15/1999	8.1
48104	1/24/2009	8.1
48104	11/27/2009	8.1
48104	3/9/2007	8.0
48104	2/12/2003	10.8
48104	7/10/2004	10.8
48104	10/30/1997	9.9
48104	12/4/2009	8.8
48104	3/15/2003	11.6
48104	11/7/2002	10.7
48104	4/20/2009	10.7
48104	1/12/1998	10.6
48104	7/20/2002	10.6
48104	3/20/2006	10.6
48104	4/22/2000	10.6
48104	11/13/2006	9.8
48104	4/20/2009	9.8
48104	12/5/2009	8.5
48104	8/16/1997	8.4
48104	10/27/2001	8.4
48104	2/7/2003	11.5
48104	10/17/2007	11.5
48104	12/8/2003	11.4
48104	10/13/2004	10.5
48104	5/14/1999	10.5
48104	3/13/2009	10.5
48104	11/18/2000	10.4
48104	5/22/1998	8.3
48104	7/19/2006	11.3
48104	12/8/2003	11.2 10.3
48104	2/10/2003	
48104	11/13/2004 5/14/1999	10.3
48104 48104	11/9/2009	9.6 9.5
48104	1/12/2009	9.3 8.7
48104	3/29/2003	2.1
48104	1/15/2004	2.1
48104	7/21/2004	2.0
48104	11/12/1999	9.4
48104	1/12/2009	9.4
48104	2/2/2006	2.1
48104	2/8/2006	2.0
48104	2/6/2009	9.3
48104	2/10/2003	9.1
48104		

	- / /	
40404	3/30/2000	8.3
48104	9/28/2000	9.1
48104	1/19/2010	9.1
48104	10/22/2004 1/31/2005	9.0
48104 48104	1/2005	9.0
48104	5/18/1995	2.1 2.0
48104	10/21/1994	2.0
48104	5/10/2005	40.9
48104	5/26/2000	40.3
48104	10/25/2006	34.8
48104	4/12/2006	21.5
48104	4/3/2004	20.7
48104	10/30/1999	20.7
48104	10/21/2000	20.6
48104	3/6/2006	20.5
48104	11/26/1994	2.1
48104	3/7/1995	2.1
48104	7/28/1998	31.3
48104	1/27/2009	2.1
48104	2/24/2009	2.0
48104	8/29/2002	27.7
48104	4/6/2009	27.4
48104	4/6/2009	26.3
48104	11/1/1999	18.4
48104	2/9/2009	2.1
48104	11/2/2009	2.1
48104	10/29/2009	2.1
48104	4/1/1998	2.0
48104	9/25/2001	1.6
48104	4/21/2003	1.6
48104	10/30/2002	1.6
48104	4/4/2009	4.5
48104	10/5/1998	4.4
48104	3/25/1996	4.4
48104	2/7/2006	4.3
48104	4/24/2008	4.3
48104	11/1/1999	4.2
48104	1/24/2009 11/19/2001	4.2
48104		4.0
48104	8/12/2003 6/11/2001	4.4
48104 48104	10/17/1995	4.3 4.1
48104	4/14/1997	4.1
48104	11/13/1995	4.1
48104	10/5/1998	4.1
48104	6/7/2008	4.0
48104	4/2/1999	4.0
48104	4/6/1999	4.6
48104	2/13/2006	4.4
48104	8/30/2007	4.4
48104	7/1/2002	4.1
48104	8/25/1994	4.6
48104	8/27/2009	4.6
48104	1/15/1999	4.5
48104	11/17/1997	4.5
48104		

AREA RADON INFORMATION

	4.2
	4.2
	4.5
	4.3
11/23/1998	4.3
8/6/2003	4.3
2/9/2009	4.1
2/16/2007	4.5
10/29/2007	4.5
4/27/2000	4.5
4/28/1997	1.5
8/20/1996	1.5
8/17/1996	1.5
2/9/2006	1.6
4/27/2001	1.6
3/23/2006	1.5
2/10/2006	1.5
2/21/2006	1.5
2/10/2006	1.5
2/6/2006	1.5
5/7/2009	1.5
2/28/1995	1.5
4/5/2003	1.5
4/19/2003	1.4
4/22/2003	1.4
3/20/2009	1.5
4/2/2009	1.5
11/19/2001	1.4
4/14/1997	1.4
2/15/1999	1.4
1/15/1997	1.4
4/27/2000	1.4
5/29/1999	1.4
12/29/2006	1.4
3/9/2006	1.4
3/6/2006	1.4
3/17/2008	1.4
	8/6/2003 2/9/2009 2/16/2007 10/29/2007 4/27/2000 4/28/1997 8/20/1996 8/17/1996 2/9/2006 4/27/2001 3/23/2006 2/10/2006 2/10/2006 2/10/2006 2/10/2006 2/10/2006 2/6/2006 5/7/2009 2/28/1995 4/5/2003 4/19/2003 4/19/2003 4/22/2009 1/19/2001 4/14/1997 2/15/1999 1/15/1997 4/27/2000 5/29/1999 12/29/2006 3/9/2006 3/9/2006

Federal EPA Radon Zone for WASHTENAW County: 1

Note: Zone 1 indoor average level > 4 pCi/L.

: Zone 2 indoor average level >= 2 pCi/L and <= 4 pCi/L.

: Zone 3 indoor average level < 2 pCi/L.

Federal Area Radon Information for Zip Code: 48104

Number of sites tested: 10

Area	Average Activity	% <4 pCi/L	% 4-20 pCi/L	% >20 pCi/L
Living Area - 1st Floor	3.133 pCi/L	67%	33%	0%
Living Area - 2nd Floor	Not Reported	Not Reported	Not Reported	Not Reported
Basement	8.500 pCi/L	30%	60%	10%

PHYSICAL SETTING SOURCE RECORDS SEARCHED

TOPOGRAPHIC INFORMATION

USGS 7.5' Digital Elevation Model (DEM)

Source: United States Geologic Survey

EDR acquired the USGS 7.5' Digital Elevation Model in 2002 and updated it in 2006. The 7.5 minute DEM corresponds to the USGS 1:24,000- and 1:25,000-scale topographic quadrangle maps. The DEM provides elevation data with consistent elevation units and projection.

Scanned Digital USGS 7.5' Topographic Map (DRG)

Source: United States Geologic Survey

A digital raster graphic (DRG) is a scanned image of a U.S. Geological Survey topographic map. The map images are made by scanning published paper maps on high-resolution scanners. The raster image is georeferenced and fit to the Universal Transverse Mercator (UTM) projection.

HYDROLOGIC INFORMATION

Flood Zone Data: This data, available in select counties across the country, was obtained by EDR in 2003 & 2011 from the Federal Emergency Management Agency (FEMA). Data depicts 100-year and 500-year flood zones as defined by FEMA.

NWI: National Wetlands Inventory. This data, available in select counties across the country, was obtained by EDR in 2002 and 2005 from the U.S. Fish and Wildlife Service.

State Wetlands Data: Wetlands Inventory

Source: Department of Natural Resources Telephone: 517-241-2254

HYDROGEOLOGIC INFORMATION

AQUIFLOW^R Information System

Source: EDR proprietary database of groundwater flow information

EDR has developed the AQUIFLOW Information System (AIS) to provide data on the general direction of groundwater flow at specific points. EDR has reviewed reports submitted to regulatory authorities at select sites and has extracted the date of the report, hydrogeologically determined groundwater flow direction and depth to water table information.

GEOLOGIC INFORMATION

Geologic Age and Rock Stratigraphic Unit

Source: P.G. Schruben, R.E. Arndt and W.J. Bawiec, Geology of the Conterminous U.S. at 1:2,500,000 Scale - A digital representation of the 1974 P.B. King and H.M. Beikman Map, USGS Digital Data Series DDS - 11 (1994).

STATSGO: State Soil Geographic Database

Source: Department of Agriculture, Natural Resources Conservation Services

The U.S. Department of Agriculture's (USDA) Natural Resources Conservation Service (NRCS) leads the national Conservation Soil Survey (NCSS) and is responsible for collecting, storing, maintaining and distributing soil survey information for privately owned lands in the United States. A soil map in a soil survey is a representation of soil patterns in a landscape. Soil maps for STATSGO are compiled by generalizing more detailed (SSURGO) soil survey maps.

SSURGO: Soil Survey Geographic Database

Source: Department of Agriculture, Natural Resources Conservation Services (NRCS) Telephone: 800-672-5559

SSURGO is the most detailed level of mapping done by the Natural Resources Conservation Services, mapping scales generally range from 1:12,000 to 1:63,360. Field mapping methods using national standards are used to construct the soil maps in the Soil Survey Geographic (SSURGO) database. SSURGO digitizing duplicates the original soil survey maps. This level of mapping is designed for use by landowners, townships and county natural resource planning and management.

PHYSICAL SETTING SOURCE RECORDS SEARCHED

LOCAL / REGIONAL WATER AGENCY RECORDS

FEDERAL WATER WELLS

PWS: Public Water Systems

Source: EPA/Office of Drinking Water

Telephone: 202-564-3750

Public Water System data from the Federal Reporting Data System. A PWS is any water system which provides water to at least 25 people for at least 60 days annually. PWSs provide water from wells, rivers and other sources.

PWS ENF: Public Water Systems Violation and Enforcement Data

Source: EPA/Office of Drinking Water

Telephone: 202-564-3750

Violation and Enforcement data for Public Water Systems from the Safe Drinking Water Information System (SDWIS) after August 1995. Prior to August 1995, the data came from the Federal Reporting Data System (FRDS).

USGS Water Wells: USGS National Water Inventory System (NWIS) This database contains descriptive information on sites where the USGS collects or has collected data on surface water and/or groundwater. The groundwater data includes information on wells, springs, and other sources of groundwater.

STATE RECORDS

Water Well Data

Source: Department of Environmental Quality

Telephone: 517-335-9218 The data in this file was obtained from Wellogic, the Michigan Department of Environmental Quality Statewide Groundwater

Database (SGWD). Wellogic contains approximately 425,000 water well records found within the State of Michigan, and although it represents the best available data, it cannot be considered a complete database of all the wells or well records in existence.

OTHER STATE DATABASE INFORMATION

Michigan Oil and Gas Wells

Source: Department of Environmental Quality

Locations of oil and gas wells are compiled from permit records on file at the Geological Survey Division (GSD), Michigan Department of Natural Resources.

RADON

State Database: MI Radon Source: Department of Environmental Quality Telephone: 517-335-9551 Radon Test Results

Michigan Radon Test Results

Source: Department of Environmental Quality

Telephone: 517-335-8037

These results are from test kits distributed by the local health departments and used by Michigan residents. There is no way of knowing whether the devices were used properly, whether there are duplicates (or repeat verification) test (i.e., more than one sample per home), etc.

Area Radon Information

Source: USGS

Telephone: 703-356-4020

The National Radon Database has been developed by the U.S. Environmental Protection Agency

(USEPA) and is a compilation of the EPA/State Residential Radon Survey and the National Residential Radon Survey. The study covers the years 1986 - 1992. Where necessary data has been supplemented by information collected at private sources such as universities and research institutions.

PHYSICAL SETTING SOURCE RECORDS SEARCHED

EPA Radon Zones Source: EPA Telephone: 703-356-4020 Sections 307 & 309 of IRAA directed EPA to list and identify areas of U.S. with the potential for elevated indoor radon levels.

OTHER

Airport Landing Facilities: Private and public use landing facilities Source: Federal Aviation Administration, 800-457-6656

Epicenters: World earthquake epicenters, Richter 5 or greater Source: Department of Commerce, National Oceanic and Atmospheric Administration

STREET AND ADDRESS INFORMATION

© 2010 Tele Atlas North America, Inc. All rights reserved. This material is proprietary and the subject of copyright protection and other intellectual property rights owned by or licensed to Tele Atlas North America, Inc. The use of this material is subject to the terms of a license agreement. You will be held liable for any unauthorized copying or disclosure of this material.

SECTION 10.6

MSHDA User Disclosure Statement Owner Questionnaire Title Records MDEQ RRD Perfected Lien List 2010 Physical Needs Assessment Report FOIA Requests Legal Description

SECTION VIII 2013 - USER'S ENVIRONMENTAL QUESTIONNAIRE AND DISCLOSURE STATEMENT

The Authority requires the completion of its "User's Environmental Questionnaire and Disclosure Statement" to fulfill Section 6, User's Responsibilities of the ASTM Standard E 1527-05. The checklist is to be completed and signed by the <u>sponsor (developer)</u>, and returned to the Environmental Professional conducting the Phase I. This questionnaire is to be reviewed by the Environmental Professional and incorporated into their Phase I report (the completed User's Questionnaire is to be included in Appendix 10.6 of the Phase I report) Failure to properly complete this process will result in delays.

In preparing this document, the **"User"** (Sponsor) must make a good faith effort to answer the questions in the checklist. The preparer presents that to the best of his/her knowledge the above statements and facts are true and correct and that to the best of the preparer's knowledge no material facts have been omitted or misstated. Time and care should be taken to check whatever records are in the user's possession. If any of the following questions are answered in the affirmative or if answers are unknown, are qualified, or cannot be obtained, the burden is on the Environmental Professional to determine whether further inquiry is appropriate. The property user should document the reason for any affirmative answer to provide the consultant with all appropriate information. Moreover, the Environmental Professional must determine if further inquiry in any area where the property owner provides incomplete information is warranted, providing written explanation for their recommendation(s).

In order to qualify for one of the Landowner Liability Protections (LLPs) offered by the Small Business Relief and Brownfield's Revitalization Act of 2001 (the "Brownfield's Amendments"), the user must provide the following information (if available) to the environmental professional. Failure to provide this information could result in a determination that "all appropriate inquiry" is not complete.

User's (Sponsor's) Name: Norstar Development	- USA, L. p.
User's (Sponsor's) Telephone No.: <u>518-431-1851</u>	1
User's (Sponsor's) Fax No.: 578-431-1053	
Subject Property: Baker Commons	
Property Address: 106 Dackard	
Property Address: 106 Packard City: Ann Arbor	State: <u>M. T.</u> Zip:

1.0 Environmental Cleanup Liens:

Are you aware of any environmental cleanup liens against the property that are filed, recorded, or unrecorded under federal, tribal, state, or local law?

___YES <u>/</u>NO (If "YES," please describe)

2.0 Activity and Land Use Limitations:

Are you aware of any activity and land use limitations, such as engineering Controls, land use restrictions or institutional controls that are in place at the site and/or have been filed, recorded or unrecorded in a registry under federal, tribal, state or local law?

___YES <u>/___</u>NO (If "YES," please describe)

3.0 Specialized Knowledge or Experience of the User:

(a) As the user of this ESA do you have any knowledge or experience related to the property or nearby properties that could be material to any environmental conditions of this property?

YES NO (If "YES," please describe)

(b) Are you involved in the same line of business as the current or former occupants of the property or an adjoining property so that you would have specialized knowledge of the chemicals and processes used by this type of business?

___YES <u>___</u>NO (If "YES," please describe)

4.0 **Relationship of Purchase Price to Fair Market Value:**

(a) Does the purchase price being paid for this property reasonably reflect the fair market value of the property?

YES ____ NO (If "YES," please describe)

(b) If you conclude that there is a difference, have you considered whether the lower price is because contamination is known or believed to be present at the property?

1

____YES ___NO (If "YES," please describe)

5.0 <u>Commonly Known or Reasonably Ascertainable Information:</u>

Are you aware of commonly known or reasonably ascertainable information about the property that would help the environmental professional to identify conditions indicative of releases or threatened releases? For example, as user,

(a) Do you know the past uses of the property? Please List: <u>Resident M</u>

(b) Do you know the specific chemicals that are present or once were present at the property?

(c) Do you know of spills or other chemical releases that have taken place at the property?

___YES ___NO (If "YES," please describe)

(d) Do you know of any environmental cleanups that have taken place at the property?

____YES ____NO (If "YES," please describe)

6.0 **Presence or Likely Presence of Contamination:**

As the user of this ESA, and based on your knowledge and experience related to the property are there any obvious indicators that point to the presence or likely presence of contamination at the property?

____YES ___NO (If "YES," please describe)

User's Signature:	Un Amis	Date	7/10/13
User's Printed Name:	LORI Harris		

OWNER/OCCUPANT QUESTIONNAIRE

Phase I Environmental Site Assessment

Site: Barker Com	wens	
Contact Name: Jennifr	Hau	Phone: 734 794-6721
Company: Ann Arbor	Itaxing Commission	Fax: 737 - 996 - 3018
	Director (Property Mgr	
Years at Site/With Company:	2/2	0 0 1

This questionnaire outlines personal knowledge of the interviewee (owner/occupant) of the Site. The questionnaire is to be answered to the best of the interviewee's knowledge, and is considered a true and accurate account of that personal knowledge. The questionnaire refers to current and historical information regarding the property, and will be included within the Phase I ESA report.

Instructions:

- 1. Answer all questions and fill in all blanks or circle the answers as indicated
- 2. If question is not applicable or unknown, please indicate accordingly
- 3. Indicate known conditions that may affect the Site
- 4. Any additional information that may not be covered in this questionnaire may be included on additional pages and attached.

<u>1. GENERAL INFORMATION</u>

Type of Property (circl	le one): Industrial Commercial Residential Vacant Agricultural Other
Size of Property:	Size of building(s): 5-Story
Site Address:	106 Pachard
	Ann Ander MI 48104
Occupied by:	low-income terants
Owned by:	city of An Arbor by & yrough Ann Brow Housing Com
Operations/Site Use:	multifannen residential

1a. Current Surrounding Land Use:

Please indicate names and addresses of the current adjoining properties:

North: Pachard Rd
South: 5175. Main
East: 120 Pachard - Single Family Nome
West: BAM S. Main Street
1b. Historical Surrounding Land Use:
Please indicate names, addresses, and years of occupation of the former/historical adjoining properties:
North: City of A ²
•
South: Fouber Development LLC
East: Charlotte Van Center
West: City of A ²
· · ·
Describe any observations of potential environmental impacts or concerns from adjoining properties:
nove

2. SITE OVERVIEW

Please complete the following tables with historical owners and occupants (from current to past).

2a. Ownership History:

Owner	Year(s) of Ownership		
City of Ann Albar Loyae Orderof Moose #1253	1952 - prosent		
Loyal Orderof Moose #1253	2 1952		

2b. Occupant History:

Name	Type of Business	Year(s) of Occupancy
City of Ann Albor	Municipal - public housing	1980 - present
,	public housing	1
	0	

3. UTILITIES

3a.	Potable water supply se	ource:	Munic	pal	On-S	ite Well	Other	
	Sanitary sewer service:							
3c.	Storm sewer service:	Mu	micipal Sep	arate S	Storm Sewers_	On-Site St	torm Water Re	etention
		Mu	inicipal Cor	nbined	l sanitary/storr	n sewer systen	nOt	her
3d.	Building Heat provided	d by:	City	/	_Utility	Site		
	Utility Company Inform	L						
Nan	ne of Gas Utility:	DIE						
Nan	ne of Oil Supplier:	WIF						
Nan	ne of Electric Utility:	010	, ,	. <u> </u>				

5. STORAGE TANKS (USTs/ASTs)

5a. Do you know of former and/or existing USTs or ASTs?:____No

5a. Please provide any knowledge of former and/or existing USTs or ASTs: not angue

6. CHEMICAL USE & STORAGE (HAZARDOUS SUBSTANCES & PETROLEUM PRODUCTS)

6a. Please provide any knowledge of former and/or existing chemical use and storage:_____

Not anone of

6b. Chemical Releases:		
Have there been any spills of reportable quantities of hazardous substances?	Yes	<u> </u>
If yes, explain:		

7. SOLID WASTE MANAGEMENT

7a. Has there been any on-Site waste disposal?	Yes	No
If so, describe:		
7b. Are there signs of on-Site disposal or fill?	Yes	1_No
If so, describe:		

OWNER/OCCUPANT	QUESTIONNAIRE
-----------------------	---------------

9. ENVIRONMENTAL CONCERNS

Has the Site has any of the following?

(Please check a box "H"	for histori	cally,	, "C"	' for currently	, "U"	' for unknown,	or "NA"	for not applicable)
	\mathbf{H}	С	U	NA		Date(s)		

Inspections		
Citations		
Violations		
Reportable Spills		
Third Party Complaints	V	

If yes to any of the above, explain:_____

10.	COMPREHENSIVE ENVIRONMENTAL RESPONSE, COMPENSATION, AND LIABILITY
	ACT (CERCLA)/RESOURCE CONSERVATION RECOVERY ACT (RCRA) LIABILITY
	POTENTIAL:
10a.	Is the Site listed on the National Priority List?YesNo If yes, explain:
10b.	Has the Site ever received notification from any government agency or third party of liability as a
	Principal Responsible Party in any hazardous waste storage, treatment or disposal site?
	If yes, explain:
10c.	Has the Site ever defended any environmental related claims or litigation asserted by any government
100.	agency or third party? Yes VNo
	If yes, explain:
10d.	Based on your knowledge and experience related to the Site, are there any obvious indicators that
	point to the presence or likely presence of contamination at the SiteYesNoNoNoNoNo
	· · · · · · · · · · · · · · · · · · ·

SIGNATURE:

This questionnaire outlines personal knowledge of the interviewee (owner/occupant) of the Site. The questionnaire is to be answered to the best of the interviewee's knowledge, and is considered a true and accurate account of that personal knowledge. The questionnaire refers to current and historical information regarding the property, and will be included within the Phase I ESA report.

Completed By:

Jennifer Hall Name (Typed or Printed)

Executive Director

Title

Ann Arbor Housing Commission

Company

7/9/13

Date

ABSOLUTE TITLE, INC.

2875 W. Liberty Rd. Ann Arbor, MI 48103 ph. (734) 662-1050/fax (734) 662-3608

INVOICE

Date: March 1, 2013

To: Ann Arbor Housing Commission

Attn: Jennifer Hall

Re: City of Ann Arbor 106 Packard Street

Title Search

File No.: 73063

\$150.00

INVOICE

Date: March 1, 2013

File No.: 73063

To: Ann Arbor Housing Commission

Attn: Jennifer Hall

Re: City of Ann Arbor 106 Packard Street

Title Search

TITLE SEARCH ISSUED BY ABSOLUTE TITLE, INC.

File No.: 73063

SCHEDULE A

- 1. Effective Date: December 12, 2012 at 5:00 P.M.
- 2. Policy or Policies to be issued: 2006 ALTA Owner's Policy

Amount NONE

Proposed Insured: NONE

3. The estate or interest in the land described or referred to in the Search and covered herein is FEE SIMPLE and is at the effective date hereof vested in:

City of Ann Arbor, a Michigan Municipal Corporation

4. The land referred to in this Search is situated in the City of Ann Arbor, Washtenaw County, Michigan, and is described as follows:

All that part of Lots 7 and 8, Block 4 South, Range 4, East, according to the original Plat of the Village (now City) of Ann Arbor, as recorded in Liber in the office of the Register of Deeds in Transcript Page 152, which lies South of Packard Street. Also Lots 1, 2, 3, and 4, Block 5 South, Range 4 East, according to the original Plat of the Village (now City) of Ann Arbor, as recorded in the office of the Register of Deeds in Liber H, Page 486, being in the County of Washtenaw and the State of Michigan.

106 Packard Street

Due to the limited nature of the search, liability for inaccuracies or errors in the search is limited to refund of the search fee actually paid.

Absolute Title, Inc.

By:

Authorized Signatory Phone 662-1050 Fax 662-3608

Absolute Title, Inc. File No.: **73063**

SCHEDULE B - SECTION 1

REQUIREMENTS

The following are the requirements to be complied with:

- 1. Record deed from City of Ann Arbor, a Michigan Municipal Corporation to party to be insured.
- 2. Submit resolution of the City Council of the City of Ann Arbor, a Michigan Municipal Corporation, authorizing the execution of the deed.
- 3. 2012 winter taxes exempt.
 2012 summer taxes exempt.
 All previous years taxes paid.
 Special Assessments: None
 Tax I.D. No. 09-09-29-430-015
 Requirements: None

SCHEDULE B - SECTION II

EXCEPTIONS

Schedule B of the policy or policies to be issued will contain exceptions to the following matters unless the same are disposed of to the satisfaction of the Company.

- 1. Standard exceptions set forth on the inside back cover.
- 2. Defects, liens, encumbrances, adverse claims or other matters, if any, created, first appearing in the public records or attaching subsequent to the effective date hereof but prior to the date the proposed Insured acquires for value of record the estate or interest or mortgage thereon covered by this Commitment.
- 3. Liens for any tax and/or assessment which become due and payable on or after the effective date of this Commitment.
- 4. Right of Way in favor of The Detroit Edison Company, as recorded in Liber 1791, Page 619, Washtenaw County Records.

CERTIFICATE	NO. JOOOL	2-15-52 comption 0 mg H, ford	the line		op" LINE OF LEGAL	L BLANKI ICHIGAN
Thi	s Inden	IITP, Made thi	, 12th		December	
in the ye	ar of our Lord one	thousand nine hund	red fifty	two, A. D.		
BETWEI a corpora	IN Loyal Ord	er of Moose, existing under the la	Ann Arbor ws of the State	Lodge # 1253 of Michigan, and he), wing its principal	l office
in the	City	of Ann Art	oor	7. 9	lashtenaw	
	Michigan, party of oration,	the first part, and	City of An	nn Arbor, a l	funicipal	
				RECEDIE		
x x x			,	Washtenaw	County, Mic	chigar
part y	of the second part,					
acknowle		bargained, sold, remi	sed, released, ali	ened and confirmed	s hereby confesso , and by these p ond part, and to	resen
acknowle does gra	edged, has granted, l ant, bargain, sell, re SBOTS d assigns, forever, a	bargained, sold, remisemise, alien and con all that certe	sed, released, ali firm unto the pa ain piece or pare	ened and confirmed	, and by these p ond part, and to lying and being	its
acknowle does gra succe	edged, has granted, l ant, bargain, sell, re spors d assigns, forever, a of Washte All that par four south, plat of the in the offi page 152, w bumber one, four east, (now City) Register of	bargained, sold, remisemise, alien and con all that certe	sed, released, ali firm unto the para ain piece or para Michigan, known mber seven ast, accor (City) of ister of - ister	ened and confirmed art y of the sec cel of land, situate, and described as and eight, ding to the Ann Arbor as deeds in Trar tard Street. block five so hal plat of t ed in the off ge 486, being	, and by these p ond part, and to lying and being follows, to-wit: block original recorded ascript Also lots outh, range the Village ice of the	1ts
acknowle does gra succe	edged, has granted, l ant, bargain, sell, re spors d assigns, forever, a of Washte All that par four south, plat of the in the offi page 152, w bumber one, four east, (now City) Register of	bargained, sold, remise mise, alien and con all that certs enaw State of rt of lots nu range four e Village (now ce of the Reg bich lies sou two, three a according to of inn Arbor Deeds in lib	sed, released, ali firm unto the para ain piece or para Michigan, known mber seven ast, accor (City) of ister of - ister	ened and confirmed art y of the sec cel of land, situate, and described as and eight, ding to the Ann Arbor as deeds in Trar tard Street. block five so hal plat of t ed in the off ge 486, being	, and by these p ond part, and to lying and being follows, to-wit: block original recorded ascript Also lots outh, range the Village ice of the	1ts

1

to have and to hold the premises as before described, with the appurtenances, unto the said part y of the

second part, its / Successors cessors and assigns, does covenant, grant, bargain and agree to and with the said party of the second part, its / Successors its / Successors its / More and assigns, that it is lawfully seized in fee of / the said party of

its / Successors More and assigns, that it is lawfully seized in fee of / the said party of the first part, has not heretofore done, committed or wittingly or willingly suffered to be done or committed any act, matter, or thing whatsoever, whereby the premises hereby granted, or any part thereof, is, or shall or may be charged or incumbered in title, estate or otherwise howsoever.

IN WITNESS WHEREOF, the said first party, pursuant to the order of its Board of Directors, has day of 12 thcaused its corporate name and seal to be hereunto affixed this , in the year one thousand nine hundred and fifty two December Loyal Order of Moose, Signed, Sealed and Delivered in Presence of: Ann Arbor Lodge #1253. \mathcal{F}_{i} A ... X Clapence ! 1 By lder Bugs, Governor \mathbb{W}_{\bullet} Û. der 11 1 Hager George Z. ٢, Corporate Seal ية. ير STATE OF MICHIGAN, County of TOWER 19 52, before me appeared December day of_ On this... ____, to me personally known, Clarence W. Buss who, being by me duly sworn, did say that he is the <u>Governor</u> of Loyal Order of Moose, Ann Arbor Lodge # 1253, a corporation organized and existing under the laws of the State of Michigan, and that the seal affixed to said instrument is the corporate seal of said corporation, and the tsaid instrument was signed and sealed Clarence M. Buss in behalf of said corporation by authority of its board of directors, and said wiedged maid instrument to be the free act and \mathcal{A} deed of said corporation. > s. J . ien shtenaw County, Michigan. Notary Pub June 18 19_55 My commission expires_ 3 15 PH 15 RECEIVEN GF DFE -- x THOMAS & Jul Jul . . . à day ol Compile in Libe Register of Deeds. was furnish 2 MICHIGAN D. 19_ presented Deeds, on page M. County. HIT BEER HIT LOYAL ORDER OF MOOSE 2 EED ł ECISI CITY OF ANN ARBOR Ø 0H1 o'clock. 194V Ĕ REGISTER'S OFFICE, ç Instrum Ņ 1 proper Δ ĕ e B C B **condited** 2 Ñ .5 628 PAGE 613 LIBER

1 2

.

RIGHT OF VAY CORPORATE

For good and valuable considerations, the right is hereby granted to The Detroit Edison Company, 2000 Second Avenue, Detroit, Michigan 48226, its successors and assigns, to construct, reconstruct, operate and maintain its underground lines for the transmission and distribution of electricity and Company communication facilities including the necessary conduits, fixtures, cables and cable poles, manholes and equipment under and across the property described hereinafter. The rights hereby granted include the right of access to and from the said premises, the right to construct, reconstruct, modify, operate and maintain said line facilities, and to trim or cut down any trees belonging to the grantor, either within said right of way or upon the lands of the grantor adjoining said right of way which, in the opinion of the grantee, at any time interfere with the construction and operation of said line facilities. It is expressly understood and agreed that the grantee shall, at no time, trim or cut down any trees unless, in the grantee's opinion, it is absolutely necessary to do so. Upon the written consent of the grantee, buildings or structures may be placed within said right of way. This grant shall be bioding upon the successors and assigns of the grantors. The Company shall reimburse the grantors and assigns for all damage caused by its men, vehicles and equipment in entering said property for the purposes set forth herein.

LIBER 1791PLGE 619

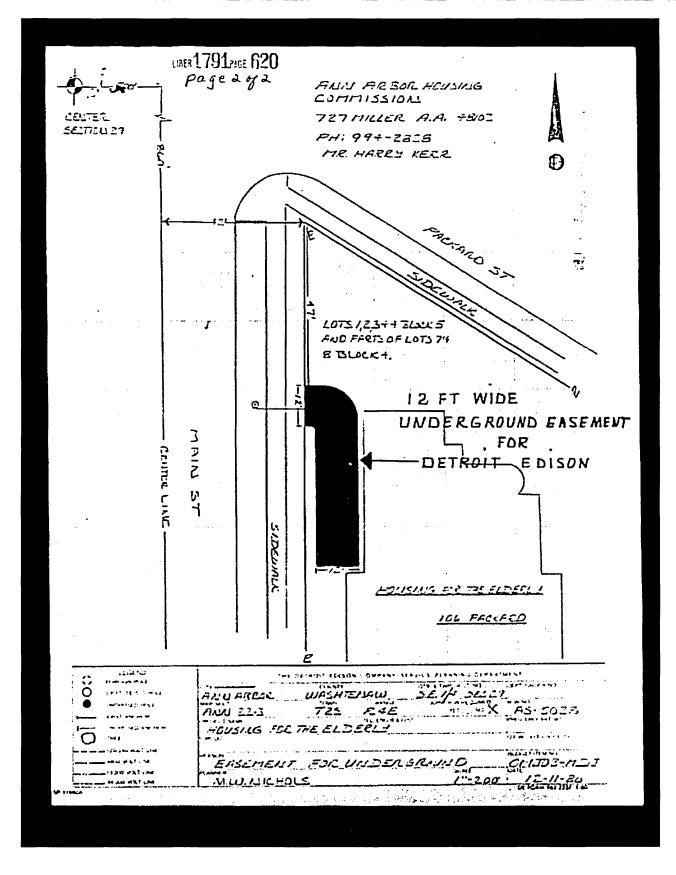
Page 1 ya

The property over which this grant is conveyed is situated in the _____ City_____ of ___ Ann Arbon

1981

t

Titness;	CITY OF AUX ARBOR - a Hichigan Municipal Corporation
¶ IIBE887	
Cathlen B. Quelinica Cathleen B. Jarkiewicz	By Bullis D. Belcher, Hayor, City of Ann Arbo
Jour Kun	Bur Hailed Muthing)
Louise Kuri	Winifred Northcross, Acting City Clerk of
Prepared By:	Address: 100 North Fifth Avenue Ann Arbor, MI 48104
Richard Longvish 2000 Second Avenue	
Detroit, MI 48226	RECEIVED
STATE OF MICHIGAN)	FEB 17 10 17 AH '81
) 55. COUNTY OF thattenak	PATRICIA NERANIRI, HARDY REGISTEN OF DEEDS #ASHITENAN COUNTY, HICH
On this Sth day of the	- b reason A.D. 19 81. before me the sub-
scriber, a Notary Public is and for said county, appeare	d_ Louis D. Bolcher and Hinifred Northcross
	ne daly syors did say that they are the <u>Mayor</u>
	CITY Acting Clerk respectively
The City of Ann Arbor, Hichigan	
	represente scale of said-comparation and that said instrument was
signed and mealed in behalf of said corporation by autoo	rity of its Mersing (Merson City Counci)
and	they
acknowledged said instrument to be the free act and dep	d of said corportion.
	Notary Public, Wesk tenaw County, Michigan
My Commission Expires: 11/16/93	APPROVED AS TO FORM 2/11/11 DATE
	LEGAL DEPARTMENT



REMEDIATION AND REDEVEOPMENT DIVISION PERFECTED LIEN LIST

The Department of Environmental Quality (DEQ), Remediation and Redevelopment Division (RRD) has perfected liens on property pursuant to Section 20138 of Part 201, Environmental Remediation, of the Natural Resources and Environmental Protection Act, 1994 PA 451, as amended (NREPA), MCL 324.20101 *et seq*.

The following is a current listing of liens perfected by the RRD on property as of the date that appears on this list. The list will be updated <u>only</u> when the RRD has perfected a new lien on a property, or has released a lien from a property. A new date will then appear on the list. <u>This list</u> <u>does not include any lien(s) that may have been perfected by another DEQ Division or other entity</u>. For information regarding this list, please contact Darren Bowling at 517-241-7603 or by e-mail at <u>bowling@michigan.gov</u>. For lien information related to the Resource Management Division or the Office of Oil, Gas & Minerals, please call 517-373-4750 or 517-335-6766 respectively.

<u>The information provided herein cannot be construed or interpreted as legal verification that a perfected lien does not exist on a particular property, or that a lien is the only perfected lien on a property.</u> <u>To obtain legal verification, you must access official records</u> from the appropriate County Register of Deeds and/or the Michigan Secretary of State when applicable.

Township	City/Vlg	Address	Other Description	Lot No	Section	Town	Range	Tax Code
	Harrisville	216 S. US23	ana ana amin'ny fisiana amin'ny fisiana amin'ny fisiana amin'ny fisiana amin'ny fisiana amin'ny fisiana amin'ny		13	T26N	R9E	
Watson					24	T2N	R12W	23-24-001-10
Watson			NY TRANSPORTENTIA A MANTANA MANTANA MANTANA AMIN'NY KARANA MANANA MANANA MANANA MANANA MANANA MANANA MANANA MAN		24	T2N	R12W	23-24-001-10
	Alpena	4709 Long Rapids Rd.	Lake Winyah Shores Sub	Lot 43				
Milton	Rapid City	12929 Cherry Ave.	Plat of New Highlands	Lot 14		n de la d	******	
	Ellsworth	Vlg. Of Ellsworth	a non fan fan de fan de ser fan fan ser fan fan de fan de fan fan de fan					
	Ellsworth	Vlg. Of Ellsworth						
	Ellsworth	Vlg. Of Ellsworth			14	T32N	R8W	05-44-013-061-00
	Ellsworth	Vlg. Of Ellsworth			14	T32N	R8W	05-44-023-004-00
	Ellsworth	Vlg. Of Ellsworth	Vlg Ellsworth		14	T32N	R8W	05-44-023-002-00
	Riverview	6235 Crystal Springs Rd.	Supervisor's Plat of Riverview	Lot 1				
Mason	Turner	50 Mason Road			12	T20N	R5E	
	Standish	105 N. Main	Assessor's Plat 5	Lot 370				40-2-500-000-370-00
Mason	Turner	50 Mason Road	nan ka mantan manan ka Cala lan manan manga ka Ku Ku Ku Ka Ku K		12	T20N	R5E	CHICUM MANNEN NAMELIN ANNAL
L'anse	L'anse	Winter St.	annan gang baanan bartan di Santan di Santa ang di Kabana di Kabana di Santa kabana kabana di Santa Kabana di S		9	T50N	R33W	n i i sa mata na mata na mana na mangana na m
	Bay City	1113 Center Ave.	James Fraser's First Addition	Lots 4&5, Blk 3				
	Lake Ann Vlg	P.O. Box 62 1st St.	ามสุขสมครามสุขสมคราวจะเป็น อย่างการสมคราวสุขสมครามประวาศจากสามารถสมครามสามารถสมคราม	Lots 7 & 9, Blk 28				99999999999999999999999999999999999999
Benton	Benton Harbor	nen yn general yn yr yn yn yn yn yn ar far a chef yn de far yn	na ann an Anna ann an Anna an Anna Anna			T4S	R18W	11-045-18W-05DB
		Harrisville Watson Watson Alpena Milton Rapid City Ellsworth Ellsworth Ellsworth Ellsworth Ellsworth Kiverview Mason Turner Kiverview Mason Turner L'anse L'anse Bay City Lake Ann Vlg	Harrisville216 S. US23WatsonAlpena4709 Long Rapids Rd.MiltonRapid City12929 Cherry Ave.EllsworthVlg. Of EllsworthEllsworthVlg. Of EllsworthRiverview6235 Crystal Springs Rd.MasonTurner50 Mason RoadL'anseL'anseWinter St.Bay City1113 Center Ave.Lake Ann VlgP.O. Box 62 1st St.	Harrisville 216 S. US23 Watson Watson Watson Alpena Alpena 4709 Long Rapids Rd. Lake Winyah Shores Sub Milton Rapid City 12929 Cherry Ave. Plat of New Highlands Ellsworth Vlg. Of Ellsworth Ellsworth Ellsworth Vlg. Of Ellsworth Ellsworth Ellsworth Vlg. Of Ellsworth Ellsworth Ellsworth Vlg. Of Ellsworth Vlg Ellsworth Ellsworth Vlg. Of Ellsworth Vlg Ellsworth Bilsworth Vlg. Of Ellsworth Vlg Ellsworth Kiverview 6235 Crystal Springs Rd. Supervisor's Plat of Riverview Mason Turner 50 Mason Road Supervisor's Plat 5 Mason Turner 50 Mason Road L'anse L'anse L'anse L'anse Winter St. James Fraser's First Addition Lake Ann Vlg P.O. Box 62 1st St. James Fraser's First Addition	Harrisville 216 S. US23 Watson Watson Watson Alpena 4709 Long Rapids Rd. Lake Winyah Shores Sub Lot 43 Milton Rapid City 12929 Cherry Ave. Plat of New Highlands Lot 14 Ellsworth Vlg. Of Ellsworth Ellsworth Vlg. Of Ellsworth Ellsworth Vlg. Of Ellsworth Vlg. Of Ellsworth Ellsworth Vlg. Of Ellsworth Lot 11 Mason Turner 50 Mason Road Supervisor's Plat of Riverview Lot 1 Mason Turner 50 Mason Road Lot 370 L'anse L'anse Winter St. James Fraser's First Addition Lots 4&6, Blk 3 Lake Ann Vlg P.O. Box 62 1st St. Lots 7 & 9, Blk 28	Harrisville216 S. US2313Watson24Watson24Watson24Alpena4709 Long Rapids Rd.Lake Winyah Shores SubLot 43MiltonRapid City12929 Cherry Ave.Plat of New HighlandsLot 14EllsworthVlg. Of Ellsworth14EllsworthVlg. Of Ellsworth14Ellsworth15Lot 1Mason105 N. MainAssessor's Plat of RiverviewLot 370MasonL'anseWin	Harrisville216 S. US2313T26NWatson24T2NWatson24T2NWatson24T2NAlpena4709 Long Rapids Rd.Lake Winyah Shores SubLot 43MiltonRapid City12929 Cherry Ave.Plat of New HighlandsLot 14EllsworthVig. Of EllsworthL14T32NEllsworthVig. Of Ellsworth14T32NEllsworthVig. Of Ellsworth14T32NRiverview6235 Crystal Springs Rd.Supervisor's Plat of RiverviewLot 1MasonTurner50 Mason RoadLot 37012T20NMasonTurner50 Mason Road12T20NL'anseL'anseWinter St.9T50NBay City1113 Center Ave.James Fraser's First AdditionLot 4&55, Blk 3Lake Ann VigP.O. Box 62 1st St.Lots 7 & 9, Blk 28Lots 7 & 9, Blk 28	Harrisville216 S. US2313T26NR9EWatson24T2NR12WWatson24T2NR12WWatson24T2NR12WAlpena4709 Long Rapids Rd.Lake Winyah Shores SubLot 43MiltonRapid City12929 Cherry Ave.Plat of New HighlandsLot 14EllsworthVlg. Of EllsworthLitt 43T32NR8WEllsworthVlg. Of Ellsworth14T32NR8WEllsworthVlg. Of Ellsworth14T32NR8WEllsworthVlg. Of EllsworthVlg Ellsworth14T32NR8WEllsworthVlg. Of EllsworthVlg Ellsworth14T32NR8WEllsworthVlg. Of EllsworthVlg EllsworthLot 1T20NR5EKiverview6235 Crystal Springs Rd.Supervisor's Plat of RiverviewLot 1T20NR5EMasonTurner50 Mason Road12T20NR5ELanseWinter St.9T50NR33WBay City1113 Center Ave.James Fraser's First AdditionLots 7 & 8, Bik 2Lots 7 & 8, Bik 28Lots 7 & 8, Bik 28Lots 7 & 8, Bik 28Lots 7 & 8, Bik 28

4/26/2013

County	Township	City/Vlg	Address	Other Description	Lot No	Section	Town	Range	Tax Code
Berrien		Watervliet	106 E. St. Joseph St.	Sutherland's Addition	Lot 1, exception	S			
Berrien		Watervliet				2	T3S	R17W	11-21-0002-0015-01-0
Berrien		Watervliet	ฉญา _ต นใหม่มีขนายขนาย ขมายใจขนามของสามได้มายได้มีเป็นให้เป็นให้เป็นสามมีมีแต่วิธีที่ of Global ให้เป็นการที่ of แล้งแก่ 430 v	าวทำหนังใหม่แข้งหารับกลังเกินที่มีสารแส้มักเรียมกรรมโทยแล้วมีได้ แต่สุดของเสียงได้เหมือนไม้เป็นได้เป็นกับ	ne hadd dd Felenan hannen odd dradd had had had harran ra	2	T3S	R17W	11-21-0023-0014-01-6
Branch	Algansee	Quincy	144/146 Crocket Drive	Woodland plat	Lot 2,3 & land	5	T7S	R5W	a na an
Branch	Butler		1031 Clarendon Rd., Quincy, Michigan		y na an	15	T5S	R5W	NONCONCONSISTENT OF A CONTRACT OF A
Branch	Butler		1031 Clarendon Rd., Quincy, Michigan			15	T5S	R5W	
Branch	Algansee	Quincy	144/146 Crocket Drive	Woodland plat	Lot 2,3 & land	5	T7S	R5W	
Calhoun	Bedford	Battle Creek	5 - Construction of Construction Const	Facility ID 00005228	66, 67, + land	29	T1N	R8W	13-04-360-058-W
Calhoun	Bedford	Battle Creek		Facility ID 00005228	66, 67, + land	29	T1N	R8W	13-04-360-058-W
Calhoun	Marengo	Marshall	1035 East Michigan Ave.	nanini nina finanza kula kala kalini sili sa tingi kalini dina 700.000 politiki kanin nyyyyyyyyyyyyyyyyyyyyyyy		19	T2S	R5W	
Calhoun		Battle Creek				4	T2S	R8W	13-54-004-048-00
Cass		Dowagiac	111 North Front St.	Patrick Hamilton's Add	Lot 12	onere unixexanitation de sur an			
Cheboygan		Cheboygan				29	T38N	R1W	16-053-029-303-002-00
Cheboygan	***************************************	Cheboygan		J M Pennell's First Add to city	Lot 13, Blk 8				
Chippewa		Dafter	9976 Soo Line Rd.			21	T46N	R1W	
Chippewa	Kinross	Kincheloe	na na sana na s			19,20, 29,30	T45N	R1W	008-019-005-00
Delta	Masonville	Rapid River	US2	H.W. Cole's Second Add	Lots 7,8 Blk 11	29	T41N	R21W	21-012-341-007-00 & 21-012-179-021-00 & 21-012-179-020-00
Eaton		Grand Ledge	105 E. Saginaw Hwy	Supervisors Plat #2	Pt of Lot 179				23-400-078-001-790- 00 & 791-00 & 791-01
Eaton									
Genesee		Flint	3402 Martin Luther King	2007 - Carlo C 1	Lots 544, 545, & 546				
Genesee		Flint	603 Pingree Ave	Elm Park Sub	Lots 187-195, 196, 230				11-17-352-0187-87
Genesee		Flint	3402 Martin Luther King or 121 E. Pasadena		Lots 548 & 549				
Genesee	Genesee					33	T8N	R7E	R-1006-22
Genesee	Genesee			MAAAAAAAMAAAAMAAAAAAAAAAAAAAAAAAAAAAAA		33	T8N	R7E	R-1006-22

County	Township	City/Vlg	Address	Other Description	Lot No	Section	Town	Range	Tax Code
Genesee		Flushing	90 E. Main St.	Assessor's Plat #5	Pt of Lot 98,				NI I PERMI DALI LA VALI I POCINI NUMBEL I LON C'IMINI DULTINI DALI METALO. LONO
Genesee		Flint	603 Pingree Ave	Elm Park Sub	Lots 187-195, 196, 230				11-17-352-0187-87
Gladwin		Gladwin	420 E. M-61	Woodland Terrace Annex	1,2,3&4 Blk 18	9	T18N	R1E	
Grand Traverse	East Bay						T27N	R10W	28-03220-020-00
Grand Traverse	Blair				ilili den de de de la composition de la	7	T26N	R11W	
Grand Traverse	Blair		5175 Sawyer Wood Dr	Woodland Terrace Annex	Lots 1-4 Blk 18	7	T26N	R11W	28-02-007-047-20
Hillsdale	Scipio		Mosherville Rd.			10	T5S	R3W	30-02-010-100-011
Hillsdale	Moscow		an a bha la a bha la ann an bha ann ann ann ann ann ann ann ann ann a			15	T5S	R2W	30-03-015-200-012-15- 5-2
Hillsdale	Moscow			n an an an ann an ann an ann an ann an a		15	T5S	R2W	30-03-015-200-012-15- 5-2
Ingham		Lansing	300 North St.	Turner & Smith's Sub of Lot 6 of Townsend Sub.	Lots 1,2, & Pt. 3 of Lot 6	3			an a
Ingham		Lansing	3125 MLK Blvd			29	T4N	R2W	33-01-01-29-476-041
Isabella		Mt. Pleasant	226 S. Main St.	EN EL EL SUCCESSI EL EXECUTIVE EN EL EN	Lot 1 & Pt 2, Bl 25	٢			
Kalamazoo	Wakeshma	Fulton	13995 East W Ave.			16	T4S	R9W	16-16-490-190
Kalamazoo		Portage	9008 Portage Rd.	Ames West Lake Pk.	Lots 58,59,60				a da territo de la construcción meta mante en la constructura da constructura da constructura da da da da da de
Kalamazoo		Vlg. of Vicksburg		Wolverton's Revised Addition		18	T4S	R10W	39-15-18-100-018
Kalamazoo		Kalamazoo	8011 West D. Ave			21	T1S	R12W	
Kalamazoo		Kalamazoo	3501 South Burdick St.	Supv Plat of Henry Johnson Plat	Lot A				an a
Kalamazoo	Alamo					26	T1S	R12W	01-26-251-019
Kalkaska	Kalkaska	n fynantau fainfiain i fersynd Mynis fferindair, faini ann diwirdia				29	T27N	R7W	
Kalkaska	Kalkaska					29	T27N	R7W	
Kent	Courtland	Rockford	8413 Meyers Lake Rd.			33	T9N	R10W	
Kent		Wyoming	2539 28th St, SW			9	T6N	R12W	41-17-09-451-013
Kent		Grand Rapids	na 1993 a constantina constantina proposati da la constanción de la constanción de la constantina de la constan		6,7,8,4,5 + add parcel		***********	sonner an aitheathaitheathai	41-14-19-330-017
Kent		Grand Rapids	2555 Oak Industrial Drive		222 *********	22	T7N	R11W	

County	Township	City/Vlg	Address	Other Description	Lot No	Section	Town	Range	Tax Code
Kent		Wyoming	2539 28th St, SW			9	T6N	R12W	41-17-09-451-013
Lake	Pleasant Plains		M-37	Pere Marquette Plat	107,108,78,79	22	T17N	R13W	43-17N-13W-22BD
Lake	Pleasant Plains	99+9 ₄ 4,12+0+24212+2425004600000000000000000000000000000000	80000000000000000000000000000000000000	Pere Marquette Plat	Lot 2052,53,80- 83,103-106	- 22	T17N	R13W	sin kahalali harman di kana si an menangka kana sa menangka kana menangka kana menangka kana menangka kana mena
Lake	Pleasant Plains		M-37	Pere Marquette Plat	part of 20,21	22	T17N	R13W	
Livingston	Hamburg		10776 Hall Rd			25	T1N	R5E	47-15-25-400-014
Livingston	Putnam			an na nan na		27	T1N	R4E	14-27-400-002 30147080
Livingston		Fowlerville	306 E. Grand River	Fowler's First Add	Lot 39 Blk 2				05-11-302-014
Livingston		Brighton		Smith & McPherson Addition	219,220,221	30	T2N	R6E	18-30-300-017
Livingston		Brighton	, yang pada kanang mang kang kang kang kang kang kang kang k	Smith & McPherson Addition	219,220,221	30	T2N	R6E	18-30-300-017
Livingston	Hamburg		10776 Hall Rd	anna harandara da karina da da karina haran da kar		25	T1N	R5E	47-15-25-400-014
Macomb	Chesterfield			zzarzania, e ele obran ette anzazie zutet a elektrikani kan nan den en elektrikani en en elektrikani etter en e	99999999999999999999999999999999999999	PC 192	T3N	R14E	09-21-251-002
Macomb	Macomb	Warren			Lot 33 & 13				13-19-353-004
Macomb	Macomb	Warren	enanadata a mutata dan dan dari ber ata ang ang ang ang ang ang ang ang ang an	\$	Lot 33 & 13				13-19-353-004
Macomb	Chesterfield		ny in an air an			PC 192	T3N	R14E	09-21-401-003
Macomb	Chesterfield			9989 AANALAAN AANALAAN AMMINING ALAAN AMMINING AMMINING AMMINING AMMINING AMMINING AMMINING AMMINING AMMINING A 1999 Alaan ahaa ahaa ahaa ahaa ahaa ahaa ahaa		PC 192	T3N	R14E	09-21-401-003
Macomb	Chesterfield		nna og kanna an	za na		PC 192	T3N	R14E	09-21-251-002
Macomb	Shelby		gepondongi ofsi eta atalan ingen kanan kanan Kanan kanan kana	Harz a konstanton ar son dag dinakasising si son si oran na sisang tinaka si son si makasi yang on diga daga da	#63,64		6. januaria (1999) and and and		07-18-401-005,50-07- 593-063-00; 07-18-401- 004, 50-07-593-064-00
Monroe	Bedford			an Rainnaichta i fhacac an taoinn a phach a' dhach a' na phrainn a' fhann a' rainn an sao ann an shù an Albannai		28	T8S	R7E	58-08S-07E-28BA
Montcalm	Bloomer					12	T9N	R5W	59-051-700-040-00
Montcalm	Reynolds	Howard City		SELLA DA CANTA LA CARANTERIO A LA CONTRACTORIO DE LA CONTRACTORIO DE LA CONTRACTORIO DE LA CONTRACTORIO DE LA C		35	T12N	R10W	59-017-900-083-00 or 092-00
Montcalm	Reynolds	Howard City		Biologi (Thaon an Anna Beologi (Talan an Anna Anna Anna Anna Anna Anna An		35	T12N	R10W	59-017-900-083-00 or 092-00
Montmorency		Atlanta Vlg	103 State St. Box 615	ann an an an ann an ann an an ann an ann an	Lots 5 thru 11, Blk 7				
Newaygo	Everett			annaaanna maariya - Aada aya aha aha ka	an an an that is a star of the sta	17	T13N	R12W	nen men en e

Page 4 of 7

County	Township	City/Vlg	Address	Other Description	Lot No	Section	Town	Range	Tax Code
Newaygo	Everett		ora zanazar z 1. a. zana zana na narona na na ministra na ministra da aministra da aministra da da da da da da	OR EPERIONNER AL EVELTE SAMELEN AL MONOGRAFICA MOUTH LILEN I. HEMINA AL ALL . MITTUESSAN EN EL IN		17	T13N	R12W	and an
Oakland	Independence					33	T4N	R9E	08-33-451-001
Oakland	Waterford/ White Lake			nahanan katala sa		7&18 12	T3N T3N	R9E R8E	13-07-100-008 12-12- 200-007
Oakland	Farmington	Farmington Hills	29024 Grand River	Richland State Sub. Resub of Richland's Gardens Sub	Lots 45-51	36	T1N	R9E	23-36-304-022
Oakland	Waterford		Whitfield Estates		Lot 310				13-08-153-001
Oakland		Milford	City of Milford	en for an		10,11	T2N	R7E	16-10-228-003
Oakland	Independence					33	T4N	R9E	08-33-426-001
Oakland	West Bloomfield	West Bloomfield	7055 Cooley Lake Rd.,	Dewey Beach Sub	Lots 371-374, Pt 375-378				18-06-229-033
Ogemaw	Hill	Lupton	3610 Forest Dr.	Shady Shores Park sub of Gov't Lot 2&3	Pt Lot 1 Blk A, Pt. of Lot 8	8	T23N	R4E	na manana kata kata kata kata kata kata kata
Osceola	Hartwick		, de per la parta de la parte de la construcción de la construcción de la construcción de la construcción de la			1	T19N	R8W	67-04-001-001-00
Osceola	Highland	Marion	18814 M-115			35	T20N	R8W	
Osceola	Orient			Lauranian di Inni kabada da		21	T17N	R7W	67-11-021-021-10 67- 11-021-022-10
Osceola	Orient		n na	ni un Montro Cingan de Concioni de Referencia de Antos de Antos de Antos de Contro de Contro de Contro de Contr Nome		21	T17N	R7W	67-11-021-021-10 67- 11-021-022-10
Osceola	Hartwick			antan kana ang kanang kanan		1	T19N	R8W	67-04-001-001-00
Osceola		Evart	202 E. Seventh		479				
Ottawa	Crockery	Vlg of Nunica	na da da desta de la defensión da defensión de la defensión de la defensión de la defensión de la defensión de	Adsit's Add	Lot 3, Blk 3	15	T8N	R15W	70-04-15-430-018 70- 04-14-320-002
Ottawa	Tallmadge				Gov't 4	12	T6N	R13W	70-14-12-400-003
Ottawa		Grand Haven		Rycenga's Plat 3	197	21	T8N	R16W	70-03-21-415-018
Presque Isle	Presque Isle		17661 Grand Lake Blvd.		17				hanna heanna hean ta an ta
Presque Isle	Presque Isle		17661 Grand Lake Blvd.		17				
Presque Isle	Presque Isle		ongeneralisen og en som en Som en som en	Lot 17, of SUPERVISOR'S PLAT OF SPRINGFIELD CAMP	17			*****	IT IN THE THE TRANSPORT OF THE SECOND AND A STATE OF THE SECOND AND A STATE OF THE SECOND AND A STATE OF THE S
Presque Isle	Presque Isle	a USA a shi ka shi a sha i ta a shi ka s	antificia del reacto materia de sette maneral de construction de la sette de la sette de la sette de la sette s	Lot 17, of SUPERVISOR'S PLAT OF SPRINGFIELD CAMP	17	999932899999999999999999999999999999999	trodatioittikka on Aktiva G	na ponu i ingo (11000) kolipica (inanaya 1997 kina da kata kata kata kata kata kata kata
Roscommon	Denton			NARYAWANA KANA MANA MANA MANA MANA MANA MANA M					na na na seri na na seri na na seri na na seri

County	Township	City/Vlg	Address	Other Description	Lot No	Section	Town	Range	Tax Code
Saginaw		Chesaning	525 E. Broad St.	an () - Yan (N.) Na Tana ang Kananananan na kananan na kananan na kananan kananan Ak . Na kata ka	Pt of Lot 5, Blk 15	16	T9N	R3E	a dan kalan manaka kalan kalan manaka kalan manaka manaka manaka manaka manaka manaka manaka manaka manaka mana
Shiawassee	Shiawassee	£		nii taasa oo taa sa ahaa ka kaasa daga gaaraa taasa ay ahaa sa		26	T6N	R3E	ndavastu nyegon ya kaku na kaku na
Shiawassee	Shiawassee			nan ing mangkan mangkan kanan kanangkan kanangkan kanangkan kanangkan mangkan kanangkan kanangkan kanangkan kan		26	T6N	R3E	
Shiawassee		Laingsburg	n na shi na s	Week's Add	Lot 1, Blk 3	********			78-022-42-003-001
Shiawassee		Owosso	1725 Corunna Ave.	A V Johnson's Add	Lots 4,5,11, 12,13 Blk 8				
Shiawassee		Laingsburg		Week's Add	Lot 1, Blk 3				78-022-42-003-001
Shiawassee		Owosso	210-300 E Monroe St.	A L Williams Second Addition	Blk 1= 9,10,1; Blk 2 = 1-13 AL Williams Second Add	24	R2E	T7N	78-010-652-001-004
Shiawassee		Owosso	1509 W. Oliver St., City of Owosso	alaan ka		14	T7N	R2E	50-537-000-048-00
St. Clair	Clay		3601 Rattray Lane		Lots 1 & 3				74-14-618-0049-000
St. Joseph	Colon					3	T6S	R9W	
St. Joseph	Colon					3	T6S	R9W	
Tuscola		Caro		Plat of Centerville (Caro)	1and pt 2 Blk23	3	T12N	R9E	
Tuscola	Wisner	Fairgrove	9006 Bay City Forestville Rd.		Parcel B	29	T14N	R7E	10-01-0004-790-06
Van Buren		Vlg of Paw Paw				13	T3S	R14W	
Van Buren		Vlg of Paw Paw		**************************************		13	T3S	R14W	
Wayne	Brownstown	Flat Rock				28	T4S	R10E	58-081-99-0002-000
Wayne	Brownstown	Flat Rock				28	T4S	R10E	58-081-99-0001-000
Wayne		Woodhaven				28	T4S	R10E	59-080-99-0008-000
Wayne		Woodhaven		n na han na n		28	T4S	R10E	59-080-99-0008-000
Wayne	Brownstown	Flat Rock				28	T4S	R10E	58-081-99-0001-000
Wayne		Woodhaven			inensionin ini ini ini ini ini ini ini ini in	28	T4S	R10E	59-080-99-0004-000
Wayne		Detroit	4445 Lawton aka 4450 Lawton	Plat of RR Concessions, PC 729	41-58, Out Lot 8	; ,			
Wayne	Brownstown	Flat Rock				28	T4S	R10E	58-081-99-0002-000
Wayne			65 Piquette	65 Piquette	n never en le contract d'an anna anna anna anna anna anna anna	******			01-1788-91

County	Township	City/Vlg	Address	Other Description	Lot No	Section	Town Rang	e Tax Code
Wayne		Detroit 48227	14000 Fenkell	Davy's Fenkell Ave Sub	Lots 33-36			
Wexford		Cadillac		Outlot 6 Cummer & Hayes Add.	Outlot 6			10-056-00-026-00
Wexford		Cadillac	Blk 14	n an	4,5,6			
Wexford						***************************************		
Wexford		Cadillac	Sila kata data dari kata kata kata kata dari kata	Improvement Board's Add to City of Cadillac	Blk 152,153,154;pa 156,157,155	32 rt	T22N R9W	100680000100
Wexford		Cadillac		Improvement Board's Add to City of Cadillac	Blk 152,153,154;pa 156,157,155	32 rt	T22N R9W	100680000100



- A S S E S S M E N T -

ANN ARBOR HOUSING COMMISSION

727 Miller Avenue Ann Arbor, Michigan 48103 **Marge Novak**



PHYSICAL NEEDS ASSESSMENT

of

BAKER COMMONS

106 Packard Street Ann Arbor, Michigan 48104

PREPARED BY:

EMG

222 Schilling Circle, Suite 275 Hunt Valley, Maryland 21031 800.733.0660 410.785.6220 (fax) www.emgcorp.com

EMG Project #: Date of Report: On-site Date:

90144.09R-011.052 January 6, 2010 June 25, 2009

EMG CONTACT:

Edward Beeghly Program Manager 800.733.0660, x7607 ebeeghly@emgcorp.com



/6/2010	ommons			Oherr																										EM
Report Section	ID	Cost Description	Lifespan (EUL)	Observed Age (EAge)	Remaining Life (RUL)	Quantity	Unit	Unit Cost	Subtotal	2009	2010	2011	2012	2013 2	2014	2015	2016	2017	2018	2019	2020	2021	2022	2023	2024	2025	2026	2027	2028	Deficient Repair Estimate
1.2 13	8843 Measured ADA Study of	Property	0	0	0	1	EA	\$5,500.00	\$5,500	\$5,500																				\$5,5
3.2 13	3848 ADA Strobe Fire Alarm		15	15	0	2	EA	\$250.00	\$500	\$500															\$500					\$1,0
3.2 13	8845 ADA - Lower Kitchen Sir	nk and Provide Knee Space	0	0	0	1	EA	\$600.00	\$600	\$600																				\$6
5.2 13	3710 Repair and Seal Coat as	sphalt	5	-2	7	1.015	10000 SF	\$4,642.00	\$4,712								\$4,712					\$4,712					\$4,712			\$14,1
5.2 13	3707 Overlay asphalt		10	8	2	10.15	1000 SF	\$764.30	\$7,758			\$7,758										\$7,758								\$15,5
5.2 13	3712 Remove & replace 4' wid	de concrete sidewalk	25	12	13	80	LF	\$32.26	\$2,581														\$2,581							\$2,
5.5 13	3730 Replace wall pack 150 w	vatt high pressure sodium	0	0	0	2	EA	\$544.89	\$1,090	\$1,090																				\$1,0
5.5 13	3734 Replace trash compacto	r	15	0	15	1@1	0.5 CY	\$9,200.00	\$9,200																\$9,200					\$9,2
5.5 13	3723 Entry sign replacement a	allowance	25	23	2	1	EA	\$5,000.00	\$5,000			\$5,000)																	\$5,0
5.5 13	3726 Replace Aluminum light	pole, pole and base only	20	14	6	5	EA	\$2,889.56	\$14,448							\$14,448														\$14,4
5.5 13	3727 Replace pole-mounted li	ight 400 W HPS fixture only	20	14	6	5	EA	\$1,398.60	\$6,993							\$6,993														\$6,9
6.3 13	3747 Asphalt shingles, remova	al and replacement of shingles	25	10	15	12500	SF	\$3.37	\$42,125																\$42,125					\$42,1
6.3 13	3749 Single Ply EPDM with in	sulation, fully adhered 60 mills, including demo	20	9	11	12	SQ	\$656.52	\$7,878												\$7,878									\$7,8
	3756 Replace aluminum gutte		0	0	0	780	LF	\$9.88	\$7,706	\$7,706																				\$7,7
6.4 13	3759 Point brick wall upper flo	lor	10	4	6	15	CSF	\$1,033.00	\$15,495							\$15,495										\$15,495				\$30,9
6.4 13	3763 Caulking, polyurethane,	1/4"x1/4", remove and replace	15	4	11	1600	LF	\$3.84	\$6,144												\$6,144									\$6,1
	3768 6' by 6" metal framed wir		35	23	12	16	EA	\$1,756.40	\$28,102													\$28,102								\$28,1
6.6 13	3767 Replace 3' x 4' aluminum	n window operable	25	24	1	128	EA	\$911.00	\$116,608		\$116,608	1																		\$116,6
6.6 13	3770 Replace 3'-0" x 7'-0" alur	minum storefront doors	30	30	0	4	EA	\$2,054.50	\$8,218	\$8,218																				\$8,2
	3771 Replace 12' x 12' steel ro		35	24	11	1	EA		\$3,880	. ,											\$3,880									\$3,8
	3774 Metal Guardrail and han		40	29	11	65	LF		\$10,355												\$10,355									\$10,3
	3782 Paint interior walls, dryw		5	2	3	17600	SF		\$14,784				\$14,784					\$14,784			• •,• • •		\$14,784					\$14,784		\$59,1
	1545 Replace restroom finishe		15	6	9	600	SF		\$7,200									. ,	\$7,200				. ,							\$7,2
	3775 Replace carpet - standar		8	6	2	950	SY		\$47,671			\$47,671							• • •	\$47,671								\$47,671		\$143,0
	3776 Replace carpet - standar		8	1	7	130	SY		\$6,523			<i>•</i> , <i>•</i>					\$6,523			¢,e. i					\$6,523			¢,o		\$13,0
	· · ·	ng tile system, complete including demo	20	10	10	22	CSF		\$9,130								\$0,0 <u>1</u> 0			\$9,130					\$0,020					\$9,
	· ·	s High Efficiency, 299 to 325 MBH	30	22	8	1		\$12,419.57										\$12,420		\$0,100										\$12,4
		s High Efficiency, 466 to 545 MBH	30	22	8	2		\$29,226.33										\$58,453												\$58,4
	8841 Replace Air cooled recip		20	9	11	1		\$87,696.13										φ00, 100			\$87,696									\$87,6
	8802 Replace split System Du		15	3	7	10	EA	\$3,670.00									\$36,700				ψ07,030									\$36,7
	3811 Make up air unit 3,000 C	•	15	15	0	1		\$33,252.00		\$33.252							φ30,700								\$33,252					\$66,5
	8804 Replace split System Du		15	0	7	2	EA	\$6,403.00		ψ00,202							\$12,806								ψ00,202					\$12,8
	8794 Replace fan coil with co	-	15	0	7	64	EA	\$1,477.00									\$94,528													\$94,5
	8787 Circulation Pump 5 HP		20	16	1	04	EA	\$5,099.00						\$10,198			φ94, <u>5</u> 20													
	· · ·				4	2				¢4.000				\$10,196																\$10,7
	8807 Flanged Coil, Steam or H 8810 Capital Plan - Pneumatio		20	20	0	1	EA	\$1,827.61		\$1,828		¢407.070															¢407.070			\$1,8
	· ·		15	13	2	47000	SF		\$127,370			\$127,370	·						.								\$127,370			\$254,7
	· ·	ade water closet with 1.6 GPF unit	25	16	9	2	EA		\$1,025										\$1,025											\$1,0
	1535 Replace china wall hung		35	26	9	2	EA		\$1,281						0.400				\$1,281											\$1,2
	3786 Replace Domestic water		30	25	5	1		\$12,100.00						\$1	2,100									AO 155						\$12,
	8793 Replace water storage to		40	26	14	1	EA	\$3,480.00						* **										\$3,480					00	\$3,4
	3789 Replace Circulation pum		15	11	4	1	EA	\$2,845.00						\$2,845				• ·											\$2,845	
	8812 Replace Diesel Generate		25	17	8	1		\$57,633.40										\$57,633												\$57,
	8813 Replace elevator hydrau		25	20	5	1		\$14,417.00							4,417															\$14,
7.5 13	8816 Replace passenger cab	finishes	20	15	5	2	EA	\$1,456.00							2,912															\$2,
7.5 13	8814 Replace elevator hydrau	lic system, 2,500 lb capacity	20	15	5	1	EA	\$12,870.00	\$12,870					\$1	2,870															\$12,8
7.6 13	8819 Install LED Exit light Ret	rofit Kit	15	14	1	18	EA	\$68.59	\$1,235		\$1,235															\$1,235				\$2,

	Con	ent Reserves Report nmons																											EMG
Report Section	ID	Cost Description	Lifespan (EUL)	Observed Age (EAge)	Remaining Life (RUL)	Quantity	Unit	Unit Cost Subtotal	2009 20	10 2	2011	2012	2013	2014	2015	2016	2017	2018	2019	2020	2021	2022	2023	2024	2025	2026	2027	2028	Deficiency Repair Estimate
8.1	13777	7 Replace Vinyl tile	18	12	6	570	SY	\$65.00 \$37,050							\$37,050														\$37,05
8.1	13778	B Install ceramic tile in bathroom	25	19	6	64	EA	\$509.00 \$32,576							\$32,576														\$32,57
8.1	13779	9 Replace carpet - residential grade	8	4	4	2844	EA	\$26.26 \$74,683					\$74,683								\$74,683								\$149,36
8.2	13823	3 Refrigerator	15	14	1	32	EA	\$350.00 \$11,200	\$11	,200															\$11,200				\$22,40
8.2	13828	3 Range	20	10	10	64	EA	\$468.00 \$29,952											\$29,952										\$29,95
8.2	13826	6 Refrigerator	15	7	8	32	EA	\$350.00 \$11,200									\$11,200												\$11,20
8.2	13833	3 Residential kitchen cabinets wall and base	25	8	17	640	LF Front	\$371.98 \$238,067																		\$238,067			\$238,06
8.4	13834	4 Replace Resdiential Grade water closet with 1.6 GPF unit	25	24	1	16	EA	\$220.00 \$3,520	\$3	,520																			\$3,52
8.4	13835	5 Install low flow sink aerator	12	11	1	64	EA	\$15.00 \$960	5	6960												\$960							\$1,92
8.4	13837	7 Install low flow shower head	10	9	1	64	EA	\$40.00 \$2,560	\$2	,560										\$2,560									\$5,12
8.4	13840	0 Replace vanity cabinet, counter and sink	20	12	8	54	EA	\$808.25 \$43,646									\$43,646												\$43,64
Totals,	Jnesca	alated						\$	58,694 \$136	,083 \$1	87,799	\$14,784	\$87,726	\$42,299	\$106,562	\$155,269	\$198,135	\$9,506	\$86,753	\$118,513	\$115,255 \$	18,325	53,480	\$91,600	\$27,930	\$370,149	\$62,45	\$2,845	\$1,894,16
Locatio	Facto	or (1.00)							\$0	\$0	\$0	\$0	\$0	\$0	\$0	\$0) \$0	\$0	\$0	\$0	\$0	\$0	\$0	\$0	\$0	\$0	\$(\$0	\$
Totals,	Scala	ted (3.0%, compounded annually)						\$	58,694 \$140	,165 \$1	99,236	\$16,155	\$98,737	\$49,036	\$127,240	\$190,961	\$250,992	\$12,403	\$116,589	\$164,050	\$164,326 \$	26,911	5,264	\$142,710	\$44,819	\$611,800	\$106,32	\$4,989	\$2,531,40

— А S S E S S M E N T —

90144.09R-011.052

TABLE OF CONTENTS

	rtification	
1.	Executive Summary	3
	1.1. Summary of Findings	
	1.2. Follow Up Recommendations	
	1.3. Opinions of Probable Cost	4
	1.4. Methodology	4
2.	Purpose and Scope	6
	2.1. Purpose	6
	2.2. Deviations from Guide (ASTM E2018-01)	7
	2.3. Additional Scope Considerations	7
	2.4. Property's Remaining Useful Life Estimate	
	2.5. Personnel Interviewed	
	2.6. Documentation Reviewed	8
	2.7. Pre-Survey Questionnaire	
	2.8. Weather Conditions	
3.	Code Information and Accessibility	10
	3.1. Code Information, Flood Zone and Seismic Zone	
	3.2. ADA and Section 504 Accessibility	10
	3.3. Mold	
4.	Existing Building Evaluation	13
	4.1. Apartment Unit Types	13
	4.2. Apartment Units Observed	13
5.	Site Improvements	15
	5.1. Utilities	15
	5.2. Parking, Paving, and Sidewalks	15
	5.3. Drainage Systems and Erosion Control	
	5.4. Topography and Landscaping	16
	5.5. General Site Improvements	17
6.	Building Architectural and Structural Systems	18
	6.1. Foundations	18
	6.2. Superstructure	
	6.3. Roofing	19
	6.4. Exterior Walls	20
	6.5. Exterior and Interior Stairs	
	6.6. Windows and Doors	21
	6.7. Patio, Terrace, and Balcony	
	6.8. Common Areas, Entrances, and Corridors	22
7.	Building Mechanical and Electrical Systems	23
	7.1. Building Heating, Ventilating, and Air-conditioning (HVAC)	23
	7.2. Building Plumbing	24
	7.3. Building Gas Distribution	
	7.4. Building Electrical	
	7.5. Elevators and Conveying Systems	26
	7.6. Fire Protection Systems	27



90144.09R-011.052

8.	Dwelling Units	
-	8.1. Interior Finishes	
	8.2. Appliances	
	8.3. HVAC	
	8.4. Plumbing	
	8.5. Electrical	
	8.6. Furniture, Fixtures and Equipment (FF&E)	
9.	Other Structures	
10.	Appendices	



- ASSESSMENT

CERTIFICATION

EMG has completed a Physical Needs Assessment (PNA) of the subject property, Baker Commons, located at 106 Packard Street in Ann Arbor, Michigan 48104.

The PNA was performed at the Housing Authority's request using methods and procedures consistent with good commercial and customary practice conforming to ASTM E2018-01, *Standard Guide for Property Condition Assessments: Baseline Property Condition Assessment Process.* Within this Physical Needs Assessment Report, EMG's follows the ASTM guide's definition of User, that is, the party that retains EMG for the preparation of a baseline PNA of the subject property. A User may include, without limitation, a purchaser, potential tenant, owner, existing or potential mortgagee, lender, or property manager of the subject property.

This report is exclusively for the use and benefit of the Ann Arbor Housing Commission. The purpose for which this report shall be used shall be limited to the use as stated in the contract between the Housing Authority and EMG.

This report is not for the use or benefit of, nor may any other person or entity rely upon it, without the advance written consent of EMG.

The opinions EMG expresses in this report were formed utilizing the degree of skill and care ordinarily exercised by any prudent architect or engineer in the same community under similar circumstances. EMG assumes no responsibility or liability for the accuracy of information contained within this report that has been obtained from Housing Authority or Housing Authority's representatives, from other interested parties, or from the public domain. The conclusions presented represent EMG's professional judgment based on information obtained during the course of this assignment. EMG's evaluations, analyses, and opinions are not representations regarding operations, conditions, and test data provided by the Housing Authority or the Housing Authority's representative has been assumed to be correct and complete. The conclusions presented within this report are based on the data provided, observations made, and conditions that existed specifically on the date of the assessment.

EMG certifies that EMG has no undisclosed interest in the subject property, that EMG's relationship with the Housing Authority is at arms-length, and that EMG's employment and compensation are not contingent upon the findings or estimated costs to remedy any noted deficiencies due to deferred maintenance and/or any noted component or system replacements.

EMG's PNA cannot wholly eliminate the uncertainty regarding the presence of physical deficiencies and/or the performance of a subject property's building systems. Preparation of a PNA in accordance with ASTM E2018-01 is intended to reduce, but not eliminate, the uncertainty regarding the potential for component or system failure and to reduce the potential that such component or system failure may not be initially observed. This PNA was prepared recognizing the inherent subjective nature of EMG's opinions as to such issues as workmanship, quality of original installation, and estimating the remaining useful life of any given component or system. It should be understood that EMG's suggested remedy may be determined under time constraints or may be formed without the aid of engineering calculations, testing, exploratory probing, the removal of materials, or design. Furthermore, there may be other alternate or more appropriate schemes or methods to remedy the noted physical deficiencies. EMG's opinions are generally formed without detailed knowledge from individuals familiar with the performance of noted components or systems.



— А S S E S S M E N T —

90144.09R-011.052

Any questions regarding this report should be directed to Edward Beeghly at <u>ebeeghly@emgcorp.com</u> or at 800.733.0660, x7607.

Prepared by:

Kevin Lantry, Field Observer

ill Erica Onlor

Reviewed by:

Jill Orlov, Technical Report Reviewer, for Edward Beeghly PNA Reviewer Program Manager ebeeghly@emgcorp.com



– ASSESSMENT

1. EXECUTIVE SUMMARY

1.1. SUMMARY OF FINDINGS

The Ann Arbor Housing Commission contracted with EMG to conduct a Physical Needs Assessment (PNA) of the subject property, Baker Commons, located at 106 Packard Street in Ann Arbor, Michigan.

The PNA was performed on June 25, 2009.

The multi-family property has one, 5-story apartment building containing 64 apartment units. The site area is approximately 0.66 acres. Construction of the property was completed in 1980.

On-site amenities include a resident lounge, a community room, a common patio and one laundry room.

Generally, the property appears to have been constructed within industry standards in force at the time of construction, to have been well maintained during recent years, and is in good overall condition.

According to property management personnel, the property has had a limited capital improvement expenditure program over the past three years, primarily consisting of roof repairs and parking lot sealing. Supporting documentation was not provided but some of the work is evident. Planned improvements include replacement of the fire alarm panel and secure entry system.

There are a number of Priority Deficiency Costs that are required during the evaluation period. These needs are identified in the various sections of this report and are summarized in the attached cost tables. A *Project Summary* table is provided as part of the Executive Summary.

A portion of the property is under construction. Elements of the construction not complete include structural repairs to the roof trusses above unit 506. This PNA assumes that all remaining work will be completed to the satisfaction of the Owner and municipal authorities and assumes that an occupancy permit will be issued. This PNA is not intended to be used for construction inspection or observation purposes, and no opinion as to the quality of workmanship or the state of completion should be implied.

1.2. FOLLOW UP RECOMMENDATIONS

The following follow up study is recommended:

The Fair Housing Amendments Act (FHA) of 1988 amended Title VIII of the Civil Rights Act of 1968 to aid in the prohibitions against discrimination in housing on the basis of disability and familial status. The Fair Housing Act also made it unlawful to design and construct certain "covered multi-family dwellings" for first occupancy after March 13, 1991, in a manner that makes them inaccessible to persons with disabilities. Based on the date of construction, 1980, Baker Commons is only required to make a reasonable accommodation to comply with the FHA requirements. The resident units at the facility do not appear to be in compliance with the FHA guidelines. The number of accessible units does not meet the FHA guideline of 100% for a high rise building. It is recommended that an optional full-scope accessibility study be performed at the property to ensure that the required resident units are fully compliant. A full accessibility study will include observations, measurements, and recommendations for compliance. The estimated cost of the study is included in the Replacements Reserves Cost Estimate as a Priority 1 item.



– Аѕѕеѕѕмент –

90144.09R-011.052

1.3. OPINIONS OF PROBABLE COST

The estimates for the repair, replacement and modernizations are noted within this PNA are attached to the front of this report, following the cover page.

These estimates are based on invoice or bid documents provided either by the Owner/facility and construction costs developed by construction resources such as *R.S. Means* and *Marshall and Swift*, EMG's experience with past costs for similar properties, city cost indexes, and assumptions regarding future economic conditions.

1.4. METHODOLOGY

Based upon-site observations, research, and judgment, along with referencing Expected Useful Life (EUL) tables from various industry sources, EMG opines as to when a system or component will most probably necessitate replacement. Accurate historical replacement records, if provided, are typically the best source of information. Exposure to the elements, initial quality and installation, extent of use, the quality and amount of preventive maintenance exercised, etc., are all factors that impact the effective age of a system or component. As a result, a system or component may have an effective age that is greater or less than its actual chronological age. The Remaining Useful Life (RUL) of a component or system equals the EUL less its effective age. Projections of Remaining Useful Life (RUL) are based on continued use of the Property similar to the reported past use. Significant changes in tenants and/or usage may affect the service life of some systems or components.

The evaluation period identified in this report is defined as 20 years.

The physical condition of building component to be repaired is typically defined as being in one of five categories: Priority One through Five. For the purposes of this report, the following definitions are used:

- **Priority One** = These items are to be addressed as Immediate. Items in this category require immediate action and include corrective measures to:
 - 1. Correct life safety and/or code hazards
 - 2. Replace items that have reached or exceeded their useful service life
 - 3. ADA/UFAS deficiencies
- **Priority Two** = These items are to be addressed within the next 1-2 years. Items in this category require corrective measures to:
 - 1. Return a facility to normal operation
 - 2. Stop accelerated deterioration
 - 3. Replace items that have reached or exceeded their useful service life
- **Priority Three** = These items are to be addressed within the next 3-5 years. Items in this category, if not corrected expeditiously, will become critical in the next several years. Items in this category include corrective measures to:
 - 1. Stop intermittent interruptions
 - 2. Correct rapid deterioration
 - 3. Correct functionality and/or aesthetic issues that are not critical
 - 4. Correct potential safety hazards
- **Priority Four** = These items are to be addressed within the next 6-10 years. Items in this category include conditions requiring appropriate attention to preclude predictable deterioration or potential downtime and the associated damage or higher costs if deferred further.



———— A s s e s	90144.09R-011.05
Priority Five =	These items are to be addressed within 11-20 years. Items in this category represent a sensible improvement to the existing conditions. These are not required for the most basic function of the facility; however, Priority 5 projects will improve overall usability and/or reduce long-term maintenance costs.



- ASSESSMENT -

2. PURPOSE AND SCOPE

2.1. PURPOSE

The purpose of this report is to assist the Ann Arbor Housing Commission in evaluating the physical aspects of this property and how its condition may affect the Housing Authority's financial decisions over time. For this PNA, representative samples of the major independent building components were observed and their physical conditions were evaluated in accordance with ASTM E2018-01. These components include the site and building exteriors and representative interior areas. The estimated cost for repairs and/or capital items is included in the enclosed cost tables. All findings relating to these opinions of probable costs are included in the relevant narrative sections of this Report.

The property management staff and code enforcement agencies were interviewed for specific information relating to the physical property, code compliance, available maintenance procedures, available drawings, and other documentation.

The physical condition of building systems and related components is typically defined as being in one of three conditions: Good, Fair, or Poor. For the purposes of this Report, the following definitions are used:

- Good = Satisfactory as-is. Requires only routine maintenance during the evaluation period. Repair or replacement may be required due to a system's estimated useful life.
- Fair = Satisfactory as-is. Repair or replacement is required due to current physical condition and/or estimated remaining useful life.
- Poor = Immediate repair, replacement, or significant maintenance is required.

Each building system or component is further identified with the following references if costs or other actions are applicable:

- RM = Routine maintenance
- P1 = Priority One item
- P2 = Priority Two item
- P3 = Priority Three item
- P4 = Priority Four item
- P5 = Priority Five item



- ASSESSMENT

90144.09R-011.052

2.2. DEVIATIONS FROM GUIDE (ASTM E2018-01)

ASTM E2018-01 requires that any deviations from the Guide be so stated within the report. EMG's probable cost threshold limitation is reduced from the Guide's \$3,000 to \$1,000, thus allowing for a more comprehensive assessment on smaller scale properties. Therefore, EMG's opinions of probable costs that are individually less than a threshold amount of \$1,000 are typically omitted from this PNA. However, comments and estimated costs regarding identified deficiencies relating to life, safety or accessibility items are included regardless of this cost threshold.

In lieu of providing written record of communication forms, personnel interviewed from the facility and government agencies are identified in Section 2.5. Relevant information based on these interviews is included in Sections 2.5, 3.1, and other applicable report sections.

2.3. Additional Scope Considerations

Items required by ASTM E2018-01 are included within the Physical Needs Assessment (PNA). Additional "non-scope" considerations were addressed as part of EMG's PNA. These additional items are identified as follows:

- PNA may be performed by a Professional Engineer and/or Registered Architect
- PNA may be reviewed by a Professional Engineer and/or Registered Architect other than the Field Observer
- Property disclosure information is obtained from *EMG's Pre-Survey Questionnaire* (copy included in the Appendices)
- A limited visual assessment for ADA accessibility utilizing *EMG's Abbreviated Accessibility Checklist* (copy included in the Appendices)
- A limited visual assessment and review of the property for mold growth, conditions conducive to mold growth, and evidence of moisture in accessible areas of the property
- Provide a statement on the property's Remaining Useful Life
- Provide cross-reference indexing between cost tables and report text
- Provide *Project Summary* table
- Determination of Federal Emergency Management Agency (FEMA) Flood Plain Zone for single address
- Determination of geographic Uniform Building Code Seismic Zone

2.4. PROPERTY'S REMAINING USEFUL LIFE ESTIMATE

Subject to the qualifications stated in this paragraph and elsewhere in this report, the Remaining Useful Life (RUL) of the property is estimated to be not less than 35 years. The Remaining Useful Life estimate is an expression of a professional opinion and is not a guarantee or warranty, expressed or implied. This estimate is based upon the observed physical condition of the property at the time of EMG's visit and is subject to the possible effect of concealed conditions or the occurrence of extraordinary events such as natural disasters or other "acts of God" that may occur subsequent to the date of EMG's site visit.



The Remaining Useful Life for the property is further based on the assumption that: (a) the immediate repairs, short term repairs, and future repairs for which funds are recommended are completed in a timely and workman-like manner, and (b) a comprehensive program of preventive and remedial property maintenance is continuously implemented using an acceptable standard of care. The Remaining Useful Life estimate is made only with regard to the expected physical or structural integrity of the improvements on the property, and no opinion regarding economic or market conditions, the present or future appraised value of the property, or its present or future economic utility, is expressed by EMG.

2.5. PERSONNEL INTERVIEWED

The following personnel from the facility and government agencies were interviewed in the process of conducting the PNA:

Name and Title	Organization	Phone Number		
Ms. Beth Yaroch Property Manager	Ann Arbor Housing Commission	734.794.6720		
Mr. Dave Ehman Maintenance Technician	Ann Arbor Housing Commission	734.794.6720		
Mr. Jeff Ellis Inspection Supervisor	Ann Arbor Building Department	734.794.6267		
Mr. Doug Warsinkski Fire Inspector	Ann Arbor Fire Department	734.794.6961		

The PNA was performed with the assistance of Ms. Beth Yaroch, Property Manager, Ann Arbor Housing Commission, the on-site Point of Contact (POC), who was cooperative and provided information that appeared to be accurate based upon subsequent site observations. The on-site contact is very knowledgeable about the subject property and answered most questions posed during the interview process. The POC's management involvement at the property has been for the past two months.

2.6. DOCUMENTATION REVIEWED

Prior to the PNA, relevant documentation was requested that could aid in the knowledge of the subject property's physical improvements, extent and type of use, and/or assist in identifying material discrepancies between reported information and observed conditions. The review of submitted documents does not include comment on the accuracy of such documents or their preparation, methodology, or protocol. The following documents were provided for review while performing the PNA:

- Site plan
- Construction Plans by Herrmann and Holman, Inc, dated July 17, 1980
- Renovation Plans by Mitchell and Mount Architects, Inc, dated May 20, 1995
- Energy Audit by PHA Partners, LLC dated April 2004
- Structural Repair Plans by Structural Design, Inc, dated April 3, 2009

No other documents were available for review.



– **А** S S E S S M E N T —

2.7. PRE-SURVEY QUESTIONNAIRE

A Pre-Survey Questionnaire was sent to the client prior to the site visit. The questionnaire was completed by the maintenance and/or property management personnel. The questionnaire is included in Appendix E. Information obtained from the questionnaire has been used in preparation of this PNA.

2.8. WEATHER CONDITIONS

Weather conditions at the time of the site visit were clear, with temperatures in the 90s (°F) and light winds.



- ASSESSMENT -

3. CODE INFORMATION AND ACCESSIBILITY

3.1. CODE INFORMATION, FLOOD ZONE AND SEISMIC ZONE

According to Mr. Jeff Ellis of the Ann Arbor Building Department, there are no outstanding building code violations on file. The Building Department does not have an annual inspection program. They only inspect new construction, work that requires a building permit, and citizen complaints. A copy of the original Certificate of Occupancy was requested but was not available.

Based on a review of the zoning classification information at the Ann Arbor Planning Department, the property is located within a PD, *Planned Development*, zoning district and appears to be a conforming use.

According to Mr. Doug Warsinski of the Ann Arbor Fire Department, there are no outstanding building code violations on file. The fire department does not inspect the property on an annual basis.

According to the Flood Insurance Rate Map, published by the Federal Emergency Management Agency (FEMA) and dated 1992, the property is located in Zone X, defined as areas outside the 500-year flood plain with less than 0.2% annual probability of flooding. Annual Probability of Flooding of Less than one percent.

According to the 1997 Uniform Building Code Seismic Zone Map of the United States, the property is located in Seismic Zone 1, defined as an area of low probability of damaging ground motion.

3.2. ADA AND SECTION 504 ACCESSIBILITY

Generally, Title II of the Americans with Disabilities Act (ADA) and Section 504 of the Rehabilitation Act of 1973, 29 U.S.C. § 794, is applicable when housing is built or rented with the use of federal funds. Therefore, both public housing and Section 8 housing are covered under the HUD regulations implementing Section 504, 24 C.F.R. Part 8. A housing authority that administers a Section 8 program is a covered entity, although a private landlord that accepts tenants through the Section 8 program is not. 24 C.F.R. § 8.3 (definition of recipient).

Under the HUD regulations implementing Section 504, new multi-family housing (five or more dwelling units) designed or constructed after July 11, 1988 must be readily accessible to and usable to individuals with disabilities. This standard is met if a minimum of 5 percent of the total dwelling units, but not fewer than one unit, is accessible for individuals with mobility impairments. An additional 2 percent of the total units, but not fewer than one unit, must be accessible for persons with hearing or vision impairments. 24 C.F.R. § 8.22(b). It is possible for HUD to prescribe a higher number of accessible units if requested and upon demonstration of need. 24 C.F.R. § 8.22

If substantial alterations are made to a project that has more than 15 units, these same rules apply. A "substantial" alteration is one that costs more than 75 percent of the cost of replacing the entire facility. 24 C.F.R. § 8.23. Lesser alterations must be made accessible to the maximum extent feasible. If changes to single elements within a dwelling unit, when taken together, constitute an alteration to the unit, the entire unit must be made accessible. Once 5 percent of the units are accessible for individuals with mobility impairments, there is no further requirement unless HUD prescribes a higher number. 24 C.F.R. § 8.23.



– ASSESSMENT –

90144.09R-011.052

Structural changes are not required in existing facilities where other means exist for making the program or services accessible to individuals with disabilities. 24 C.F.R. § 8.24. As under Title II, moving a person to an available accessible unit is a viable alternative. A covered entity, however, is not required to make any changes that would fundamentally alter the nature of the program or result in undue administrative or financial burden. The cost of structural changes must be borne by the covered entity.

During the PNA, a limited visual observation for ADA accessibility compliance was conducted. The scope of the visual observation was limited to those areas set forth in EMG's Abbreviated Accessibility Checklist provided in Appendix D of this report. It is understood by the Ann Arbor Housing Commission that the limited observations described herein does not comprise a full ADA Compliance Survey, and that such a survey is beyond the scope of EMG's undertaking. Only a representative sample of areas was observed and, other than as shown on the Abbreviated Accessibility Checklist, actual measurements were not taken to verify compliance.

At a multi-family property, the areas considered as public accommodations are the access to the rental office and the parking provisions for the rental office.

Based on the date of construction, Baker Commons is not required to meet ADA requirements beyond the scope of a reasonable accommodation. The facility does not appear to be accessible with Title III of the Americans with Disabilities Act. The following items are recommendations of common area improvements for ADA compliance and may be completed at the discretion of the Housing Commission:

Parking

• Adequate number of designated parking stalls and signage for vans are not provided. This work was reportedly completed subsequent to the site assessment and the cost is not included.

Restrooms

•	Install audio/visual fire alarms in each common area restroom.	
	Estimated Cost: 2 @ \$250 each =	\$500

Common Area Kitchen

Modify cabinets to allow adequate clearance for wheelchair access

Estimated Cost: 1 @ \$600 each = \$600

A full ADA Compliance Survey may reveal additional aspects of the property that are not in compliance.

Corrections of these conditions should be addressed from a liability standpoint, but are not necessarily code violations. The Americans with Disabilities Act Accessibility Guidelines concern civil rights issues as they pertain to the disabled and are not a construction code, although many local jurisdictions have adopted the Guidelines as such. The cost to address the achievable items noted above is \$1,100 and is included as a lump sum in the Replacement Reserves Report.

The Fair Housing Amendments Act (FHA) of 1988 amended Title VIII of the Civil Rights Act of 1968 to aid in the prohibitions against discrimination in housing on the basis of disability and familial status. The Fair Housing Act also made it unlawful to design and construct certain "covered multi-family dwellings" for first occupancy after March 13, 1991, in a manner that makes them inaccessible to persons with disabilities. Based on the date of construction, 1980, Baker Commons is only required to make a reasonable accommodation to comply with the FHA requirements. Refer to Section 1.2 for details regarding an optional follow up study of FHA requirements.



– Аѕѕеѕѕмепт —

3.3. Mold

As part of the PNA, EMG completed a limited, visual assessment for the presence of visible mold growth, conditions conducive to mold growth, or evidence of moisture in readily accessible areas of the property. EMG interviewed property personnel concerning any known or suspected mold contamination, water infiltration, or mildew-like odor problems.

This assessment does not constitute a comprehensive mold survey of the property. The reported observations and conclusions are based solely on interviews with property personnel and conditions observed in readily accessible areas of the property at the time of the assessment. Sampling was not conducted as part of the assessment.

No suspect mold was observed, but moisture was observed in the following area:

- Damage due to moisture infiltration was observed in unit 506. The area affected by the moisture was approximately 25 square feet in size. The source of the moisture has been addressed. Repairs to the structural system and to the unit interior were scheduled to begin subsequent to the assessment.
- Condensation and minor moisture damage were observed at the windows in many of the apartment units. Many of the windows are reported to have failed thermal seals. Costs for repairs/replacements are included in section 6.6.



– Аѕѕеѕѕмент —

4. EXISTING BUILDING EVALUATION

4.1. APARTMENT UNIT TYPES

The following table identifies the reported apartment types and apartment mix.

	Apartment Unit Types and Mix										
QuantityTypeFloor Area											
64	1 Bedroom/1 Bathroom	476 SF									
Th	ere are currently two vacant units.										
Th	There is currently one down unit.										
64 TOTAL											

4.2. APARTMENT UNITS OBSERVED

Over 15 percent of the apartment units were observed in order to establish a representative sample and to gain a clear understanding of the property's overall condition. Other areas accessed included the exterior of the property, a representative sample of the roofs, and the interior common areas. The following apartments were observed.

	Apartment Units	Observed						
Unit/Floor	Туре	Comments						
108/1 st	1 Bedroom/1 Bathroom	Vacant. Good condition.						
207/2 nd	1 Bedroom/1 Bathroom	Vacant. Fair condition. No refrigerator.						
506/5 th	1 Bedroom/1 Bathroom	Down Unit. Poor condition. Ceiling, floor, and wall damage. Being repaired.						
507/5 th	1 Bedroom/1 Bathroom	Occupied. Good condition.						
505/5 th	1 Bedroom/1 Bathroom	Occupied. Good to fair condition. Carpet stains, drywall damage.						
405/4 th	1 Bedroom/1 Bathroom	Occupied. Good to fair condition. Drywall damage.						
407/4 th	1 Bedroom/1 Bathroom	Occupied. Good to fair condition. Carpet stains.						
305/3 rd	1 Bedroom/1 Bathroom	Occupied. Good to fair condition. Carpet stains.						
307/3 rd	1 Bedroom/1 Bathroom	Occupied. Good to fair condition. Carpet stains, drywall damage.						
205/2 nd	1 Bedroom/1 Bathroom	Occupied. Good condition.						



— Assessment —

	Apartment Units Observed										
Unit/Floor	Туре	Comments									
203/2 nd	1 Bedroom/1 Bathroom	Occupied. Good to fair condition. Carpet stains, drywall damage.									
113/1 st	1 Bedroom/1 Bathroom	Occupied. Good condition.									

All areas of the property were available for observation during the site visit.

A "down unit" is a term used to describe a non-rentable apartment unit due to poor conditions such as fire damage, water damage, missing appliances, damaged floor, wall or ceiling surfaces, or other significant deficiencies. According to the POC, there is one down unit at the property. The down unit was observed during the site visit.



– Аѕѕеѕѕмент —

5. SITE IMPROVEMENTS

5.1. UTILITIES

The following table identifies the utility suppliers and the condition and adequacy of the services.

	Site Utilities										
Utility	Supplier	Condition and Adequacy									
Sanitary Sewer	City of Ann Arbor	Good									
Storm Sewer	City of Ann Arbor	Good									
Domestic Water	City of Ann Arbor	Good									
Electric Service	DTE Energy	Good									
Natural Gas Service	DTE Energy	Good									

Observations/Comments:

- The utilities provided appear to be adequate for the property. There are no unique, on-site utility systems such as emergency electrical generators, septic systems, water or waste water treatment plants, or propane gas tanks.
- See Section 7.4 for descriptions and comments regarding the emergency electrical generator.

5.2. PARKING, PAVING, AND SIDEWALKS

Item	Description	Action	Condition
Parking and Paving	Surface lot 29 total parking stalls, including handicapped- accessible stalls Two handicapped-accessible parking stalls of which none are van-accessible Asphalt pavement.		Fair
Sidewalks, Curbs and Gutters	Concrete	P5	Good
Site Access	One driveway into site from adjacent Packard Street	RM	Good



— АSSESSMENT —

90144.09R-011.052

Observations/Comments:

- The asphalt pavement is in fair condition. There are isolated areas of failure and deterioration, such as alligator cracking and localized depressions in the main drive aisle. All of the paving must be overlaid with new asphalt paving in order to maintain the integrity of the overall pavement system. The estimated cost of this work is included in the Replacement Reserves Report.
- In addition to the pavement repairs noted above, pothole patching, crack sealing, seal coating, and restriping of the asphalt pavement will be required during the assessment period to maximize the pavement life. The estimated cost of this work is included in the Replacement Reserves Report.
- The concrete sidewalks and curbs are in good condition. Based on the estimated remaining useful life, the curbs and sidewalks will require sectional replacements during the assessment period. The estimated cost of this work is included in the Replacement Reserves Report.

5.3. DRAINAGE SYSTEMS AND EROSION CONTROL

Item	Description	Action	Condition
0,	Surface flow to catch basins with underground piping to municipal system	RM	Good

Observations/Comments:

- There is no evidence of storm water runoff from adjacent properties. The storm water system appears to provide adequate runoff capacity. There is no evidence of major ponding or erosion.
- No repair costs are recommended. Routine maintenance is recommended during the assessment period.

5.4. TOPOGRAPHY AND LANDSCAPING

Item	Description		Condition
Topography	Moderate slopes along west property line.	RM	Good
Landscaping	Trees, grass, flowerbeds	RM	Good
Irrigation	By hand watering only	RM	Good
Adjacent Properties	Commercial, residential	NA	NA
Retaining Walls	Concrete masonry unit wall along west property line	RM	Good

Observations/Comments:

• No repair costs are recommended. Routine maintenance is recommended during the assessment period.



– Аѕѕеѕѕмепт —

90144.09R-011.052

Item	Description	Action	Condition
Signage	Wood sign at property entrance	P2	Fair
Site Lighting	Pole-mounted fixtures	P4	Good
Building Lighting	Wall-mounted fixtures	P4	Good
Fencing	Not applicable	NA	NA
Dumpsters	Trash compactor in basement	P4	Good

5.5. GENERAL SITE IMPROVEMENTS

- The property identification sign is in fair condition. The property signs require replacement during the assessment period, due their age and condition. The estimated cost of this work is included in the Replacement Reserves Report.
- The exterior pole-mounted lights are in good condition. Based on the estimated Remaining Useful Life (RUL) and condition, the poles and light fixtures will require replacement during the assessment period. The estimated cost of this work is included in the Replacement Reserves Report.
- The exterior wall-mounted light fixtures are in good condition. Based on the estimated Remaining Useful Life (RUL) and condition, the light fixtures will require replacement during the assessment period. The estimated cost of this work is included in the Replacement Reserves Report.
- The trash compactor is owned and maintained by the property owner and was in poor condition at the time of the assessment. According to management personnel, the trash compactor was replaced subsequent to the site assessment and is now in good condition. Based on the estimated Remaining Useful Life (RUL), the new trash compactor will require replacement during the assessment period. The estimated cost of this work is included in the Replacement Reserves Report.



— А S S E S S M E N T —

6. BUILDING ARCHITECTURAL AND STRUCTURAL SYSTEMS

6.1. FOUNDATIONS

Item	Description		Condition
Floor	Concrete slab	RM	Good
Footings	Concrete perimeter footings	RM	Good
Basements and Crawl Spaces	Basement with perimeter concrete retaining and bearing walls.	RM	Good

Observations/Comments:

- The foundations and footings cannot be directly observed. There is no evidence of movement that would indicate excessive settlement.
- No repair costs are recommended. Routine maintenance is recommended during the assessment period.

6.2. SUPERSTRUCTURE

Item Description		Action	Condition
Walls	Concrete masonry unit (CMU) bearing walls	RM	Good
Floors	Pre-cast concrete floor slabs	RM	Good
Roofs	Wood rafters and joists, Plywood sheathing	RM	Good to fair

- The superstructure is exposed in some locations, allowing for limited observation. Structural damage was reported at the roof trusses above unit 506. The damage has been identified and structural plans have been made to complete repairs. The plans for the repairs are included in Appendix C. The POC reported that the repairs have been scheduled and that the down unit will be repaired after the structural repairs are complete. The cost of the structural repairs is not included in the cost tables.
- No repair costs are recommended. Routine maintenance is recommended during the assessment period.



– Аѕѕеѕѕмепт —

90144.09R-011.052

6.3. ROOFING

Item	Description	Action	Condition
Туре	Gabled with flat sections along center of building		
	Gabled - Asphalt shingles		
Finish	Flat - Finished with single-ply, elastomeric membrane	P5	Good
Maintenance	Maintained by in-house staff		
Age	The roof finishes are approximately ten years old.		
Warranties	Information regarding roof warranties or bonds was not available.		
	Gabled - Gutters and downspouts	DE	Good
Drainage	Flat - Internal drains	P5	
Flashing	Sheet metal	RM	Good
Insulation	Gabled Attic - Fiberglass batts	DAA	Good
Insulation	Flat Roof – Rigid Insulation	RM	
Parapet and Copings	Parapets with sheet metal copings	RM	Good
Soffits, Eaves, and Fascias	Exposed soffits and metal-paneled fascias	RM	Good
Skylights	Not applicable	NA	NA
Attics	Wood trusses with plywood sheathing	RM	Good to fair
Ventilation	Soffit vents, Sheet metal roof vents	RM	Good
Other	Not applicable	NA	NA

- The property does not have a dedicated roof repair and maintenance contractor. On-site personnel maintain the roofs or a contractor is retained when required.
- The roof finishes are approximately ten years old. Information regarding roof warranties or bonds were requested but are not available.
- Prior roof leaks were reported above unit 506. The roof leaks have reportedly been repaired. Refer to section 6.2 for information regarding structural repairs in the area.
- Based on the estimated Remaining Useful Life (RUL) and condition, replacement of the asphalt shingles at the pitched roof sections is anticipated during the assessment period. The estimated cost of this work is included in the Replacement Reserves Report.
- Based on the estimated Remaining Useful Life (RUL) and condition, replacement of the roof membrane at the flat roof section is anticipated during the assessment period. The estimated cost of this work is included in the Replacement Reserves Report.
- There is no evidence of roof deck or insulation deterioration. The roof substrate and insulation should be inspected during any future roof repair or replacement work.
- There is no evidence of fire retardant treated plywood (FRT).



— АSSESSMENT —

- The roof flashings are in good to fair condition. Based on the estimated Remaining Useful Life (RUL), the roof flashings will require replacement during the evaluation period. The work can be performed in conjunction with the membrane replacements noted above.
- The parapet walls and copings are in good to fair condition and will require routine maintenance during the assessment period.
- Roof drainage appears to be adequate. Based on the estimated Remaining Useful Life (RUL) and condition, replacement of the gutters and downspouts at the pitched roof sections is anticipated during the assessment period. The estimated cost of this work is included in the Replacement Reserves Report.
- Clearing and minor repair of drain system components should be performed regularly as part of the property management's routine maintenance program.
- The roof vents are in good condition and will require routine maintenance during the assessment period.

Item	Description	Action	Condition
Typical Finishes and Cladding	Brick veneer	P4	Good
Other finishes	Not applicable	NA	NA
Sealants	Caulking and sealants at joints, finish transitions, and at wall openings.	P5	Good

6.4. EXTERIOR WALLS

Observations/Comments:

- The exterior walls are in good condition. Based on the estimated Remaining Useful Life (RUL), tuck pointing of the brick veneer will be required during the evaluation period. The estimated cost of this work is included in the Replacement Reserves Report.
- The sealant is flexible, smooth, and in good condition. Based on the estimated Remaining Useful Life (RUL), the sealant will require replacement during the assessment period. The estimated cost of this work is included in the Replacement Reserves Report.

6.5. EXTERIOR AND INTERIOR STAIRS

Item	Description	Action	Condition
Exterior Stairs	Not applicable	NA	NA
Interior Stairs	Steel-framed stairs with concrete-filled steel pan treads	RM	Good

Observations/Comments:

• No repair costs are recommended. Routine maintenance is recommended during the assessment period.



— Аѕѕеѕѕмент —

90144.09R-011.052

Item	Description	Action	Condition
Windows	Aluminum-framed units with fixed panes of glazing at common areas		Good
	Aluminum -framed, sliding units with exterior screens at apartment units		Fair
Doors	Aluminum storefront entrance doors Hollow metal service doors in metal frames		Good
Door Hardware	Lever handles	RM	Good
Overhead Doors	Metal roll-up door at lower level service entrance from Main Street		Good

6.6. WINDOWS AND DOORS

Observations/Comments:

- The windows are in fair condition. There is significant evidence of condensation between the window panes in the apartment units, indicating failed thermal seals. According to the reviewed renovation plans, the windows are original, but the glazing was replaced in 1995. Based on the observed condition and estimated Remaining Useful Life (RUL), the windows will require replacement during the assessment period. The estimated cost of this work is included in the Replacement Reserves Report.
- The common area windows appear to be in good condition. Based on the estimated Remaining Useful Life (RUL), the exterior doors will require replacement during the assessment period. The estimated cost of this work is included in the Replacement Reserves Report.
- The exterior entry doors are in good condition. Based on the estimated Remaining Useful Life (RUL), the exterior doors will require replacement during the assessment period. The estimated cost of this work is included in the Replacement Reserves Report.
- The overhead door is in good condition. Based on the estimated Remaining Useful Life (RUL) the overhead door will require replacement during the assessment period. The estimated cost of this work is included in the Replacement Reserves Report.

Item	Description		Condition
Patios	Not applicable	NA	NA
Balconies	Common area balcony above main entrance Deck finished with concrete pavers	P5	Good
	Metal guardrail		

6.7. PATIO, TERRACE, AND BALCONY

Observations/Comments:

• The balcony deck is in good condition. There are no significant signs of movement, settlement, or cracking.



• The balcony guardrail is in good condition. Based on the estimated Remaining Useful Life (RUL), the guardrail will require replacement during the assessment period. The estimated cost of this work is included in the Replacement Reserves Report.

6.8. COMMON AREAS, ENTRANCES, AND CORRIDORS

The following table identifies the interior common areas and generally describes the finishes in each common area.

The following table generally describes the interior finishes

Description							
Renovations/FF&E	The interior finisher last five years.	The interior finishes in the common areas have not been renovated within the last five years.					
	The carpet in the o	office areas was rep	laced in 2008.				
Area	Floor	Walls	Ceilings	Action	Condition		
Main Lobby	Carpet	Painted drywall Exposed brick	Suspended T-bar with tiles	P3, P4	Good		
Elevator lobbies	Carpet	Painted drywall	Painted drywall	P3	Good		
Community Room	Carpet	Painted drywall	Suspended T-bar with tiles	P3, P4	Good		
Common Area Kitchen	Vinyl tile	Painted drywall	Painted drywall	P4	Good		
Corridors	Carpet	Painted drywall	Painted drywall	P3, P4	Good to fair		
Common Area Restrooms	Ceramic tile	Ceramic tile	Painted drywall	P4	Good		
Management Offices	Carpet	Painted drywall	Painted drywall	P4	Good		

- The interior finishes are in good to fair condition. Based on the estimated Remaining Useful Life (RUL), common area carpet replacement is anticipated over the assessment period. The cost of this work is included in the Replacement Reserves Report. Office area carpet replacement is included in the Replacement Reserves Report.
- The vinyl tile in the common area kitchen will require replacement during the assessment period. The cost of this work is relatively insignificant and the work can be completed as part of routine maintenance at the property.
- The common area restroom finishes appear to be in good condition. Based on the estimated Remaining Useful Life (RUL) and their condition, the common area restrooms will require renovation, including replacement of finishes and accessories. The estimated cost of this work is included in the Replacement Reserves Report.
- Interior painting and wall finish replacement is also anticipated over the assessment period. The cost of this work is also included in the Replacement Reserves Report.
- Based on the estimated Remaining Useful Life (RUL), ceiling tile replacement is anticipated over the assessment period. The cost of this work is included in the Replacement Reserves Report.



7. BUILDING MECHANICAL AND ELECTRICAL SYSTEMS

7.1. Building Heating, Ventilating, and Air-conditioning (HVAC)

Item	Description	Action	Condition
Maintenance	Maintained by outside contractor		
Age and Type	The HVAC equipment appears to vary in age. HVAC equipment is reportedly replaced on an "as needed" basis.		
Heating and Air-	Central system with boilers and air-cooled chiller	P4, P5	Good
conditioning	Fan coil units in each apartment unit	P4	Good
Refrigerant	R-22		
	2 Burnham Boilers, each with a rated input capacity of 462 MBH		
Quantity/Capacity	1 Raypack boiler, with a rated input capacity of 333 MBH		
	1 Trane Air-cooled Chiller with a cooling capacity of 70 tons		
	64 Apartment fan coil units		
Distribution	Two-pipe distribution systems to fan coil units	P3	Good
Distribution	Circulating pumps	P3	Good
Controls	Local thermostats	P 2	Fair
Controls	Pneumatic control system	FZ	Fall
Ducts	Concealed ducts above ceilings for ventilation system	RM	Good
Supplemental systems	12 electric split-system heat pumps with pad- mounted condensing units, which range in size from two to three tons for corridors and community room	P4	Good
	Heating coil for supplemental heat in basement	P1	Poor
	Make-up air unit for fresh air in common areas	P1	Poor
Ventilation	Individual exhaust fans for apartment kitchens and bathrooms. Ducted to roof vents.	RM	Good

Observations/Comments:

• The HVAC systems are maintained by an outside contractor. Records of the installation, maintenance, upgrades, and replacement of the HVAC equipment at the property have been maintained since the property was first occupied.



- The HVAC equipment varies in age. HVAC equipment is reportedly replaced on an "as needed" basis.
- The boilers appear to be in good condition. Based on the estimated Remaining Useful Life (RUL), the boilers will require replacement during the assessment period. The Energy Audit recommends replacement of the boilers with high-efficiency models at the end of their useful lives. The estimated cost of this work is included in the Replacement Reserves Report.
- The air-cooled chiller appears to be in good condition. The chilled water capacity appears to be adequate. Based on the estimated Remaining Useful Life (RUL), the chiller will require replacement during the assessment period. The estimated cost of this work is included in the Replacement Reserves Report.
- The heating and chilled water distribution system appears to be in good condition. Based on the estimated Remaining Useful Life (RUL), pump and piping replacements will be required during the assessment period. A cost allowance to replace pumps, piping, or other components is included in the Replacement Reserves Report.
- The fan coil units appear to be in good condition. Based on the estimated Remaining Useful Life (RUL), the fan coils will require replacement during the assessment period. The estimated cost of this work is included in the Replacement Reserves Report.
- The split system heat pumps appear to be in good condition. Based on the estimated Remaining Useful Life (RUL), the heat pumps will require replacement during the assessment period. The Energy Audit recommends replacement with High Efficiency (16 + SEER) units. The estimated cost of this work is included in the Replacement Reserves Report.
- The supplemental heating coil in the basement appears to be in poor condition. The unit was leaking at the time of the assessment. This appears to be due to excessive condensation. It is recommended that the leaking unit be repaired. The estimated cost of this work is included in the Replacement Reserves Report.
- The pneumatic control system appears to be original and in fair condition. Based on the estimated Remaining Useful Life (RUL), replacement of the control system is anticipated during the assessment period. The energy audit recommends replacement with an advanced EMS system after the appropriate engineering study. The estimated cost of this work is included in the Replacement Reserves Report.
- The make-up air unit appears to be in poor condition. Tools were observed in the unit, likely indicating that it is not currently functioning. The make-up air unit is integral in providing proper ventilation to the building. Based on the age and condition of the unit, complete replacement is recommended. The estimated cost of this work is included in the Replacement Reserves Report.
- The apartment unit ventilation equipment appears to be in good condition and will require routine maintenance during the assessment period.

Item	Description	Action	Condition
Water Meter	Meter in basement mechanical room	RM	Good
Domestic Water Supply	Copper pipe	RM	Good
Domestic Waste and Ventilation	Cast iron pipe	RM	Good
Domestic Hot Water	Central gas-fired boiler with rated input capacity of 925 MBH 200-gallon storage tank Two circulating pumps, rated at 0.5 HP each	P3, P5	Good

7.2. BUILDING PLUMBING

PHYSICAL NEEDS

EMG

— А S S E S S M E N T —

90144.09R-011.052

Item	Description	Action	Condition
Common Area Restroom Fixtures	Commercial grade bath fixtures and accessories	P4	Good

Observations/Comments:

- The plumbing systems appear to be well maintained and in good condition. The water pressure appears to be adequate. The plumbing systems will require routine maintenance during the assessment period.
- There is no evidence that the property uses polybutylene piping for the domestic water distribution system.
- The pressure and quantity of hot water appear to be adequate.
- The domestic water boiler appears to be in good condition. Based on the estimated Remaining Useful Life (RUL), the boiler will require replacement during the assessment period. The Energy Audit recommends replacement of the boiler with a high-efficiency model at the end of its useful life. The estimated cost of this work is included in the Replacement Reserves Report.
- The hot water storage tank appears to be in good condition. Based on the estimated Remaining Useful Life (RUL), the storage tank will require replacement during the assessment period. The estimated cost of this work is included in the Replacement Reserves Report.
- The domestic hot water circulating pumps appear to be in good condition. Based on the estimated Remaining Useful Life (RUL), the circulating pumps will require replacement during the assessment period. The estimated cost of this work is included in the Replacement Reserves Report.
- The common area restroom accessories and fixtures appear to be in good condition. Based on the estimated Remaining Useful Life (RUL) and their condition, the common area restrooms will require renovation, including replacement of fixtures. The estimated cost of this work is included in the Replacement Reserves Report.

7.3. BUILDING GAS DISTRIBUTION

Item	Description	Action	Condition
Gas Meter and Regulator	Located along north elevation of building	RM	Good
Gas Distribution Piping	Malleable steel (black iron).	RM	Good

Observations/Comments:

- The pressure and quantity of gas appear to be adequate.
- The gas meter and regulator appear to be in good condition and will require routine maintenance during the assessment period.
- Only limited observation of the gas distribution piping can be made due to hidden conditions. The gas piping is in good condition and, according to the POC, there have been no gas leaks.
- No repair costs are recommended. Routine maintenance is recommended during the assessment period.

EMG

– Аѕѕеѕѕмент —

90144.09R-011.052

7.4. BUILDING ELECTRICAL

Item	Description		Condition
Service Type	Underground lines to pad-mounted transformer		
Service Size	800-Amp, 120/208-Volt, three-phase, four-wire, alternating current (AC)		
Electric Meters and Equipment	Meters located in basement mechanical room Circuit breaker panels located inside	RM	Good
Wiring	Copper wire in metallic conduit	RM Good	
Emergency generator	Diesel powered 75 kW emergency electrical generator with aboveground fuel tank.	P4	Good to fair

Observations/Comments:

- The on-site electrical systems up to the meters are owned and maintained by the respective utility company.
- The electrical service and capacity appear to be adequate for the property's demands.
- The switchgear, circuit breaker panels, and electrical meters appear to be in good condition and will require routine maintenance during the assessment period.
- The emergency generator is in good to fair condition. Minor corrosion was observed on the generator housing. The generator is reportedly in good working condition. Based on the estimated Remaining Useful Life (RUL), the emergency generator will require replacement during the assessment period. The estimated cost of this work is included in the Replacement Reserves Report.

7.5. ELEVATORS AND CONVEYING SYSTEMS

Item	Description	Action	Condition
	Two hydraulic passenger elevators		
Turna and Quantity	2,000-pound capacity	D0	Good
Type and Quantity	2,500-pound capacity	P3	
	Manufactured by Dover Elevator Company		
Maintenance	Service contract with Schindler Elevator Company		
Inspection Certificate Posted in cab; Expires 4/30/2010			
Equipment	Equipment Located in room adjacent to shaft in basement		Good
Other Devices	Electric safety stops	DV4	Card
Other Devices	Emergency communication equipment	RM	Good
Elevator Cab Finishes	r Cab Finishes Vinyl floors, plastic-laminated wood wall panels, ceiling soffit with recessed light fixtures		Good



— АSSESSMENT —

Observations/Comments:

- Based on the estimated Remaining Useful Life (RUL), the elevator equipment will require replacement during the assessment period. The estimated cost of this work is included in the Replacement Reserves Report.
- The elevator cab finishes appear to be in good condition. Based on the estimated Remaining Useful Life (RUL), the cab finishes will require replacement during the assessment period. The estimated cost of this work is included in the Replacement Reserves Report.
- The elevators are inspected on an annual basis by the State of Michigan, and a certificate of inspection is displayed in each elevator cab.

Item	Description	Action	Condition
Sprinkler Systems	preventer		Good
	Fire water pump rated at 500 GPM		
Other Equipment and Devices	Central alarm panel, strobe light alarms, pull stations, illuminated exit signs, battery back-up light fixtures, hard-wired smoke detectors	RM	Good
Special Systems	Not applicable	NA	NA
Fire Extinguishers	Located throughout interior spaces Last service date in February 2009	RM	Good
Fire Hydrants	Located along adjacent public streets	RM	Good
Stair Wells	Exposed CMU stair well walls Fire-rated doors and door hardware	RM	Good

7.6. FIRE PROTECTION SYSTEMS

- Information regarding fire department inspection information is included in Section 3.1.
- The fire sprinklers appear to be in good condition and are inspected by a qualified contractor on a routine basis. The fire sprinklers will require routine maintenance during the assessment period.
- The fire extinguishers are serviced annually and appear to be in good condition. The fire extinguishers were serviced and inspected within the last year.
- The fire alarm system appeared to be outdated at the time of the assessment. However, work has since begun to replace the fire alarm system, including installation of a new control panel, audible/visual devices, emergency telephone handset jacks, smoke detectors, and wiring. The cost of this work is not included in the cost tables. It is assumed that this work will be completed to the owner's satisfaction and will meet all applicable code requirements.
- Smoke detector replacement is considered to be routine maintenance.
- Exit sign and emergency light replacement is considered to be routine maintenance.
- The Energy Audit recommends replacement of the existing exit signs with LED exit signs. Retrofit kits are available for this item. The estimated cost of this work is included in the Replacement Reserves Report.



— А S S E S S M E N T —

- The exit stairwells appear to be constructed in accordance with applicable codes in force at the time of construction.
- The stairwell doors and door hardware are fire-rated. Components bearing certification labels are displayed on the doors.



– Аѕѕеѕѕмент —

8. DWELLING UNITS

8.1. INTERIOR FINISHES

The following table generally describes the interior finishes in apartment units:

Typical Apartment Finishes					
Room	Room Floor Walls Ceiling				
Living room	Carpet	Painted drywall	Painted drywall		
Kitchen	Vinyl tile	Painted drywall	Painted drywall		
Bedroom	Carpet	Painted drywall	Painted drywall		
Bathroom	Ceramic tile	Ceramic tile	Painted drywall		

The interior doors in each apartment unit are painted hollow-core wood doors set in wood frames. Wardrobe closets are accessed by bi-fold doors.

Observations/Comments:

- The residential units are typically renovated upon tenant turnover. The renovation generally consists of floor finish cleaning or replacement, interior painting, general cleaning, and repair or replacement of any damaged items.
- The interior finishes in the apartment units are in good condition. Painting is considered to be routine maintenance. Based on its estimated Remaining Useful Life (RUL), the carpet, vinyl flooring, and ceramic tile will require replacement during the evaluation period. The cost of this work is included in the Replacement Reserves Report.
- The interior doors and door hardware are in good condition and will require routine maintenance during the evaluation period.

8.2. APPLIANCES

Each apartment unit kitchen typically includes the following appliances:

Appliance	Comment
Refrigerator	Frost-free
Range	Electric
Hood	Ducted to exterior
Dishwasher	Not provided
Disposal	Provided
Trash compactor	Not provided

The kitchen cabinets are constructed of wood. The countertops are wood and have a plastic-laminated finish.

DUE DILIGENCE FOR THE LIFE CYCLE OF REAL ESTATE. 800.733.0660 • www.emgcorp.com



– Аѕѕеѕѕмепт —

Observations/Comments:

- The kitchen appliances vary in age. Apartment appliances are reportedly replaced on an "as needed" basis.
- The kitchen appliances appear to be in good condition. Based on their estimated Remaining Useful Life (RUL), the ranges will require replacement during the evaluation period. The cost of this work is included in the Replacement Reserves Report.
- Based on the simple payback calculation in the associated Energy Audit, replacement of the older refrigerators with high-efficiency, Energy Star rated refrigerators is recommended. The cost of this work is included in the Replacement Reserves Report. It is also recommended that the newer refrigerators be replaced with Energy Star models at the end of their useful lives. The cost of this work is included in the Replacement Reserves Report. It should be noted that the replacements will not have a financial benefit for the property as residents pay for their own electrical consumption.
- The kitchen cabinets and countertops vary in age and are in good condition. Based on their estimated Remaining Useful Life (RUL), the kitchen cabinets and countertops will require replacement during the evaluation period. The cost of this work is included in the Replacement Reserves Report.

8.3. HVAC

Not applicable. See Section 7.1 for descriptions and comments regarding the central HVAC system.

Item	Description	Action	Condition
Domestic Hot Water	Provided by central system	NA	NA
Restroom Fixtures	Residential grade bath fixtures and accessories including lavatories with vanities, toilets, and bathtubs Accessible units have roll-in showers instead of bathtubs and do not have vanities	P2, P4	Good

8.4. PLUMBING

- The restroom accessories and fixtures appear to be in good condition.
- Based on the simple payback calculation in the associated Energy Audit, installation of low-flow faucet aerators and shower heads and replacement of all remaining 3.5 GPF toilets is recommended. The estimated costs for these items are included in the Replacement Reserves Report.
- The vanities and sinks appear to be in good to fair condition. According to management personnel, the vanities were replaced subsequent to the site assessment and are now in good condition. Based on the estimated Remaining Useful Life (RUL), the new vanities and sinks will require replacement during the assessment period. The estimated cost of this work is included in the Replacement Reserves Report.



– **А** S S E S S M E N T —

90144.09R-011.052

8.5. ELECTRICAL

Item	Description	Action	Condition
Service Size	100-Amps per apartment		
Electric Meters and Equipment	Breaker panel in each apartment	RM	Good

Observations/Comments:

• No repair costs are recommended. Routine maintenance is recommended during the assessment period.

8.6. FURNITURE, FIXTURES AND EQUIPMENT (FF&E)

Not applicable. There are no furnished apartments.



– Аѕѕеѕѕмент —

9. OTHER STRUCTURES

Not applicable. There are no major accessory structures.



- ASSESSMENT

10. APPENDICES

- APPENDIX A: Photographic Record
- APPENDIX B: Site Plan
- APPENDIX C: Supporting Documentation
- APPENDIX D: EMG Abbreviated Accessibility Checklist
- APPENDIX E: Pre-Survey Questionnaire and Documentation Request Form
- APPENDIX F: Acronyms and Out of Scope Items
- APPENDIX G: Resumes for Report Reviewer and Field Observer



– Assessment —

90144.09R-011.052

APPENDIX A: Photographic Record

DUE DILIGENCE FOR THE LIFE CYCLE OF REAL ESTATE. 800.733.0660 • www.emgcorp.com





Project No.: 90144.09R-011.052



Photo Signage at property entrance #1:



Photo Side elevation of building #3:



Project Name: Baker Commons



Photo Front elevation of building #2:



Photo Rear elevation of building #4:





Project No.: 90144.09R-011.052



Photo Roof structure in attic #7:



Photo Flat roof finish #9:







Photo Batt insulation in attic #8:



Photo Flat roof membrane detail #10:





Project No.: 90144.09R-011.052



Photo Main entrance doors #13:



Photo Parking lot entrance #15:





Photo Overhead service door #14:



Photo Back parking area #16:



Photo Accessible parking stalls #18:



Project No.: 90144.09R-011.052



Photo Main entrance #19:



Photo Community room #21:





Photo Resident lobby #20:



Photo Laundry room #22:





Project No.: 90144.09R-011.052



Photo Apartment unit living room #25:



Photo Apartment unit bathroom #27:



#29:



Photo Apartment unit bedroom #26:



Photo Accessible unit bathroom #28:



#30:



Project No.: 90144.09R-011.052



Photo Down unit undergoing repairs #31:



Photo Fan coil unit for apartment #33:



#35:





Photo Wall repair at down unit #32:



Photo Thermostat for apartment #34:



Photo Raypack boiler #36:



Project No.: 90144.09R-011.052



Photo Boiler exhaust stack #37:



Photo Air cooled chiller #39:



Photo Make-up air unit for corridors #41:



Photo Circulating pumps #38:



Photo Chiller control module #40:



Photo Interior of make-up air unit - appears not #42: to be functioning.



Project No.: 90144.09R-011.052



Photo Split system heat pumps #43:



Photo Supplemental heating unit for basement #45:



#47:



Photo Split system fan coil unit #44:



Photo Supplemental heating unit for corridor #46:



Photo Air compressor for pneumatic controls #48:



Project No.: 90144.09R-011.052



Photo Domestic water meter #49:



Photo Domestic water boiler #51:



Photo Typical shower mixing valve #53:



Photo Domestic water piping #50:



Photo Hot water storage tank #52:



Photo Gas meter and regulator #54:



Project No.: 90144.09R-011.052



Photo Electrical transformer #55:



Photo Tenant electric meters #57:



Photo Emergency generator #59:



Photo Main switchgear and common electric #56: meter



Photo Tenant breaker panel #58:



Photo Above-ground diesel storage tank #60:



Project No.: 90144.09R-011.052



Photo Elevator cab doors #61:



Photo Elevator control panel #63:



Photo Hydraulic elevator equipment #65:



Photo Interior of elevator cab #62:



Photo Emergency communication equipment #64:



Photo Elevator control unit #66:



Project No.: 90144.09R-011.052



Photo Fire alarm panel - to be replaced #67:



Photo Fire extinguisher #69:



Photo Fire pump controller #71:





Photo Exit sign and fire alarm horn with strobe #68: light



Photo Fire pump #70:



Photo Exterior hose connections #72:



Project No.: 90144.09R-011.052



Photo Exterior pole-mounted lighting #73:





Photo Exterior building-mounted lighting #74:



Photo Retaining wall at west property line #76:


— Assessment —

90144.09R-011.052

APPENDIX B: Site Plan

DUE DILIGENCE FOR THE LIFE CYCLE OF REAL ESTATE. 800.733.0660 • www.emgcorp.com





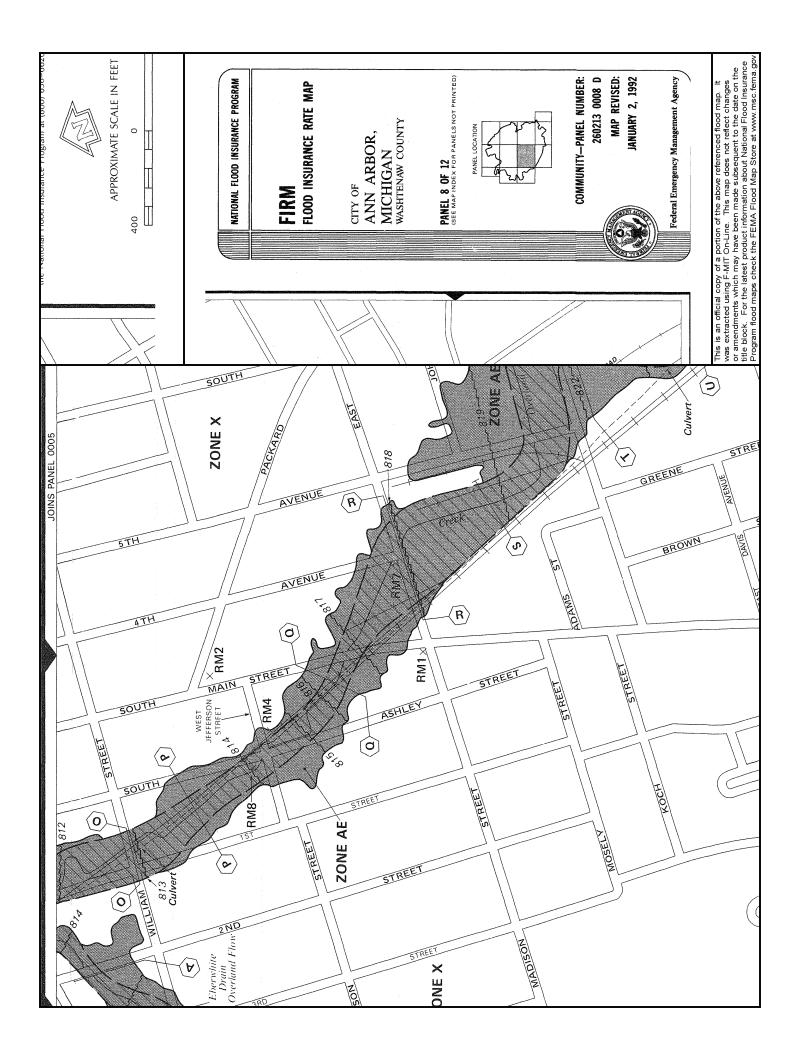
– Assessment —

90144.09R-011.052

APPENDIX C: SUPPORTING DOCUMENTATION

DUE DILIGENCE FOR THE LIFE CYCLE OF REAL ESTATE. 800.733.0660 • www.emgcorp.com





FIRST CONTRACTING, INC.

P O Box 75 Ovid, Michigan 48866

Office (989) 834-1500 Office Fax (989) 834-1300

September 22, 2009

Ms. Anita Toews Architects Design Group, Inc.

Reference: Ann Arbor Housing Commission – Improvements Projects CFP 501-07, 501-08 & CFRP 501-09

Change Request No. Nine - Air Make Up Unit at Baker Common

Pursuant to your request we propose the following:

1. To check out the old air handling unit it would have to be taken apart to find out what is wrong. In order to be able to give a price to repair it the cost for this report would be 8 hours of labor at \$70.00/hour.

Smith Pumps and Plumbing, Inc.:	\$560.00
First Contracting, Inc. Electrical:	288.00
Contractors Profit and Overhead:	<u>127.00</u>
Total this request:	\$975.00

2. If the heat exchanger is bad the total cost to install a new heat exchanger is \$17,311.00 complete plus anything else that is wrong with the unit.

\$33,252.00

Total this request:	<u>3,407.00</u>
Smith Pumps and Plumbing, Inc.: First Contracting, Inc. Electrical; Contractors Profit and Overhead:	\$17,311.00 5,400.00

3. A new applied air handling unit o match existing unit completely installed.

Smith Pumps and Pluming, Inc.:	\$27,755.00
First Contracting, Inc. Electrical:	1,160.00
Contractors Profit and Overhead:	<u>4,337.00</u>

Total this request:

This work awaits your directive.

Sincerely, First Contracting, Inc.

Brian Fleming Construction Manager systems do not meet current code requirements. Therefore, it has been a goal of the Commission to replace the existing system as soon as possible.

Original Bid:

It was initially anticipated that there would not be sufficient funds to replace the entire system. Therefore, a partial replacement was described in the bid for this work. The partial replacement included the following:

New fire alarm control panel New audible / visual devices in public spaces New strobes in public spaces New emergency telephone handset jacks in stairwells New smoke detectors / heat detectors All existing wiring and conduit was to remain. Only the devices within <u>public</u> <u>spaces</u> were being changed.

Revised Fire Alarm Installation:

The revised price received from First Contracting is for new fire alarm systems which is a complete removal of the existing systems and installation of new fire alarm systems at Baker Commons and Miller Manor.

Replacing the alarm requires compliance with the Michigan Building Code 2006 edition. Miller Manor falls under the definition of a "highrise," Baker Commons does not. A high-rise has more requirements under the code and one of the main issues is the requirements for a Fire Command Center, a 96 sq. ft. room dedicated exclusively to the fire department in an emergency (907.2.12.3).

The complete replacement of the first alarm systems at Baker / Miller includes the following:

All of the above items PLUS New wiring in new conduit to all new devices New devices wired and installed to <u>EACH unit within the building</u> Designation of a fire command center at Miller Manor Building a new wall and replacing the existing rear-loading mailboxes with front loading mailboxes to accommodate the fire command center.

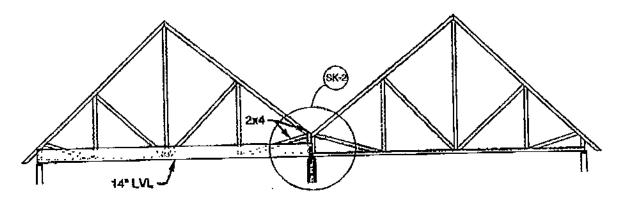
Recommendation:

The Commission's outside architect has reviewed these proposed change orders and concludes that the proposed amounts are reasonable. The bids for the original RFP were below the amounts anticipated, and the Commission has sufficient Stimulus funds under its CFP 501-09S to accommodate this request. As such, it is recommended that the Board approve Change Orders #1 and #2, in the amount of \$163,508, to the First Contracting contract (currently totaling \$639,900), bringing the total contract sum to \$803,408.

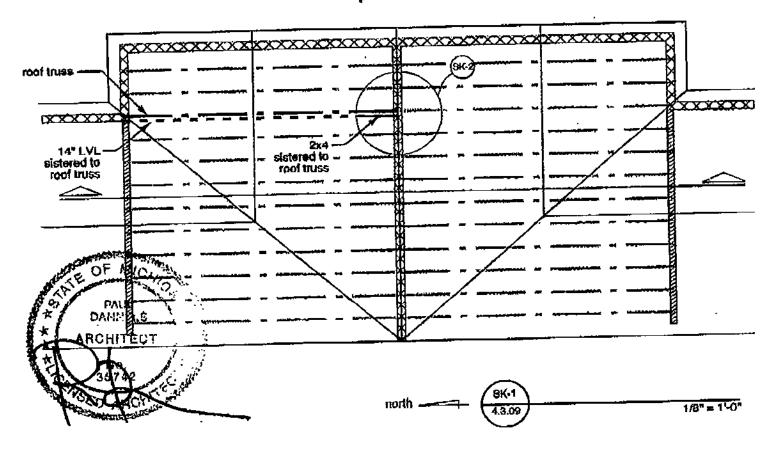
S

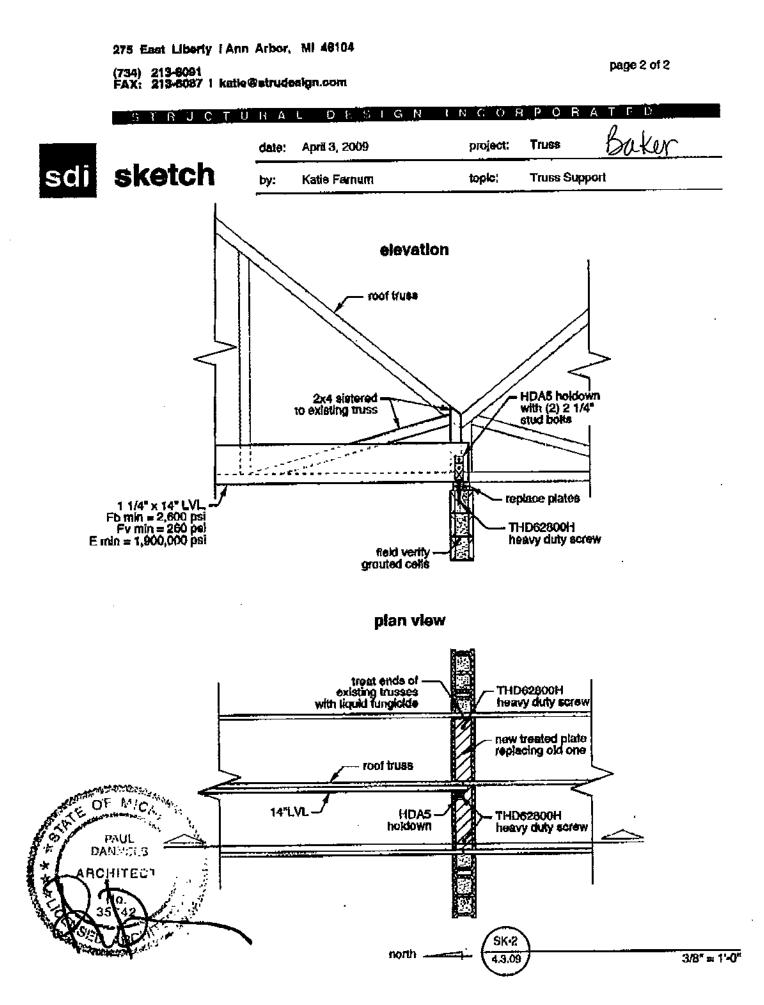
275 East Liberty Ann	Arbor,	MI 48104		and 1 of 2
(734) 213-6091 FAX: 213-6067 i katle@	Setrude	sign.com		page 1 of 2
<u>эт 5 р с т р</u>	A 8	I DESIGI	N INCORPOHA	
	date:	April 3, 2009	project: Truss	Baller
sketch	by:	Katle Famum	topio: Truss Suppo	int





plan vlew





- ASSESSMENT -

90144.09R-011.052

APPENDIX D: EMG ABBREVIATED ACCESSIBILITY CHECKLIST



Property Name: <u>Baker Commons</u> Date: June 25, 2009 Project Number: <u>90144.09R-011.052</u>

EMG Abbreviated Accessibility and Section 504 Checklist							
	Building History	Yes	No	N/A	Comments		
۱.	Has the management previously completed an ADA review?	\checkmark					
2.	Have any ADA improvements been made to the property?	\checkmark					
3.	Does a Barrier Removal Plan exist for the property?		\checkmark				
4.	Has the Barrier Removal Plan been reviewed/approved by an arms-length third party such as an engineering firm, architectural firm, building department, other agencies, etc.?			~			
5.	Has building ownership or management received any ADA related complaints that have not been resolved?		~				
6.	Is any litigation pending related to ADA issues?		\checkmark				
	Parking	Yes	No	N/A	Comments		
۱.	Are there sufficient parking spaces with respect to the total number of reported spaces?	\checkmark					
2.	Are there sufficient van-accessible parking spaces available (96" wide/ 96" aisle for van)?		~		Refer to section 3.2		
3.	Are accessible spaces marked with the International Symbol of Accessibility? Are there signs reading "Van Accessible" at van spaces?	V					
4.	Is there at least one accessible route provided within the boundary of the site from public transportation stops, accessible parking spaces, passenger loading zones, if provided, and public streets and sidewalks?	~					
5.	Do curbs on the accessible route have depressed, ramped curb cuts at drives, paths, and drop-offs?	~					
5.	Does signage exist directing you to accessible parking and an accessible			\checkmark			



	Ramps	Yes	No	N/A	Comments
	If there is a ramp from parking to an accessible building entrance, does it meet slope requirements? (1:12)			~	No ramps
2.	Are ramps longer than 6 ft complete with railings on both sides?			~	
•	Is the width between railings at least 36 inches?			~	
	Is there a level landing for every 30 ft horizontal length of ramp, at the top and at the bottom of ramps and switchbacks?			~	
	Entrances/Exits	Yes	No	N/A	Comments
	Is the main accessible entrance doorway at least 32 inches wide?	\checkmark			
2.	If the main entrance is inaccessible, are there alternate accessible entrances?			~	
8.	Can the alternate accessible entrance be used independently?			~	
ŀ.	Is the door hardware easy to operate (lever/push type hardware, no twisting required, and not higher than 48 inches above the floor)?	\checkmark			
•	Are main entry doors other than revolving door available?	\checkmark			
•	If there are two main doors in series, is the minimum space between the doors 48 inches plus the width of any door swinging into the space?	\checkmark			
	Paths of Travel	Yes	No	N/A	Comments
•	Is the main path of travel free of obstruction and wide enough for a wheelchair (at least 36 inches wide)?	\checkmark			
2.	Does a visual scan of the main path reveal any obstacles (phones, fountains, etc.) that protrude more than 4 inches into walkways or corridors?		\checkmark		
5.	Are floor surfaces firm, stable, and slip resistant (carpets wheelchair friendly)?	\checkmark			
	Is at least one wheelchair-accessible public telephone available?			~	No public phones
5.	Are wheelchair-accessible facilities (toilet rooms, exits, etc.) identified with signage?	\checkmark			



90144.09R-011.052

EMG Abbreviated Accessibility and Section 504 Checklist							
	Paths of Travel	Yes	No	N/A	Comments		
6.	Is there a path of travel that does not require the use of stairs?	\checkmark					
7.	If audible fire alarms are present, are visual alarms (strobe light alarms) also installed in all common areas?	~					
	Elevators	Yes	No	N/A	Comments		
1.	Do the call buttons have visual signals to indicate when a call is registered and answered?	\checkmark					
2.	Is the "UP" button above the "DOWN" button?	\checkmark					
3.	Are there visual and audible signals inside cars indicating floor change?	\checkmark					
4.	Are there standard raised and Braille marking on both jambs of each host way entrance?	\checkmark					
5.	Do elevator doors have a reopening device that will stop and reopen a car door if an object or a person obstructs the door?	\checkmark					
6.	Do elevator lobbies have visual and audible indicators of car arrival?	\checkmark					
7	Does the elevator interior provide sufficient wheelchair turning area (51" x 68")?	\checkmark					
8.	Are elevator controls low enough to be reached from a wheelchair (48 inches front approach/54 inches side approach)?	\checkmark					
9.	Are elevator control buttons designated by Braille and by raised standard alphabet characters (mounted to the left of the button)?	~					
10.	If a two-way emergency communication system is provided within the elevator cab, is it usable without voice communication?	\checkmark					
	Restrooms	Yes	No	N/A	Comments		
1.	Are common area public restrooms located on an accessible route?	\checkmark					
2.	Are pull handles push/pull or lever type?	\checkmark					
3.	Are there audible and visual fire alarm devices in the toilet rooms?		\checkmark		Refer to section 3.2		
4.	Are corridor access doors wheelchair- accessible (at least 32 inches wide)?	\checkmark					



— A S S E S S M E N T — — —

90144.09R-011.052

	EMG Abbreviated Accessibility and Section 504 Checklist						
	Restrooms	Yes	No	N/A	Comments		
5.	Are public restrooms large enough to accommodate a wheelchair turnaround (60" turning diameter)?	\checkmark					
6.	In unisex toilet rooms, are there safety alarms with pull cords?	\checkmark					
7.	Are stall doors wheelchair accessible (at least 32" wide)?	\checkmark					
8.	Are grab bars provided in toilet stalls?	\checkmark					
9.	Are sinks provided with clearance for a wheelchair to roll under (29" clearance)?	\checkmark					
10.	Are sink handles operable with one hand without grasping, pinching or twisting?	\checkmark					
11.	Are exposed pipes under sink sufficiently insulated against contact?	\checkmark					
12.	Are soap dispensers, towel, etc. reachable (48" from floor for frontal approach, 54" for side approach)?	\checkmark					
13.	Is the base of the mirror no more than 40" from the floor?	\checkmark					



- ASSESSMENT -

90144.09R-011.052

APPENDIX E: Pre-Survey Questionnaire and Documentation Request Form

DUE DILIGENCE FOR THE LIFE CYCLE OF REAL ESTATE. 800.733.0660 • www.emgcorp.com



PRE-SURVEY

— QUESTIONNAIRE -

90144.09R-011.052

This questionnaire must be completed by the property owner, the owner's designated representative, or someone knowledgeable about the subject property. *The completed form must be presented to EMG's Field Observer on the day of the site visit*. If the form is not completed, EMG's Project Manager will require *additional time* during the on-site visit with such a knowledgeable person in order to complete the questionnaire. During the site visit, EMG's Field Observer may ask for details associated with selected questions. This questionnaire will be utilized as an exhibit in EMG's final Property Condition Report.

Project Name:	Baker Commons			Project Number: 90144.09R- 011.052			
Person completing form: Ms. Beth Yaroch, Mr.		Ehma	n	Date:		June 25, 2009	
Association with Project:	Property Manager, Mainter			Phone	Numb		
Years associated w/Proj.:	2 months, 2.5 years	lunce	Cen	Fax Ni			
Current Owner: Ann Arbor Housing Com		ission		Phone			
Owner Since:	1980	1551011			ted Va		
Owner Since:	Unk = Unknown, NA =	Not	nnlig		lleu va		
	UIK = UIKIOWI, NA =	Yes		Unk	NA	Commonto	
1. Does the property have	full time maintanance	Tes	No	Ulik	INA	Comments	
personnel on-site?	iun-time maintenance	\checkmark					
	pital improvements in the last						
five years?	pital improvements in the last	\checkmark					
If so, are details ava	ilabla?						
,	d building, fire, or zoning						
code issues?	a banding, me, or zoning		\checkmark				
	nal info is available?						
4. Are there any "down", u		\checkmark					
	or hazards at the property?						
6. Has the property ever h							
review?	ad all ADA accessionity	\checkmark					
If so, is a copy avail	lable?						
	plan exist for the property?	1	\checkmark				
	d accessibility issues at the						
property?	a accessionity issues at the	\checkmark					
9. Is there any pending liti	gation concerning the						
property?	Sation concerning the		\checkmark				
10. Is site drainage adequate	e;	\checkmark					
	occurred within the last year?		\checkmark				
	ection report available?						
12. Are there any problems							
structures?		\checkmark					
If so, are there plans	to address?						
13. Is there any water infiltr			/				
spaces?			\checkmark				
14. Are there any wall or w	indow leaks?	\checkmark				Condensation	
15. Are there any poorly ins		\checkmark				Drafts at windows	
16. Are there any current ro			\checkmark				
17. Are any roof finishes me	· · · /	\checkmark					
18. Is the roofing covered b			\checkmark				
19. Is Fire Retardant Treated				1			
property?				\checkmark			



PRE-SURVEY

— QUESTIONNAIRE —

90144.09R-011.052

	Yes	No	Unk	NA	Comments
20. Does the property have an exterior insulation and			0		
finish system (EIFS) with a synthetic stucco finish		\checkmark			
21. Do the utilities (electric, gas, sewer, water) provide					
adequate service?		\checkmark			
22. Is the property served by an on-site water system?		\checkmark			
23. Is the property served by an on-site septic system?		\checkmark		1	
24. If present, do irrigation systems function properly?		\checkmark		1	
25. Are HVAC systems at the property inspected and				1	
maintained, at a minimum, annually?	\checkmark				
26. Is the HVAC equipment more than ten years old?	\checkmark				
27. Do any of the HVAC systems use R-11, 12, or 22					
refrigerants?	\checkmark				
28. Do tenants contract for their own HVAC work?		\checkmark			
29. Has any HVAC system, or any other part of the		/			
property, ever contained visible suspect mold growth?		\checkmark			
If so, where and when?					
30. Has the property ever been tested for indoor air		/			
quality or suspect mold?		\checkmark			
If so, where and when? Results?					
31. Is there a response action in place to prevent mold		/			
growth or respond to its presence?		\checkmark			
If so, describe. Is a copy available?					
32. Are the water heaters/boilers more than ten years old?	\checkmark				
33. Is polybutylene piping used at the property?		\checkmark			
34. Are there any plumbing leaks or water pressure		\checkmark			
problems?		v			
35. Are the any leaks or pressure problems with natural		\checkmark			
gas service?		*			
36. Does any part of the electrical system use aluminum		\checkmark			
wiring?					
37. Do Residential units have a min. of 60-Amp service	\checkmark				
or Commercial units have a min. 200-Amp service?					
38. Has elevator equipment been replaced in the last ten		\checkmark			
years?				-	
39. Are the elevators maintained by a contractor on a	\checkmark				
regular basis?					
40. Is the elevator emergency communication equipment	\checkmark				
functional?					
41. Is the elevator emergency communication equipment	\checkmark				
ADA compliant?					
42. Have the fire/life safety systems been inspected within the last war?	\checkmark				
the last year?43. Are there any smoke evacuation or pressurization					
systems?		\checkmark			
44. Are there any recalled Omega or Central brand fire					
sprinkler heads that have not yet been replaced?		\checkmark			
45. Are there any emergency electrical generators?	\checkmark				
46. Are the generators maintained on a regular basis?	· √				
47. Do tenants contract for their own improvement work?	· · ·	\checkmark			
17. Do tenano contraction men own improvement works	L		1	I	1



PRE-SURVEY

— QUESTIONNAIRE —

90144.09R-011.052

	Yes	No	Unk	NA	Comments
48. Are tenants responsible for any roof, HVAC, or		1			
exterior wall maintenance, repair, or replacement?		v			
If so, what, where and how?					
49. Have there been previous due diligence, engineering,		\checkmark			
environmental, or geological studies done?					
If so, are copies available?					
50. Is there anything else that EMG should know about		./			
when assessing this property? If so, what?		v			



REQUEST FOR

— D о с и м е м т а т і о м

On the day of the site visit, provide EMG's Field Observer access to all of the available documents listed below. Provide copies if possible.	
INFORMATION REQUIRED 1. All available construction documents (blueprints) for the original construction of the building or for any tenant improvement work or other recent	8. The company name, phone number, and contact person of all outside vendors who serve the property, such as mechanical contractors, roof contractors, fire sprinkler or fire extinguisher testing contractors, and elevator contractors.
construction work.	
2. A site plan, preferably 8 1/2" X 11", which depicts the arrangement of buildings, roads, parking stalls, and other site features.	9. A summary of recent (over the last 5 years) capital improvement work which describes the scope of the work and the estimated cost of the improvements. Executed contracts or proposals for improvements. Historical costs for repairs,
3. For commercial properties, provide a tenant list which identifies the names of each tenant, vacant	improvements, and replacements.
tenant units, the floor area of each tenant space, and the gross and net leasable area of the building(s).	10. Records of system and material ages (roof, MEP, paving, finishes, furnishings).
4. For apartment properties, provide a summary of the apartment unit types and apartment unit type	11. Any brochures or marketing information.
quantities, including the floor area of each apartment unit as measured in square feet.	12. Appraisal, either current or previously prepared.
	13. Current occupancy percentage and typical
5. For hotel or nursing home properties, provide a summary of the room types and room type quantities.	turnover rate records (for commercial and apartment properties).
6. Copies of Certificates of Occupancy, building permits, fire or health department inspection reports, elevator inspection certificates, roof or HVAC	14. Previous reports pertaining to the physical condition of property.
warranties, or any other similar, relevant documents.	15. ADA survey and status of improvements implemented.

7. The names of the local utility companies which
serve the property, including the water, sewer,
electric, gas, and phone companies.implemented.16. Current / pending litigation related to property
condition.condition.

Your timely compliance with this request is greatly appreciated.



ASSESSMENT

90144.09R-011.052

APPENDIX F: Acronyms and Out of Scope Items



ASSESSMENT

90144.09R-011.052

ASTM E2018-01 ACRONYMS

- ADA The Americans with Disabilities Act
- ASTM American Society for Testing and Materials
- BOMA Building Owners and Managers Association

BUR - Built-up Roofing

- DWV Drainage, Waste, Ventilation
- EIFS Exterior Insulation and Finish System
- EMF Electro Magnetic Fields
- EMS Energy Management System
- EUL Expected Useful Life
- FEMA Federal Emergency Management Agency
- FFHA Federal Fair Housing Act
- FIRMS Flood Insurance Rate Maps

FRT-Fire Retardant Treated

FOIA - U.S. Freedom of Information Act (5 USC 552 et seq.) and similar state statutes.

- FOIL Freedom of Information Letter
- FM Factory Mutual
- HVAC Heating, Ventilating and Air-conditioning
- *IAQ* Indoor Air Quality
- MEP Mechanical, Electrical and Plumbing
- NFPA National Fire Protection Association
- PNA Physical Needs Assessment
- PCR Property Condition Report
- PML Probable Maximum Loss
- RTU Rooftop Unit
- RUL Remaining Useful Life
- STC Sound Transmission Class
- UBC Uniform Building Code



ASSESSMENT

Ref #	Section 8 : ASTM E 2018-01 Out of Scope Items
8.4.1.8	Utilities: Operating conditions of any systems or accessing manholes or utility pits.
8.4.2.2	Structural Frame and Building Envelope: Entering of crawl or confined space areas (however, field observer should observe conditions to the extent easily visible from the point of access to the crawl or confined space areas), determination of previous substructure flooding or water penetration unless easily visible or if such information is provided.
8.4.3.2	Roofs: Walking on pitched roofs, or any roof areas that appear to be unsafe, or roofs with no built-in access, or determining any roofing design criteria.
8.4.4.2	Plumbing: Determining adequate pressure and flow rate, fixture-unit values and counts, or verifying pipe sizes and verifying the point of discharge for underground systems.
8.4.5.2	<i>Heating:</i> Observation of flue connections, interiors of chimneys, flues or boiler stacks, or tenant-owned or maintained equipment.
8.4.6.2	<i>Air-conditioning and Ventilation:</i> Evaluation of process related equipment or condition of tenant owned/maintained equipment.
8.4.7.2	<i>Electrical:</i> Removing of electrical panel covers, except if removed by building staff, EMF issues, electrical testing, or operating of any electrical devices. Process related equipment or tenant owned equipment.
8.4.8.2	<i>Vertical Transportation:</i> Examining of cables, sheaves, controllers, motors, inspection tags, or entering elevator/escalator pits or shafts
8.4.9.1	<i>Life Safety / Fire Protection</i> : Determining NFPA hazard classifications, classifying, or testing fire rating of assemblies.
8.4.10.2	<i>Interior Elements:</i> Operating appliances or fixtures, determining or reporting STC (Sound Transmission Class) ratings, and flammability issues/regulations.

Ref #	Section 11 : ASTM E 2018-01 Out of Scope Items
11.1	Activity Exclusions - The activities listed below are generally excluded from or otherwise represent limitations to the scope of a PNA prepared in accordance with this guide. These should not be construed as all-inclusive or implying that any exclusion not specifically identified is a PNA requirement under this guide.
11.1.1	Removing or relocating materials, furniture, storage containers, personal effects, debris material or finishes; conducting exploratory probing or testing; <i>dismantling</i> or operating of equipment or appliances; or disturbing personal items or <i>property</i> which obstructs access or visibility.
11.1.2	Preparing engineering calculations (civil, structural, mechanical, electrical, etc.) to determine any <i>system's</i> , <i>component's</i> , or equipment's adequacy or compliance with any specific or commonly accepted design requirements or <i>building codes</i> , or preparing designs or specifications to remedy any <i>physical deficiency</i> .
11.1.3	Taking measurements or quantities to establish or confirm any information or representations provided by the <i>owner</i> or <i>user</i> such as: size and dimensions of the <i>subject property</i> or <i>subject building</i> , any legal encumbrances such as easements, dwelling unit count and mix, building <i>property</i> line setbacks or elevations, number and size of parking spaces, etc.
11.1.4	Reporting on the presence or absence of pests such as wood damaging organisms, rodents, or insects unless evidence of such presence is readily apparent during the course of the <i>field observer's walk-through survey</i> or such information is provided to the <i>consultant</i> by the <i>owner</i> , <i>user</i> , property manager, etc. The <i>consultant</i> is not required to provide a <i>suggested remedy</i> for treatment or remediation, determine the extent of infestation, nor provide <i>opinions of probable costs</i> for treatment or remediation of any deterioration that may have resulted.
11.1.5	Reporting on the condition of subterranean conditions such as underground utilities, separate sewage disposal <i>systems</i> , wells; <i>systems</i> that are either considered process-related or peculiar to a specific tenancy or use; waste water treatment plants; or items or <i>systems</i> that are not permanently installed.



ASSESSMENT

Ref #	Section 11: ASTM E 2018-01 Out of Scope Items
11.1.6	Entering or accessing any area of the premises deemed to pose a threat of <i>dangerous or adverse conditions</i> with respect to the <i>field observer</i> or to perform any procedure, which may damage or impair the physical integrity of the <i>property</i> , any <i>system</i> , or <i>component</i> .
11.1.7	Providing an opinion on the condition of any <i>system</i> or <i>component</i> , which is <i>shutdown</i> , or whose operation by the <i>field observer</i> may significantly increase the registered electrical demand-load. However, <i>consultant</i> is to provide an opinion of its physical condition to the extent reasonably possible considering its age, obvious condition, manufacturer, etc.
11.1.8	Evaluating acoustical or insulating characteristics of systems or components.
11.1.9	Providing an opinion on matters regarding security of the <i>subject property</i> and protection of its occupants or <i>users</i> from unauthorized access.
11.1.10	Operating or witnessing the operation of lighting or other <i>systems</i> typically controlled by time clocks or that are normally operated by the building's operation staff or service companies.
11.1.11	Providing an environmental assessment or opinion on the presence of any environmental issues such as asbestos, hazardous wastes, toxic materials, the location and presence of designated wetlands, IAQ, etc.
11.2	Warranty, Guarantee and Code Compliance Exclusions - By conducting a PNA and preparing a PCR, the consultant is merely providing an opinion and does not warrant or guarantee the present or future condition of the <i>subject property</i> , nor may the PNA be construed as either a warranty or guarantee of any of the following:
11.2.1	any system's or component's physical condition or use, nor is a PNA to be construed as substituting for any system's or equipment's warranty transfer inspection;
11.2.2	compliance with any federal, state, or local statute, ordinance, rule or regulation including, but not limited to, <i>building codes</i> , safety codes, environmental regulations, health codes or zoning ordinances or compliance with trade/design standards or the standards developed by the insurance industry. However, should there be any conspicuous <i>material</i> present violations <i>observed</i> or reported based upon <i>actual knowledge</i> of the <i>field observer</i> or the <i>PCR reviewer</i> , they should be identified in the PCR;
11.2.3	compliance of any material, equipment, or <i>system</i> with any certification or actuation rate program, vendor's or manufacturer's warranty provisions, or provisions established by any standards that are related to insurance industry acceptance/approval such as FM, State Board of Fire Underwriters, etc.
11.3	Additional/General Considerations:
11.3.1	Further Inquiry - There may be physical condition issues or certain physical improvements at the <i>subject property</i> that the parties may wish to assess in connection with a <i>commercial real estate transaction</i> that are outside the scope of this <i>guide</i> . Such issues are referred to as non-scope considerations and if included in the PCR, should be identified under Section 10.9.
11.3.2	<i>Non-Scope Considerations</i> - Whether or not a <i>user</i> elects to inquire into non-scope considerations in connection with this <i>guide</i> is a decision to be made by the <i>user</i> . No assessment of such non-scope considerations is required for a PNA to be conducted in compliance with this <i>guide</i> .



ASSESSMENT

90144.09R-011.052

APPENDIX G: Resumes for Report Reviewer and Field Observer

DUE DILIGENCE FOR THE LIFE CYCLE OF REAL ESTATE. 800.733.0660 • www.emgcorp.com



EMG RESUME

EDWARD BEEGHLY

Quality Assurance Manager

Education

- Pursuing Masters of Engineering in Project Management University of Maryland at College Park
- Bachelor of Science, Civil Engineering Ohio Northern University; 1995.
- Associate of Arts, Business Valley Forge Military College; 1991.

Project Experience

- Charlottesville Department of Public Works; Charlottesville, NC Mr. Beeghly, as the Program Manager on this project, which includes the assessment of eight sites encompassing over 161,000 SF. Projects under this contract include office buildings, a county health center, a fire station, an historic center and an opera house. EMG was responsible for assisting the DPW in developing their capital facilities plan for major rehabilitation projects at these buildings. EMG performed ADA assessments, facility assessments, and completed cost estimates per the RS Means model, adjusted to the location of the projects. Mr. Beeghly was responsible for management of the assessment teams and technical review of deliverables.
- Atlanta Housing Authority; Atlanta, GA Mr. Beeghly is serving as the Program Manager for this ADA and Section 504 Assessment. He is responsible for managing the EMG team, as well as technical oversight and facilitating communication between EMG and AHA. Mr. Beeghly's knowledge of multifamily housing will lead the team to provide ADA assessments. EMG will provide AHA with design solutions to bring each facility in compliance with UFAS, and HUD Section 504 standards.
- MDSHA District 3; Greenbelt, MD (Chief of Engineering Systems) Mr. Beeghly served as the Chief of Engineering. During this time he managed a staff of seven, including four project managers, two engineering technicians, and one administrative assistant. Their projects included 10 consulting contracts valued at \$12 million dollars. Additionally, he served as Program Manager for District 3's (Suburban Washington D.C.) system preservation programs. He was fiscally responsible for multiple programs valued upwards to \$90 million dollars. He tracked asset management performance goals, program budget, network condition, and public commitments in determining individual project scope and program priority.

Industry Tenure

- A/E: 1995
- EMG: October 2006

Industry Experience

- Government
- Office
- Industrial
- Affordable/Multi-family Housing
- Healthcare
- Retail
- Hospitality

Active Licenses/Registration

 Engineer in Training – Maryland

Special Skills & Training

- Dean L. H Archer Senior Design Award (Ohio Northern University)
- Geometric Design
- Highway Materials
- Pavement Design
- Project Management

Memberships

 Association of State Highway Engineers

EMG RESUME

JILL E. ORLOV

Technical Report Reviewer

Education

- Master of Architecture University of Pennsylvania
- Bachelor of Science, Architecture University of Virginia

Project Experience

- Hotel Property; Pittsburgh, PA As Project Manager, Ms. Orlov performed a property condition assessment of this 132 unit, sixstory hotel property. She reviewed the condition of the building structure and systems and developed a thorough report. Her work helped EMG complete this project on time and on budget.
- Nursing Home; Charleston, SC Ms. Orlov completed a property condition assessment of this 89,900 square feet building consisting of 148 units. During her evaluation of the facility, she conducted interviews with the property manager and maintenance staff. Her findings included information on existing building conditions, site improvements, mechanical and electrical systems and code accessibility information.
- Office Building; Richmond, VA Ms. Orlov completed a property condition assessment on this 31,000 square feet, two and three story office building located in Richmond. She conducted interviews with the property manager and maintenance staff. Findings included information on existing building conditions, site improvements, mechanical and electrical systems and code and accessibility information.
- *Higher Education Stadium; Fairfax, VA* Ms. Orlov completed a property condition assessment on this 162,221 square feet, three story sports arena building located in Fairfax. She conducted interviews with the property manager and maintenance staff. Findings included information on existing building conditions, site improvements, mechanical and electrical systems and code and accessibility information. The client found her structural and roof observations critical to their final business decision. This project was a part of a large portfolio of projects EMG completed for our client.

Industry Tenure

- A/E: 1991 2004
- EMG: July, 2004 to present

Industry Experience

- Government Facilities
- Office
- Industrial
- Housing/Multi-family
- K-12
- Higher Education
- Hospitality
- Healthcare
- Retail

Active Licenses/Registration

Architectural, Maryland

Special Skills & Training

• AUTOCAD, 2000

Regional Location

Baltimore, Maryland



EMG RESUME

KEVIN M. LANTRY

Project Manager

Education

 Bachelor of Science, Mechanical Engineering - Purdue University School of Mechanical Engineering, 2003.

Project Experience

- Two Illinois Center; Chicago, IL Project Manager. Completed an Equity Level Property Condition Evaluation of this 32-story building in Chicago's East Loop office district. The 1.2 million square foot facility contains office and retail space along with a four level subterranean parking garage.
- Housing Authority of the City of Paterson; Paterson, NJ Project Manager. Completed Energy Audits at office, residential, and recreational properties. Energy Audits included physical assessment, plan review, utility consumption analysis, and energy conservation recommendations.
- Mark to Market Green PCAs; Various Locations Project Manager. Completed multiple Mark to Market Green PCAs per Housing and Urban Development (HUD) protocol. Reports included standard Mark to market assessments with energy audits and recommendations for sustainability.
- Alan Bible Federal Building; Las Vegas, NV Project Manager. Completed a Level IV Web Building Engineering Report (BER) for the US Government General Services Administration. Evaluated the mechanical, plumbing, and elevator systems as part of the assessment team sent by EMG to analyze all building components.
- Orange County Harbors, Beaches and Parks; Orange County, CA – Project Manager. Performed facility assessments on over 20 harbor, beach and park properties, including recreational facilities, maintenance facilities, and offices. Compiled data into individual Property Condition Reports, which included a Depreciation Study and 10-year Capital Plan for each facility.
- *First Energy Facility Assessments; Multiple Sites, PA* Project Manager. Performed facility assessments on over forty sites for a large electric utility in central and eastern Pennsylvania. Evaluated a wide range of sites, including district offices, regional headquarters and maintenance facilities. Compiled results into individual Facility Condition Reports and EMG's Assetcalc software to be used by

Industry Tenure

- A/E: 2001
- EMG: 2004

Related Experience

GSA Assessment Team

Industry Experience

- Industrial
- Commercial
- Multi-family Residential

Special Skills & Training

- ISO 9000
- AutoCAD
- VFA.Facility Certified
- Cross Trained for Environmental Assessments
- Certified Multifamily Building Analyst by Building Performance Institute

Memberships

- ASHRAE
- U.S. Green Building Council

Regional Location

Indianapolis, Indiana



*********** *** FAX TX R ******	REPORT ***		
******	* * * * * * * * * *		
TRANSMISS	SION OK		
JOB NO.	4646		
DESTINATION ADDRESS	17342223930		
PSWD/SUBADDRESS			
DESTINATION ID			
ST. TIME	05/20 15:27		
USAGE T	00'20		1:(21m
PGS.	1	5/28 "	GHD Allet
RESULT	OK	900	The Caucion
_	JOB NO. DESTINATION ADDRESS PSWD/SUBADDRESS DESTINATION ID ST. TIME USAGE T PGS.	DESTINATION ADDRESS17342223930PSWD/SUBADDRESSDESTINATION IDST. TIME05/20 15:27USAGE T00'20PGS.1	JOB NO. 4646 DESTINATION ADDRESS 17342223930 PSWD/SUBADDRESS DESTINATION ID ST. TIME 05/20 15:27 USAGE T 00'20 PGS. 1 $5/28$



Environmental Resources Group

my sites.

28003 Center Oaks Court • Suite 106 • Wixom, MI • 48393 Phone: 248-773-7986 • Fax: 248-924-3108

FAX COVERSHEET FREEDOM OF INFORMATON REQUEST

		Project :	1109.001	
То:	Environmental Health I	Department From:	Penny M. Dwoinen	
		# Pages		
Affiliation:	Washtenaw County	(incl. cover):	1	
Fax:	734-222-3930	Date:	May 20, 2013	
Phone:	734-222-3800			
Subject:	FOIA Request			
Urgen	t 🗍 FYI	As requested	⊠Please Reply	Hard copy to follow

Comments:

Environmental Resources Group, LLC (ERG) has been retained to conduct Phase I Environmental Site Assessments at the following properties owned by the Ann Arbor Housing Commission:

- Baker Commons 106 Packard Street, Ann Arbor
- Miller Manor 727 Miller Avenue, Ann Arbor
- Green Baxter Court 1701 Green Road, Ann Arbor
- Hikone 2724 Hikone Road, Ann Arbor
- Maple Meadows 800-890 S. Maple Road, Ann Arbor

ERG is requesting to review any information available regarding potential environmental impacts (water well records, septic system records, spills, dumping, hazardous material storage or incidents) at the properties.

If there are any questions please contact me at 810-730-4097 or penny.dwoinen@ergrp.net.



Environmental Resources Group

28003 Center Oaks Court • Suite 106 • Wixom, MI • 48393 Phone: 248-773-7986 • Fax: 248-924-3108

FAX COVERSHEET FREEDOM OF INFORMATON REQUEST

		Project :	1109.001	
To:	Environmental Health De	partment From:	Penny M. Dwoinen	
		# Pages		
Affiliation:	Washtenaw County	(incl. cover):	1	
Fax:	734-222-3930	Date:	May 20, 2013	
Phone:	734-222-3800	cc:		
Subject:	FOIA Request			
Urgen	it 🗍 FYI	As requested	Please Reply	Hard copy to follow

Comments:

Environmental Resources Group, LLC (ERG) has been retained to conduct Phase I Environmental Site Assessments at the following properties owned by the Ann Arbor Housing Commission:

- Baker Commons 106 Packard Street, Ann Arbor
- Miller Manor 727 Miller Avenue, Ann Arbor
- Green Baxter Court 1701 Green Road, Ann Arbor
- Hikone 2724 Hikone Road, Ann Arbor
- Maple Meadows 800-890 S. Maple Road, Ann Arbor

ERG is requesting to review any information available regarding potential environmental impacts (water well records, septic system records, spills, dumping, hazardous material storage or incidents) at the properties.

If there are any questions please contact me at 810-730-4097 or penny.dwoinen@ergrp.net.

Thank you,

enny Mowaren

Penny Dwoinen Project Engineer

(If there are any problems in transmission or I have sent you something in error, please advise).

	X 248 9283108	MTRO FAX	
	****	***	
		X REPORT ***	
	******	* * * * * * * * * * * * *	
	TRANSM	ISSION OK	
	JOB NO.	4644	
	DESTINATION ADDRESS PSWD/SUBADDRESS	17349948296	
	DESTINATION ID ST. TIME	05/20 13:19	
	USAGE T	00'41	
	PGS.	1	
	RESULT	ОК	
		Office Use Only	
	FOIA Dogwork Fo	F01A#	
OF TOWNER THE	FOIA Request Fo Freedom of Information		Extension
A Standard B		ords. For police records, contact the police records de	nartment
E			parament.
O CARE D		n Arbor City Clerk's Office E. Huron St., P.O. Box 8647	
A A A A A A A A A A A A A A A A A A A		n Arbor, MI 48107	
A A COMPONATED IN A STA		: (734) 794-6140	
YCHIGPY			
	t az	:: (734) 994-8296	
	city	clerk@a2gov.org	
The Michigan Freedom of Ir	city of a city of	velerk@a2gov.org is to request copies of public records. You may	be required to
pay for costs incurred in retri	city of ormation Act permits person eving or copying such records	<u>relerk@a2eov.org</u> is to request copies of public records. You may . Some records may be exempt from disclosure.	
pay for costs incurred in retri	city of ormation Act permits person eving or copying such records	velerk@a2gov.org is to request copies of public records. You may	
pay for costs incurred in retri Date of Request5/20/20 Address28003 Center Oa	city oformation Act permits person eving or copying such records 013 Name ks Ct., Suite 106, Wixom, Ml	velerk@a2gov.org is to request copies of public records. You may . Some records may be exempt from disclosure. _Environmental Resources Group (ERG)_Penny 48393	y Dwoinen
pay for costs incurred in retri	city oformation Act permits person eving or copying such records 013 Name ks Ct., Suite 106, Wixom, Ml	relerk@a2gov.org is to request copies of public records. You may . Some records may be exempt from disclosureEnvironmental Resources Group (ERG)_Penny 48393 ty State Zi	y Dwoinen
pay for costs incurred in retri Date of Request5/20/20 Address28003 Center Oa	city nformation Act permits person eving or copying such records 013 Name ks Ct., Suite 106, Wixom, MI at C	velerk@a2gov.org is to request copies of public records. You may . Some records may be exempt from disclosure. _Environmental Resources Group (ERG)_Penny 48393	y Dwoinen
pay for costs incurred in retri Date of Request5/20/20 Address28003 Center Oa Stree Telephone248-773-7986 I am not requesting records of	city of ormation Act permits person eving or copying such records 013 Name ks Ct., Suite 106, Wixom, Ml at br information relating to a civ	relerk@a2gov.org is to request copies of public records. You may . Some records may be exempt from disclosureEnvironmental Resources Group (ERG)_Penny 48393 ty State Zi	y Dwoinen
pay for costs incurred in retri Date of Request5/20/20 Address28003 Center Oa Stree Telephone248-773-7986 I am not requesting records of this request) and the City are	city offermation Act permits person eving or copying such records 013 Name ks Ct., Suite 106, Wixom, MI at or information relating to a civ parties.	relerk@a2gov.org is to request copies of public records. You may . Some records may be exempt from disclosureEnvironmental Resources Group (ERG)_Penny 48393 ty State Zi Emailpenny.dwoinen@ergrp.net	y Dwoinen
pay for costs incurred in retri Date of Request5/20/20 Address28003 Center Oa Stree Telephone248-773-7986 I am not requesting records of this request) and the City are	city offermation Act permits person eving or copying such records 013 Name ks Ct., Suite 106, Wixom, MI at or information relating to a civ parties.	relerk@a2gov.org is to request copies of public records. You may . Some records may be exempt from disclosureEnvironmental Resources Group (ERG)_Penny 48393 ty State Zi Emailpenny.dwoinen@ergrp.net	y Dwoinen
pay for costs incurred in retri Date of Request5/20/20 Address28003 Center Oal Stree Telephone248-773-7986 I am not requesting records of this request) and the City are <u>Harvey M. D. Marce</u> Requester's Signature	city of formation Act permits person eving or copying such records 013 Name ks Ct., Suite 106, Wixom, MI at br information relating to a cive parties.	relerk@a2gov.org is to request copies of public records. You may . Some records may be exempt from disclosureEnvironmental Resources Group (ERG)_Penny 48393 ty State Zi Emailpenny.dwoinen@ergrp.net	y Dwoinen
pay for costs incurred in retri Date of Request5/20/20 Address28003 Center Oal Stree Telephone248-773-7986 I am not requesting records of this request) and the City are <u>Hamy Manager</u> Requester s Signature Description of Records	city offermation Act permits person eving or copying such records 013 Name ks Ct., Suite 106, Wixom, MI at pr information relating to a cive parties. (please print)	relerk@a2gov.org is to request copies of public records. You may . Some records may be exempt from disclosureEnvironmental Resources Group (ERG)_Penny 48393 ty State Zi Emailpenny.dwoinen@ergrp.net il action in which I (or a person on whose behal	y Dwoinen ip If I am making
pay for costs incurred in retri Date of Request5/20/20 Address28003 Center Oal Stree Telephone248-773-7986 I am not requesting records of this request) and the City are <u>Many Manager</u> Requester's Signature Description of Records Describe, with specificity, th	city offermation Act permits person eving or copying such records 013Name	relerk@a2gov.org is to request copies of public records. You may . Some records may be exempt from disclosureEnvironmental Resources Group (ERG)_Penny 48393 ty State Zi Emailpenny.dwoinen@ergrp.net	y Dwoinen ip If I am making
pay for costs incurred in retri Date of Request5/20/20 Address28003 Center Oal Stree Telephone248-773-7986 I am not requesting records of this request) and the City are <u>Harry M. Argane</u> Requester's Signature Description of Records H Describe, with specificity, the identify the records you reque	city formation Act permits person eving or copying such records 013 Name ks Ct., Suite 106, Wixom, MI at br information relating to a cive parties. (please print) ne records you are requesting est and your request may be do	veleck@a2gov.org is to request copies of public records. You may . Some records may be exempt from disclosure. Environmental Resources Group (ERG)_Penny 48393 ty State Emailpenny.dwoinen@ergrp.net il action in which I (or a person on whose behal . If you are not sufficiently specific, it may be	y Dwoinen ip If I am making impossible to
pay for costs incurred in retri Date of Request5/20/20 Address28003 Center Oal Stree Telephone248-773-7986 I am not requesting records of this request) and the City are <u>Hawy Manager</u> Requester's Signature Description of Records H Describe, with specificity, the identify the records you request Any fire department records,	city formation Act permits person eving or copying such records 013 Name ks Ct., Suite 106, Wixom, MI at br information relating to a cive parties. (please print) ne records you are requesting est and your request may be do incident reports, chemical inv	velerk@a2gov.org is to request copies of public records. You may . Some records may be exempt from disclosure. Environmental Resources Group (ERG)_Penny 48393 ty State Emailpenny.dwoinen@ergrp.net il action in which I (or a person on whose behal . If you are not sufficiently specific, it may be nied. You may be contacted for clarification.	y Dwoinen ip If I am making impossible to n Arbor
pay for costs incurred in retri Date of Request5/20/20 Address28003 Center Oal Stree Telephone248-773-7986 I am not requesting records of this request) and the City are <u>Manual Manual</u> Requester(s Signature Description of Records Housing Commission Propert	city iformation Act permits person eving or copying such records 013 Name ks Ct., Suite 106, Wixom, MI at br information relating to a cive parties. (please print) he records you are requesting est and your request may be do incident reports, chemical inv ties: Baker Commons at 106 F	velerk@a2gov.org is to request copies of public records. You may . Some records may be exempt from disclosure. Environmental Resources Group (ERG)_Penny 48393 ty State Emailpenny.dwoinen@ergrp.net il action in which I (or a person on whose behal . If you are not sufficiently specific, it may be nied. You may be contacted for clarification. entories, inspection reports for the following Amageneous contacted for the following Ama	y Dwoinen ip If I am making impossible to n Arbor
pay for costs incurred in retri Date of Request5/20/20 Address28003 Center Oal Stree Telephone248-773-7986 I am not requesting records of this request) and the City are <u>Handy Manual</u> Requester's Signature Description of Records Housing Commission Propert at 1701 Green Road, Hikone a	city iformation Act permits person eving or copying such records 013 Name ks Ct., Suite 106, Wixom, MI at br information relating to a cive parties. (please print) he records you are requesting est and your request may be do incident reports, chemical inv ties: Baker Commons at 106 F at 2724 Hikone Road, and Ma anor (ab)	referk@a2gov.org is to request copies of public records. You may . Some records may be exempt from disclosure. _Environmental Resources Group (ERG)_Penny 48393 ty State Zi Emailpenny.dwoinen@ergrp.net il action in which I (or a person on whose behall . If you are not sufficiently specific, it may be nied. You may be contacted for clarification. entories, inspection reports for the following Analackard, Miller Manor at 727 Miller Ave, Green I ple Meadows at 800 S. Maple Road.	y Dwoinen ip If I am making impossible to n Arbor Baxter Court
pay for costs incurred in retri Date of Request5/20/20 Address28003 Center Oal Stree Telephone248-773-7986 I am not requesting records of this request) and the City are <u>Handy Manual</u> Requester's Signature Description of Records Housing Commission Propert at 1701 Green Road, Hikone a	city iformation Act permits person eving or copying such records 013 Name ks Ct., Suite 106, Wixom, MI at br information relating to a cive parties. (please print) he records you are requesting est and your request may be do incident reports, chemical inv ties: Baker Commons at 106 F at 2724 Hikone Road, and Ma anor (ab)	referk@a2gov.org is to request copies of public records. You may . Some records may be exempt from disclosure. Environmental Resources Group (ERG)_Penny 48393 ty State Emailpenny.dwoinen@ergrp.net il action in which I (or a person on whose behal . If you are not sufficiently specific, it may be nied. You may be contacted for clarification. entories, inspection reports for the following Ana ackard, Miller Manor at 727 Miller Ave, Green I ple Meadows at 800 S. Maple Road.	y Dwoinen ip If I am making impossible to n Arbor Baxter Court
pay for costs incurred in retri Date of Request5/20/20 Address28003 Center Oal Stree Telephone248-773-7986 I am not requesting records of this request) and the City are <u>Manual Manual</u> Requester's Signature Description of Records Housing Commission Propert at 1701 Green Road, Hikone a Fire Department Record Date of Incident	city iformation Act permits person eving or copying such records 013 Name ks Ct., Suite 106, Wixom, MI a br information relating to a cive parties. (please print) he records you are requesting est and your request may be do incident reports, chemical inv ties: Baker Commons at 106 F at 2724 Hikone Road, and Ma chor race ds (fill out only if requesting Name of person inve	referk@a2gov.org is to request copies of public records. You may . Some records may be exempt from disclosure. _Environmental Resources Group (ERG)_Penny 48393 ty State Zi Emailpenny.dwoinen@ergrp.net il action in which I (or a person on whose behall . If you are not sufficiently specific, it may be nied. You may be contacted for clarification. entories, inspection reports for the following Analackard, Miller Manor at 727 Miller Ave, Green I ple Meadows at 800 S. Maple Road.	y Dwoinen ip If I am making impossible to n Arbor Baxter Court i it]

	•		•		-	-
Photographs		Environmental Report		Other_		

Office Use	: Only	
FOIA#		
Due:	10-Day Extension	

Zip

🗸 Email

IXI Mail



FOIA Request Form

Freedom of Information Act

This form is for non-police records. For police records, contact the police records department.

Please submit to:	Ann Arbor City Clerk's Office
	301 E. Huron St., P.O. Box 8647
	Ann Arbor, MI 48107
	Tel: (734) 794-6140
	Fax: (734) 994-8296
	cityclerk@a2gov.org

The Michigan Freedom of Information Act permits persons to request copies of public records. You may be required to pay for costs incurred in retrieving or copying such records. Some records may be exempt from disclosure.

Date of Request 5/20/2013 Name Environmental Resources Group (ERG) Penny Dwoinen

Address 28003 Center Oaks Ct., Suite 106, Wixom, MI 48393 Street City

Telephone 248-773-7986

Email penny.dwoinen@ergrp.net_____

State

I am not requesting records or information relating to a civil action in which I (or a person on whose behalf I am making this request) and the City are parties.

Requester's Signature

Description of Records (please print)

Describe, with specificity, the records you are requesting. If you are not sufficiently specific, it may be impossible to identify the records you request and your request may be denied. You may be contacted for clarification.

Any fire department records, incident reports, chemical inventories, inspection reports for the following Ann Arbor

Housing Commission Properties: Baker Commons at 106 Packard, Miller Manor at 727 Miller Ave, Green Baxter Court

at 1701 Green Road, Hikone at 2724 Hikone Road, and Maple Meadows at 800 S. Maple Road.

Fire Department Records (fill out only if requesting records pertaining to a fire department incident)					
Date of Incident	Name of person involved				
Your relation to person involved					
Incident records requested:	NFIRS Basic Incident Report	Investigation Report			
Photographs	Environmental Report	Other			

You will receive a response within five business days, counted from the day after your request is received. Electronically transmitted requests are deemed received the day after they are sent. The City may, within the five business days, issue a notice extending the request for mot more than ten business days. If the estimated costs exceed \$50, you may be required to provide a deposit before your request will be fulfilled. You will be charged allowable fees under FOIA unless you provide documentation showing that you are receiving public assistance or are otherwise unable to pay due to indigence.

Please select how you would like to receive the requested records:

RECORDS WILL NOT BE RELEASED UNTIL FULL PAYMENT OF COSTS

Pick up



CITY OF ANN ARBOR, MICHIGAN

301 E. Huron Street, P.O. Box 8647, Ann Arbor, Michigan 48107-8647 Phone (734)794-6140 Fax (734)994-8296 www.a2gov.org

City Clerk

May 29, 2013

Penny Dwoinen 28003 Center Oaks Ct., Suite 106 Wixom, MI 48393 Via Email: <u>penny.dwoinen@ergrp.net</u>

Subject: Freedom of Information Act Request received May 21, 2013 13-168 Dwoinen

Dear Ms. Dwoinen:

I am responding to your request under the Michigan Freedom of Information Act received May 21, 2013 for any fire department records, incident reports, chemical inventories, inspection reports for the Ann Arbor Housing Commission properties: Baker Commons at 106 Packard, Miller Manor at 7272 Miller Ave, Green Baxter Court at 1701 Green Road, Hikone at 2724 Hikone Road, and Maple Meadows at 800 S. Maple Road your request is granted in part and denied in part. Your request is denied to the extent that some records do not exist.

The City does not warrant or guarantee the accuracy of the information provided. Rather, it provides the documents only to comply in good faith with the Michigan Freedom of Information Act, and not for any other purpose.

If you receive written notice that your request has been denied, in whole or in part, under Section 10 of the Act, you may, at your option either: (1) submit to the City Administrator a written appeal that specifically states the word "appeal" and identifies the reason(s) for reversal of the disclosure denial; or (2) file a lawsuit in the circuit court to compel the City's disclosure of the record. If after judicial review, the circuit court determines that the City has not complied with the Act, you may be awarded reasonable attorneys' fees and damages as specified under the Act.

If you have any questions concerning this response, please contact Jennifer Alexa, Deputy Clerk, at 734-794-6140.

Sincerely. Jacquel Beauchy

Jacqueline Beaudry City Clerk

ţ

and a second second

aran Barristan Ban Arrenda Ban Tra-Free Kerakan Araban, Arabarre Presidenta Araban, Arabarre Arranda Arranda Arranda

a three for the former and the second se

prijel. ä..... . 47 atu.

City of Ann Arbor

General Property Information

[Back to Non-Printer Friendly Version] [Send To Printer]

Parcel: 09-09-29-430-015 Unit: City of Ann Arbor Data Current As Of: 5/18/2013 12:49:07 AM

Property Address [collapse] 106 PACKARD ST Ann Arbor, MI 48104 **Owner Information** [collapse] Unit: CITY OF ANN ARBOR 09 HOUSING COMMISSION * PO BOX 8647 Ann Arbor, MI 48107 Taxpayer Information [collapse] SEE OWNER INFORMATION General Information for Tax Year 2013 [collapse] **Property Class: Assessed Value:** 095 - Exempt City of AA \$0 **School District:** 81010 - Ann Arbor Taxable Value: \$0 State Equalized Value: \$0 Map # N/A User Number Indx: Date of Last Name Chg: 10/22/2001 Date Filed: Notes: N/A **Census Block Group: Historical District:** N/A N/A **Principal Residence Exemption** June 1st Final 2014 0.0000 % 2013 0.0000 % 0.0000 % **Previous Year Info MBOR Assessed** Final S.E.V. Final Taxable 2012 \$0 \$0 \$0 2011 \$0 \$0 \$0 Land Information [collapse] Frontage Depth Lot 1: 0.00 Ft. 0.00 Ft. Lot 2: 0.00 Ft. 0.00 Ft. Lot 3: 0.00 Ft. 0.00 Ft. Total 0.00 Ft. Average Depth: 0.00 Ft. Frontage:

Total Acreage: Zoning Code:	0.00 PL		
Land Value: Land Improvements: Renaissance Zone: Renaissance Zone Expiration Date:	\$0 N/A NO	Mortgage Code: Lot Dimensions/Comments:	N/A

ECF Neighbor	hood Code:	099 - 099	exempt				
Legal Inform	mation for	09-09-29-430-	015 [collapse]				
LOTS 1 2 3 4 B5	5S R4E AND TH	HAT PRT OF LOTS 7	AND 8 S OF PACK	ARD ST B4S F	4E ANN ARE	OR LAND COMPAN	'S ADDITION
LOTS 1 2 3 4 B		HAT PRT OF LOTS 7	AND 8 S OF PACK	ARD ST B4S F	4E ANN ARE	OR LAND COMPAN	'S ADDITION
	mation	HAT PRT OF LOTS 7	AND 8 S OF PACK	ARD ST B4S F	4E ANN ARE	OR LAND COMPAN	'S ADDITION

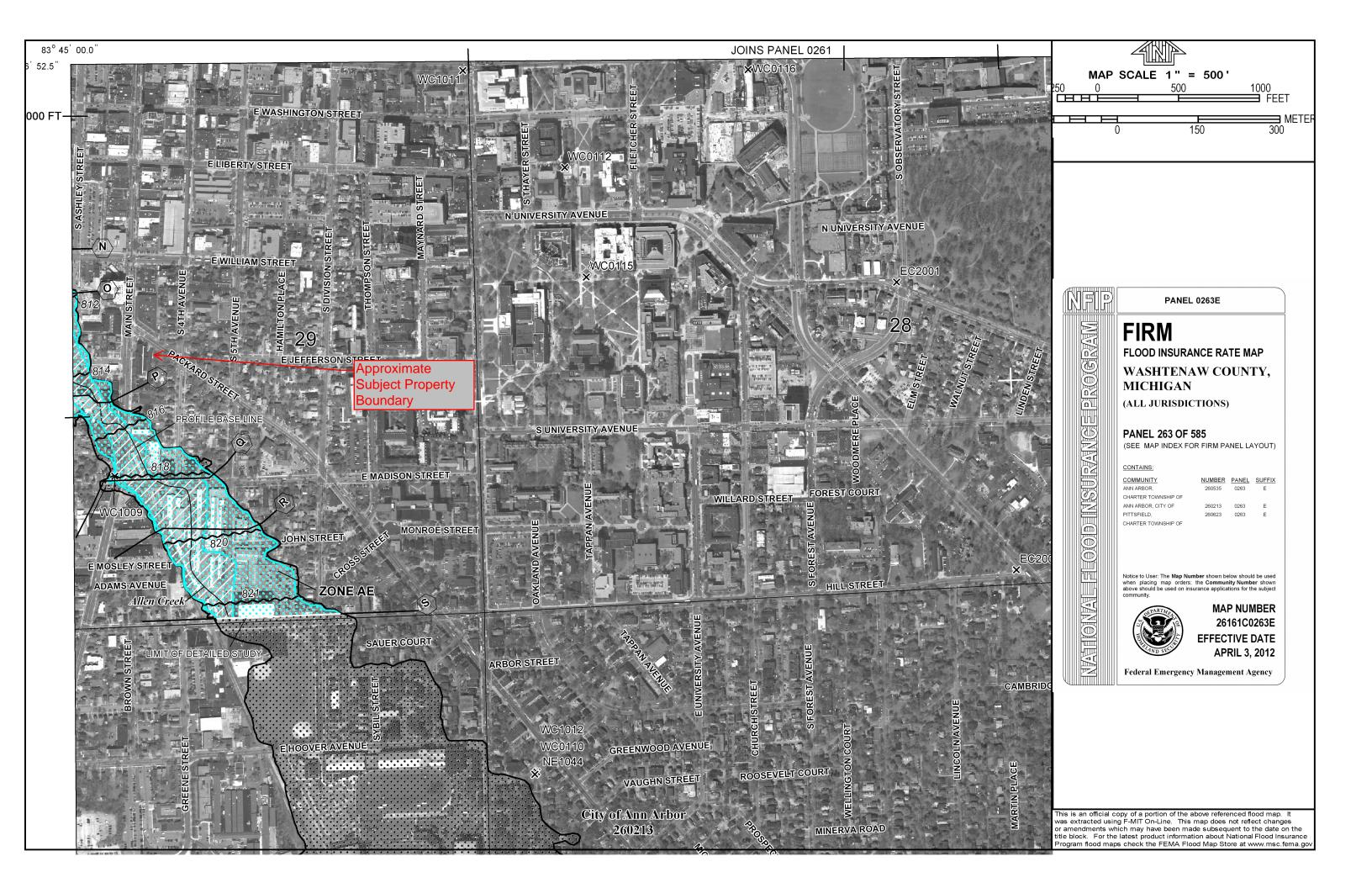
Building Information

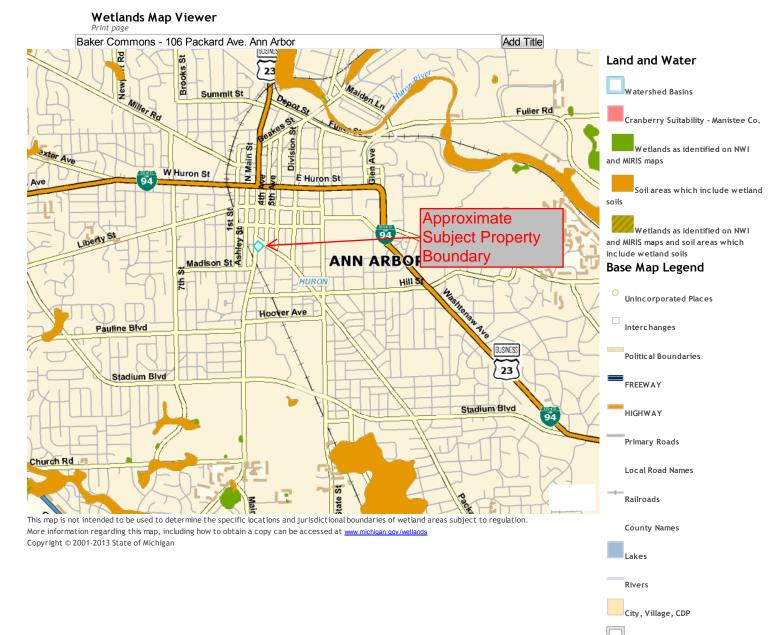
Yr Built	Est. TCV
Y	'r Built

****Disclaimer:** BS&A Software provides this Web Site as a way for municipalities to display information online and is not responsible for the content or accuracy of the data herein. This data is provided for reference only and WITHOUT WARRANTY of any kind, expressed or inferred. Please contact your local municipality if you believe there are errors in the data. <u>Privacy Policy</u>

SECTION 10.7

FEMA FIRMette Map MDEQ Wetland Map Noise Assessment Documentation EDR Vapor Encroachment Screen Report NEPA Report





County Boundaries

Worksheet A Site Evaluation

Noise Assessment Guidelines

Site Location		te a calenta en calendare			
106 Pack	ard St. Ann F	frbor, ,	Michigan		
	,				
Project Name					
Baker Co	MMONS				
Ann Ark	por, MI		, .		
Sponsor's Name	98949-0312-25042-04864-2544-0494-0-941-941-942-943-042-04-24-04-24-04-24-04-24-04-24-04-24-04-24-04-24-04-24-04	in a standard da a servera ser sa		Phone	
5. • Holdon - Holdon				1 none	
Street Address				City, State	
	Acceptability Category	DNL	Predicted for Operations in Year		
1. Roadway Noise	NA				
2. Aircraft Noise	acceptable	<45	2014	_	
·3. Railway Noise	normally unacceptable	72	2013	_	
Value of DNL for all no combination procedu	pise sources: (see page 3 for re)	72			

Final Site Evaluation (circle one)

Normally Unacceptable

Signature _____

Date _

Clip this worksheet to the top of a package containing Worksheets B-E and Workcharts 1-7 that are used in the site evaluations

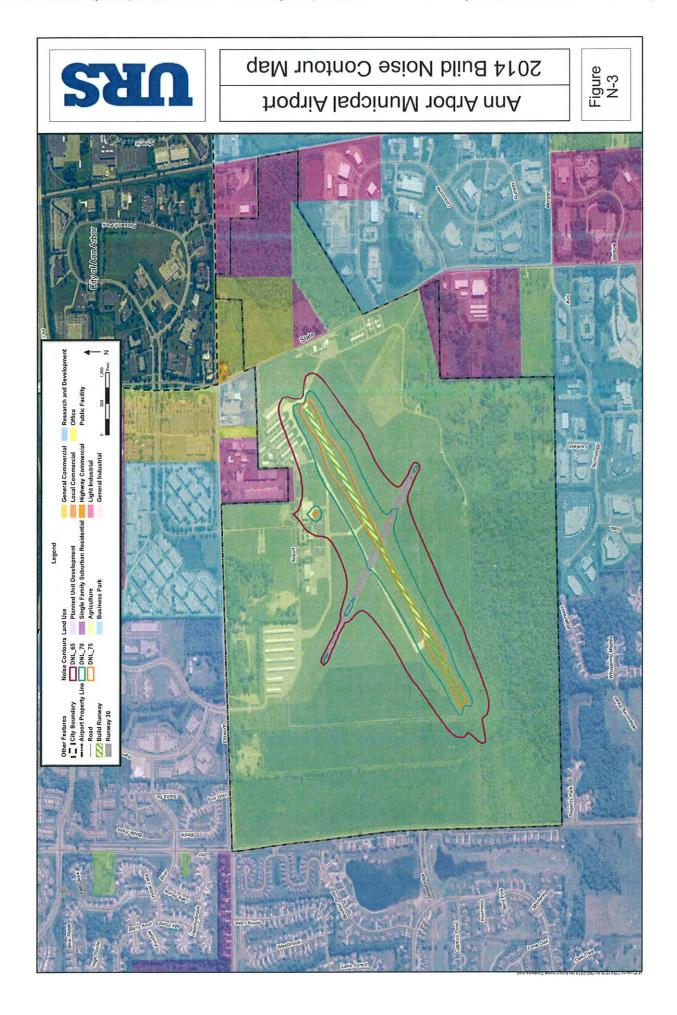
_

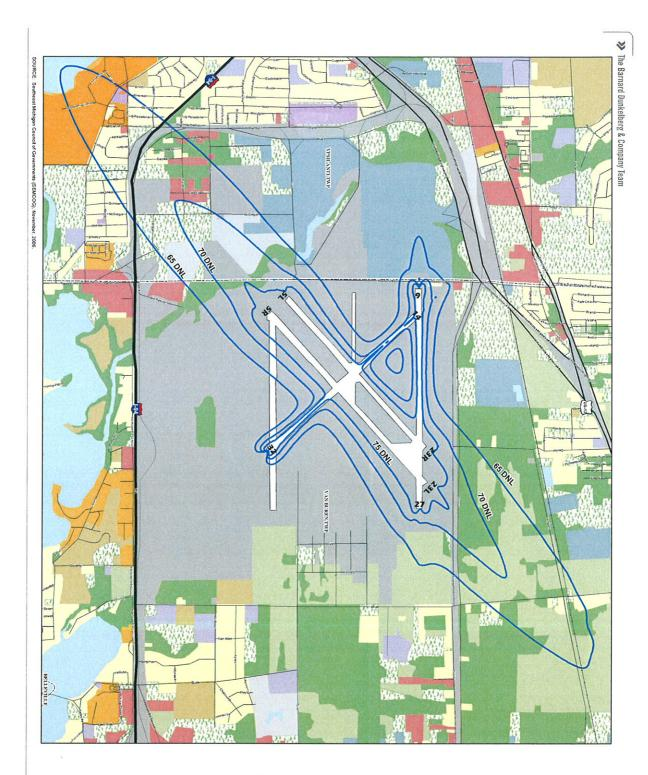
Worksheet B Aircraft Noise

-

Noise Assessment Guidelines

List all airports within 15 miles of the site:		10 :0		
1. Ann Arbor Municipal Airp	bort 3.4	+2 miles	to S.	
2. Willow Run Airport	10.	8 miles	to ESE	<i>.</i>
3				
Necessary Information:	Airport 1	Airport 2	Airport 3	
 Are DNL, NEF or CNR contours available? (yes/no) 	Ves_	Yes		-
 Any supersonic aircraft operations? (yes/no) 	No	No		
3. Estimating approximate contours from Figure 3:				
a. number of nighttime jet operations				-
b. number of daytime jet operations				n na ser an 19
c. effective number of operations				ge the dire
(10 times a + b) d. distance A for 65 dB				1
70dB				્રાંગ ગામના ગ
75 dB				
				- इन्द्रायका की संदर्भ की
e. distance B for 65 dB				- Andre i Martini
70 dB				
75 dB				
4. Estimating DNL from Table 2:				i e se constante e s
a. distance from 65 dB contour to flight path, D ¹				-
b. distance from NAL to flight path, D ²				-
c. D^2 divided by D^1				ala series de la serie de la s
d. DNL	245	245		see DNL Contour Maps
5. Operations projected for what year?	2014	2019	5	-
6. Total DNL from all airports		<45		
				B
Signed				Date







1.9

Worksheet C Roadway Noise	Page 1				Noise Assessment Guidelines
List all major roads within 1000 feet of the site:					naaraanan ahaan ka ahaan ka
1. None	· · · · · · · · · · · · · · · · · · ·				
2			·····		
3					
4.					
Necessary Information	Road 1	Road 2	Road 3	Road 4	
 Distance in feet from the NAL to the edge of the road 					
a. nearest lane	<u></u>			. <u></u>	
b. farthest lane	<u></u>			•	
c. average (effective distance)	<u> </u>				
2. Distance to stop sign	<u> </u>				
3. Road gradient in percent			····· ·····		
4. Average speed in mph					
a. Automobiles					
b. heavy trucks - uphill					
c. heavy trucks - downhill					
5. 24 hour average number of automobiles and medium trucks in both directions (ADT)					
a. automobiles			<u></u>		
b. medium trucks				<u></u>	
c. effective ADT (a + (10xb))		~~~			
6. 24 hour average number of heavy trucks					
a. uphili	<u></u>		<u></u>		
b. downhill		<u> </u>			
c. total					
7. Fraction of nighttime traffic (10 p.m. to 7 a.m.)					
8. Traffic projected for what year?			av		

.

Worksheet D Railway Noise

Page 1

Noise Assessment Guidelines

List All Railways within 3000 feet of the site:			
1. Ann Arbor Railroad -	280 fee-	t to we	st
ź			
3			
Necessary Information:	Railway No. 1	Railway No. 2	Railway No. 3
1. Distance in feet from the NAL to the railway track	. 280		
2. Number of trains in 24 hours:			
a. diesel	4	-	
b. electrified	0		
 Fraction of operations occuring at night (10 p.m 7 a.m.): 	_ 50 %.		
. Number of diesel locomotives per train:	2		
i. Number of rail cars per train:			
a. diesel trains	30		
b. electrified trains	NA		
. Average train speed:	lomp	h	
. Is track welded or bolted?	bolkd		
Are whistles or horns required for grade crossings?	yes		

30

HUD > Program Offices > Community Planning and Development > Environment > DNL Calculator

Site DNL Calculator

For more information on using the noise calculator, to access the user guidebook, or send comments, please visit the following page:

Day/Night Noise Level Electronic Assessment Tool

Guidelines:

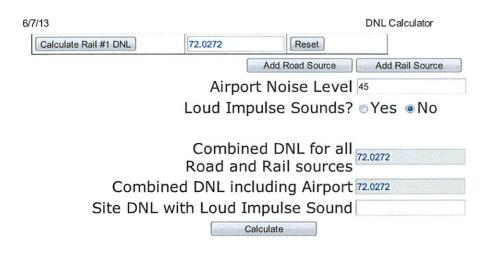
- To display the Road and/or Rail DNL calculator(s), click on the "Add Road Source" and/or "Add Rail Source" button(s) below.
- All Road and Rail input values must be positive nondecimal numbers.
- All Road and/or Rail DNL value(s) must be calculated separately before calculating the Site DNL.
- All checkboxes that apply must be checked for vehicles and trains in the tables' headers.
- Note #1: Tooltips, containing field specific information, have been added in this tool and may be accessed by hovering over all the respective data fields (site identification, roadway and railway assessment, DNL calculation results, roadway and railway input variables) with the mouse.
- Note #2: DNL Calculator assumes roadway data is always entered.

Site ID	Baker Commons	
Record Date	06/07/2013	x 🗧 🔻

User's Name Environmental Reources Group

12 A 任 所 作		
Train Type	Electric	Diesel 🔽
Effective Distance		280
Average Train Speed		10
Engines per Train		2
Railwaycars per Train		30
Average Train Operations (ATO)		4
Night Fraction of ATO		50
Railwaywhistles or horns?	Yes: No:)	Yes: No:
Bolted Tracks?	Yes: No: 1	Yes: No: 🗆
Train DNL		72.0272

portal.hud.gov/hudportal/HUD?src=/program_offices/comm_planning/environment/dnlcalculatortool



Mitigation Options

If your site DNL is in Excess of 65 decibels, your options are:

- No Action Alternative Cancel the project at this location <u>DNL Calculator</u>
- Other Reasonable Alternatives

Choose an alternate site DNL Calculator

- Mitigation
 - Contact your Field or Regional Environmental Officer - <u>Environmental Contacts</u>
 - **Increase mitigation in the building walls** (only effective if no outdoor, noise sensitive areas).
 - Reconfigure the site plan to increase the distance between the noise source and noise-sensitive uses <u>DNL Calculator</u>
 - Incorporate natural or man-made barriers. See <u>The</u> <u>Noise Guidebook</u>
 - **Construct noise barrier.** See the **Barrier Performance Module**

Refresh

TO

Baker Commons

106 Packard Ann Arbor, MI 48104

Inquiry Number: 3594421.8s June 25, 2013

EDR Vapor Encroachment Screen

Prepared using EDR's Vapor Encroachment Worksheet



440 Wheelers Farms Road Milford, CT 06461 Toll Free: 800.352.0050 www.edrnet.com

TABLE OF CONTENTS

SECTION

PAGE

Executive Summary	ES1
Primary Map	2
Secondary Map	3
Aerial Photography	4
Map Findings	5
Record Sources and Currency	GR-1

Thank you for your business. Please contact EDR at 1-800-352-0050 with any questions or comments.

Disclaimer - Copyright and Trademark Notice

The EDR Vapor Encroachment Worksheet enables EDR's customers to make certain online modifications that effects maps, text and calculations contained in this Report. As a result, maps, text and calculations contained in this Report may have been so modified. EDR has not taken any action to verify any such modifications, and this report and the findings set forth herein must be read in light of this fact. Environmental Data Resources shall not be responsible for any customer's decision to include or not include in any final report any records determined to be within the relevant minimum search distances.

This report contains information obtained from a variety of public and other sources reasonably available to Environmental Data Resources, Inc. It cannot be concluded from this Report that coverage information for the target and surrounding properties does not exist from other sources. NO WARRANTY EXPRESSED OR IMPLIED, IS MADE WHATSOEVER IN CONNECTION WITH THIS REPORT. ENVIRONMENTAL DATA RESOURCES, INC. SPECIFICALLY DISCLAIMS THE MAKING OF ANYSUCH WARRANTIES, INCLUDING WITHOUT LIMITATION, MERCHANTABILITY OR FITNESS FOR A PARTICULAR USE OR PURPOSE. ALL RISK IS ASSUMED BY THE USER. IN NO EVENT SHALL ENVIRONMENTAL DATA RESOURCES, INC. BE LIABLE TO ANYONE, WHETHER ARISING OUT OF ERRORS OR OMISSIONS, NEGLIGENCE, ACCIDENT OR ANY OTHER CAUSE, FOR ANY LOSS OR DAMAGE, INCLUDING, WITHOUT LIMITATION, SPECIAL, INCIDENTAL, CONSEQUENTIAL, OR EXEMPLARY DAMAGES.ANY LIABILITY ON THE PART OF ENVIRONMENTAL DATA RESOURCES, INC. IS STRICTLY LIMITED TO A REFUND OF THE AMOUNT PAID FOR THIS REPORT. Purchaser accepts this report "AS IS". Any analyses, estimates, ratings, or risk codes provided in this report are provided for illustrative purposes only, and are not intended to provide, nor should they be interpreted as providing any facts regarding, or prediction or forecast of, any environmental risk for any property. Only a Phase I Environmental Site Assesment performed by an environmental professional can produce information regarding the environmental risk for any property. Additionally, the information provided in this Report is not to be construed as legal advice.

Copyright 2013 by Environmental Data Resources, Inc. All rights reserved. Reproduction in any media or format, in whole or in part, of any report or map of Environmental Data Resources, Inc., or its affiliates, is prohibited without prior written permission.

EDR and its logos (including Sanborn and Sanborn Map) are trademarks of Environmental Data Resources, Inc. or its affiliates. All other trademarks used herein are the property of their respective owners.

A search of available environmental records was conducted by Environmental Data Resources, Inc (EDR). The report was designed to assist parties seeking to meet the search requirements of the ASTM Standard Practice for Assessment of Vapor Encroachment into Structures on Property Involved in Real Estate Transactions (E 2600-10).

		Su	nmar	У
STANDARD ENVIRONMENTAL RECORDS	Maximum Search Distance*	property	1/10	1/10 - 1/3
Federal NPL	0.333	0	0	0
Federal CERCLIS	0.333	0	0	0
Federal RCRA CORRACTS facilities list	0.333	0	0	0
Federal RCRA TSD facilities list	0.333	0	0	0
Federal RCRA generators list	property	0	-	-
Federal institutional controls / engineering controls registries	0.333	0	0	0
Federal ERNS list	property	0	-	-
State and tribal - equivalent NPL	not searched	-	-	-
State and tribal - equivalent CERCLIS	0.333	0	0	0
State and tribal landfill / solid waste disposal	0.5	0	0	0
State and tribal leaking storage tank lists	0.333	0	2	0
State and tribal registered storage tank lists	property	0	-	-
State and tribal institutional control / engineering control registries	property	0	-	-
State and tribal voluntary cleanup sites	0.333	0	0	0
State and tribal Brownfields sites	0.333	0	0	0
Other Standard Environmental Records	0.333	0	1	0

HISTORICAL USE RECORDS

Former manufactured Gas Plants	0.333	0	0	0
Historical Gas Stations	0.25	0	2	0
Historical Dry Cleaners	0.25	0	0	0

*Each category may include several separate databases, each having a different search distance. For each category, the table reports the maximum search distance applied. See the section 'Record Sources and Currency' for information on individual databases.

Cummons

TARGET PROPERTY INFORMATION

ADDRESS

BAKER COMMONS 106 PACKARD ANN ARBOR, MI 48104

COORDINATES

Latitude (North):	42.2767 - 42° 16′ 36.11664″
Longitude (West):	83.7486 - 83° 44′ 54.94629″
Elevation:	838 ft. above sea level

PHYSICAL SETTING INFORMATION

Flood Zone:	Not Available
NWI Wetlands:	YES

AQUIFLOW®

Search Radius: 0.333 Mile.

Map ID Direction Distance Elevation			Database	EDR ID Number
1 North < 1/10 mile Higher	Site ID: Groundwater Flow: Shallowest Water Table Depth: Deepest Water Table Depth: Average Water Table Depth: Date:	810318 ENE 20 112 Not Reported 12/1991	AQUIFLOW	39436
2 NNW 1/10 - 1/3 mile Lower	Site ID: Groundwater Flow: Shallowest Water Table Depth: Deepest Water Table Depth: Average Water Table Depth: Date:	810148 NNW Not Reported Not Reported 6 04/23/1996	AQUIFLOW	45873
1G NNW 1/10 - 1/3 mile Lower	Site ID: Groundwater Flow: Shallowest Water Table Depth: Deepest Water Table Depth: Average Water Table Depth: Date:	810148 NNW Not Reported Not Reported 6 04/23/1996	AQUIFLOW	45873
2G North < 1/10 mile Lower	Site ID: Groundwater Flow: Shallowest Water Table Depth: Deepest Water Table Depth: Average Water Table Depth: Date:	810318 ENE 20 112 Not Reported 12/1991	AQUIFLOW	39436

DOMINANT SOIL COMPOSITION IN GENERAL AREA OF TARGET PROPERTY

The U.S. Department of Agriculture's (USDA) Soil Conservation Service (SCS) leads the National Cooperative Soil Survey (NCSS) and is responsible for collecting, storing, maintaining and distributing soil survey information for privately owned lands in the United States. A soil map in a soil survey is a representation of soil patterns in a landscape. Soil maps for STATSGO are compiled by generalizing more detailed (SSURGO) soil survey maps. The following information is based on Soil Conservation Service STATSGO data.

Soil Component Name:	BOYER
Soil Surface Texture:	sandy loam
Hydrologic Group:	Class B - Moderate infiltration rates. Deep and moderately deep, moderately well and well drained soils with moderately coarse textures.
Soil Drainage Class:	Well drained. Soils have intermediate water holding capacity. Depth to water table is more than 6 feet.
Hydric Status:	Hydric Status: Soil does not meet the requirements for a hydric soil.
Corrosion Potential - Uncoated Steel:	LOW
Depth to Bedrock Min:	> 60 inches
Depth to Bedrock Max:	> 60 inches

Soil Layer Information							
	Bou	Indary		Classification			
Layer	Upper	Lower	Soil Texture Class	AASHTO Group	Unified Soil	Permeability Rate (in/hr)	Soil Reaction (pH)
1	0 inches	7 inches	sandy loam	Granular materials (35 pct. or less passing No. 200), Silty, or Clayey Gravel and Sand.	COARSE-GRAINED SOILS, Sands, Sands with fines, Silty Sand.	Max: 6.00 Min: 2.00	Max: 7.30 Min: 5.60
2	7 inches	18 inches	loamy sand	Granular materials (35 pct. or less passing No. 200), Silty, or Clayey Gravel and Sand.	COARSE-GRAINED SOILS, Sands, Sands with fines, Silty Sand.	Max: 6.00 Min: 2.00	Max: 7.30 Min: 5.60
3	18 inches	34 inches	sandy loam	Granular materials (35 pct. or less passing No. 200), Silty, or Clayey Gravel and Sand.	COARSE-GRAINED SOILS, Sands, Sands with fines, Clayey sand.	Max: 6.00 Min: 2.00	Max: 7.80 Min: 5.60
4	34 inches	60 inches	gravelly - sand	Granular materials (35 pct. or less passing No. 200), Stone Fragments, Gravel and Sand.	COARSE-GRAINED SOILS, Sands, Clean Sands, Poorly graded sand.	Max: 20.00 Min: 20.00	Max: 8.40 Min: 7.40

OTHER SOIL TYPES IN AREA

Based on Soil Conservation Service STATSGO data, the following additional subordinant soil types may appear within the general area of target property.

Soil Surface Textures:	loamy sand muck loam
Surficial Soil Types:	loamy sand muck loam
Shallow Soil Types:	silty clay loam sandy loam clay loam
Deeper Soil Types:	sand sand and gravel stratified clay loam loam coarse sand muck


SEARCH RESULTS

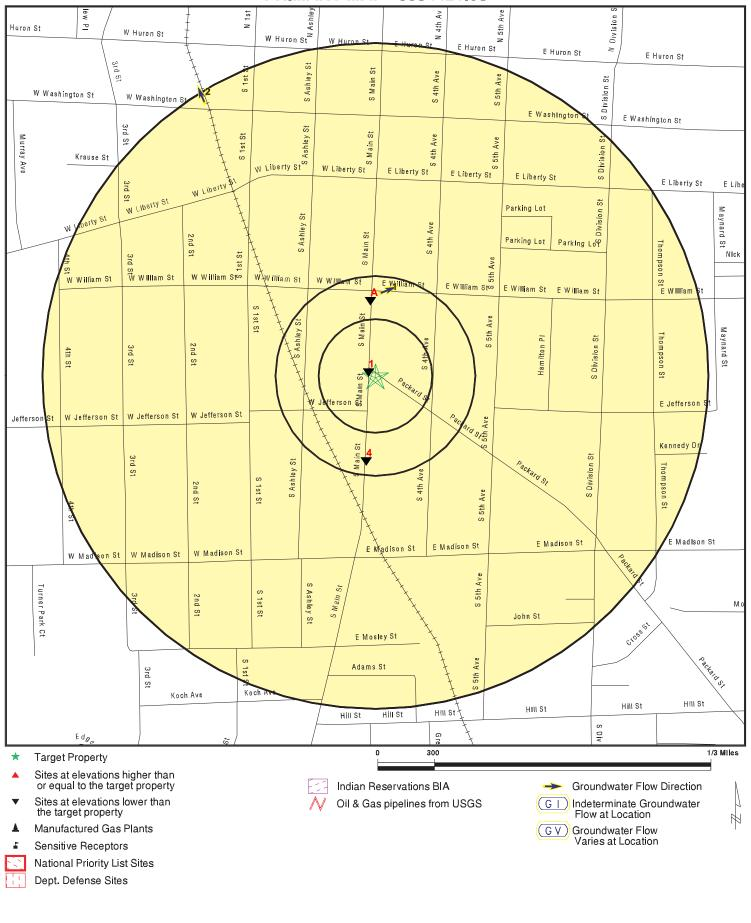
Unmappable (orphan) sites are not considered in the foregoing analysis.

STANDARD ENVIRONMENTAL RECORDS

Name	Address	Dist/Dir	Map ID	Page
MAIN STREET GAS STATION UST: State and tribal registered storage tank lists LUST: State and tribal leaking storage tank lists	428 SOUTH MAIN	<1/10 WNW	▼ 1	11
EMRE FUEL INC RCRA-CESQG: Federal RCRA generators list FINDS: Other Standard Environmental Records UST: State and tribal registered storage tank lists LUST: State and tribal leaking storage tank lists WDS: Other Standard Environmental Records	402 S MAIN ST	<1/10 N	▼ A2	14
Name	Address	Dist/Dir	Map ID	Page
402 S MAIN ST EDR US Hist Auto Stat: Historical Gas Stations	402 S MAIN ST	<1/10 N	▼ A3	20
521 S MAIN ST	521 S MAIN ST	<1/10 S	▼4	21

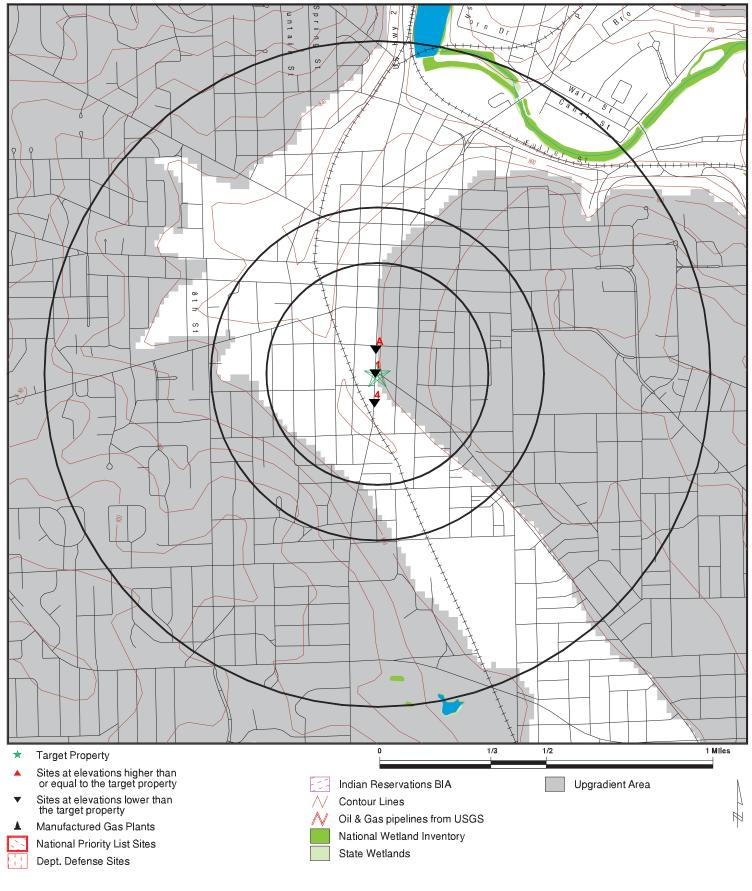
EDR US Hist Auto Stat: Historical Gas Stations






SITE NAME: E ADDRESS: 1			Environmental Resources Group, Inc. Penny M. Dwoinen
/	Ann Arbor MI 48104	INQUIRY #:	3594421.8s
LAT/LONG: 4	42.2767 / 83.7486	DATE:	May 01, 2013 9:26 pm

SECONDARY MAP - 3594421.8s



AERIAL PHOTOGRAPHY - 3594421.8s



SITE NAME: Baker Commons ADDRESS: 106 Packard Ann Arbor MI 48104 LAT/LONG: 42.2767 / 83.7486

CONTACT: INQUIRY #:	Environmental Resources Group, Inc. Penny M. Dwoinen 3594421.8s May 01, 2013 9:27 pm
------------------------	---

Ħ

Copyright © 2013 EDR, Inc. © 2010 Tele Atlas Rel. 07/2009.

MAP FINDINGS

LEGEND

FACILITY NAME FACILITY ADDRESS, CITY, ST, ZIP EDR SITE ID NUMBER			
▼ MAP ID#	Direction Distance Range Relative Elevation	(Distance feet / miles) Feet Above Sea Level	ASTM 2600 Record Sources found in this report. Each database searched has been assigned to one or more categories. For detailed information about categorization, see the section of the report Records Searched and Currency.
Worksheet: Comments:			

Comments may be added on the online Vapor Encroachment Worksheet.

DATABASE ACRONYM: Applicable categories (A hoverbox with database description).

MAIN STREET (428 SOUTH MA	GAS STATION IN, ANN ARBOR, MI, 48107	7	U000266408
- 1	WNW <1/10	(44 ft. / 0.008 mi.)	State and tribal leaking storage tank lists State and tribal registered storage tank lists
▼1	1 ft. Lower Elevation	837 ft. Above Sea Level	
Worksheet:			
Impact on Target I Conditions:	Property: VEC Exists		

Chemicals of Concern: YES

Petroleum Hydrocarbon Chemicals of Concern: YES

Groundwater Flow Gradient:

Upgradient or Indeterminate: YES

UST: State and tribal registered storage tank lists

Facility ID:	00033752
Facility Type:	CLOSED
Latitude:	42.27729
Longitude:	-83.74899
Owner Name:	CITY OF ANN ARBOR
Owner Address:	PO BOX 8647 100 N FIFTH AVE
Owner City,St,Zip:	ANN ARBOR, MI 48107
Owner Country:	USA
Owner Contact:	Not Reported
Owner Phone:	(734) 794-6000
Contact:	DANIEL J. CULLEN
Contact Phone:	(734) 994-6696
Date of Collection:	01/11/2001
Accuracy:	100
Accuracy Value Unit:	FEET
Horizontal Datum:	NAD83

MAIN STREET GAS STATION, 428 SOUTH MAIN, ANN ARBOR, MI 48107 (Continued)

1

Source: Point Line Area: Desc Category: Method of Collection:	
Tank ID: Tank Status: Capacity: Install Date: Product: Remove Date: Tank Release Detection: Pipe Realease Detection: Piping Material: Piping Type: Construction Material: Impressed Device:	
Tank ID: Tank Status: Capacity: Install Date: Product: Remove Date: Tank Release Detection: Pipe Realease Detection: Piping Material: Piping Type: Construction Material:	
Impressed Device:	

Tank Status: Capacity: Install Date: Product: Remove Date: Tank Release Detection: Pipe Realease Detection: Piping Material: Piping Type: Construction Material: Impressed Device:

Tank ID: Tank Status:

Capacity: Install Date: Product: STATE OF MICHIGAN POINT Plant Entrance (Freight) Address Matching-House Number

Removed from Ground

5000 Not Reported UNK 02/14/1992 Not Reported Not Reported Unknown Not Reported Asphalt Coated or Bare Steel No

2

Removed from Ground 1500

Not Reported UNK 02/14/1992 Not Reported Not Reported Unknown Not Reported Asphalt Coated or Bare Steel No

3 Removed from Ground 1500 Not Reported UNKNOWN 02/14/1992 Not Reported Not Reported Unknown Not Reported Unknown Not Reported

4

Removed from Ground 1500 Not Reported UNKNOWN

MAIN STREET GAS STATION, 428 SOUTH MAIN, ANN ARBOR, MI 48107 (Continued)

Remove Date:	02/14/1992
Tank Release Detection:	Not Reported
Pipe Realease Detection:	Not Reported
Piping Material:	Unknown
Piping Type:	Not Reported
Construction Material:	Unknown
Impressed Device:	No

LUST: State and tribal leaking storage tank lists \blacksquare

Facility ID:	00033752
Source:	STATE OF MICHIGAN
Owner Name:	City of Ann Arbor
Owner Address:	PO Box 8647 100 N Fifth Ave
Owner City,St,Zip:	Ann Arbor, MI 48107
Owner Contact:	Not Reported
Owner Phone:	(734) 794-6000
Country:	USA
District:	Jackson District Office
Site Name:	Main Street Gas Station
Latitude:	42.27729
Longitude:	-83.74899
Date of Collection:	01/11/2001
Method of Collection:	Address Matching-House Number
Accuracy:	100
Accuracy Value Unit:	FEET
Horizontal Data:	NAD83
Point Line Area:	POINT
Desc Category:	Plant Entrance (Freight)
Leak Number:	C-2113-91
Release Date:	10/18/1991
Substance Released:	Unknown,Unknown
Release Status:	Closed
Release Closed Date:	09/21/1992

	N <1/10	(402 ft. / 0.076 mi.)	Federal RCRA generators list	
▼ A2	1 ft. Lower Elevation	837 ft. Above Sea Level	 State and tribal leaking storage tank lists State and tribal registered storage tank lists Other Standard Environmental Records 	
Norksheet:				
mpact on Target Pi Conditions:	roperty: VEC Exists			
Chemicals of Conc Groundwater Flow (
Upgradient or Inde				
opgradient of inde				
CRA-CESQG: Fede	ral RCRA generators list			
Date form recei	ved by agency:	12/31/2001		
Facility name:		EMRE FUEL INC		
Facility address	:	402 S MAIN ST		
		ANN ARBOR, MI 48104		
EPA ID:		MID985607720		
Contact:		NABIL HASSAN		
Contact address:		402 S MAIN ST		
		ANN ARBOR, MI 48104		
Contact country	<i>r</i> :	US		
Contact telepho	one:	(313) 761-1170		
Contact email:		Not Reported		
EPA Region:		05		
Classification:		Conditionally Exempt Small Quantit	•	
Description:		or less of hazardous waste at any ti calendar month, and accumulates a less of any residue or contaminated into or on any land or water, of acut or contaminated soil, waste or other water, of acutely hazardous waste; or less of acutely hazardous waste; or	of hazardous waste per calendar month, and accumulates 1000 me; or generates 1 kg or less of acutely hazardous waste per it any time: 1 kg or less of acutely hazardous waste; or 100 kg soil, waste or other debris resulting from the cleanup of a spill ely hazardous waste; or generates 100 kg or less of any residu during any calendar month, and accumulates at any time: 1 kg 100 kg or less of any residue or contaminated soil, waste or oi a spill, into or on any land or water, of acutely hazardous wast	
wner/Operator Sum	imary:			
Owner/operator	name:	AMOCO OIL CO		
Owner/operator		Not Reported		
Owner/operator		Not Reported		
Owner/operator	telephone:	Not Reported		
Legal status:	r Turnoi	Private		
Owner/Operato Owner/Op start		Operator 06/07/2001		
Owner/Op end		Not Reported		
Owner/operator		AMOCO OIL CO		
Owner/operator	address:	Not Reported		

Owner/operator telephone:	Not Reported
Legal status:	Private
Owner/Operator Type:	Owner
Owner/Op start date:	06/07/2001
Owner/Op end date:	Not Reported

Handler Activities Summary:

U.S. importer of hazardous waste:	No
Mixed waste (haz. and radioactive):	No
Recycler of hazardous waste:	No
Transporter of hazardous waste:	No
Treater, storer or disposer of HW:	No
Underground injection activity:	No
On-site burner exemption:	No
Furnace exemption:	No
Used oil fuel burner:	No
Used oil processor:	No
User oil refiner:	No
Used oil fuel marketer to burner:	No
Used oil Specification marketer:	No
Used oil transfer facility:	No
Used oil transporter:	No

Historical Generators:

Date form received by agency:	08/08/2001
Facility name:	EMRE FUEL INC
Classification:	Small Quantity Generator
Date form received by agency:	03/05/1991
Facility name:	EMRE FUEL INC
Classification:	Small Quantity Generator
Date form received by agency:	01/01/1980
Facility name:	EMRE FUEL INC
Classification:	Not a generator, verified

Hazardous Waste Summary:

Waste code:	D001
Waste name:	IGNITABLE HAZARDOUS WASTES ARE THOSE WASTES WHICH HAVE A FLASHPOINT OF LESS THAN 140 DEGREES FAHRENHEIT AS DETERMINED BY A PENSKY-MARTENS CLOSED CUP FLASH POINT TESTER. ANOTHER METHOD OF DETERMINING THE FLASH POINT OF A WASTE IS TO REVIEW THE MATERIAL SAFETY DATA SHEET, WHICH CAN BE OBTAINED FROM THE MANUFACTURER OR DISTRIBUTOR OF THE MATERIAL. LACQUER THINNER IS AN EXAMPLE OF A COMMONLY USED SOLVENT WHICH WOULD BE CONSIDERED AS

Violation Status:

No violations found

 \equiv

IGNITABLE HAZARDOUS WASTE.

FINDS: Other Standard Environmental Records

Registry ID:

110003653877

Environmental Interest/Information System:

RCRAInfo is a national information system that supports the Resource Conservation and Recovery Act (RCRA) program through the tracking of events and activities related to facilities that generate, transport, and treat, store, or dispose of hazardous waste. RCRAInfo allows RCRA program staff to track the notification, permit, compliance, and corrective action activities required under RCRA.

UST: State and tribal registered storage tank lists

Facility ID:	00005811
Facility Type:	ACTIVE
Latitude:	42.27782
Longitude:	-83.74921
Owner Name:	EMRE FUEL INC
Owner Address:	402 S MAIN ST
Owner City,St,Zip:	ANN ARBOR, MI 48104
Owner Country:	USA
Owner Contact:	Not Reported
Owner Phone:	(734) 766-1170
Contact:	John Abed
Contact Phone:	(734) 761-1170
Date of Collection:	05/03/2002
Accuracy:	10
Accuracy Value Unit:	METERS
Horizontal Datum:	NAD83
Source:	STATE OF MICHIGAN
Point Line Area:	POINT
Desc Category:	Plant Entrance (Freight)
Method of Collection:	GPS Code Meas. Standard Positioning Service SA Off
Tank ID:	1
Talik ID.	
Tank Status:	Removed from Ground
	Removed from Ground 550
Tank Status:	
Tank Status: Capacity:	550
Tank Status: Capacity: Install Date:	550 04/28/1970
Tank Status: Capacity: Install Date: Product:	550 04/28/1970 Used Oil
Tank Status: Capacity: Install Date: Product: Remove Date:	550 04/28/1970 Used Oil 10/25/1991
Tank Status: Capacity: Install Date: Product: Remove Date: Tank Release Detection:	550 04/28/1970 Used Oil 10/25/1991 Not Reported
Tank Status:Capacity:Install Date:Product:Remove Date:Tank Release Detection:Pipe Realease Detection:	550 04/28/1970 Used Oil 10/25/1991 Not Reported Not Reported Galvanized Steel Not Reported
Tank Status:Capacity:Install Date:Product:Remove Date:Tank Release Detection:Pipe Realease Detection:Piping Material:	550 04/28/1970 Used Oil 10/25/1991 Not Reported Not Reported Galvanized Steel
Tank Status:Capacity:Install Date:Product:Remove Date:Tank Release Detection:Pipe Realease Detection:Piping Material:Piping Type:	550 04/28/1970 Used Oil 10/25/1991 Not Reported Not Reported Galvanized Steel Not Reported
Tank Status:Capacity:Install Date:Product:Remove Date:Tank Release Detection:Pipe Realease Detection:Piping Material:Piping Type:Construction Material:	550 04/28/1970 Used Oil 10/25/1991 Not Reported Not Reported Galvanized Steel Not Reported Asphalt Coated or Bare Steel
Tank Status:Capacity:Install Date:Product:Remove Date:Tank Release Detection:Pipe Realease Detection:Piping Material:Piping Type:Construction Material:Impressed Device:	550 04/28/1970 Used Oil 10/25/1991 Not Reported Not Reported Galvanized Steel Not Reported Asphalt Coated or Bare Steel No
Tank Status:Capacity:Install Date:Product:Remove Date:Tank Release Detection:Pipe Realease Detection:Piping Material:Piping Type:Construction Material:Impressed Device:Tank ID:	550 04/28/1970 Used Oil 10/25/1991 Not Reported Not Reported Galvanized Steel Not Reported Asphalt Coated or Bare Steel No
Tank Status: Capacity: Install Date: Product: Remove Date: Tank Release Detection: Pipe Realease Detection: Piping Material: Piping Type: Construction Material: Impressed Device: Tank ID: Tank Status:	550 04/28/1970 Used Oil 10/25/1991 Not Reported Not Reported Galvanized Steel Not Reported Asphalt Coated or Bare Steel No
Tank Status:Capacity:Install Date:Product:Remove Date:Tank Release Detection:Pipe Realease Detection:Piping Material:Piping Type:Construction Material:Impressed Device:Tank ID:Tank Status:Capacity:	550 04/28/1970 Used Oil 10/25/1991 Not Reported Not Reported Galvanized Steel Not Reported Asphalt Coated or Bare Steel No 2 Removed from Ground 8000
Tank Status:Capacity:Install Date:Product:Remove Date:Tank Release Detection:Pipe Realease Detection:Piping Material:Piping Type:Construction Material:Impressed Device:Tank ID:Tank Status:Capacity:Install Date:	550 04/28/1970 Used Oil 10/25/1991 Not Reported Not Reported Galvanized Steel Not Reported Asphalt Coated or Bare Steel No 2 Removed from Ground 8000 04/28/1970

Tank Release Detection:		
Pipe Realease Detection:		
Piping Material:		
Piping Type:		
Construction Material:		
Impressed Device:		

Tank ID: **Tank Status:** Capacity: Install Date: Product: Remove Date: Tank Release Detection: Pipe Realease Detection: Piping Material: Piping Type: Construction Material: Impressed Device:

Tank ID:

Tank Status: Capacity: Install Date: Product: Remove Date: Tank Release Detection: Pipe Realease Detection: Piping Material: Piping Type: Construction Material: Impressed Device:

Tank ID: Tank Status:

Capacity: Install Date: Product: Remove Date: Tank Release Detection: Pipe Realease Detection: Piping Material: Piping Type: Construction Material: Impressed Device:

Tank ID: Tank Status: Capacity:

Not Reported Not Reported Galvanized Steel Not Reported Asphalt Coated or Bare Steel No

3

Removed from Ground

12000 04/28/1970 Gasoline 10/25/1991 Not Reported Not Reported Galvanized Steel Not Reported Asphalt Coated or Bare Steel No

4

Removed from Ground 12000 04/28/1970

Gasoline 10/25/1991 Not Reported Not Reported Galvanized Steel Not Reported Asphalt Coated or Bare Steel No

5

Currently In Use 12000 10/25/1991 Gasoline Not Reported Automatic Tank Gauging Automatic Line Leak Detectors, Line Tightness Testing Fiberglass Reinforced Plastic Pressure Cathodically Protected Steel No

6 Currently In Use 12000

Install Date:	10/25/1991
Product:	Gasoline
Remove Date:	Not Reported
Tank Release Detection:	Automatic Tank Gauging
Pipe Realease Detection:	Automatic Line Leak Detectors, Line Tightness Testing
Piping Material:	Fiberglass reinforced plastic
Piping Type:	Pressure
Construction Material:	Cathodically Protected Steel
Impressed Device:	No

Tank ID:

7 **Currently In Use**

12000

10/25/1991

Not Reported

Automatic Tank Gauging

Fiberglass reinforced plastic

Cathodically Protected Steel

Line Tightness Testing

Gasoline

Pressure

No

Tank Status: Capacity: Install Date: Product: Remove Date: Tank Release Detection: Pipe Realease Detection: Piping Material: Piping Type: Construction Material: Impressed Device:

Та

Tank ID:	8
Tank Status:	Removed from Ground
Capacity:	560
Install Date:	10/25/1991
Product:	Used Oil
Remove Date:	05/31/2008
Tank Release Detection:	Automatic Tank Gauging, Inventory Control, Manual Tank Gauging, Tank Tightness Testing
Pipe Realease Detection:	Automatic Line Leak Detectors, Line Tightness Testing
Piping Material:	Fiberglass reinforced plastic
Piping Type:	Pressure
Construction Material:	Cathodically Protected Steel
Impressed Device:	No

LUST: State and tribal leaking storage tank lists

ແລເວ	

Facility ID:	00005811
Source:	STATE OF MICHIGAN
Owner Name:	Emre Fuel Inc
Owner Address:	402 S Main St
Owner City,St,Zip:	Ann Arbor, MI 48104
Owner Contact:	Not Reported
Owner Phone:	(734) 766-1170
Country:	USA
District:	Jackson District Office
Site Name:	Amoco SS #5447
Latitude:	42.27782

Site Specific Name:

Mailing City/State/Zip:

Mailing Address:

Mailing County:

L	.ongitude:	-83.74921
D	Date of Collection:	05/03/2002
N	lethod of Collection:	GPS Code Meas. Standard Positioning Service SA Off
А	Accuracy:	10
А	Accuracy Value Unit:	METERS
Н	lorizontal Data:	NAD83
P	Point Line Area:	POINT
D	Desc Category:	Plant Entrance (Freight)
L	eak Number:	C-0296-02
R	Release Date:	05/22/2002
S	Substance Released:	Gasoline
R	Release Status:	Closed
R	Release Closed Date:	05/30/2003
L	eak Number:	C-2274-91
R	Release Date:	10/25/1991
S	Substance Released:	Unknown
R	Release Status:	Closed
R	Release Closed Date:	01/10/1995
WDS: Other Standard Environmental Records		
S	Site Id:	MID985607720
V	VMD Id:	404664

SOUTH MAIN BP

402 S MAIN ST

WASHTENAW

48104

402 S MAIN ST 402 S MAIN ST, ANN ARBOR, MI, 48104			1015472332	
	N <1/10	(402 ft. / 0.076 mi.)	Historical Gas Stations	
▼ A3	1 ft. Lower Elevation	837 ft. Above Sea Level	_	
Worksheet:				
Impact on Target Pro Conditions:	perty: VEC Exists			
Petroleum Hydrocart Groundwater Flow Gr	oon Chemicals of Concerr adient:	n: YES		
Upgradient or Indete	rminate: YES			
EDR Historical Auto St	ations: Historical Gas S			
Name:		OUTH MAIN AMOCO		
Year: 1999				
Address: 402 S MAIN ST				
Name:	A	AMOCO SOUTH MAIN CERTICARE		
Year:		2000		
Address: 402 S MAIN ST		02 S MAIN ST		
Name: SOUTH MAIN AMOCO				
Year:		2001		
Address: 402 S MAIN ST				
Name: EMRE FUEL INC				
Year:	Year: 2003			
Address:	4	402 S MAIN ST		
Name:	S	SOUTH MAIN AMOCO		
Year:	2	006		
Address:	4	02 S MAIN ST		
Name:	S	OUTH MAIN AMOCO		
Year:	2	010		
Address:	4	02 S MAIN ST		

521 S MAIN ST 521 S MAIN ST, ANN ARBOR, MI, 48104 1015537940			1015537940
	S <1/10	(449 ft. / 0.085 mi.)	Historical Gas Stations
▼ 4	14 ft. Lower Elevation	824 ft. Above Sea Level	
Worksheet:			
Impact on Target Pro	perty: VEC Exists		
Groundwater Flow Gr	adient:		
Downgradient: YES			
EDR Historical Auto St	ations: Historical Gas S	tations	
Name:	S		
Year:	19	999	
Address:	52	21 S MAIN ST	
Name:	S	FERLING AUTO BODY	
Year:	20	000	
Address:	52	21 S MAIN ST	
Name:	ID	EAL AUTO BODY	
Year:	20	001	
Address:	52	21 S MAIN ST	
Name:	S	TERLING AUTO BODY	
Year:		002	
Address:	52	21 S MAIN ST	
Name:	S	FERLING AUTO BODY	
Year:	20	003	
Address:	52	21 S MAIN ST	
Name:	ID	EAL COLLISION	
Year:		004	
Address: 521 S MAIN ST			
Name:	ID	EAL COLLISION INC	
Year:	20	006	
Address:	52	21 S MAIN ST	
Name:	W	HITNEYS COLLISION CTR	
Year:		010	
Address:	52	21 S MAIN ST	
Name:		HITNEYS COLLISION CENTER	
Year:)11	
Address:	52	21 S MAIN ST	
Name:	W	HITNEYS COLLISION CENTER	
Year:)12	
Address:	52	21 S MAIN ST	

MAP FINDINGS

To maintain currency of the following databases, EDR contacts the appropriate agency on a monthly or quarterly basis, as required.

Number of Days to Update: Provides confirmation that EDR is reporting records that have been updated within 90 days from the date the government agency made the information available to the public.

STANDARD ENVIRONMENTAL RECORDS

PRP: Potentially Responsible Parties

Standard Environmental Record Source: Other Standard Environmental Records Search Distance: Property

A listing of verified Potentially Responsible Parties

Date of Government Version: 12/02/2012 Number of Days to Update: 69 Last EDR Contact :04/04/2013 Source: EPA Telephone: 202-564-6023

RMP: Risk Management Plans

Standard Environmental Record Source: Other Standard Environmental Records Search Distance: Property

When Congress passed the Clean Air Act Amendments of 1990, it required EPA to publish regulations and guidance for chemical accident prevention at facilities using extremely hazardous substances. The Risk Management Program Rule (RMP Rule) was written to implement Section 112(r) of these amendments. The rule, which built upon existing industry codes and standards, requires companies of all sizes that use certain flammable and toxic substances to develop a Risk Management Program, which includes a(n): Hazard assessment that details the potential effects of an accidental release, an accident history of the last five years, and an evaluation of worst-case and alternative accidental releases; Prevention program that includes safety precautions and maintenance, monitoring, and employee training measures; and Emergency response program that spells out emergency health care, employee training measures for informing the public and response agencies (e.g. the fire department) should an accident occur.

Date of Government Version: 05/08/2012 Number of Days to Update: 46 Last EDR Contact :04/29/2013

Source: Environmental Protection Agency Telephone: 202-564-8600

AIRS: Permit and Emissions Inventory Data

Standard Environmental Record Source: Other Standard Environmental Records Search Distance: Property

Permit and emissions inventory data.

Date of Government Version: 01/09/2013 Number of Days to Update: 54 Last EDR Contact :03/25/2013 Source: Department of Natural Resources & Environment Telephone: 517-373-7074

AST: Aboveground Tanks

Standard Environmental Record Source: State and tribal registered storage tank lists Search Distance: Property

Registered Aboveground Storage Tanks.

Date of Government Version: 02/21/2013 Number of Days to Update: 31 Last EDR Contact :02/18/2013 Source: Department of Natural Resources & Environment Telephone: 517-373-8168

AUL: Engineering and Institutional Controls

Standard Environmental Record Source: State and tribal institutional control / engineering control registries

Search Distance: Property

A listing of sites with institutional and/or engineering controls in place.

Date of Government Version: 03/28/2012 Number of Days to Update: 23 Last EDR Contact :03/04/2013 Source: Department of Natural Resources & Environment Telephone: 517-373-4828

BEA: BASELINE ENVIRONMENTAL ASSESSMENT DATABASE

Standard Environmental Record Source: Other Standard Environmental Records Search Distance: 0.333 Mile

A Baseline Environmental Assessment (BEA) allows people to purchase or begin operating at a facility without being held liable for existing contamination. BEAs are used to gather enough information about the property being transferred so that existing contamination can be distinguished from any new releases that might occur after the new owner or operator takes over the property.

Date of Government Version: 02/25/2013 Number of Days to Update: 35 Last EDR Contact :02/18/2013 Source: Department of Natural Resources & Environment Telephone: 517-373-9541

BROWNFIELDS: Brownfields and USTfield Site Database

Standard Environmental Record Source: State and tribal Brownfields sites Search Distance: 0.333 Mile

All state funded Part 201 and 213 sites, as well as LUST sites that have been redeveloped by private entities using the BEA process. Be aware that this is not a list of all of the potential brownfield sites in Michigan.

Date of Government Version: 07/27/2012 Number of Days to Update: 51 Last EDR Contact :04/29/2013 Source: Department of Natural Resources & Environment Telephone: 517-373-4805

BROWNFIELDS 2: Brownfields Building and Land Site Locations

Standard Environmental Record Source: State and tribal Brownfields sites A listing of brownfield building and land site locations. The listing is a collaborative effort of Michigan Economic Development Corporation, Michigan Economic Developers Association, Detrot Edison, Detroit Area Commercial Board of Realtors

Date of Government Version: 04/09/2007 Number of Days to Update: 21 Last EDR Contact :03/04/2013

CDL: Clandestine Drug Lab Listing

Standard Environmental Record Source: Other Standard Environmental Records Search Distance: Property

A listing of clandestine drug lab locations.

Date of Government Version: 10/20/2008 Number of Days to Update: 3 Last EDR Contact :04/29/2013 Source: Department of Community Health Telephone: 517-373-3740

Source: Economic Development Corporation

Telephone: 888-522-0103

COAL ASH: Coal Ash Disposal Sites

Standard Environmental Record Source: Other Standard Environmental Records Search Distance: 0.333 Mile

Coal fired power plants in Southeast Michigan that have coal ash handling on site.

Date of Government Version: 04/21/2011	Source: Department of Natural Resources & Environment
Number of Days to Update: 22	Telephone: 586-753-3754
Last EDR Contact :04/08/2013	
DEL SHWS: Delisted List of Contaminated Sites	
Standard Environmental Record Source: State and t	ribal - equivalent CERCLIS
Search Distance: 0.333 Mile	
Sites that have been delisted or deleted from the Lis support it's listing or the site no longer meets criteria	t of Contaminated Sites. The available documentation for the site does not specified in rules.
Date of Government Version: 02/01/2013	Source: Department of Natural Resources & Environment
Number of Days to Update: 27	Telephone: 517-373-9541
Last EDR Contact :04/29/2013	
DRYCLEANERS: Drycleaning Establishments	
Standard Environmental Record Source: Other Stan	dard Environmental Records
Search Distance: 0.25 Mile	
A listing of drycleaning facilities in Michigan.	
Date of Government Version: 10/22/2012	Source: Department of Natural Resources & Environment
Number of Days to Update: 35	Telephone: 517-335-4586
Last EDR Contact :04/19/2013	
LUCT L E. Jacobing Calid Master Facilities	
HIST LF: Inactive Solid Waste Facilities Standard Environmental Record Source: State and t	ribal landfill / solid waste disposal
Search Distance: 0.333 Mile	
The database contains historical information and is r	no longer updated.
Date of Government Version: 03/01/1997	Source: Department of Natural Resources & Environment
Number of Days to Update: 6	Telephone: 517-335-4034
Last EDR Contact :02/28/2003	
LIENS: Lien List	
Standard Environmental Record Source: Other Stan	dard Environmental Records
Search Distance: Property	
	imbrance upon title to a property to accure the polyment of a cost democra
debt, obligation, or duty arising out of response acti	umbrance upon title to a property to secure the payment of a cost, damage, ions, cleanup, or other remediation of hazardous substances or petroleum to) liens imposed pursuant to CERCLA 42 USC * 9607(1) and similar state property's title due to an environmental condition
Date of Government Version: 12/03/2012	Source: Department of Natural Resources & Environment
Number of Days to Update: 36	Telephone: 517-373-9837
Last EDR Contact :04/26/2013	
LUST: Leaking Underground Storage Tank Sites	
Standard Environmental Record Source: State and t	rihal leaking storage tank lists
Search Distance: 0.333 Mile	nou rounny storage tank isto
	rts. LUST records contain an inventory of reported leaking underground se records, and the information stored varies by state.
Date of Government Version: 02/01/2013	Source: Department of Natural Resources & Environment

Number of Days to Update: 38

Source: Department of Natural Resources & Environment Telephone: 517-373-9837

Last EDR Contact :02/19/2013

NPDES: List of Active NPDES Permits

Standard Environmental Record Source: Other Standard Environmental Records Search Distance: Property

General information regarding NPDES (National Pollutant Discharge Elimination System) permits and NPDES Storm Water permits.

Date of Government Version: 01/08/2013 Number of Days to Update: 50 Last EDR Contact :04/10/2013 Source: Department of Natural Resources & Environment Telephone: 517-241-1300

PEAS: Pollution Emergency Alerting System

Standard Environmental Record Source: Other Standard Environmental Records Search Distance: Property

Environmental pollution emergencies reported to the Department of Environmental Quality such as tanker accidents, pipeline breaks, and release of reportable quantities of hazardous substances.

Date of Government Version: 12/31/2012 Number of Days to Update: 49 Last EDR Contact :03/11/2013 Source: Department of Natural Resources & Environment Telephone: 517-373-8427

SHWS: Contaminated Sites

Standard Environmental Record Source: State and tribal - equivalent CERCLIS Search Distance: 0.333 Mile

State Hazardous Waste Sites. State hazardous waste site records are the states' equivalent to CERCLIS. These sites may or may not already be listed on the federal CERCLIS list. Priority sites planned for cleanup using state funds (state equivalent of Superfund) are identified along with sites where cleanup will be paid for by potentially responsible parties. Available information varies by state.

Date of Government Version: 01/28/2013 Number of Days to Update: 29 Last EDR Contact :01/30/2013 Source: Department of Natural Resources & Environment Telephone: 517-373-9541

SWF/LF: Solid Waste Facilities Database

Standard Environmental Record Source: State and tribal landfill / solid waste disposal Search Distance: 0.333 Mile

Solid Waste Facilities/Landfill Sites. SWF/LF type records typically contain an inventory of solid waste disposal facilities or landfills in a particular state. Depending on the state, these may be active or inactive facilities or open dumps that failed to meet RCRA Subtitle D Section 4004 criteria for solid waste landfills or disposal sites.

Date of Government Version: 01/03/2013 Number of Days to Update: 11 Last EDR Contact :04/02/2013 Source: Department of Natural Resources & Environment Telephone: 517-335-4035

SWRCY: Recycling Facilities

Standard Environmental Record Source: State and tribal landfill / solid waste disposal Search Distance: 0.5 Mile

A listing of recycling center locations.

Date of Government Version: 11/24/2009 Number of Days to Update: 28 Source: Department of Natural Resources & Environment Telephone: 517-241-5719

Last EDR Contact :04/05/2013

UIC: Underground Injection Wells Database

Standard Environmental Record Source: Other Standard Environmental Records Search Distance: Property

A listing of underground injection well locations. The UIC Program is responsible for regulating the construction, operation, permitting, and closure of injection wells that place fluids underground for storage or disposal.

Date of Government Version: 01/30/2013 Number of Days to Update: 28 Last EDR Contact :04/29/2013 Source: Department of Natural Resources & Environment Telephone: 517-241-1515

UST: Underground Storage Tank Facility List

Standard Environmental Record Source: State and tribal registered storage tank lists Search Distance: Property

Registered Underground Storage Tanks. UST's are regulated under Subtitle I of the Resource Conservation and Recovery Act (RCRA) and must be registered with the state department responsible for administering the UST program. Available information varies by state program.

Date of Government Version: 02/01/2013 Number of Days to Update: 38 Last EDR Contact :02/19/2013 Source: Department of Natural Resources & Environment Telephone: 517-335-4035

UST 2: Underground Storage Tank Listing

Standard Environmental Record Source: State and tribal registered storage tank lists A listing of underground storage tank site locations that have unknown owner information.

Date of Government Version: 02/07/2013 Number of Days to Update: 24 Last EDR Contact :04/23/2013 Source: Department of Environmental Quality Telephone: 517-335-7211

WDS: Waste Data System

Standard Environmental Record Source: Other Standard Environmental Records Search Distance: Property

The Waste Data System (WDS) tracks activities at facilities regulated by the Solid Waste, Scrap Tire, Hazardous Waste, and Liquid Industrial Waste programs.

Date of Government Version: 02/15/2013 Number of Days to Update: 13 Last EDR Contact :02/15/2013 Source: Department oF Natural Resources & Environment Telephone: 517-373-9875

2020 COR ACTION: 2020 Corrective Action Program List

Standard Environmental Record Source: Other Standard Environmental Records Search Distance: 0.25 Mile

The EPA has set ambitious goals for the RCRA Corrective Action program by creating the 2020 Corrective Action Universe. This RCRA cleanup baseline includes facilities expected to need corrective action. The 2020 universe contains a wide variety of sites. Some properties are heavily contaminated while others were contaminated but have since been cleaned up. Still others have not been fully investigated yet, and may require little or no remediation. Inclusion in the 2020 Universe does not necessarily imply failure on the part of a facility to meet its RCRA obligations.

Date of Government Version: 11/11/2011 Number of Days to Update: 7 Last EDR Contact :02/15/2013 Source: Environmental Protection Agency Telephone: 703-308-4044

CERCLIS: Comprehensive Environmental Response, Compensation, and Liability Information System

Standard Environmental Record Source: Federal CERCLIS Search Distance: 0.333 Mile

CERCLIS contains data on potentially hazardous waste sites that have been reported to the USEPA by states, municipalities, private companies and private persons, pursuant to Section 103 of the Comprehensive Environmental Response, Compensation, and Liability Act (CERCLA). CERCLIS contains sites which are either proposed to or on the National Priorities List (NPL) and sites which are in the screening and assessment phase for possible inclusion on the NPL.

Date of Government Version: 02/04/2013

Number of Days to Update: 12 Last EDR Contact :04/05/2013 Source: EPA

Telephone: 703-412-9810

CERCLIS-NFRAP: CERCLIS No Further Remedial Action Planned

Search Distance: 0.333 Mile

Archived sites are sites that have been removed and archived from the inventory of CERCLIS sites. Archived status indicates that, to the best of EPA's knowledge, assessment at a site has been completed and that EPA has determined no further steps will be taken to list this site on the National Priorities List (NPL), unless information indicates this decision was not appropriate or other considerations require a recommendation for listing at a later time. This decision does not necessarily mean that there is no hazard associated with a given site; it only means that, based upon available information, the location is not judged to be a potential NPL site.

Date of Government Version: 02/05/2013 Number of Days to Update: 12 Last EDR Contact :04/05/2013 Source: EPA Telephone: 703-412-9810

COAL ASH DOE: Sleam-Electric Plan Operation Data

Standard Environmental Record Source: Other Standard Environmental Records Search Distance: Property

A listing of power plants that store ash in surface ponds.

Date of Government Version: 12/31/2005 Number of Days to Update: 76 Last EDR Contact :04/18/2013 Source: Department of Energy Telephone: 202-586-8719

COAL ASH EPA: Coal Combustion Residues Surface Impoundments List Standard Environmental Record Source: Other Standard Environmental Records Search Distance: 0.333 Mile

A listing of coal combustion residues surface impoundments with high hazard potential ratings.

Date of Government Version: 08/17/2010 Number of Days to Update: 77 Last EDR Contact :03/15/2013 Source: Environmental Protection Agency Telephone: Not Reported

CONSENT: Superfund (CERCLA) Consent Decrees Standard Environmental Record Source: Federal NPL

Search Distance: 0.333 Mile

Major legal settlements that establish responsibility and standards for cleanup at NPL (Superfund) sites. Released periodically by United States District Courts after settlement by parties to litigation matters.

Date of Government Version: 12/31/2011 Number of Days to Update: 57 Last EDR Contact :04/01/2013 Source: Department of Justice, Consent Decree Library Telephone: Varies

CORRACTS: Corrective Action Report

Standard Environmental Record Source: Federal RCRA CORRACTS facilities list Search Distance: 0.333 Mile

CORRACTS identifies hazardous waste handlers with RCRA corrective action activity.

Date of Government Version: 02/12/2013 Number of Days to Update: 6 Last EDR Contact :04/03/2013 Source: EPA Telephone: 800-424-9346

DEBRIS REGION 9: Torres Martinez Reservation Illegal Dump Site Locations Standard Environmental Record Source: State and tribal landfill / solid waste disposal Search Distance: 0.333 Mile

A listing of illegal dump sites location on the Torres Martinez Indian Reservation located in eastern Riverside County and northern Imperial County, California.

Date of Government Version: 01/12/2009 Number of Days to Update: 137 Last EDR Contact :04/29/2013 Source: EPA, Region 9 Telephone: 415-947-4219

DELISTED NPL: National Priority List Deletions

Standard Environmental Record Source: Other Standard Environmental Records Search Distance: 0.333 Mile

The National Oil and Hazardous Substances Pollution Contingency Plan (NCP) establishes the criteria that the EPA uses to delete sites from the NPL. In accordance with 40 CFR 300.425.(e), sites may be deleted from the NPL where no further response is appropriate.

Date of Government Version: 02/01/2013 Number of Days to Update: 12 Last EDR Contact :04/10/2013 Source: EPA Telephone: Not Reported

DOT OPS: Incident and Accident Data

Standard Environmental Record Source: Other Standard Environmental Records Search Distance: Property

Department of Transporation, Office of Pipeline Safety Incident and Accident data.

Date of Government Version: 07/31/2012 Number of Days to Update: 42 Last EDR Contact :02/05/2013 Source: Department of Transporation, Office of Pipeline Safety Telephone: 202-366-4595

EPA WATCH LIST: EPA WATCH LIST

Standard Environmental Record Source: Other Standard Environmental Records Search Distance: Property

EPA maintains a "Watch List" to facilitate dialogue between EPA, state and local environmental agencies on enforcement matters relating to facilities with alleged violations identified as either significant or high priority. Being on the Watch List does not mean that the facility has actually violated the law only that an investigation by EPA or a state or local environmental agency has led those organizations to allege that an unproven violation has in fact occurred. Being on the Watch List does not represent a higher level of concern regarding the alleged violations that were detected, but instead indicates cases requiring additional dialogue between EPA, state and local agencies - primarily because of the length of time the alleged violation has gone unaddressed or unresolved.

Date of Government Version: 07/31/2012 Number of Days to Update: 36 Last EDR Contact :02/12/2013 Source: Environmental Protection Agency Telephone: 617-520-3000

ERNS: Emergency Response Notification System Standard Environmental Record Source: Federal ERNS list Search Distance: Property Emergency Response Notification System. ERNS records and stores information on reported releases of oil and hazardous substances. Date of Government Version: 12/31/2012 Source: National Response Center, United States Coast Guard Number of Days to Update: 29 Telephone: 202-267-2180 Last EDR Contact :04/02/2013 FEMA UST: Underground Storage Tank Listing Standard Environmental Record Source: State and tribal registered storage tank lists Search Distance: Property A listing of all FEMA owned underground storage tanks. Date of Government Version: 01/01/2010 Source: FEMA Number of Days to Update: 55 Telephone: 202-646-5797 Last EDR Contact :04/18/2013 FINDS: Facility Index System/Facility Registry System Standard Environmental Record Source: Other Standard Environmental Records Search Distance: Property Facility Index System. FINDS contains both facility information and 'pointers' to other sources that contain more detail. EDR Retrieval System), DOCKET (Enforcement Docket used to manage and track information on civil judicial enforcement cases for all environmental statutes), FURS (Federal Underground Injection Control), C-DOCKET (Criminal Docket System), STATE (State Environmental Laws and Statutes), and PADS (PCB Activity Data System). Date of Government Version: 10/23/2011 Source: EPA Number of Days to Update: 79 Telephone: Not Reported Last EDR Contact :03/12/2013 FTTS: FIFRA/ TSCA Tracking System - FIFRA (Federal Insecticide, Fungicide, & Rodenticide Act)/TSCA (Toxic Substances Control Act) Standard Environmental Record Source: Other Standard Environmental Records Search Distance: Property FTTS tracks administrative cases and pesticide enforcement actions and compliance activities related to FIFRA, TSCA and EPCRA (Emergency Planning and Community Right-to-Know Act). To maintain currency, EDR contacts the Agency on a quarterly basis. Date of Government Version: 04/09/2009 Source: EPA/Office of Prevention, Pesticides and Toxic Substances Number of Days to Update: 25 Telephone: 202-566-1667 Last EDR Contact :02/25/2013 FTTS INSP: FIFRA/ TSCA Tracking System - FIFRA (Federal Insecticide, Fungicide, & Rodenticide Act)/TSCA (Toxic Substances Control Act) Standard Environmental Record Source: Other Standard Environmental Records A listing of FIFRA/TSCA Tracking System (FTTS) inspections and enforcements. Date of Government Version: 04/09/2009 Source: EPA Number of Days to Update: 25 Telephone: 202-566-1667 Last EDR Contact :02/25/2013

FUDS: Formerly Used Defense Sites

Standard Environmental Record Source: Other Standard Environmental Records Search Distance: 0.333 Mile

The listing includes locations of Formerly Used Defense Sites properties where the US Army Corps of Engineers is actively working or will take necessary cleanup actions.

Date of Government Version: 12/31/2011 Number of Days to Update: 15 Last EDR Contact :03/11/2013 Source: U.S. Army Corps of Engineers Telephone: 202-528-4285

HIST FTTS: FIFRA/TSCA Tracking System Administrative Case Listing

Standard Environmental Record Source: Other Standard Environmental Records Search Distance: Property

A complete administrative case listing from the FIFRA/TSCA Tracking System (FTTS) for all ten EPA regions. The information was obtained from the National Compliance Database (NCDB). NCDB supports the implementation of FIFRA (Federal Insecticide, Fungicide, and Rodenticide Act) and TSCA (Toxic Substances Control Act). Some EPA regions are now closing out records. Because of that, and the fact that some EPA regions are not providing EPA Headquarters with updated records, it was decided to create a HIST FTTS database. It included records that may not be included in the newer FTTS database updates. This database is no longer updated.

Date of Government Version: 10/19/2006 Number of Days to Update: 40 Last EDR Contact :12/17/2007 Source: Environmental Protection Agency Telephone: 202-564-2501

HMIRS: Hazardous Materials Information Reporting System

Standard Environmental Record Source: Other Standard Environmental Records Search Distance: Property

Hazardous Materials Incident Report System. HMIRS contains hazardous material spill incidents reported to DOT.

Date of Government Version: 12/31/2012 Number of Days to Update: 55 Last EDR Contact :04/02/2013 Source: U.S. Department of Transportation Telephone: 202-366-4555

ICIS: Integrated Compliance Information System

Standard Environmental Record Source: Other Standard Environmental Records Search Distance: Property

The Integrated Compliance Information System (ICIS) supports the information needs of the national enforcement and compliance program as well as the unique needs of the National Pollutant Discharge Elimination System (NPDES) program.

Date of Government Version: 07/20/2011 Number of Days to Update: 61 Last EDR Contact :04/15/2013 Source: Environmental Protection Agency Telephone: 202-564-5088

INDIAN LUST R1: Leaking Underground Storage Tanks on Indian Land Standard Environmental Record Source: State and tribal leaking storage tank lists Search Distance: 0.333 Mile

A listing of leaking underground storage tank locations on Indian Land.

Date of Government Version: 09/28/2012	Source: EPA Region 1
Number of Days to Update: 162	Telephone: 617-918-1313
Last EDR Contact :05/01/2013	

INDIAN LUST R10: Leaking Underground Storage Tanks on Indian Land

Standard Environmental Record Source: State and tribal leaking storage tank lists LUSTs on Indian land in Alaska, Idaho, Oregon and Washington.

Date of Government Version: 02/05/2013
Number of Days to Update: 65
Last EDR Contact :04/29/2013

Source: EPA Region 10 Telephone: 206-553-2857

INDIAN LUST R4: Leaking Underground Storage Tanks on Indian Land Standard Environmental Record Source: State and tribal leaking storage tank lists LUSTs on Indian land in Florida, Mississippi and North Carolina.

Date of Government Version: 02/06/2013 Number of Days to Update: 63 Last EDR Contact :04/29/2013 Source: EPA Region 4 Telephone: 404-562-8677

INDIAN LUST R6: Leaking Underground Storage Tanks on Indian Land Standard Environmental Record Source: State and tribal leaking storage tank lists LUSTs on Indian land in New Mexico and Oklahoma.

Date of Government Version: 09/12/2011 Number of Days to Update: 59 Last EDR Contact :04/29/2013 Source: EPA Region 6 Telephone: 214-665-6597

INDIAN LUST R7: Leaking Underground Storage Tanks on Indian Land Standard Environmental Record Source: State and tribal leaking storage tank lists LUSTs on Indian land in Iowa, Kansas, and Nebraska

Date of Government Version: 12/31/2012 Number of Days to Update: 43 Last EDR Contact :04/29/2013 Source: EPA Region 7 Telephone: 913-551-7003

INDIAN LUST R8: Leaking Underground Storage Tanks on Indian Land Standard Environmental Record Source: State and tribal leaking storage tank lists LUSTs on Indian land in Colorado, Montana, North Dakota, South Dakota, Utah and Wyoming.

Date of Government Version: 08/27/2012 Number of Days to Update: 49 Last EDR Contact :04/29/2013 Source: EPA Region 8 Telephone: 303-312-6271

INDIAN LUST R9: Leaking Underground Storage Tanks on Indian Land Standard Environmental Record Source: State and tribal leaking storage tank lists LUSTs on Indian land in Arizona, California, New Mexico and Nevada

Date of Government Version: 03/01/2013 Number of Days to Update: 42 Last EDR Contact :04/29/2013 Source: Environmental Protection Agency Telephone: 415-972-3372

INDIAN ODI: Report on the Status of Open Dumps on Indian Lands

Standard Environmental Record Source: Other Standard Environmental Records Search Distance: 0.333 Mile

Location of open dumps on Indian land.

Date of Government Version: 12/31/1998

Source: Environmental Protection Agency

Number of Days to Update: 52 Last EDR Contact :02/05/2013 Telephone: 703-308-8245

INDIAN UST R1: Underground Storage Tanks on Indian Land

Standard Environmental Record Source: State and tribal registered storage tank lists Search Distance: Property

The Indian Underground Storage Tank (UST) database provides information about underground storage tanks on Indian land in EPA Region 1 (Connecticut, Maine, Massachusetts, New Hampshire, Rhode Island, Vermont and ten Tribal Nations).

Date of Government Version: 09/28/2012 Number of Days to Update: 156 Last EDR Contact :04/29/2013 Source: EPA, Region 1 Telephone: 617-918-1313

INDIAN UST R10: Underground Storage Tanks on Indian Land

Standard Environmental Record Source: State and tribal registered storage tank lists

The Indian Underground Storage Tank (UST) database provides information about underground storage tanks on Indian land in EPA Region 10 (Alaska, Idaho, Oregon, Washington, and Tribal Nations).

Date of Government Version: 02/05/2013 Number of Days to Update: 65 Last EDR Contact :04/29/2013 Source: EPA Region 10 Telephone: 206-553-2857

INDIAN UST R4: Underground Storage Tanks on Indian Land

Standard Environmental Record Source: State and tribal registered storage tank lists

The Indian Underground Storage Tank (UST) database provides information about underground storage tanks on Indian land in EPA Region 4 (Alabama, Florida, Georgia, Kentucky, Mississippi, North Carolina, South Carolina, Tennessee and Tribal Nations)

Date of Government Version: 02/06/2013 Number of Days to Update: 63 Last EDR Contact :04/29/2013 Source: EPA Region 4 Telephone: 404-562-9424

INDIAN UST R5: Underground Storage Tanks on Indian Land

Standard Environmental Record Source: State and tribal registered storage tank lists The Indian Underground Storage Tank (UST) database provides information about underground storage tanks on Indian land in EPA Region 5 (Michigan, Minnesota and Wisconsin and Tribal Nations).

Date of Government Version: 08/02/2012 Number of Days to Update: 94 Last EDR Contact :04/29/2013 Source: EPA Region 5 Telephone: 312-886-6136

INDIAN UST R6: Underground Storage Tanks on Indian Land

Standard Environmental Record Source: State and tribal registered storage tank lists

The Indian Underground Storage Tank (UST) database provides information about underground storage tanks on Indian land in EPA Region 6 (Louisiana, Arkansas, Oklahoma, New Mexico, Texas and 65 Tribes).

Date of Government Version: 05/10/2011 Number of Days to Update: 34 Last EDR Contact :04/29/2013 Source: EPA Region 6 Telephone: 214-665-7591

INDIAN UST R7: Underground Storage Tanks on Indian Land

Standard Environmental Record Source: State and tribal registered storage tank lists The Indian Underground Storage Tank (UST) database provides information about underground storage tanks on Indian land in EPA Region 7 (Iowa, Kansas, Missouri, Nebraska, and 9 Tribal Nations).

Date of Government Version: 12/31/2012 Number of Days to Update: 43 Last EDR Contact :04/29/2013 Source: EPA Region 7 Telephone: 913-551-7003

INDIAN UST R8: Underground Storage Tanks on Indian Land

Standard Environmental Record Source: State and tribal registered storage tank lists

The Indian Underground Storage Tank (UST) database provides information about underground storage tanks on Indian land in EPA Region 8 (Colorado, Montana, North Dakota, South Dakota, Utah, Wyoming and 27 Tribal Nations).

Date of Government Version: 08/27/2012 Number of Days to Update: 49 Last EDR Contact :04/29/2013 Source: EPA Region 8 Telephone: 303-312-6137

INDIAN UST R9: Underground Storage Tanks on Indian Land

Standard Environmental Record Source: State and tribal registered storage tank lists The Indian Underground Storage Tank (UST) database provides information about underground storage tanks on Indian land in EPA Region 9 (Arizona, California, Hawaii, Nevada, the Pacific Islands, and Tribal Nations).

Date of Government Version: 02/21/2013 Number of Days to Update: 45 Last EDR Contact :04/29/2013 Source: EPA Region 9 Telephone: 415-972-3368

INDIAN VCP R1: Voluntary Cleanup Priority Listing

Standard Environmental Record Source: State and tribal voluntary cleanup sites Search Distance: 0.333 Mile

A listing of voluntary cleanup priority sites located on Indian Land located in Region 1.

Date of Government Version: 09/28/2012 Number of Days to Update: 14 Last EDR Contact :04/05/2013 Source: EPA, Region 1 Telephone: 617-918-1102

INDIAN VCP R7: Voluntary Cleanup Priority Lisitng

Standard Environmental Record Source: State and tribal voluntary cleanup sites A listing of voluntary cleanup priority sites located on Indian Land located in Region 7.

Date of Government Version: 03/20/2008 Number of Days to Update: 27 Last EDR Contact :04/20/2009 Source: EPA, Region 7 Telephone: 913-551-7365

LIENS 2: CERCLA Lien Information

Standard Environmental Record Source: Federal CERCLIS Search Distance: Property

A Federal CERCLA ('Superfund') lien can exist by operation of law at any site or property at which EPA has spent Superfund monies. These monies are spent to investigate and address releases and threatened releases of contamination. CERCLIS provides information as to the identity of these sites and properties.

Date of Government Version: 02/16/2012 Number of Days to Update: 80 Last EDR Contact :04/29/2013 Source: Environmental Protection Agency Telephone: 202-564-6023

LUCIS: Land Use Control Information System

Standard Environmental Record Source: Federal institutional controls / engineering controls registries Standard Environmental Record Source: Other Standard Environmental Records

Search Distance: 0.333 Mile

LUCIS contains records of land use control information pertaining to the former Navy Base Realignment and Closure properties.

Date of Government Version: 12/09/2005 Number of Days to Update: 31 Last EDR Contact :02/18/2013 Source: Department of the Navy Telephone: 843-820-7326

MLTS: Material Licensing Tracking System

Standard Environmental Record Source: Other Standard Environmental Records Search Distance: Property

MLTS is maintained by the Nuclear Regulatory Commission and contains a list of approximately 8,100 sites which possess or use radioactive materials and which are subject to NRC licensing requirements. To maintain currency, EDR contacts the Agency on a quarterly basis.

Date of Government Version: 06/21/2011 Number of Days to Update: 60 Last EDR Contact :03/11/2013 Source: Nuclear Regulatory Commission Telephone: 301-415-7169

NPL: National Priority List

Standard Environmental Record Source: Federal NPL Search Distance: 0.333 Mile

National Priorities List (Superfund). The NPL is a subset of CERCLIS and identifies over 1,200 sites for priority cleanup under the Superfund Program. NPL sites may encompass relatively large areas. As such, EDR provides polygon coverage for over 1,000 NPL site boundaries produced by EPA's Environmental Photographic Interpretation Center (EPIC) and regional EPA offices.

Date of Government Version: 02/01/2013 Number of Days to Update: 12 Last EDR Contact :04/10/2013 Source: EPA Telephone: Not Reported

NPL Site Boundaries

Sources:

EPA''s Environmental Photographic Interpretation Center (EPIC) Telephone: 202-566-0690

EPA Region 1 Telephone: 617-918-1102

EPA Region 2 Telephone: 212-637-4293

EPA Region 3 Telephone: 215-814-5418

EPA Region 4 Telephone: 404-562-8681

EPA Region 5 Telephone: 312-353-1063

EPA Region 6 Telephone: 214-655-6659

EPA Region 7 Telephone: 913-551-7247

EPA Region 8 Telephone: 303-312-6118

-	DA Destion 0		
	PA Region 9 elephone: 415-947-4579		
E T	PA Region 10 elephone: 206-553-4479		
NPL	LIENS: Federal Superfund Liens		
S	tandard Environmental Record Source: Federal NPL		
S	earch Distance: Property		
lie	Federal Superfund Liens. Under the authority granted the USEPA by CERCLA of 1980, the USEPA has the authority to file liens against real property in order to recover remedial action expenditures or when the property owner received notification of potential liability. USEPA compiles a listing of filed notices of Superfund Liens.		
D	Date of Government Version: 10/15/1991	Source: EPA	
N	lumber of Days to Update: 56	Telephone: 202-564-4267	
L	ast EDR Contact :08/15/2011		
	Open Dump Inventory		
	itandard Environmental Record Source: Other Standard E earch Distance: 0.333 Mile	invironmental Records	
	n open dump is defined as a disposal facility that does criteria.	not comply with one or more of the Part 257 or Part 258 Subtitle D	
D	Date of Government Version: 06/30/1985	Source: Environmental Protection Agency	
N	lumber of Days to Update: 39	Telephone: 800-424-9346	
L	ast EDR Contact :06/09/2004		
PAD	S: PCB Activity Database System		
Standard Environmental Record Source: Other Standard Environmental Records			
S	earch Distance: Property		
PCB Activity Database. PADS Identifies generators, transporters, commercial storers and/or brokers and disposers of PCB's who are required to notify the EPA of such activities.			
D	Date of Government Version: 11/01/2010	Source: EPA	
N	lumber of Days to Update: 98	Telephone: 202-566-0500	
L	ast EDR Contact :04/19/2013		
PCB TRANSFORMER: PCB Transformer Registration Database			
Standard Environmental Record Source: Other Standard Environmental Records Search Distance: Property			
The database of PCB transformer registrations that includes all PCB registration submittals.			
D	Date of Government Version: 02/01/2011	Source: Environmental Protection Agency	
	lumber of Days to Update: 83	Telephone: 202-566-0517	
L	ast EDR Contact :02/01/2013		
Proposed NPL: Proposed National Priority List Sites			
-	tandard Environmental Record Source: Federal NPL		
S	earch Distance: 0.333 Mile		

A site that has been proposed for listing on the NationalPriorities List through the issuance of a proposed rule in the Federal Register.EPA then accepts public comments on the site, responds to the comments, and places on the NPL those sites that continue to meet therequirements for listing.

Date of Government Version: 02/01/2013

Source: EPA

Number of Days to Update: 12 Last EDR Contact :04/10/2013 Telephone: Not Reported

RAATS: RCRA Administrative Action Tracking System

Standard Environmental Record Source: Other Standard Environmental Records Search Distance: Property

RCRA Administration Action Tracking System. RAATS contains records based on enforcement actions issued under RCRA pertaining to major violators and includes administrative and civil actions brought by the EPA. For administration actions after September 30, 1995, data entry in the RAATS database was discontinued. EPA will retain a copy of the database for historical records. It was necessary to terminate RAATS because a decrease in agency resources made it impossible to continue to update the information contained in the database.

Date of Government Version: 04/17/1995Source: EPANumber of Days to Update: 35Telephone: 202-564-4104Last EDR Contact :06/02/2008Telephone: 202-564-4104

RADINFO: Radiation Information Database

Standard Environmental Record Source: Other Standard Environmental Records Search Distance: Property

The Radiation Information Database (RADINFO) contains information about facilities that are regulated by U.S. Environmental Protection Agency (EPA) regulations for radiation and radioactivity.

Date of Government Version: 01/08/2013 Number of Days to Update: 93 Last EDR Contact :04/11/2013

RCRA NonGen / NLR: RCRA - Non Generators

Standard Environmental Record Source: Other Standard Environmental Records Search Distance: Property

RCRAInfo is EPA's comprehensive information system, providing access to data supporting the Resource Conservation and Recovery Act (RCRA) of 1976 and the Hazardous and Solid Waste Amendments (HSWA) of 1984. The database includes selective information on sites which generate, transport, store, treat and/or dispose of hazardous waste as defined by the Resource Conservation and Recovery Act (RCRA). Non-Generators do not presently generate hazardous waste.

Date of Government Version: 02/12/2013 Number of Days to Update: 12 Last EDR Contact :04/03/2013 Source: Environmental Protection Agency Telephone: 703-308-8895

Source: Environmental Protection Agency

Telephone: 202-343-9775

RCRA-CESQG: RCRA - Conditionally Exempt Small Quantity Generators

Standard Environmental Record Source: Federal RCRA generators list

Search Distance: Property

RCRAInfo is EPA's comprehensive information system, providing access to data supporting the Resource Conservation and Recovery Act (RCRA) of 1976 and the Hazardous and Solid Waste Amendments (HSWA) of 1984. The database includes selective information on sites which generate, transport, store, treat and/or dispose of hazardous waste as defined by the Resource Conservation and Recovery Act (RCRA). Conditionally exempt small quantity generators (CESQGs) generate less than 100 kg of hazardous waste, or less than 1 kg of acutely hazardous waste per month.

Date of Government Version: 02/12/2013 Number of Days to Update: 12 Last EDR Contact :04/03/2013 Source: Environmental Protection Agency Telephone: 703-308-8895

RCRA-LQG: RCRA - Large Quantity Generators

Standard Environmental Record Source: Federal RCRA generators list Search Distance: Property

RCRAInfo is EPA's comprehensive information system, providing access to data supporting the Resource Conservation and Recovery Act (RCRA) of 1976 and the Hazardous and Solid Waste Amendments (HSWA) of 1984. The database includes selective information on sites which generate, transport, store, treat and/or dispose of hazardous waste as defined by the Resource Conservation and Recovery Act (RCRA). Large quantity generatos (LQGs) generate over 1,000 kilograms (kg) of hazardous waste, or over 1 kg of acutely hazardous waste per month.

Date of Government Version: 02/12/2013 Number of Days to Update: 12 Last EDR Contact :04/03/2013 Source: Environmental Protection Agency Telephone: 703-308-8895

RCRA-SQG: RCRA - Small Quantity Generators

Standard Environmental Record Source: Federal RCRA generators list Search Distance: Property

RCRAInfo is EPA's comprehensive information system, providing access to data supporting the Resource Conservation and Recovery Act (RCRA) of 1976 and the Hazardous and Solid Waste Amendments (HSWA) of 1984. The database includes selective information on sites which generate, transport, store, treat and/or dispose of hazardous waste as defined by the Resource Conservation and Recovery Act (RCRA). Small quantity generators (SQGs) generate between 100 kg and 1,000 kg of hazardous waste per month.

Date of Government Version: 02/12/2013 Number of Days to Update: 12 Last EDR Contact :04/03/2013 Source: Environmental Protection Agency Telephone: 703-308-8895

RCRA-TSDF: RCRA - Treatment, Storage and Disposal

Standard Environmental Record Source: Federal RCRA TSD facilities list Search Distance: 0.333 Mile

RCRAInfo is EPA's comprehensive information system, providing access to data supporting the Resource Conservation and Recovery Act (RCRA) of 1976 and the Hazardous and Solid Waste Amendments (HSWA) of 1984. The database includes selective information on sites which generate, transport, store, treat and/or dispose of hazardous waste as defined by the Resource Conservation and Recovery Act (RCRA). Transporters are individuals or entities that move hazardous waste from the generator offsite to a facility that can recycle, treat, store, or dispose of the waste. TSDFs treat, store, or dispose of the waste.

Date of Government Version: 02/12/2013 Number of Days to Update: 12 Last EDR Contact :04/03/2013 Source: Environmental Protection Agency Telephone: 703-308-8895

ROD: Records Of Decision

Standard Environmental Record Source: Federal NPL Search Distance: 0.333 Mile

Record of Decision. ROD documents mandate a permanent remedy at an NPL (Superfund) site containing technical and health information to aid in the cleanup.

Date of Government Version: 12/18/2012 Number of Days to Update: 30 Last EDR Contact :03/13/2013 Source: EPA Telephone: 703-416-0223

SCRD DRYCLEANERS: State Coalition for Remediation of Drycleaners Listing

Standard Environmental Record Source: Other Standard Environmental Records Search Distance: 0.333 Mile

The State Coalition for Remediation of Drycleaners was established in 1998, with support from the U.S. EPA Office of Superfund Remediation and Technology Innovation. It is comprised of representatives of states with established drycleaner remediation programs. Currently the member states are Alabama, Connecticut, Florida, Illinois, Kansas, Minnesota, Missouri, North Carolina, Oregon, South Carolina, Tennessee, Texas, and Wisconsin.

Date of Government Version: 03/07/2011

Source: Environmental Protection Agency

Number of Days to Update: 54 Last EDR Contact :04/23/2013 Telephone: 615-532-8599

SSTS: Section 7 Tracking Systems

Standard Environmental Record Source: Other Standard Environmental Records Search Distance: Property

Section 7 of the Federal Insecticide, Fungicide and Rodenticide Act, as amended (92 Stat. 829) requires all registered pesticide-producing establishments to submit a report to the Environmental Protection Agency by March 1st each year. Each establishment must report the types and amounts of pesticides, active ingredients and devices being produced, and those having been produced and sold or distributed in the past year.

Date of Government Version: 12/31/2009Source: EPANumber of Days to Update: 77Telephone: 202-564-4203Last EDR Contact :04/29/2013Telephone: 202-564-4203

TRIS: Toxic Chemical Release Inventory System

Standard Environmental Record Source: Other Standard Environmental Records Search Distance: Property

Toxic Release Inventory System. TRIS identifies facilities which release toxic chemicals to the air, water and land in reportable quantities under SARA Title III Section 313.

Date of Government Version: 12/31/2009 Number of Days to Update: 131 Last EDR Contact :02/26/2013 Source: EPA Telephone: 202-566-0250

TSCA: Toxic Substances Control Act

Standard Environmental Record Source: Other Standard Environmental Records Search Distance: Property

Toxic Substances Control Act. TSCA identifies manufacturers and importers of chemical substances included on the TSCA Chemical Substance Inventory list. It includes data on the production volume of these substances by plant site.

Date of Government Version: 12/31/2006 Number of Days to Update: 64 Last EDR Contact :03/28/2013 Source: EPA

Telephone: 202-260-5521

UMTRA: Uranium Mill Tailings Sites

Standard Environmental Record Source: Other Standard Environmental Records Search Distance: 0.333 Mile

Uranium ore was mined by private companies for federal government use in national defense programs. When the mills shut down, large piles of the sand-like material (mill tailings) remain after uranium has been extracted from the ore. Levels of human exposure to radioactive materials from the piles are low; however, in some cases tailings were used as construction materials before the potential health hazards of the tailings were recognized.

Date of Government Version: 09/14/2010 Number of Days to Update: 146 Last EDR Contact :02/25/2013 Source: Department of Energy Telephone: 505-845-0011

US AIRS (AFS): Aerometric Information Retrieval System Facility Subsystem (AFS) Standard Environmental Record Source: Other Standard Environmental Records Search Distance: Property

The database is a sub-system of Aerometric Information Retrieval System (AIRS). AFS contains compliance data on air pollution point sources regulated by the U.S. EPA and/or state and local air regulatory agencies. This information comes from source reports by various stationary sources of air pollution, such as electric power plants, steel mills, factories, and universities, and provides information about the air pollutants they produce. Action, air program, air program pollutant, and general level plant data. It is used to track emissions and compliance data from industrial plants.

Date of Government Version: 11/15/2012 Number of Days to Update: 91 Last EDR Contact :04/01/2013

Source: FPA Telephone: 202-564-5962

US AIRS MINOR: Air Facility System Data

Standard Environmental Record Source: Other Standard Environmental Records A listing of minor source facilities.

Date of Government Version: 11/15/2012 Number of Days to Update: 91 Last EDR Contact :04/01/2013

Source: EPA Telephone: 202-564-5962

US BROWNFIELDS: A Listing of Brownfields Sites

Standard Environmental Record Source: Other Standard Environmental Records Search Distance: 0.333 Mile

Brownfields are real property, the expansion, redevelopment, or reuse of which may be complicated by the presence or potential presence of a hazardous substance, pollutant, or contaminant. Cleaning up and reinvesting in these properties takes development pressures off of undeveloped, open land, and both improves and protects the environment. Assessment, Cleanup and Redevelopment Exchange System (ACRES) stores information reported by EPA Brownfields grant recipients on brownfields properties assessed or cleaned up with grant funding as well as information on Targeted Brownfields Assessments performed by EPA Regions. A listing of ACRES Brownfield sites is obtained from Cleanups in My Community. Cleanups in My Community provides information on Brownfields properties for which information is reported back to EPA, as well as areas served by Brownfields grant programs. served by Brownfields grant programs.

Date of Government Version: 12/10/2012

Number of Days to Update: 9 Last EDR Contact :03/26/2013 Source: Environmental Protection Agency Telephone: 202-566-2777

US CDL: Clandestine Drug Labs

Standard Environmental Record Source: Other Standard Environmental Records Search Distance: Property

A listing of clandestine drug lab locations. The U.S. Department of Justice ("the Department") provides this web site as a public service. It contains addresses of some locations where law enforcement agencies reported they found chemicals or other items that indicated the presence of either clandestine drug laboratories or dumpsites. In most cases, the source of the entries is not the Department, and the Department has not verified the entry and does not guarantee its accuracy. Members of the public must verify the accuracy of all entries by, for example, contacting local law enforcement and local health departments

Date of Government Version: 11/14/2012 Number of Days to Update: 66 Last EDR Contact :03/04/2013

Source: Drug Enforcement Administration Telephone: 202-307-1000

US ENG CONTROLS: Engineering Controls Sites List

Standard Environmental Record Source: Federal institutional controls / engineering controls registries Search Distance: Property

A listing of sites with engineering controls in place. Engineering controls include various forms of caps, building foundations, liners, and treatment methods to create pathway elimination for regulated substances to enter environmental media or effect human health.

Date of Government Version: 12/19/2012 Number of Days to Update: 63

Source: Environmental Protection Agency Telephone: 703-603-0695

Last EDR Contact :03/11/2013

US FIN ASSUR: Financial Assurance Information

Standard Environmental Record Source: Other Standard Environmental Records Search Distance: Property

All owners and operators of facilities that treat, store, or dispose of hazardous waste are required to provide proof that they will have sufficient funds to pay for the clean up, closure, and post-closure care of their facilities.

Date of Government Version: 11/20/2012 Number of Days to Update: 89 Last EDR Contact :02/19/2013 Source: Environmental Protection Agency Telephone: 202-566-1917

US HIST CDL: National Clandestine Laboratory Register

Standard Environmental Record Source: Other Standard Environmental Records

Search Distance: Property

A listing of clandestine drug lab locations. The U.S. Department of Justice ("the Department") provides this web site as a public service. It contains addresses of some locations where law enforcement agencies reported they found chemicals or other items that indicated the presence of either clandestine drug laboratories or dumpsites. In most cases, the source of the entries is not the Department, and the Department has not verified the entry and does not guarantee its accuracy. Members of the public must verify the accuracy of all entries by, for example, contacting local law enforcement and local health departments.

Date of Government Version: 09/01/2007 Number of Days to Update: 131 Last EDR Contact :03/23/2009 Source: Drug Enforcement Administration Telephone: 202-307-1000

US INST CONTROL: Sites with Institutional Controls

Standard Environmental Record Source: Federal institutional controls / engineering controls registries Search Distance: Property

A listing of sites with institutional controls in place. Institutional controls include administrative measures, such as groundwater use restrictions, construction restrictions, property use restrictions, and post remediation care requirements intended to prevent exposure to contaminants remaining on site. Deed restrictions are generally required as part of the institutional controls.

Date of Government Version: 12/19/2012 Number of Days to Update: 63 Last EDR Contact :03/11/2013 Source: Environmental Protection Agency Telephone: 703-603-0695

US MINES: Mines Master Index File

Standard Environmental Record Source: Other Standard Environmental Records Search Distance: Property

Contains all mine identification numbers issued for mines active or opened since 1971. The data also includes violation information.

Date of Government Version: 08/18/2011

Number of Days to Update: 21 Last EDR Contact :03/06/2013 Source: Department of Labor, Mine Safety and Health Administration Telephone: 303-231-5959

DOD: Department of Defense Sites

Standard Environmental Record Source: Other Standard Environmental Records Search Distance: 0.333 Mile

This data set consists of federally owned or administered lands, administered by the Department of Defense, that have any area equal to or greater than 640 acres of the United States, Puerto Rico, and the U.S. Virgin Islands.

Number of Days to Update: 62 Last EDR Contact :04/19/2013 Telephone: 888-275-8747

INDIAN RESERV: Indian Reservations

Standard Environmental Record Source: Other Standard Environmental Records Search Distance: Property

This map layer portrays Indian administered lands of the United States that have any area equal to or greater than 640 acres.

Date of Government Version: 12/31/2005 Number of Days to Update: 34 Last EDR Contact :04/19/2013 Source: USGS Telephone: 202-208-3710

PWS: Public Water System Data

Standard Environmental Record Source: Other Standard Environmental Records Search Distance: Property

This Safe Drinking Water Information System (SDWIS) file contains public water systems name and address, population served and the primary source of water

Date of Government Version: 04/12/2007 Number of Days to Update: N/A Last EDR Contact :03/11/2013 Source: EPA Telephone: Not Reported

HISTORICAL USE RECORDS

EDR MGP: EDR Proprietary Manufactured Gas Plants

Standard Environmental Record Source: Former manufactured Gas Plants Search Distance: 0.333 Mile

The EDR Proprietary Manufactured Gas Plant Database includes records of coal gas plants (manufactured gas plants) compiled by EDR's researchers. Manufactured gas sites were used in the United States from the 1800's to 1950's to produce a gas that could be distributed and used as fuel. These plants used whale oil, rosin, coal, or a mixture of coal, oil, and water that also produced a significant amount of waste. Many of the byproducts of the gas production, such as coal tar (oily waste containing volatile and non-volatile chemicals), sludges, oils and other compounds are potentially hazardous to human health and the environment. The byproduct from this process was frequently disposed of directly at the plant site and can remain or spread slowly, serving as a continuous source of soil and groundwater contamination.

Date of Government Version: 08/28/2009Source: EDR, Inc.Number of Days to Update: 55Telephone: Not ReportedLast EDR Contact :11/30/2012Telephone: Not Reported

EDR US Hist Auto Stat: EDR Exclusive Historic Gas Stations

Standard Environmental Record Source: Historical Gas Stations

Search Distance: 0.25 Mile

EDR has searched selected national collections of business directories and has collected listings of potential gas station/filling station/service station sites that were available to EDR researchers. EDR's review was limited to those categories of sources that might, in EDR's opinion, include gas station/filling station/service station establishments. The categories reviewed included, but were not limited to gas, gas station, gasoline station, filling station, auto, automobile repair, auto service station, service station, etc. This database falls within a category of information EDR classifies as "High Risk Historical Records", or HRHR. EDR's HRHR effort presents unique and sometimes proprietary data about past sites and operations that typically create environmental concerns, but may not show up in current government records searches.

Date of Government Version: 02/20/2007 Number of Days to Update: 42 Last EDR Contact :02/21/2007 Source: EDR, Inc.

Telephone: Not Reported

EDR US Hist Cleaners: EDR Exclusive Historic Dry Cleaners

Standard Environmental Record Source: Historical Dry Cleaners

Search Distance: 0.25 Mile

EDR has searched selected national collections of business directories and has collected listings of potential dry cleaner sites that were available to EDR researchers. EDR's review was limited to those categories of sources that might, in EDR's opinion, include dry cleaning establishments. The categories reviewed included, but were not limited to dry cleaners, cleaners, laundry, laundromat, cleaning/laundry, wash & dry etc. This database falls within a category of information EDR classifies as "High Risk Historical Records", or HRHR. EDR's HRHR effort presents unique and sometimes proprietary data about past sites and operations that typically create environmental concerns, but may not show up in current government records searches.

Date of Government Version: 02/20/2007 Number of Days to Update: 42 Last EDR Contact :02/21/2007 Source: EDR, Inc. Telephone: Not Reported

TOPOGRAPHIC INFORMATION

USGS 7.5' Digital Elevation Model (DEM)

Source: United States Geologic Survey

EDR acquired the USGS 7.5' Digital Elevation Model in 2002 and updated it in 2006. The 7.5' minute DEM corresponds to the USGS 1:24,000- and 1:25,000-scale topographic quadrangle maps. The DEM provides elevation data with consistent elevation units and projection.

HYDROLOGIC INFORMATION

Flood Zone Data: This data, available in select counties across the country, was obtained by EDR in 1999 from the Federal Emergency Management Agency (FEMA). Data depicts 100-year and 500-year flood zones as defined by FEMA.

NWI: National Wetlands Inventory. This data, available in select counties across the country, was obtained by EDR in 2002 and 2005 from the U.S. Fish and Wildlife Service.

HYDROGEOLOGIC INFORMATION

AQUIFLOW[®] Information System

Source: EDR proprietary database of groundwater flow information

EDR has developed the AQUIFLOW[®] Information System (AIS) to provide data on the general direction of groundwater flow at specific points. EDR has reviewed reports submitted to regulatory authorities at select sites and has extracted the date of the report, hydrogeologically determined groundwater flow direction and depth to water table information.

GEOLOGIC INFORMATION

STATSGO: State Soil Geographic Database

Source: Department of Agriculture, Natural Resources Conservation Services. The U.S. Department of Agriculture's (USDA) Natural Resources Conservation Service (NRCS) leads the national Conservation Soil Survey (NCSS) and is responsible for collecting, storing, maintaining and distributing soil survey information for privately owned lands in the United States. A soil map in a soil survey is a representation of soil patterns in a landscape. Soil maps for STATSGO are compiled by generalizing more detailed (SSURGO) soil survey maps.

SSURGO: Soil Survey Geographic Database

Source: Department of Agriculture, Natural Resources Conservation Services (NRCS)

Telephone: 800-672-5559

SSURGO is the most detailed level of mapping done by the Natural Resources Conservation Services, mapping scales generally range from 1:12,000 to 1:63,360. Field mapping methods using national standards are used to construct the soil maps in the Soil Survey Geographic (SSURGO) database. SSURGO digitizing duplicates the original soil survey maps. This level of mapping is designed for use by landowners, townships and county natural resource planning and management.

STREET AND ADDRESS INFORMATION

© 2006 Tele Atlas North America, Inc. All rights reserved. This material is proprietary and the subject of copyright protection and other intellectual property rights owned by or licensed to Tele Atlas North America, Inc. The use of this material is subject to the terms of a license agreement. You will be held liable for any unauthorized copying or disclosure of this material.



Statutory Checklist Subject to §58.5

PROJECT NAME:	Baker Commons

DESCRIPTION: Rental Rehab

LOCATION: 106 Packard, Ann Arbor, MI 48104

- Status "A" Activity does not require formal consultation with an outside agency and does not affect the resource in question.
- Status "B" Activity triggers formal compliance consultation with the oversight agency and/or affects the resource in question.

Statutes, Executive Orders, and Regulations listed at 24 CFR §58.5	Status	Compliance Documentation
Historic Preservation [36 CFR Part 800]	A	The Subject Property is less than 50 years old therefore not subject to Historic Preservation requirements.
Floodplain Management [24 CFR Part 55; Executive Order 11988]	А	According to the attached Environmental Data Resources Inc. (EDR) NEPA Report, the Subject Property is not located in a 100 year or 500 year FEMA flood plain.
	1	
Wetland Protection [Executive Order 11990]	A	According to the attached EDR NEPA Report, the Subject Property is not listed in the National Wetlands Inventory.
· · · · · · · · · · · · · · · · · · ·	-	
Coastal Zone Management Act [16 U.S.C. 1451, §§ 307(c), (d)]	A	According to the attached Michigan Department of Environmental Quality (MDEQ) Coastal Zone Management Map list, Washtenaw County has no Coastal Zone Management Areas.



Statutes, Executive Orders, and Regulations listed at 24 CFR §58.5	Status	Compliance Documentation
Sole Source Aquifers [40 CFR Part 149]	А	According to the attached Designated Sole Source Aquifers In EPA Region 5 Map, the Subject Property is not located within a sole source aquifer.
Endangered Species Act [50 CFR Part 402]	A	According to the attached EDR NEPA Report, the US Fish and Wildlife Service does not list any threatened or endangered species in the area of the Subject Property.
Wild and Scenic Rivers Act [16 U.S.C. 1271, §§ 7(b), (c)]	A	According to the attached Michigan Department of Natural Resources map of wild and scenic rivers, no federal or state wild and scenic rivers are located in the area of the Subject Property.
Clean Air Act [40 CFR Parts 6, 51, 93]	A	According to the attached MDEQ air quality attainment map, the Detroit Metropolitan Area is a nonattainment area for fine particulates. However, all Michigan counties are in compliance with current PM2.5 Standards.
Farmland Protection Policy Act [7 CFR Part 658]	A	The Subject Property is developed, urban land and is therefore not subject to the Farmland Protection Policy Act.
Environmental Justice [Executive Order 12898]	А	The project will have no adverse health or environmental effects to impact populations of the city.
Noise Abatement and Control [24 CFR Part 51, Subpart B]	В	A Railroad is located within 3,000 feet, two civilian airfields are within 15 miles and the Subject Property is within 1,000 feet of a busy roadway. If rehab of these units is planned, a determination will be made as to whether or not noise attenuation is required to mitigate high noise levels.
Explosive and Flammable Operations [24 CFR Part 51, Subpart C]	A	According to the attached EDR Environmental Database Report, the Subject Property is not located within the immediate vicinity of hazardous industrial operations handling fuel or chemicals of an explosive or flammable nature.

Statutes, Executive Orders, and Regulations listed at 24 CFR §58.5	Status	Compliance Documentation		
Toxic Chemicals and Radioactive Materials [24CFR Part 58, § 5(i)(2)]		According to the attached EDR Environmental Database Report and Historic Sanborn Fire Insurance Maps, the Subject Property is not listed on an EPA or CERCLA list; is not located near listed toxic or solid waste landfill sites; does not have an underground storage tank and is not known or suspected to be contaminated by toxic chemicals or radioactive materials.		
Airport Clear Zones and Accident Potential Zones [24 CFR Part 51, Subpart D]	A	The closest airport is approximately 3.5 miles from the Subject Property and beyond the airport clear zone and accident potential zone.		

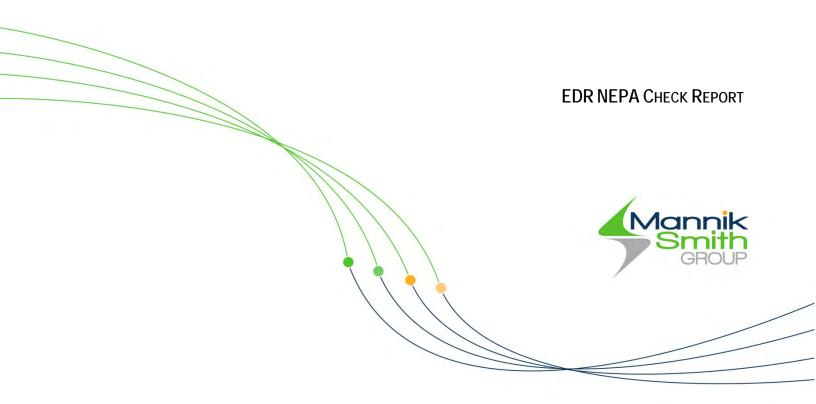
DETERMINATION:

- This project converts to Exempt, per § 58.34(a)(12), because it does not require any mitigation for compliance with any listed statutes or authorities, nor requires any formal permit or license (Status "A" has been determined in the status column for all authorities). Funds may be drawn down for this (now) EXEMPT project; OR
- This project cannot convert to Exempt because one or more statutes/authorities require consultation or mitigation. Complete consultation/mitigation requirements, publish NOI/RROF and obtain Authority to Use Grant Funds (HUD 7015.16) per §§ 58.70 and 58.71 before drawing down funds; OR
- The unusual circumstances of this project may result in a significant environmental impact. This project requires preparation of an Environmental Assessment (EA). Prepare the EA according to 24 CFR Part 58 Subpart E.

PREPARER SIGNATURE:

1,4

DATE: May 9, 2013

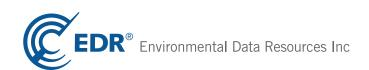


Baker Commons

106 Packard Ann Arbor, MI 48104

Inquiry Number: 3590219.1s April 29, 2013

EDR NEPACheck®



440 Wheelers Farms Road Milford, CT 06461 Toll Free: 800.352.0050 www.edrnet.com

TABLE OF CONTENTS

SECTION	PAGE
EDR NEPACheck [®] Description	. 1
Map Findings Summary	2
Natural Areas	3
Historic Sites	5
Flood Plain	44
Wetlands	46
Wetlands Classification System	48
FCC & FAA Sites	52
Key Contacts and Government Records Searched	77

Thank you for your business. Please contact EDR at 1-800-352-0050 with any questions or comments.

Disclaimer - Copyright and Trademark Notice

This Report contains certain information obtained from a variety of public and other sources reasonably available to Environmental Data Resources, Inc. It cannot be concluded from this Report that coverage information for the target and surrounding properties does not exist from other sources. NO WARRANTY EXPRESSED OR IMPLIED, IS MADE WHATSOEVER IN CONNECTION WITH THIS REPORT. ENVIRONMENTAL DATA RESOURCES, INC. SPECIFICALLY DISCLAIMS THE MAKING OF ANY SUCH WARRANTIES, INCLUDING WITHOUT LIMITATION, MERCHANTABILITY OR FITNESS FOR A PARTICULAR USE OR PURPOSE. ALL RISK IS ASSUMED BY THE USER. IN NO EVENT SHALL ENVIRONMENTAL DATA RESOURCES, INC. BE LIABLE TO ANYONE, WHETHER ARISING OUT OF ERRORS OR OMISSIONS, NEGLIGENCE, ACCIDENT OR ANY OTHER CAUSE, FOR ANY LOSS OF DAMAGE, INCLUDING, WITHOUT LIMITATION, SPECIAL, INCIDENTAL, CONSEQUENTIAL, OR EXEMPLARY DAMAGES. ANY LIABILITY ON THE PART OF ENVIRONMENTAL DATA RESOURCES, INC. IS STRICTLY LIMITED TO A REFUND OF THE AMOUNT PAID FOR THIS REPORT. Purchaser accepts this Report "AS IS". Any analyses, estimates, ratings, environmental risk levels or risk codes provided in this Report are provided for illustrative purposes only, and are not intended to provide, nor should they be interpreted as providing any facts regarding, or prediction or forecast of, any environmental risk for any property. Only a Phase I Environmental Sit Assessment performed by an environmental professional can provide information regarding the environmental risk for any property. Additionally, the information provided in this Report is not to be construed as legal advice.

Copyright 2013 by Environmental Data Resources, Inc. All rights reserved. Reproduction in any media or format, in whole or in part, of any report or map of Environmental Data Resources, Inc., or its affiliates, is prohibited without prior written permission.

EDR and its logos (including Sanborn and Sanborn Map) are trademarks of Environmental Data Resources, Inc. or its affiliates. All other trademarks used herein are the property of their respective owners.

EDR NEPACheck[®] DESCRIPTION

The National Environmental Policy Act of 1969 (NEPA) requires that Federal agencies include in their decision-making processes appropriate and careful consideration of all environmental effects and actions, analyze potential environmental effects of proposed actions and their alternatives for public understanding and scrutiny, avoid or minimize adverse effects of proposed actions, and restore and enhance environmental quality as much as possible.

The EDR NEPACheck provides information which may be used, in conjunction with additional research, to determine whether a proposed site or action will have significant environmental effect.

The report provides maps and data for the following items (where available). Search results are provided in the Map Findings Summary on page 2 of this report.

Section Natural Areas Map • Federal Lands Data:	Regulation
 Officially designated wilderness areas Officially designated wildlife preserves, sanctuaries and refuges 	47 CFR 1.1307(1) 47 CFR 1.1307(2)
 Wild and scenic rivers Fish and Wildlife Threatened or Endangered Species, Fish 	40 CFR 6.302(e) 40 CFR 6.302 47 CFR 1.1307(3); 40 CFR 6.302
and Wildlife, Critical Habitat Data (where available)	
Historic Sites Map • National Register of Historic Places • State Historic Places (where available) • Indian Reservations	47 CFR 1.1307(4); 40 CFR 6.302
Flood Plain Map • National Flood Plain Data (where available)	47 CFR 1.1307(6); 40 CFR 6.302
Wetlands Map National Wetlands Inventory Data (where available) 	47 CFR 1.1307(7); 40 CFR 6.302
 FCC & FAA Map FCC antenna/tower sites, FAA Markings and Obstructions, Airports, Topographic gradient 	47 CFR 1.1307(8)
Key Contacts and Government Records Searched	

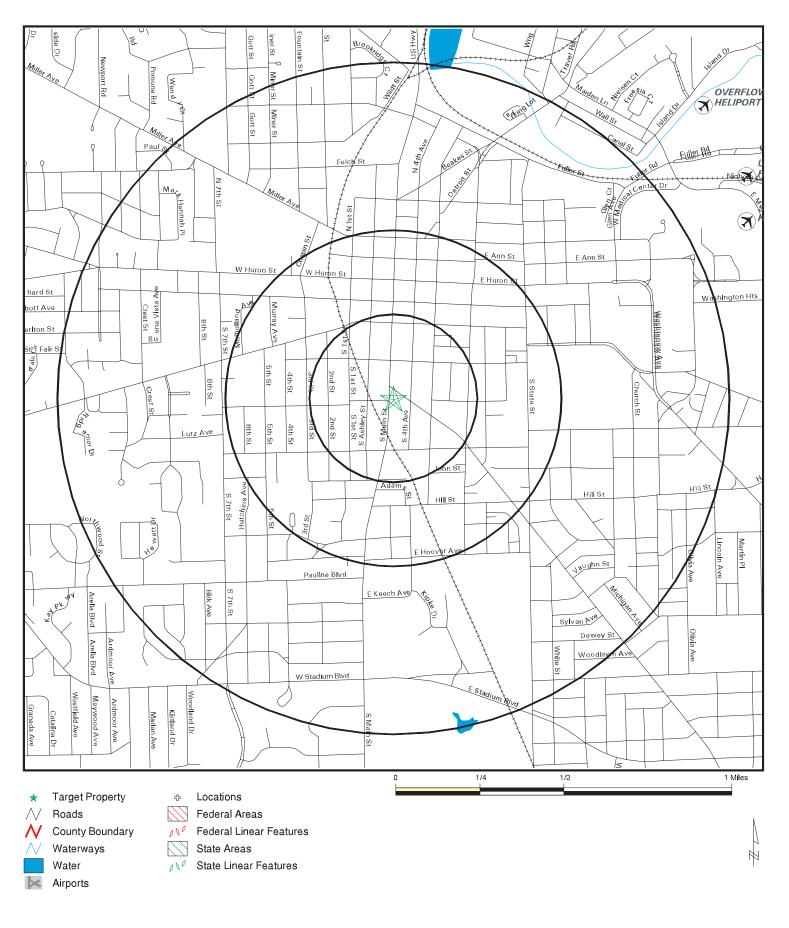
MAP FINDINGS SUMMARY

The databases searched in this report are listed below. Database descriptions and other agency contact information is contained in the Key Contacts and Government Records Searched section on page 77 of this report.

TARGET PROPERTY ADDRESS

BAKER COMMONS 106 PACKARD ANN ARBOR, MI 48104		Inquiry #: 3590219.1s Date: 4/29/13				
TARGET PROPERTY COORDINATES	6					
Latitude (North): Longitude (West): Universal Tranverse Mer UTM X (Meters): UTM Y (Meters):	cator:	42.276299 - 42° 16 83.748497 - 83° 44 Zone 17 273348.4 4683899.0		Search		
Applicable Regulation from 47 CFR/FC	C Checklist	Database		Distance (Miles)	Within Search	Within 1/8 Mile
NATURAL AREAS MAP 1.1307a (1) Officially Designated Wildle 1.1307a (2) Officially Designated Wildle 1.1307a (2) Officially Designated Wildle 1.1307a (3) Threatened or Endangered Critical Habitat	fe Preserve fe Preserve	US Federal Lan US Federal Lan MI Park Facilitie County Endang	ds es	1.00 1.00 1.00 County	NO NO NO YES	NO NO N/A
HISTORIC SITES MAP 1.1307a (4) Listed or eligible for Nation 1.1307a (4) Listed or eligible for Nation		National Regist MI Historic Site Indian Reservat	6	1.00 1.00 1.00	YES YES NO	YES YES NO
FLOODPLAIN MAP 1.1307 (6) Located in a Flood Plain		FLOODPLAIN		1.00	NO	NO
WETLANDS MAP 1.1307 (7) Change in surface features	(wetland fill)	NWI		1.00	YES	NO
FCC & FAA SITES MAP						
		Cellular 4G Cellular Antenna Structu Towers AM Antenna FM Antenna FAA DOF Airports Power Lines	ure Registration	1.00 1.00 1.00 1.00 1.00 1.00 1.00 1.00	NO NO YES NO YES YES NO	NO NO NO NO NO NO

Natural Areas Map



	CLIENT: T CONTACT: M INQUIRY #: 3		
LAT/LONG: 42.2763 / 83.7485		April 29, 2013	TC3590219.1s Page 3 of 83

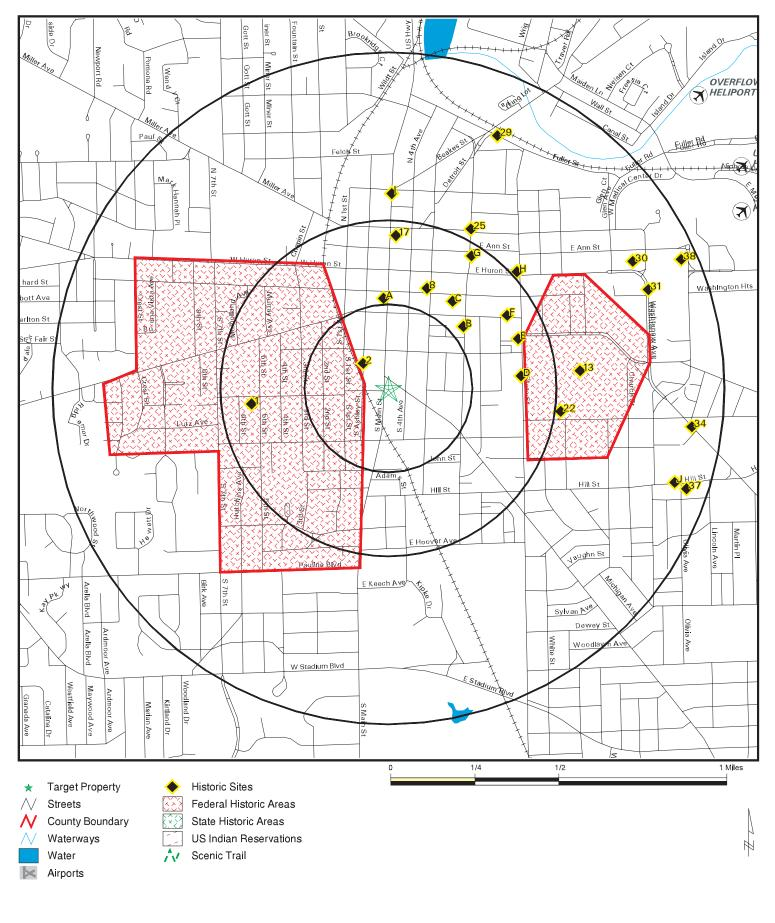
NATURAL AREAS MAP FINDINGS

Endangered Species Listed for: WASHTENAW County, MI. Source: EPA Endangered Species Protection Program Database PLANT: ORCHID, EASTERN PRAIRIE FRINGED

Map ID	
Direction	
Distance	EDR ID
Distance (ft.)	Database

No mapped sites were found in EDR's search of available government records within the search radius around the target property.

Historic Sites Map



SITE NAME: Baker Comm ADDRESS: 106 Packard			The Mannik & Smith Group Michelle Henn	
Ann Arbor MI	48104 IN	NQUIRY #:	3590219.1s	
LAT/LONG: 42.2763 / 83.	7485 D	DATE:	April 29, 2013	TC3590219.1s Page 5 of 83

Map ID Direction Distance Distance (ft.)

EDR ID Database

1 West 0-1/8 mi 376	Resname: Address: City: Vicinity: County: State: Certdate: Multname: Acre:	72000661 National Register of Hist. Places Old West Side Historic District Bounded roughly by 7th, Main, and Huron Sts., Pauline Blvd., and Crest Ave. Ann Arbor Not Reported Washtenaw MICHIGAN 19720414 Not Reported 250.0+
2 NW 0-1/8 mi		MI2005NONMAK025 MI Historic Sites
558	Street num: Street dir: Street: City: Township: Zip code: Site key: Name: Resource t: Std add: Std city: Std zip: Std error: Std er det: Add leftov: Bound add: Bound key: Stadd: Av add: Av add: Av zone: Av status: Av score: Av status: Av score: Priname: Priority: Listid: Nameid: Primary: Geogtype: Propertyty: Nomatch: Comments: G:	Not Reported Not Reported Ashley Ann Arbor Not Reported 2217 Not Reported building 416 S Ashley St Ann Arbor 48103 11 11.5,14.1,14.2 Not Reported 102 133 Y 416 S ASHLEY ST 48103 M 100 Not Reported 102 133 Y 416 S ASHLEY ST 48103 M 100 Not Reported Not Reported A Not Reported Not Reported No

Map ID
Direction
Distance
Distance (ft.)

EDR ID Database

Locname: Moreinfo: File: Edr id: Toledo, Ann Arbor and Northern Michigan Railroad Ann Arbor Depot Not Reported srhs-non markers MI2005NONMAK025

A3 North 1/4-1/2 mi 1391	Resname: Address: City: Vicinity: County: State: Certdate: Multname: Acre:	First National Bank Building 201 S. Main St. Ann Arbor Not Reported Washtenaw MICHIGAN 19821124 Not Reported 0.2+	82000547 National Register of Hist. Places
A4 North 1/4-1/2 mi 1460	Resname: Address: City:	Germania Building Complex 119-123 W. Washington St. and 209-211 Ashley St Ann Arbor	83000893 National Register of Hist. Places

National Registe Germania Building Complex 119-123 W. Washington St. and 209-211 Ashley St. Ann Arbor Not Reported Washtenaw MICHIGAN 19830310 Not Reported 0.9+

B5 NE 1/4-1/2 mi 1506 Resname: Address: City: Vicinity: County: State: Certdate: Multname: Acre:

Vicinity:

County:

Multname: Acre:

State: Certdate:

> Bennett, Henry, House 312 S. Division St. Ann Arbor Not Reported Washtenaw MICHIGAN 19730301 Not Reported 0.9+

73000959 National Register of Hist. Places

B6 NE 1/4-1/2 mi 1548

MI2005NRHP00778 MI Historic Sites

Not Reported

Map ID Direction Distance Distance (ft.)

EDR ID Database

Street num: Street dir: Street: City: Township: Locname: Std add: Zip code: Site key: Name: Resource t: Std error: Std zip: Std city: Std er det: Add leftov: Bound add: Bound key: Propertyty: Stadd: Av add: Av zone: Av status: Av score: Av side: Priname: Priority: Listid: Nameid: Primary: Geogtype: Proptypeid: Nomatch: Comments: G: Moreinfo: Doc: District: Site id 33: File: Edr id:

Not Reported 312 South Division Street, south of E. Liberty Street Ann Arbor Not Reported Bennett, Henry, House 312 S Division St Not Reported 14436 Not Reported Not Reported 11 48104 Ann Arbor 11.6,11.8,11.10,13.1,14.1,14.2 Of E Liberty Street 2535 2566 frame house Υ 312 S DIVISION ST 48104 Μ 100 L Not Reported 2 Not Reported 2573 Yes point 1892 Not Reported Not Reported erin Not Reported Not Reported Not Reported P24903 nhl-nrhp MI2005NRHP00778

C7 NE 1/4-1/2 mi 1673

Resname: Address: City: Vicinity: County: State: Certdate:

Hoffstetter, Jacob, House 322 E. Washington St. Ann Arbor Not Reported Washtenaw MICHIGAN 19820319 82002886 National Register of Hist. Places

Direction Distance Distance (ft	.)		EDR ID Database
	Multname: Acre:	Not Reported 0.9+	
8 NNE 1/4-1/2 mi 1685	Resname: Address: City: Vicinity: County: State: Certdate: Multname: Acre:	Weinmann Block 219-223 E. Washington St. Ann Arbor Not Reported Washtenaw MICHIGAN 19830908 Not Reported 0.9+	8300089 National Register of Hist. Place
C9 NE 1/4-1/2 mi 1733	Resname: Address: City: Vicinity: County: State: Certdate: Multname: Acre:	Methodist Episcopal Church Parsonage 322 E. Washington St. Ann Arbor Not Reported Washtenaw MICHIGAN 19820318 Not Reported 0.9+	82002887 National Register of Hist. Places
D10 East 1/4-1/2 mi 2077	Resname: Address: City: Vicinity: County: State: Certdate: Multname: Acre:	Newberry Hall 434 S. State St. Ann Arbor Not Reported Washtenaw MICHIGAN 19720324 Not Reported 1.0+	72000660 National Register of Hist. Places

D11 East 1/4-1/2 mi 2112

MI2005NRHP00782 MI Historic Sites

Map ID Direction Distance

Distance (ft.)

Street num:

Street dir:

Township:

Locname:

Std add: Zip code:

Site key:

Resource t:

Std error:

Std zip:

Std city:

Std er det:

Add leftov: Bound add:

Bound key:

Propertyty:

Stadd:

Av add:

Av zone: Av status:

Av score:

Av side:

Priname:

Priority:

Nameid:

Primary:

Geogtype: Proptypeid:

Nomatch:

Moreinfo:

District:

Site id 33:

G:

Doc:

File: Edr id:

Comments:

Listid:

Name:

Street: City:

Not Reported Not Reported 434 South State Street Ann Arbor Not Reported Newberry Hall 434 S State St Not Reported 14489 Not Reported Not Reported 11 48109 Ann Arbor 11.8,11.10,14.1,14.2 Not Reported 2546 2577 stone building Υ 434 S STATE ST 48109 Μ 100 L Not Reported 2 Not Reported 2584 Yes point 2896 Not Reported Not Reported erin Not Reported Not Reported Not Reported P24914 nhl-nrhp MI2005NRHP00782

E12 ENE 1/4-1/2 mi

2116 Resname:

Address: City: Vicinity: County: State: Certdate: Nickels Arcade 326--330 S. State St. Ann Arbor Not Reported Washtenaw MICHIGAN 19870709

87001180 National Register of Hist. Places

EDR ID Database

Map ID Direction Distance Distance (ft	.)		EDR ID Database
	Multname: Acre:	Not Reported 0.9+	
13 East 1/4-1/2 mi 2154	Resname: Address: City: Vicinity: County: State: Certdate: Multname: Acre:	University Of Michigan Central Campus Hist University of Michigan campus Ann Arbor Not Reported Washtenaw MICHIGAN 19780615 Not Reported 85.0+	78001514 National Register of Hist. Places toric District
F14 ENE 1/4-1/2 mi 2154	Resname: Address: City: Vicinity: County: State: Certdate: Multname: Acre:	Michigan Theater Building 521-109 E. Llberty St. Ann Arbor Not Reported Washtenaw MICHIGAN 19801128 Not Reported 0.9+	80001917 National Register of Hist. Places
F15 ENE 1/4-1/2 mi 2228	Street num: Street dir: Street: City: Township: Locname: Std add: Zip code: Site key: Name: Resource t: Std error: Std zip: Std city:	603 E Liberty Ann Arbor Not Reported Michigan Theater Building 603 E. Liberty Street 48104 20814 Not Reported building 1 48104 Ann Arbor	MI2005NRHP00930 MI Historic Sites

Map ID Direction Distance Distance (ft.)

	Std er det:	1.1,14.1
	Add leftov:	Not Reported
	Bound add:	3254
	Bound key:	3285
	Propertyty: Stadd:	theater Y
	Av add:	603 ELIBERTY
	Av add. Av zone:	48104
	Av status:	48104 C
	Av status. Av score:	0
	Av side:	Not Reported
	Priname:	Not Reported
	Priority:	2
	Listid:	Not Reported
	Nameid:	3258
	Primary:	Yes
	Geogtype:	point
	Proptypeid:	3008
	Nomatch:	Not Reported
	Comments:	Not Reported
	G:	erin
	Moreinfo:	Not Reported
	Doc: District:	Not Reported
	Site id 33:	Not Reported P3829
	File:	nhl-nrhp
	Edrid:	MI2005NRHP00930
2 mi		
	Street num:	326-330
	Street dir:	326-330 S.
	Street:	S. State

MI2005NRHP00982 MI Historic Sites

EDR ID Database

1/4-1/2 2249

E16 ENE

> Street: City: Township: Locname: Std add: Zip code: Site key: Name: Resource t: Std error: Std zip: Std city: Std er det: Add leftov: Bound add: Bound key: Propertyty: Stadd: Av add:

State Ann Arbor Not Reported Nickels Arcade 326 S State St # 330 Not Reported 40705 Not Reported building 11 48104 Ann Arbor 11.5,12.1,12.3,14.1,14.2 Not Reported 3778 3809 arcade Υ 326 S STATE ST # 330

Map ID Direction Distance Distance (ft.)

	Av zone: Av status: Av score: Av side: Priname: Priority: Listid: Nameid: Primary: Geogtype: Proptypeid: Nomatch: Comments: G: Moreinfo: Doc: District: Site id 33: File: Edr id:	48104 C 0 Not Reported 2 Not Reported 3503 Yes point 20 Not Reported Not Reported erin Not Reported erin Not Reported Not	
17 North 1/4-1/2 mi 2405	Resname: Address: City: Vicinity: County: State: Certdate: Multname:	Main Street Post Office 220 N. Main St. Ann Arbor Not Reported Washtenaw MICHIGAN 19780522 Not Reported	National

78001512 Register of Hist. Places

G18 NNE 1/4-1/2 mi 2443

Street num: Street dir: Street: City:

Federal agency: Resource name:

Address:

State:

Acre:

County: City:

Listed date: Multiple name:

> Not Reported Not Reported 126 North Division Street Ann Arbor

U.S. POSTAL SERVICE

Main Street Post Office 220 N. Main St.

MICHIGAN

Washtenaw

Not Reported

Ann Arbor 1.9780522E+007

0.9+

MI2005NRHP00784 **MI Historic Sites**

Map ID Direction Distance Distance (ft.)

EDR ID Database

Not Reported Wilson, Judge Robert S., House 126 N Division St Not Reported 14532 Not Reported Not Reported 11 48104 Ann Arbor 11.8,11.10,14.1,14.2 Not Reported 2554 2585 brick house Υ 126 N DIVISION ST 48104 Μ 100 R Not Reported 2 Not Reported 2592 Yes point 363 Not Reported Not Reported erin Not Reported Not Reported Not Reported P24922 nhl-nrhp MI2005NRHP00784

G19

NNE 1/4-1/2 mi 2443

Street dir:

Locname:

Std add:

Zip code: Site key:

Resource t:

Name:

Street:

City: Township:

Street num: 126 N. Division St. Ann Arbor Not Reported Judge Wilson House 126 N Division St 48104 69468 Not Reported building

MI2005NRHP01013 **MI Historic Sites**

Map ID Direction Distance Dist

istance (ft.)			
	Std error: Std zip: Std city: Std er det: Add leftov: Bound add: Bound key: Propertyty: Stadd: Av add: Av add: Av zone: Av status: Av score: Av status: Av score: Av side: Priname: Priority: Listid: Nameid: Primary: Geogtype: Proptypeid: Nomatch: Comments: G: Moreinfo: Doc: District: Site id 33: File: Edr id:	Not Reported 48104 Ann Arbor Not Reported Not Reported 104981 85117 Not Reported Y 126 N DIVISION ST 48104 M 100 R Not Reported 2 Not Reported 3674 Yes point Not Reported Not Re	

G20 NNE 1/4-1/2 mi

2484 Resname: Address: City: Vicinity: County: State:

Certdate:

Acre:

Multname:

Wilson, Judge Robert S., House 126 N. Division St. Ann Arbor Not Reported Washtenaw MICHIGAN 19720316 Not Reported 0.9+

72000663 National Register of Hist. Places

EDR ID

Database

H21 NE 1/4-1/2 mi 2555 Street num: Street dir:

Not Reported Not Reported MI2005NRHP00781 **MI Historic Sites**

Map ID Direction Distance Distance (ft.)

Street: City: Township: Locname: Std add: Zip code: Site key: Name: Resource t: Std error: Std zip: Std city: Std er det: Add leftov: Bound add: Bound key: Propertyty: Stadd: Av add: Av zone: Av status: Av score: Av side: Priname: Priority: Listid: Nameid: Primary: Geogtype: Proptypeid: Nomatch: Comments: G: Moreinfo: Doc: District: Site id 33: File: Edr id:

617 East Huron Street Ann Arbor Not Reported Harris Hall 617 E Huron St Not Reported 14472 Not Reported Not Reported 11 48104 Ann Arbor 11.8,11.10,14.1,14.2 Not Reported 2543 2574 brick building Y 617 E HURON ST 48104 Μ 100 L Not Reported 2 Not Reported 2581 Yes point 144 Not Reported Not Reported erin Not Reported Not Reported Not Reported P24911 nhl-nrhp MI2005NRHP00781

22 East 1/2-1 mi 2731

Resname: Address: City: Vicinity: County: State: Certdate: Multname: Acre: President's House, University Of Michigan 815 S. University, University of Michigan campus Ann Arbor Not Reported Washtenaw MICHIGAN 19701015 Not Reported 0.9+ 70000285 National Register of Hist. Places

EDR ID

Database

TC3590219.1s Page 16 of 83

Map ID Direction Distance Distance (ft.)

H23 NE 1/2-1 mi		
2732	Street num:	Not Reported
	Street dir: Street:	Not Reported 100 North State Street
	City:	Ann Arbor
	Township:	Not Reported
	Locname:	First Unitarian Church
	Std add:	100 N State St
	Zip code:	Not Reported
	Site key:	14460
	Name: Resource t:	Not Reported
	Std error:	Not Reported 11
	Std zip:	48104
	Std city:	Ann Arbor
	Std er det:	11.8,11.10,14.1,14.2
	Add leftov:	Not Reported
	Bound add:	2540
	Bound key:	2571
	Propertyty: Stadd:	church Y
	Av add:	100 N STATE ST
	Av zone:	48104
	Av status:	M
	Av score:	100
	Av side:	R
	Priname:	Not Reported
	Priority:	2 Net Demonte d
	Listid: Nameid:	Not Reported 2578
	Primary:	Yes
	Geogtype:	point
	Proptypeid:	931
	Nomatch:	Not Reported
	Comments:	Not Reported
	G:	erin
	Moreinfo:	Not Reported
	Doc: District:	Not Reported Not Reported
	Site id 33:	P24908
	File:	nhl-nrhp
	Edr id:	MI2005NRHP00779

EDR ID Database

MI2005NRHP00779 MI Historic Sites

H24 NE 1/2-1 mi 2753

Resname: Address: City:

Harris Hall 617 East Huron St. Ann Arbor 82002885 National Register of Hist. Places

Map ID Direction Distance Distance (ft.)

Vicinity: County: State: Certdate: Multname:

Acre:

Not Reported Washtenaw MICHIGAN 19820422 Not Reported 0.9+

25 NNE 1/2-1 mi

2821

Street num: Street dir: Street: City: Township: Zip code: Site key: Name: Resource t: Std add: Std city: Std zip: Std error: Std er det: Add leftov: Bound add: Bound key: Stadd: Av add: Av zone: Av status: Av score: Av side: Priname: Priority: Listid: Nameid: Primary: Geogtype: Proptypeid: Propertyty: Nomatch: Comments: G: Locname: Moreinfo: File: Edr id:

Not Reported Not Reported 306 North Division Ann Arbor Not Reported Not Reported 14509 Not Reported Not Reported 306 N Division St Ann Arbor 48104 11 11.5,11.8,14.1,14.2 Not Reported 2550 2581 γ 306 N DIVISION ST 48104 С 100 Not Reported Not Reported 4 Not Reported 2588 Yes point 932.00000 church Not Reported Not Reported adam Saint Andrew's Church Not Reported srhs-non markers MI2005NONMAK259

H26 NE 1/2-1 mi 2877 MI2005NONMAK259 MI Historic Sites

EDR ID

Database

78001513 National Register of Hist. Places

Direction Distance Distance (f	ft.)		EDR ID Database
	Resname: Address: City: Vicinity: County: State: Certdate: Multname: Acre:	Unitarian Universalist Church 100 N. State St. Ann Arbor Not Reported Washtenaw MICHIGAN 19781004 Not Reported 0.9+	
I27 North 1/2-1 mi 2928	Resname: Address: City: Vicinity: County: State: Certdate: Multname: Acre:	Earl, Thomas, House 415 N. Main St. Ann Arbor Not Reported Washtenaw MICHIGAN 19920625 Not Reported 0.9+	9100200 National Register of Hist. Place
I28 North 1/2-1 mi 3194	Resname: Address: City: Vicinity: County: State: Certdate: Multname: Acre:	KelloggWarden House 500 N. Main St. Ann Arbor Not Reported Washtenaw MICHIGAN 19940722 Not Reported 0.9+	9400075 National Register of Hist. Place
29 NNE 1/2-1 mi 4326	Resname: Address: City: Vicinity: County: State: Certdate:	Michigan Central Railroad Depot 401 Depot St. Ann Arbor Not Reported Washtenaw MICHIGAN 19750310	7500096 National Register of Hist. Place

Direction Distance Distance (f	ít.)		EDR ID Database
	Multname: Acre:	Not Reported 0.9+	
30 ENE 1/2-1 mi 4329	Resname:	Ann Arbor Central Fire Station	7200065 National Register of Hist. Place
	Address: City: Vicinity: County: State: Certdate: Multname: Acre:	Corner of 5th Ave. and Huron St. Ann Arbor Not Reported Washtenaw MICHIGAN 19720113 Not Reported 0.9+	
31 ENE 1/2-1 mi			MI2005NONMAK2 MI Historic Site
4369	Street num: Street dir: Street: City:	Not Reported Not Reported 155 Washtenaw Avenue Ann Arbor	
	Township: Zip code: Site key:	Not Reported Not Reported 14440	
	Name: Resource t: Std add: Std city:	Not Reported Not Reported 155 Washtenaw Avenue Ann Arbor	
	Std zip: Std error: Std er det: Add leftov:	Not Reported 1 1.1,14.1	
	Bound add: Bound key: Stadd:	Not Reported 2536 2567 Y	
	Av add: Av zone: Av status: Av score:	155 WASHTENAW AVENUE 0 C 0	
	Av side: Priname: Priority: Listid:	Not Reported Not Reported 4 Not Reported	
	Nameid: Primary: Geogtype:	2574 Yes point	
	Proptypeid:	361.00000	

Map ID Direction Distance Distance (ft.)

Propertyty: Nomatch: Comments: Locname: Moreinfo: File: Edr id:

G:

Not Reported Not Reported adam Campbell, Edward DeMille, House Not Reported srhs-non markers MI2005NONMAK256

brick house

J32 ESE	
1/2-1	mi
4565	

Street num: Street dir: Street: City: Township: Locname: Std add: Zip code: Site key: Name: Resource t: Std error: Std zip: Std city: Std er det: Add leftov: Bound add: Bound key: Propertyty: Stadd: Av add: Av zone: Av status: Av score: Av side: Priname: Priority: Listid: Nameid: Primary: Geogtype: Proptypeid: Nomatch: Comments: G: Moreinfo: Doc: District: Site id 33: File:

1331 Not Reported Hill Street Ann Arbor Not Reported Delta Upsilon Fraternity House 1331 Hill St 48104 44143 Not Reported Not Reported 11 48104 Ann Arbor 11.10 Not Reported 3902 3933 brick house Υ 1331 HILL ST 48104 Μ 100 L Not Reported 2 Not Reported 3576 Yes point 441 Not Reported Not Reported erin Not Reported Not Reported Not Reported P681

nhl-nrhp

MI2005NRHP00988 **MI Historic Sites**

EDR ID

Database

Map ID Direction Distance Distance (ft.)

Edr id:

MI2005NRHP00988

J33 ESE 1/2-1 mi

34 East

4806

1/2-1 mi

4674

Resname: Address: City: Vicinity: County: State: Certdate: Multname: Acre: Delta Upsilon Fraternity House 1331 Hill St. Ann Arbor Not Reported Washtenaw MICHIGAN 19951129 Not Reported 0.9+ 95001394 National Register of Hist. Places

EDR ID

Database

MI2005NONMAK257 MI Historic Sites

Street num: Street dir: Street: City: Township: Zip code: Site key: Name: Resource t: Std add: Std city: Std zip: Std error: Std er det: Add leftov: Bound add: Bound key: Stadd: Av add: Av zone: Av status: Av score: Av side: Priname: Priority: Listid: Nameid: Primary: Geogtype: Proptypeid: Propertyty:

Not Reported Not Reported 1414 Washtenaw Avenue Ann Arbor Not Reported Not Reported 14477 Not Reported building 1414 Washtenaw Ave Ann Arbor 48104 11 11.10,14.1,14.2 Not Reported 2544 2575 Υ 1414 WASHTENAW AVE 48104 М 100 Not Reported Not Reported 4 Not Reported 2582 Yes point . 2014.00000

fraternity

Map ID Direction Distance Distance (ft.)

> Nomatch: Comments: G: Locname: Moreinfo: File: Edr id:

Not Reported Not Reported adam Kappa Alpha Theta Fraternity House Not Reported srhs-non markers MI2005NONMAK257

J35 ESE 1/2-1 mi 4853

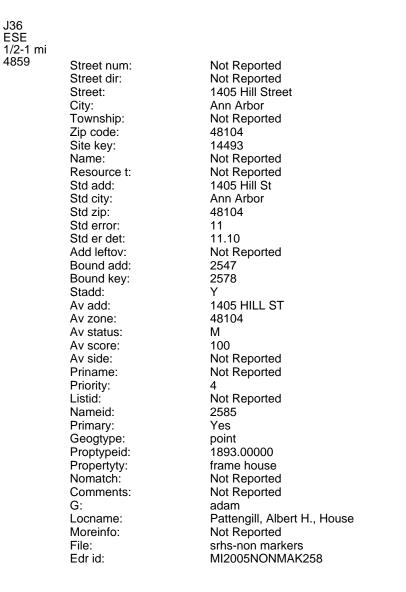
Street num: Street dir: Street: City: Township: Locname: Std add: Zip code: Site key: Name: Resource t: Std error: Std zip: Std city: Std er det: Add leftov: Bound add: Bound key: Propertyty: Stadd: Av add: Av zone: Av status: Av score: Av side: Priname: Priority: Listid: Nameid: Primary: Geogtype: Proptypeid: Nomatch: Comments: G: Moreinfo: Doc: District: Site id 33: File: Edr id:

1402 Not Reported Hill Ann Arbor Not Reported Mechem, Floyd House 1402 Hill St 48104 2736 Not Reported building 11 48104 Ann Arbor 11.5 Not Reported 204 235 Not Reported Y 1402 HILL ST 48104 Μ 100 R Not Reported 2 Not Reported 235 Yes point Not Reported Not Reported Not Reported erin Not Reported Not Reported Not Reported P35447 nhl-nrhp MI2005NRHP00734

MI2005NRHP00734 MI Historic Sites

EDR ID Database

Map ID Direction Distance Distance (ft.)



37 ESE 1/2-1 mi 4943

Resname: Address: City: Vicinity: County: State: Mechem, Floyd R., House 1402 Hill St. Ann Arbor Not Reported Washtenaw MICHIGAN 99001456 National Register of Hist. Places

EDR ID Database

MI2005NONMAK258 MI Historic Sites

Map ID Direction Distance Distance (ft.)

Certdate: Multname: Acre: 19991209 Not Reported 0.9+

38 ENE 1/2-1 mi 5028

Resname: Address: City: Vicinity: County: State: Certdate: Multname: Acre:

Detroit Observatory Observatory and Ann Sts. Ann Arbor Not Reported Washtenaw MICHIGAN 19730920 Not Reported 0.9+ 73000960 National Register of Hist. Places

EDR ID

Database

Due to poor or inadequate address information, the following sites were not mapped:

Status EDR ID Database

Unmappable MI2005NRHP00934 MI Historic Sites

Street num: Street dir: Street: City: Township: Locname: Std add: Zip code: Site key: Name: Resource t: Std error: Std zip: Std city: Std er det: Add leftov: Bound add: Bound key: Propertyty: Stadd: Av add: Av zone: Av status: Av score: Av side: Priname: Priority: Listid: Nameid: Primary: Geogtype: Proptypeid: Nomatch: Comments: G: Moreinfo: Doc: District: Site id 33: File: Edr id:

1127 Е Ann Street Ann Arbor Not Reported Anderson, William, House 1127 EAnn Street 48104 20994 Not Reported building 1 48104 Ann Arbor 1.1,14.1 Not Reported 3258 3289 frame house 1127 EANN STREET 48104 С 0 Not Reported Not Reported 2 Not Reported 3262 Yes point 1966 Not Reported Not Reported erin Not Reported Not Reported Not Reported P3856 nhl-nrhp MI2005NRHP00934

> Unmappable MI2005NRHP00591 MI Historic Sites

Street num: Street dir: Street: Not Reported Not Reported Corner of 5th Avenue and Huron Street

Due to poor or inadequate address information, the following sites were not mapped:

Bue to poor of madequate	address mormation, the following sites were not mapped.
City:	Ann Arbor
Township:	Not Reported
Locname:	Ann Arbor Central Fire Station
Std add:	Corner of 5th Avenue and Huron Street
Zip code:	48104
Site key:	14415
Name:	Not Reported
Resource t:	Not Reported
Std error:	1
Std zip:	48104
Std city:	Ann Arbor
Std er det:	1.1,14.1
Add leftov:	Not Reported
Bound add:	2532
Bound key:	2563
Propertyty:	fire station
Stadd:	Ν
Av add:	CORNER OF 5TH AVENUE AND HURON STREET
Av zone:	48104
Av status:	C
Av score:	0
Av side:	Not Reported
Priname:	Not Reported
Priority:	2
Listid:	Not Reported
Nameid:	2570
Primary:	Yes
Geogtype:	point
Proptypeid:	1420
Nomatch:	Not Reported
Comments:	Not Reported
G:	erin
Moreinfo:	Not Reported
Doc:	Not Reported
District:	Not Reported
Site id 33:	P24899
File:	nhl-nrhp
Edr id:	MI2005NRHP00591

Unmappable MI2005NONMAK256 MI Historic Sites

Status EDR ID Database

Street num: Street dir: Street: City: Township: Zip code: Site key: Name: Resource t: Std add: Not Reported Not Reported 155 Washtenaw Avenue Ann Arbor Not Reported Not Reported 14440 Not Reported Not Reported Not Reported 155 Washtenaw Avenue

Due to poor or inadequate address information, the following sites were not mapped:		
Std city: Std zip: Std error: Std er det: Add leftov: Bound add: Bound key: Stadd: Av add: Av add: Av zone: Av status: Av score: Av status: Av score: Priname: Priname: Priority: Listid: Nameid: Primary: Geogtype: Proptypeid: Propertyty: Nomatch: Comments: G: Locname: Moreinfo:	Ann Arbor Not Reported 1 1.1,14.1 Not Reported 2536 2567 Y 155 WASHTENAW AVENUE 0 C 0 Not Reported Not Reported 4 Not Reported 4 Not Reported 2574 Yes point 361.0000 brick house Not Reported adam Campbell, Edward DeMille, House Not Reported	
File: Edr id:	srhs-non markers MI2005NONMAK256	

Unmappable MI2005NRHP00928 MI Historic Sites

Status EDR ID Database

Street num: Street dir: Street: City: Township: Locname: Std add: Zip code: Site key: Name: Resource t: Std error: Std error: Std zip: Std city: Std er det: Add leftov: Bound add: Bound key: Brapertydy:	1308 E Ann Street Ann Arbor Not Reported Detroit Observatory-University of Michigan 1308 EAnn Street 48109 20384 Not Reported building 1 48109 Ann Arbor 1.1,14.1 Not Reported 3250 3281 absorvatory
_ /	
Propertyty: Stadd:	observatory Y

Due to poor or inadequate address information, the following sites were not map	ped:
Duo to poor or maaoquato addroco miormation, the renorming onto here not	pou.

1308 EANN STREET

3253

Yes

P3775

nhl-nrhp

Status EDR ID Database

Av add: Av zone: 48109 Av status: С Av score: 0 Av side: Not Reported Not Reported Priname: Priority: 2 Listid: Not Reported Nameid: Primary: Geogtype: point Proptypeid: 2438 Nomatch: Not Reported Comments: Not Reported G: erin Moreinfo: Not Reported Doc: Not Reported Not Reported District: Site id 33: File: Edr id: MI2005NRHP00928

> Unmappable MI2005NRHP00932 **MI Historic Sites**

Street num:
Street dir:
Street:
City:
Township:
Locname:
Std add:
Zip code:
Site key:
Name:
Resource t:
Std error:
Std zip:
Std city:
Std er det:
Add leftov:
Bound add:
Bound key:
Propertyty:
Stadd:
Av add:
Av zone:
Av status:
Av score:
Av side:
Priname:
Priority:

415 Ν Main Ann Arbor Not Reported Earl, Thomas, House 415 NMain 48104 20878 Not Reported building 1 48104 Ann Arbor 1.1,14.1 Not Reported 3256 3287 brick house Υ 415 NMAIN 48104 С 0 Not Reported Not Reported 2

Status EDR ID Database

Listid: Nameid: Primary: Geogtype: Proptypeid: Nomatch: Comments: G: Moreinfo: Doc: District: Site id 33: File: Edr id:

Not Reported 3260 Yes point 417 Not Reported Not Reported erin Not Reported Not Reported Not Reported P3838 nhl-nrhp MI2005NRHP00932

> Unmappable MI2005NRHP00933 MI Historic Sites

Street num: Street dir: Street: City: Township: Locname: Std add: Zip code: Site key: Name: Resource t: Std error: Std zip: Std city: Std er det: Add leftov: Bound add: Bound key: Propertyty: Stadd: Av add: Av zone: Av status: Av score: Av side: Priname: Priority: Listid: Nameid: Primary: Geogtype: Proptypeid: Nomatch: Comments:

201-205 S Main Street Ann Arbor Not Reported First National Bank Building 201-205 SMain Street 48104 20917 Not Reported building 1 48104 Ann Arbor 1.1,14.1 Not Reported 3257 3288 office building Υ 201-205 SMAIN STREET 48104 С 0 Not Reported Not Reported 2 Not Reported 3261 Yes point 2454 Not Reported Not Reported

Due to poor or inadequate address information, the following sites were not mapped:

erin

P3844

nhl-nrhp

Not Reported Not Reported

Not Reported

MI2005NRHP00933

Status EDR ID Database

Moreinfo: District: Site id 33: Edr id:

G:

Doc:

File:

Unmappable MI2005NRHP00998 **MI Historic Sites**

Street num: Street dir: Street: City: Township: Locname: Std add: Zip code: Site key: Name: Resource t: Std error: Std zip: Std city: Std er det: Add leftov: Bound add: Bound key: Propertyty: Stadd: Av add: Av zone: Av status: Av score: Av side: Priname: Priority: Listid: Nameid: Primary: Geogtype: Proptypeid: Nomatch: Comments: G: Moreinfo: Doc: District: Site id 33: File: Edr id:

207-211 S Ashley Ann Arbor Not Reported Germania Building Complex 207-211 SAshley 48104 21184 Not Reported building 1 48104 Ann Arbor 1.1,14.1 Not Reported 38459 3294 brick building 207-211 SASHLEY 48104 С 0 Not Reported Not Reported 2 Not Reported 3267 Yes point 177 Not Reported Not Reported erin Not Reported Not Reported Not Reported P3884 nhl-nrhp MI2005NRHP00998

Due to poor or inadequate address information, the following sites were not mapped:

Status EDR ID Database

Unmappable MI2005NRHP00938 MI Historic Sites

Street num: Street dir: Street: City: Township: Locname: Std add: Zip code: Site key: Name: Resource t: Std error: Std zip: Std city: Std er det: Add leftov: Bound add: Bound key: Propertyty: Stadd: Av add: Av zone: Av status: Av score: Av side: Priname: Priority: Listid: Nameid: Primary: Geogtype: Proptypeid: Nomatch: Comments: G: Moreinfo: Doc: District: Site id 33: File:

119-123 W Washington Ann Arbor Not Reported Germania Building Complex 119-123 WWashington 48104 21184 Not Reported building 1 48104 Ann Arbor 1.1,14.1 Not Reported 3263 3294 brick building 119-123 WWASHINGTON 48104 С 0 Not Reported Not Reported 2 Not Reported 3267 Yes point . 177 Not Reported Not Reported erin Not Reported Not Reported Not Reported P3884 nhl-nrhp MI2005NRHP00938

> Unmappable MI2005NRHP00936 MI Historic Sites

Street num: Street dir: Street:

Edr id:

322 E Washington Street

Due to poor or inadequate	address information, the following sites were not mapped:	Status EDR ID Database
City:	Ann Arbor	
Township:	Not Reported	
Locname:	Hoffstetter, Jacob, House	
Std add:	322 EWashington Street	
Zip code:	48104	
Site key:	21147	
Name:	Not Reported	
Resource t:	building	
Std error:	1	
Std zip:	48104	
Std city:	Ann Arbor	
Std er det:	1.1,14.1	
Add leftov:	Not Reported	
Bound add:	3261	
Bound key:	3292	
Propertyty:	brick house	
Stadd:	Y	
Av add:	322 EWASHINGTON STREET	
Av zone:	48104	
Av status:	С	
Av score:	0	
Av side:	Not Reported	
Priname:	Not Reported	
Priority:	2	
Listid:	Not Reported	
Nameid:	3265	
Primary:	Yes	
Geogtype:	point	
Proptypeid:	418	
Nomatch:	Not Reported	
Comments:	Not Reported	
G:	erin	
Moreinfo:	Not Reported	
Doc:	Not Reported	
District:	Not Reported	
Site id 33:	P3878	
File:	nhl-nrhp	
Edr id:	MI2005NRHP00936	

Unmappable MI2005NRHP01126 MI Historic Sites

Street num: Street dir: Street: City: Township: Locname: Std add: Zip code: Site key: Name:

500 Ν Main Street Ann Arbor Not Reported Kellogg-Warden House 500 Main Street 48104 17130 Not Reported

Due to poor or inadequate address information, the following sites were not mapped:	
Due te peer et maaequate autrece mermaten, me rene mig entee mere mappeur	

Status EDR ID Database

Resource t:	building
Std error:	1
Std zip:	48104
Std city:	Ann Arbor
Std er det:	1.1
Add leftov:	Not Reported
Bound add:	2998
Bound key:	3029
Propertyty:	frame house
Stadd:	Y
Av add:	500 NMAIN STREET
Av zone:	48104
Av status:	С
Av score:	0
Av side:	Not Reported
Priname:	Not Reported
Priority:	2
Listid:	Not Reported
Nameid:	3036
Primary:	Yes
Geogtype:	point
Proptypeid:	1933
Nomatch:	Not Reported
Comments:	Not Reported
G:	erin
Moreinfo:	Not Reported
Doc:	Not Reported
District:	Not Reported
Site id 33:	P3253
File:	nhl-nrhp
Edr id:	MI2005NRHP01126

Unmappable MI2005NRHP00931 MI Historic Sites

Street num: Street dir: Street: City: Township: Locname: Std add: Zip code: Site key: Name: Resource t: Std error: Std zip: Std city: Std er det: Add leftov: Bound add:

220 Ν Main Street Ann Arbor Not Reported Main Street Post Office 220 NMain Street 48104 20863 Not Reported building 1 48104 Ann Arbor 1.1,14.1 Not Reported 3255

Due to poor or inadequate address information, the following sites were not mapped:

Not Reported

Not Reported

21165

building

Ann Arbor

Not Reported

frame house

332-334 EMICHIGAN

1.1,14.1

3262 3293

Y

0

Х 0

1 0

332-334 EMichigan

Methodist Episcopal Church Parsonage

Locname:

Std add:

Zip code: Site key:

Resource t:

Std error:

Std er det:

Add leftov:

Bound add:

Bound key: Propertyty:

Stadd:

Av add:

Av zone:

Av status: Av score:

Std zip: Std city:

Name:

Due to poor or mad	equate address mormation, the following sites were not mapped.	EDR ID Database
Bound key: Propertyty: Stadd:	3286 post office Y	
Av add:	220 NMAIN STREET	
Av zone: Av status:	48104 C	
Av status. Av score:	0	
Av side:	Not Reported	
Priname:	Not Reported	
Priority:	2	
Listid:	Not Reported	
Nameid:	3259	
Primary:	Yes	
Geogtype:	point	
Proptypeid:	2517	
Nomatch:	Not Reported	
Comments:	Not Reported	
G:	erin Nat Departed	
Moreinfo: Doc:	Not Reported	
District:	Not Reported Not Reported	
Site id 33:	P3836	
File:	nhl-nrhp	
Edr id:	MI2005NRHP00931	
		Unmappable
		MI2005NRHP00937 MI Historic Sites
Christel in Lines	222.224	WITHISTORIC SILES
Street num: Street dir:	332-334 E	
Street:	с Michigan	
City:	Ann Arbor	
Township:	Not Reported	
Township.	Not Reported Mathediat Enjaconal Church Darageners	

Status

Due to poo	or or inadequate	e address information	n, the following	sites were not mapped:

Status EDR ID Database

Av side: Not Reported Priname: Not Reported Priority: 2 Listid: Not Reported Nameid: 3266 Primary: Yes Geogtype: point Proptypeid: 1968 Nomatch: Not Reported Comments: Not Reported erin Moreinfo: Not Reported Not Reported Doc: District: Not Reported Site id 33: P3881 File: nhl-nrhp Edr id: MI2005NRHP00937

G:

Unmappable MI2005NRHP00929 **MI Historic Sites**

Street num: Street dir: Street: City: Township: Locname: Std add: Zip code: Site key: Name: Resource t: Std error: Std zip: Std city: Std er det: Add leftov: Bound add: Bound key: Propertyty: Stadd: Av add: Av zone: Av status: Av score: Av side: Priname: Priority: Listid: Nameid: Primary: Geogtype:

530 Ν Fifth Avenue Ann Arbor Not Reported Michigan Central Railroad Depot 530 NFifth Avenue 48104 20537 Not Reported building 1 48104 Ann Arbor 1.1,14.1 Not Reported 3252 3283 railroad depot **530 NFIFTH AVENUE** 48104 С 0 Not Reported Not Reported 2 Not Reported 3254 Yes point

Status EDR ID Database

Proptypeid: Nomatch: Comments: G: Moreinfo: Doc: District: Site id 33: File: Edr id: 2586 Not Reported erin Not Reported Not Reported Not Reported P3795 nhl-nrhp MI2005NRHP00929

> Unmappable MI2005NRHP00630 MI Historic Sites

Street num: Street dir: Street: City: Township: Locname: Std add: Zip code: Site key: Name: Resource t: Std error: Std error: Std zip: Std city: Std er det: Add leftov: Bound add:	Not Reported Not Reported Bounded by W. Huron, W. Washington, W. Liberty and South Main Ann Arbor Not Reported Old West Side Historic District Bounded by W. Huron, W. Washington, W. Liberty and South Main Not Reported 20360 Not Reported district 1 0 Ann Arbor 1.1,14.1 Not Reported 3418
Bound key: Propertyty:	3449 district
Stadd:	N
Av add:	Bounded by W. Huron, W. Washington, W. Liberty and South Main
Av zone:	0
Av status:	X
Av score:	0 Nat Demostra d
Av side:	Not Reported
Priname:	Not Reported
Priority: Listid:	2 Not Departed
Nameid:	Not Reported 2632
Primary:	Yes
Geogtype:	area
Proptypeid:	1318
Nomatch:	Not Reported
Comments:	Not Reported
G:	erin
Moreinfo:	Not Reported
Doc:	Not Reported
District:	Not Reported

Due to poor or inadequate address information, the following sites were not mapped:

Status EDR ID Database

Site id 33: File: Edr id: P4275 nhl-nrhp MI2005NRHP00630

> Unmappable 72000661 National Register of Hist. Places

Resname: Address:	Old West Side Historic District Bounded roughly by 7th, Main, and Huron Sts., Pauline Blvd., and Crest
	Ave.
City:	Ann Arbor
Vicinity:	Not Reported
County:	Washtenaw
State:	MICHIGAN
Certdate:	19720414
Multname:	Not Reported
Acre:	250.0+

Unmappable MI2005NRHP00593 MI Historic Sites

Due to poor or inadequate address information, the	he following sites were not mapped:
--	-------------------------------------

2645

Yes

line

erin

2402

Not Reported Not Reported

Not Reported

Not Reported

Not Reported

MI2005NRHP00593

P24964

nhl-nrhp

Status EDR ID Database

Nameid: Primary: Geogtype: Proptypeid: Nomatch: Comments: G: Moreinfo: Doc: District: Site id 33: File: Edr id:

Unmappable 82002888

National Register of Hist. Places

Resname: Address: City: Vicinity: County: State: Certdate: Multname: Acre:

Parker Mill Complex E of Ann Arbor at Geddes and Dixboro Rds. Ann Arbor Х Washtenaw MICHIGAN 19820804 Not Reported 11.0 +

> Unmappable MI2005NRHP00783 **MI Historic Sites**

Due to poor or inadequate address information, the following sites were not mapped:

	te address mormation, the following sites were not mapped.	EDR ID Database
Stadd: Av add: Av zone: Av status: Av score: Av side: Priname: Priority: Listid: Nameid: Primary: Geogtype: Proptypeid: Nomatch: Comments: G: Moreinfo: Doc: District: Site id 33: File: Edr id:	Y 815 SOUTH UNIVERSITY (UNIVERSITY OF MICHIGAN CAN 48109 C 0 Not Reported 2 Not Reported 2587 Yes point 362 Not Reported Not Reported erin Not Reported erin Not Reported Not	ΛPUS)
	Not Dependent	Unmappable MI2005NRHP00594 MI Historic Sites
Street num: Street dir:	Not Reported Not Reported	
Street:	Northfield Church and Whitmore Lake roads	
City: Township:	Ann Arbor vicinity Northfield	
Locname:	Saint Patrick's Parish Complex	
Std add:	Northfield Church and Whitmore Lake roads	
Zip code: Site key:	48105 14960	
Name:	Not Reported	
Resource t: Std error:	Not Reported 1	
Sta error: Sta zip:	48105	
Std city:	Ann Arbor vicinity	
	1 1 1 1 1	
Std er det:	1.1,14.1 Not Reported	
Add leftov: Bound add:	Not Reported 2603	
Add leftov: Bound add: Bound key:	Not Reported 2603 2634	
Add leftov: Bound add: Bound key: Propertyty:	Not Reported 2603 2634 religious complex	
Add leftov: Bound add: Bound key: Propertyty: Stadd:	Not Reported 2603 2634 religious complex N	
Add leftov: Bound add: Bound key: Propertyty:	Not Reported 2603 2634 religious complex	
Add leftov: Bound add: Bound key: Propertyty: Stadd: Av add: Av zone: Av status:	Not Reported 2603 2634 religious complex N NORTHFIELD CHURCH AND WHITMORE LAKE ROADS 48105 C	
Add leftov: Bound add: Bound key: Propertyty: Stadd: Av add: Av zone:	Not Reported 2603 2634 religious complex N NORTHFIELD CHURCH AND WHITMORE LAKE ROADS 48105	

Status

Status EDR ID Database

2 Not Reported 2653 Yes Geogtype: Proptypeid: point 2602 Not Reported Comments: Not Reported erin Not Reported Not Reported Not Reported P24974 nhl-nrhp MI2005NRHP00594

Priority:

Nameid:

Primary:

Nomatch:

Moreinfo:

Site id 33:

G:

Doc: District:

File: Edr id:

Listid:

Unmappable MI2005NRHP00592 MI Historic Sites

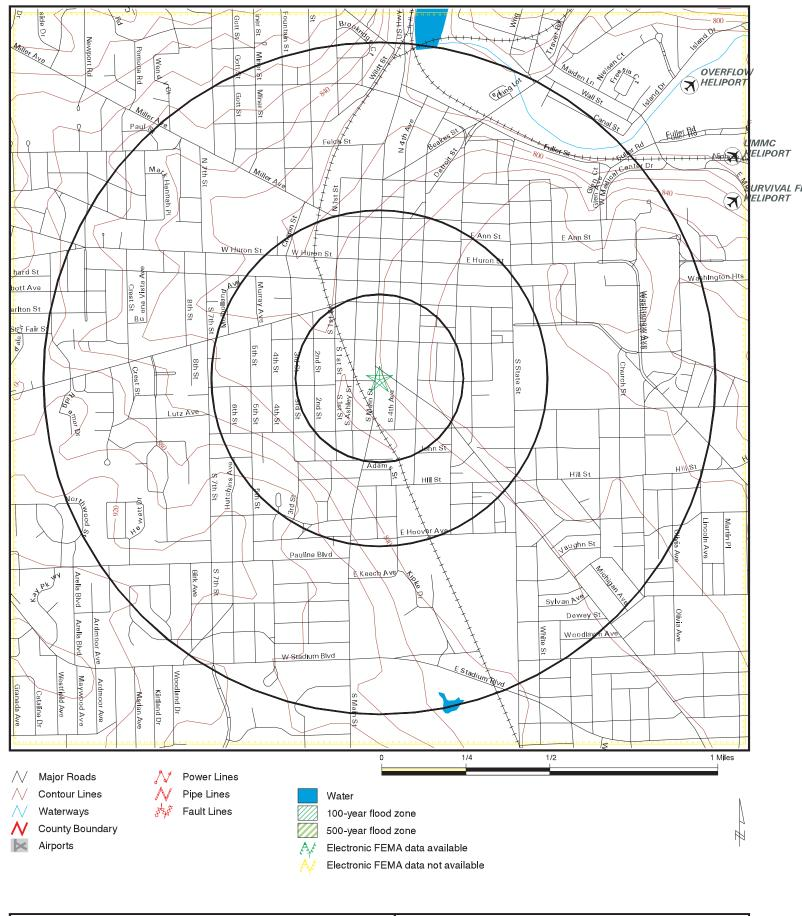
Due to poor or inade	quate address information, the following sites were not mapped:	Status EDR ID Database
Comments: G: Moreinfo: Doc: District: Site id 33: File: Edr id:	Not Reported erin Not Reported Not Reported Not Reported P24920 nhl-nrhp MI2005NRHP00592	
Resname: Address: City: Vicinity: County: State: Certdate: Multname: Acre:	National R University Of Michigan Central Campus Historic District University of Michigan campus Ann Arbor Not Reported Washtenaw MICHIGAN 19780615 Not Reported 85.0+	Unmappable 78001514 Register of Hist. Places
Street num: Street dir: Street: City: Township: Locname: Std add: Zip code: Site key: Name: Resource t: Std error: Std error: Std zip: Std city: Std er det: Add leftov: Bound add: Bound key: Propertyty: Stadd: Av add: Av zone: Av status:	219-223 E Washington Ann Arbor Not Reported Weinmann Block 219-223 EWashington 48104 21141 Not Reported building 1 48104 Ann Arbor 1.1,14.1 Not Reported 3260 3291 brick building Y 219-223 EWASHINGTON 48104 C	Unmappable MI2005NRHP00935 MI Historic Sites

TC3590219.1s Page 42 of 83

Status EDR ID Database

Av side:	Not Reported
Priname:	Not Reported
Priority:	2
Listid:	Not Reported
Nameid:	3264
Primary:	Yes
Geogtype:	point
Proptypeid:	176
Nomatch:	Not Reported
Comments:	Not Reported
G:	Not Reported
Moreinfo:	Not Reported
Doc:	Not Reported
District:	Not Reported
Site id 33:	P3877
File:	nhl-nrhp
Edr id:	MI2005NRHP00935

Flood Plain Map



SITE NAME: Baker Commons ADDRESS: 106 Packard Ann Arbor MI 48104	CLIENT: The Mannik & Smith Group CONTACT: Michelle Henn INQUIRY #: 3590219.1s	
LAT/LONG: 42.2763 / 83.7485	DATE: April 29, 2013 TC3590219.1s Page 44 of 8	3

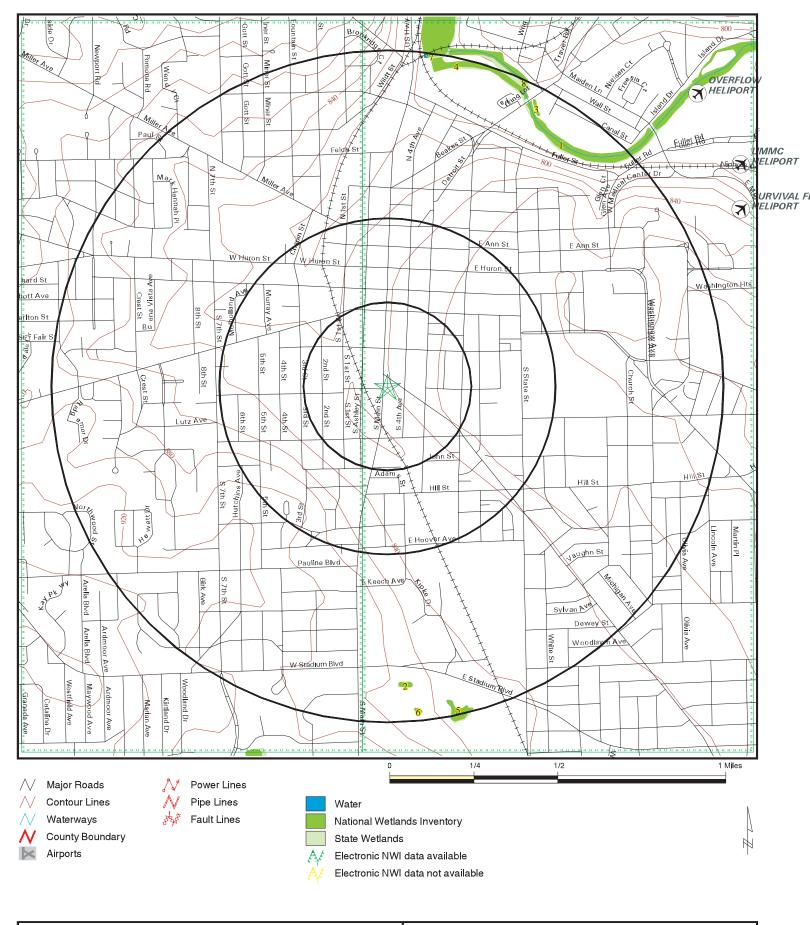
FLOOD PLAIN MAP FINDINGS

Source: FEMA DFIRM Flood Data, FEMA Q3 Flood Data

-

County	FEMA flood data electronic coverage
WASHTENAW, MI	NO
Flood Plain panel at target property: Additional Flood Plain panel(s) in search area:	None Reported None Reported

National Wetlands Inventory Map



SITE NAME:	Baker Commons	CLIENT:	The Mannik & Smith Group	
ADDRESS:	106 Packard		Michelle Henn	
	Ann Arbor MI 48104	INQUIRY #:	3590219.1s	
LAT/LONG:	42.2763 / 83.7485	DATE:	April 29, 2013	TC3590219.1s Page 46 of 83

WETLANDS MAP FINDINGS

Source: Fish and Wildlife Service NWI data

NWI hardcopy map at target property: Ann Arbor East Additional NWI hardcopy map(s) in search area: Ann Arbor West

Map ID Direction Distance Distance (f	t.) Code and Description*	Database
1 NE 1/2-1 mi 4619	R2UBH [R] Riverine, [2] Lower Perennial, [UB] Unconsolidated Bottom, [H] Permanently Flooded Lat/Lon: 42.286652 / -83.738655	NWI
2 South 1/2-1 mi 4646	PUBGx [P] Palustrine, [UB] Unconsolidated Bottom, [G] Intermittently Exposed, [x] Excavated Lat/Lon: 42.263565 / -83.747711	NWI
3 NNE 1/2-1 mi 4858	PUBG [P] Palustrine, [UB] Unconsolidated Bottom, [G] Intermittently Exposed Lat/Lon: 42.287945 / -83.739769	NWI
4 North 1/2-1 mi 4991	R2UBH [R] Riverine, [2] Lower Perennial, [UB] Unconsolidated Bottom, [H] Permanently Flooded Lat/Lon: 42.289845 / -83.745804	NWI
5 South 1/2-1 mi 5013	PUBH [P] Palustrine, [UB] Unconsolidated Bottom, [H] Permanently Flooded Lat/Lon: 42.262794 / -83.745003	NWI
6 South 1/2-1 mi 5067	PUBGx [P] Palustrine, [UB] Unconsolidated Bottom, [G] Intermittently Exposed, [x] Excavated Lat/Lon: 42.262447 / -83.746887	NWI
7 North 1/2-1 mi 5212	L1UBHh [L] Lacustrine, [1] Limnetic, [UB] Unconsolidated Bottom, [H] Permanently Flooded, [h] Diked/Impounded Lat/Lon: 42.290497 / -83.746231	NWI
8 NNE 1/2-1 mi 5217	PUBH [P] Palustrine, [UB] Unconsolidated Bottom, [H] Permanently Flooded Lat/Lon: 42.289318 / -83.740494	NWI

WETLANDS CLASSIFICATION SYSTEM

National Wetland Inventory Maps are produced by the U.S. Fish and Wildlife Service, a sub-department of the U.S. Department of the Interior. In 1974, the U.S. Fish and Wildlife Service developed a criteria for wetland classification with four long range objectives:

- · to describe ecological units that have certain homogeneous natural attributes,
- · to arrange these units in a system that will aid decisions about resource management,
- · to furnish units for inventory and mapping, and
- · to provide uniformity in concepts and terminology throughout the U.S.

High altitude infrared photographs, soil maps, topographic maps and site visits are the methods used to gather data for the productions of these maps. In the infrared photos, wetlands appear as different colors and these wetlands are then classified by type. Using a hierarchical classification, the maps identify wetland and deepwater habitats according to:

- system
- subsystem
- class
- subclass
- modifiers

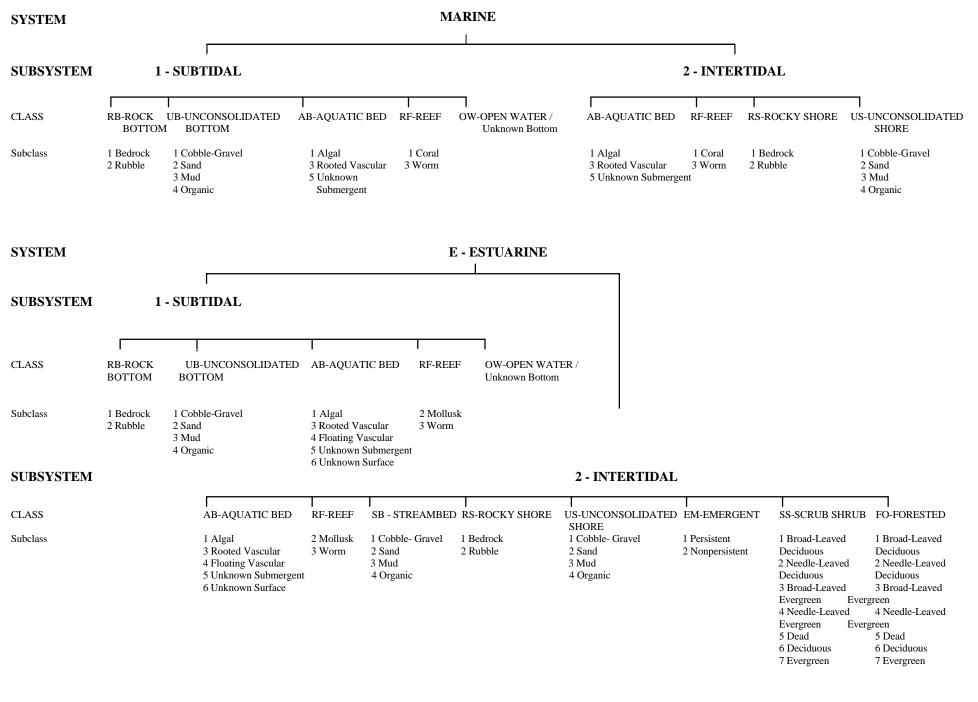
(as defined by Cowardin, et al. U.S. Fish and Wildlife Service FWS/OBS 79/31. 1979.)

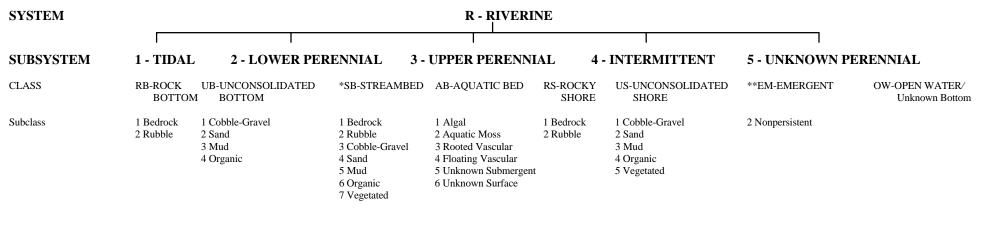
The classification system consists of five systems:

- 1. marine
- 2. estuarine
- 3. riverine
- 4. lacustrine
- 5. palustrine

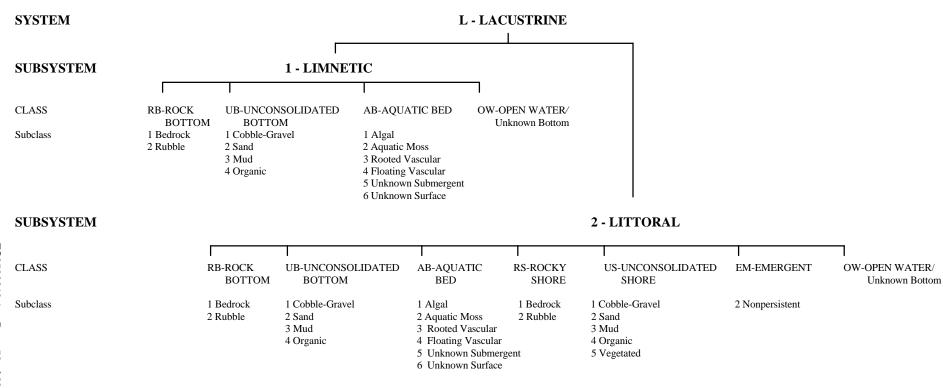
The marine system consists of deep water tidal habitats and adjacent tidal wetlands. The riverine system consists of all wetlands contained within a channel. The lacustrine systems includes all nontidal wetlands related to swamps, bogs & marshes. The estuarine system consists of deepwater tidal habitats and where ocean water is diluted by fresh water. The palustrine system includes nontidal wetlands dominated by trees and shrubs and where salinity is below .5% in tidal areas. All of these systems are divided in subsystems and then further divided into class.

National Wetland Inventory Maps are produced by transferring gathered data on a standard 7.5 minute U.S.G.S. topographic map. Approximately 52 square miles are covered on a National Wetland Inventory map at a scale of 1:24,000. Electronic data is compiled by digitizing these National Wetland Inventory Maps.





* STREAMBED is limited to TIDAL and INTERMITTENT SUBSYSTEMS, and comprises the only CLASS in the INTERMITTENT SUBSYSTEM. **EMERGENT is limited to TIDAL and LOWER PERENNIAL SUBSYSTEMS.



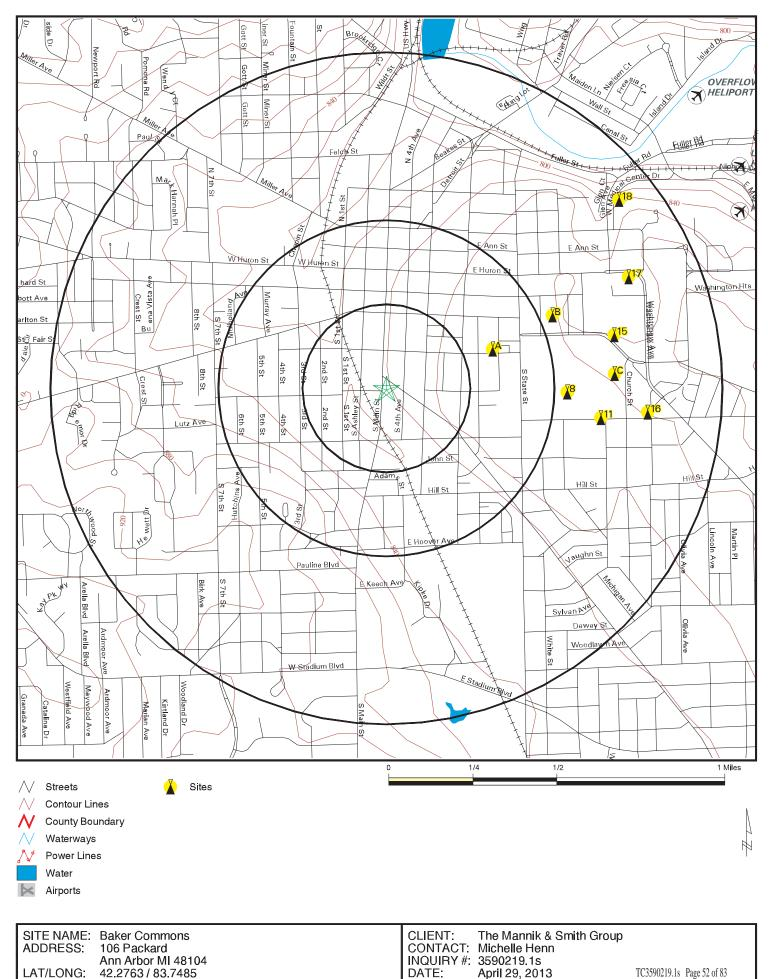
TC3590219.1s Page 50 of 83

SUBSY	YSTEM P - PALUSTRINE				TRINE	INE			
CLASS Bottom	RBROCK BOTTOM	UBUNCONSOLIDATED I BOTTOM	AB-AQUATIC BED	USUNCONSOLIDATED SHORE	MLMOSS- LICHEN	EMEMERGENT	SSSCRUB-SHRUB	FOFORESTED	OW-OPEN WATER/ Unknown
Subclass	1 Bedrock 2 Rubble 3 Mud 4 Organic	1 Cobble-Gravel 2 Sand	1 Algal 2 Aquatic Moss 3 Rooted Vascular 4 Floating Vascular 5 Unknown Submergent 6 Unknown Surface	1 Cobble-Gravel 2 Sand 3 Mud 4 Organic 5 Vegetated	1 Moss 2 Lichen	1 Persistent 2 Nonpersistent	1 Broad-Leaved Deciduous 2 Needle-Leaved Deciduous 3 Broad-Leaved Evergreen Everg 4 Needle-Leaved Evergreen Everg 5 Dead 6 Deciduous 6Dec 7 Evergreen	4 Needle-Leaved	

MODIFIERS In order to more adequately describe wetland and deepwater habitats one or more of the water regime, water chemistry, soil, or special modifiers may be applied at the class or lower level in the hierarchy. The farmed modifier may also be applied to the ecological system.								
	WATER REGIME			WATER CHEMISTRY			SOIL	SPECIAL MODIFIERS
Non-Tidal A Temporarily Flooded B Saturated C Seasonally Flooded D Seasonally Flooded/ Well Drained E Seasonally Flooded/ Saturated F Semipermanently Flooded G Intermittently Exposed	Tidal CoastalHa H Permanently Flooded J Intermittently Flooded K Artificially Flooded W Intermittently Flooded/Temporary Y Saturated/Semipermanent/ Seasonal Z Intermittently Exposed/Permanent U Unknown		bdifiersfor *S Temporary-Tidal *R Seasonal-Tidal *T Semipermanent -Tidal V Permanent -Tidal U Unknown gimes are only used in ced, freshwater systems.	1 Hyperhaline 2 Euhaline 3 Mixohaline (Brackish) 4 Polyhaline 5 Mesohaline 6 Oligohaline 0 Fresh	7 Hypersaline 8 Eusaline 9 Mixosaline 0 Fresh	all Fresh Water a Acid t Circumneutral i Alkaline	g Organic n Mineral	b Beaver d Partially Drained/Ditched f Farmed h Diked/Impounded r Artificial Substrate s Spoil x Excavated

Source: U.S. Department of the Interior Fish and Wildlife Service National Wetlands Inventory

FCC & FAA Sites Map



Map ID

Distance Distance (ft.)		EDR ID Database
A1		TOW1000006105
ENE		TOWFROOD
1/4-1/2 mi		TOWER
1629		
Tower id:	47283	
City:	ANN ARBOR	
Date active:	Mar 23 1973	
Date const:	99/99/1999	
Date faa:	Oct 20 1972	
Date fcc:	Dec 19 1972	
Hgt antenna:	0.0000	
Hgt antenna (M):	0.0000	
Hgt beacon:	0.0000	
Hgt beacon (M):	0.0000	
Elevation:	1164.0000	
Elev FAA:	1169.0000	
Elev FAA (M):	356.3000	
Elev (M):	354.8000	
Hgt structure:	290.0000	
Hgt struc faa:	295.0000	
Hgt stru faa (M):	89.9000	
Hgt struc (M):	88.4000	
Supporting Struc Hgt:	0.0000	
Supp. Struct Hgt (M):	0.0000	
Tower Hgt:	0.0000	
Tower (M):	0.0000 Y	
ld asb acc: Faa id:	72-GL-1261-OE	
File num:	4599-C1-MP-73	
Name owner:	Not Reported	
State:	MI	
Address:	555 E WILLIAM ST	
Action:	OLD	
Type stru:	BTW	
Type tower:	E	
Key site:	60567	
ld exam:	Not Reported	
Xmit lat:	421639	
Xmit long:	0834434	
Lat deg:	42	
Lat min:	16	
Lat sec:	39	
Lat second:	152199	
Long deg:	83	
Long min:	44	
Long sec:	34	
Long secon:	301474	
Key rem:	Not Reported	
The date:	Not Reported	
Type pl:	1 2 21	
Spec cond1:	Not Reported	

Map ID Direction Distance Distance (ft.)

Spec cond2: Remarks: Edr id: Not Reported Not Reported TOW10000061059

This record is for a license, and it may or may not indicate a site which has been built.

A2 ENE 1/4-1/2 mi 1762		ANT200000095966 ANTREG
Regnum: Filenum: Issuedate: Entity: Lat dms: Lat dir: Lon dms: Lon dms: Lon dir: Dd temp: Dd temp0: Strucht: Strucadd: Struccity: Strucatate: Faastudy: Faacirc: Licid: Contname: Contadd: Contpo: Contcity: Contstate: Cont	1256888 A0535966 1/25/2007 TELETECH, INC. 42,16,40.7 1 83,44,32.5 -1 42.278 -83.7424 79.2 555 E WILLIAM ST ANN ARBOR MI 2006-AGL-7794-OE Not Reported L00018283 MARK W DOBRONSKI Not Reported 85567 WESTLAND MI 481850567 ANT200000095966	

This record is for a license, and it may or may not indicate a site which has been built.

EDR ID Database

Direction Distance Distance (ft.)		EDR ID Database
A3		TOW10000061063
ENE		TOWER
1/4-1/2 mi		
1767		
Tower id:	47289	
City:	ANN ARBOR	
Date active:	Jun 20 1990	
Date const:	06/20/1988	
Date faa:	May 20 1988	
Date fcc:	Not Reported	
Hgt antenna:	0.0000	
Hgt antenna (M):	0.0000	
Hgt beacon:	0.0000	
Hgt beacon (M):	0.0000	
Elevation:	1181.0000	
Elev FAA:	1181.0000	
Elev FAA (M):	360.0000	
Elev (M):	360.0000	
Hgt structure:	309.0000	
Hgt struc faa: Hgt stru faa (M):	309.0000	
Hgt struc (M):	94.2000 94.2000	
Supporting Struc Hgt:	0.0000	
Supp. Struct Hgt (M):	0.0000	
Tower Hgt:	309.0000	
Tower (M):	94.2000	
Id asb acc:	Y	
Faa id:	88-AGL-680-OE	
File num:	Not Reported	
Name owner:	TELETECH, INC.	
State:	MI	
Address:	555 E. WILLIAM ST.	
Action:	MOD	
Type stru:	BTW	
Type tower:	E	
Key site:	60572	
Id exam:	ASB4	
Xmit lat:	421641	
Xmit long:	0834433	
Lat deg:	42	
Lat min:	16	
Lat sec:	41	
Lat second:	152201	
Long deg:	83	
Long min:	44	
Long sec:	33	
Long secon:	301473 Nat Deported	
Key rem:	Not Reported	
The date:	Not Reported	
Type pl: Spec cond1:	1 11 21 3 Not Reported	

Map ID Direction Distance Distance (ft.)

EDR ID Database

Spec cond2: Remarks: Edr id: Not Reported Not Reported TOW10000061063

This record is for a license, and it may or may not indicate a site which has been built.

A4 ENE 1/4-1/2 mi 1794		DOF200000110466 NOAA_DOF
Obstacle n: O or u:	26-000798 O	
Country:	US	
State:	MI	
City:	ANN ARBOR	
Lat deg:	42	
Lat min:	16	
Lat sec:	40.80N	
Lon deg:	83	
Lon min:	44	
Lon sec:	32.20W	
Obstacle type:	BLDG-TWR	
Quantity:	1	
Agl ht:	313	
Amsl ht:	1187	
Lighting:	R	
Horiz acc: Vert acc:	5 D	
Marking:	N	
Faa num:	2001AGL05116OE	
Action:	Change	
Action Date:	2007168 32	
Edr id:	DOF200000110466	

Map ID Direction Distance Distance (ft.)		EDR ID Database
A5 ENE 1/4-1/2 mi 1828		ANT200000095969 ANTREG
Regnum: Filenum: Issuedate: Entity: Lat dms: Lat dms: Lat dir: Lon dms: Lon dir: Dd temp: Dd temp0: Strucht: Strucatd: Struccity: Struccity: Struccity: Struccity: Faastudy: Faacirc: Licid: Contname: Contadd: Contpo: Contcity: Contstate: Contzip: Edr id:	1002150 A0252558 3/27/2002 Capstar Radio Operating Company 42,16,41 1 83,44,32 -1 42.2781 -83.7422 74 555 E WILLIAMS ST ANN ARBOR MI 93-AGL-2209-OE Not Reported L00166590 WQKL - 47117 - Ann Arbor, MI 2625 S. Memorial Drive, Suite A Not Reported Tulsa OK 74129 ANT200000095969	

This record is for a license, and it may or may not indicate a site which has been built.

Map ID

Direction Distance Distance (ft.)		EDR ID Database
A6		TOW10000008802
ENE		TOWER
1/4-1/2 mi		
1836		
Tower id:	113674	
City:	ANN ARBOR	
Date active:	Feb 15 1994	
Date const:	99/99/1999	
Date faa:	Jul 28 1993	
Date fcc:	Sep 1 1993	
Hgt antenna:	10.0000	
Hgt antenna (M):	3.0000	
Hgt beacon:	0.0000	
Hgt beacon (M): Elevation:	0.0000	
Elev FAA:	1173.0000 1173.0000	
Elev FAA (M):	357.5000	
Elev (M):	357.5000	
Hgt structure:	303.0000	
Hgt struc faa:	303.0000	
Hgt stru faa (M):	92.4000	
Hgt struc (M):	92.4000	
Supporting Struc Hgt:	243.0000	
Supp. Struct Hgt (M):	74.1000	
Tower Hgt:	50.0000	
Tower (M):	15.2000	
ld asb acc:	W	
Faa id:	93-AGL-2209-OE	
File num:	28579-CD-ML-93	
Name owner:	PAGING NETWORK OF MICHIGAN INC	
State:	MI	
Address:	555 EAST WILLIAM ST	
Action:	MOD	
Type stru:	BTW	
Type tower:	E	
Key site:	60571	
ld exam:	PRB5	
Xmit lat:	421641	
Xmit long:	0834432	
Lat deg: Lat min:	42 16	
Lat sec:	41	
Lat second:	152201	
Long deg:	83	
Long min:	44	
Long sec:	32	
Long secon:	301472	
Key rem:	Not Reported	
The date:	Not Reported	
Type pl:	1 2	
Spec cond1:	Not Reported	

Map ID Direction Distance Distance (ft.)

EDR ID Database

Spec cond2: Remarks: Edr id: Not Reported Not Reported TOW10000008802

This record is for a license, and it may or may not indicate a site which has been built.

A7 ENE 1/4-1/2 mi 1846		FM000000013704 FM_ANTENNA
Callsign: Frequency: Service: Class: Status: City: State: Country: Filenum: Facid: Lat: Lon: Licensee: Latdd: Londd: Edr id:	WQKL 107.1 MHz FM A LIC ANN ARBOR MI US BLH -19911119KA 47117 42-16-41N 83-44-32W CAPSTAR TX LLC 42.2781 83.7422 FM0000000013704	

This record is for a license, and it may or may not indicate a site which has been built.

Direction Distance Distance (ft.)		EDR ID Database
0		
8 East		TOW1000006105 TOWER
1/2-1 mi		TOWER
2843		
Towaria	47074	
Tower id: City:	47274 ANN ARBOR	
Date active:	Sep 15 1976	
Date const:	99/99/1999	
Date faa:	Aug 19 1976	
Date fcc:	Aug 9 1976	
Hgt antenna:	0.0000	
Hgt antenna (M):	0.0000	
Hgt beacon:	0.0000	
Hgt beacon (M):	0.0000	
Elevation:	1052.0000	
Elev FAA:	1052.0000	
Elev FAA (M):	320.7000	
Elev (M):	320.7000	
Hgt structure:	172.000	
Hgt struc faa:	172.0000	
Hgt stru faa (M):	52.4000	
Hgt struc (M):	52.4000	
Supporting Struc Hgt:	0.0000	
Supp. Struct Hgt (M):	0.0000	
Tower Hgt:	0.0000	
Tower (M):	0.0000	
Id asb acc:	C	
Faa id:	76-GL-972-OE	
File num:	BPTT-3072	
Name owner:	Not Reported	
State:	MI	
Address:	ROOF UNIVERSITY OF	
Action:	OLD	
Type stru:	TOW	
Type tower:	E	
Key site:	60557	
ld exam:	Not Reported	
Xmit lat:	421634	
Xmit long:	0834417	
Lat deg:	42	
Lat min:	16	
Lat sec:	34	
Lat second:	152194	
Long deg:	83	
Long min:	44	
Long sec:	17	
Long secon:	301457	
Key rem:	Not Reported	
The date:	Not Reported	
Type pl:	Not Reported	
Spec cond1:	Not Reported	

Map ID Direction Distance Distance (ft.)

EDR ID Database

Spec cond2: Remarks: Edr id: Not Reported Not Reported TOW10000061051

This record is for a license, and it may or may not indicate a site which has been built.

B9 ENE 1/2-1 mi 2842		DOF200000110479 NOAA_DOF
Obstacle n: O or u: Country: State: City: Lat deg: Lat min: Lat sec: Lon deg: Lon min: Lon sec: Obstacle type: Quantity: Agl ht: Amsl ht: Lighting: Horiz acc: Vert acc: Marking: Faa num: Action: Action Date: Edr id:	26-000905 O US MI ANN ARBOR 42 16 46.00N 83 44 20.00W BLDG 1 212 1092 N 1 D N Not Reported Change 1979198 21 DOF200000110479	

Map ID Direction Distance Distance (ft.)		EDR ID Database
B10 ENE 1/2-1 mi 2863		TOW10000061069 TOWER
Tower id: City: Date active: Date const: Date faa: Date fcc: Hgt antenna: Hgt antenna (M): Hgt beacon: Hgt beacon (M): Elevation: Elev FAA: Elev FAA: Elev FAA (M): Elev (M): Hgt structure: Hgt struc faa: Hgt struc faa: Hgt struc faa: Hgt struc faa: Hgt struc (M): Supporting Struc Hgt: Supp. Struct Hgt (M): Tower Hgt: Tower (M): Id asb acc: Faa id: File num: Name owner: State: Address: Action: Type stru: Type tower: Key site: Id exam: Xmit lat: Xmit long: Lat deg: Lat min: Lat sec: Long deg: Long min: Long sec: Long secon: Key rem: The date: Type pl: Spec cond1:	47297 ANN ARBOR Mar 8 1966 Not Reported Feb 17 1966 0.0000 W Not Reported 25251 IB 26 Not Reported 25251 IB 26 Not Reported MI BARTON BLDG UNIV MICH OLD TOW E 60578 Not Reported 421646 0834420 42 16 46 152206 83 44 20 301460 Not Reported Not Reported 1 11 21 3 Not Reported	

TC3590219.1s Page 62 of 83

Map ID Direction Distance Distance (ft.)

Spec cond2: Remarks: Edr id:

Not Reported Not Reported TOW100000061069

This record is for a license, and it may or may not indicate a site which has been built.

11 East 1/2-1 mi 3402		TOW10000061047 TOWER
Tower id: City: Date active: Date const: Date faa: Date fcc: Hgt antenna: Hgt antenna (M): Hgt beacon: Hgt beacon (M): Elevation: Elev FAA: Elev FAA: Elev FAA: Elev FAA: Elev FAA: Elev FAA: Elev FAA: Mgt structure: Hgt structaa: Hgt structa	47268 ANN ARBOR Aug 2 1988 99/99/1999 Not Reported Apr 23 1986 33.0000 10.1000 0.0000 1097.0000 1097.0000 334.4000 334.4000 334.4000 217.0000 217.0000 66.1000 66.1000 66.1000 66.1000 56.1000 0.0000 Y 86-AGL-757-OE 23225-CD-P/ML-86 RADIO RELAY COR MI 536 S. FOREST AVE. MOD BTW E 60554 ASB4 421630 0834410 42 16 30 152190 83	

EDR ID Database

Map ID Direction Distance Distance (ft.)

EDR ID Database

Long min:	44
Long sec:	10
Long secon:	301450
Key rem:	Not Reported
The date:	Not Reported
Type pl:	1 21 3
Spec cond1:	Not Reported
Spec cond2:	Not Reported
Remarks:	Not Reported
Edr id:	TOW100000061047

This record is for a license, and it may or may not indicate a site which has been built.

ANT200000095957 ANTREG

C12 East 1/2-1 mi 3579

Regnum:	1271528
Filenum:	A0655287
Issuedate:	10/27/2009
Entity:	Regents of the University of Michigan
Lat dms:	42,16,37
Lat dir:	1
Lon dms:	83,44,7
Lon dir:	-1
Dd temp:	42.2769
Dd temp0:	-83.7353
Strucht:	50.3
Strucadd:	David M. Dennison Building
Struccity:	Ann Arbor
Strucstate:	MI
Faastudy:	2009-AGL-4350-OE
Faacirc:	Not Reported
Licid:	L00008600
Contname:	Not Reported
Contadd:	503 Thompson Street
Contpo:	Not Reported
Contcity:	Ann Arbor
Contstate:	MI
Contzip:	48109
Edr id:	ANT200000095957

This record is for a license, and it may or may not indicate a site which has been built.

Map ID Direction Distance		EDR ID
Distance (ft.)		Database
C13 East 1/2-1 mi 3597		FM0000000013703 FM_ANTENNA
Callsign: Frequency: Service: Class: Status: City: State: Country: Filenum: Facid: Lat: Lon: Licensee: Latdd: Londd: Edr id:	WCBN-FM 88.3 MHz FM A LIC ANN ARBOR MI US BLED -19870202KB 66316 42-16-37N 83-44-7W REGENTS OF THE UNIVERSITY OF MICHIGAN 42.2769 83.7353 FM000000013703 r a license, and it may or may not indicate a site which has been built.	
C14 East 1/2-1 mi		TOW10000006961 TOWER
3603 Tower id: City: Date active: Date const: Date faa: Date faa:	59072 ANN ARBOR Aug 30 1984 99/99/1999 Not Reported Aug 20 1984	

East	
1/2-1 mi	
3603	
Tower id: City:	59072 ANN ARBOR
Date active:	Aug 30 1984
Date const:	99/99/1999
Date faa:	Not Reported
Date fcc:	Aug 20 1984
Hgt antenna:	0.0000
Hgt antenna (M):	0.0000
Hgt beacon:	0.0000
Hgt beacon (M):	0.0000
Elevation:	1050.0000
Elev FAA:	0.0000
Elev FAA (M):	0.0000
Elev (M):	320.0000
Hgt structure:	176.0000
Hgt struc faa:	0.0000
Hgt stru faa (M):	0.0000
Hgt struc (M):	53.6000
Supporting Struc Hgt:	0.0000
Supp. Struct Hgt (M):	0.0000
Tower Hgt:	0.0000
Tower (M):	0.0000

Map ID Direction Distance Distance (ft.)

EDR ID Database

Id asb acc: Faa id: File num: Name owner: State: Address: Action: Type stru: Type tower: Key site: Id exam: Xmit lat: Xmit long: Lat deg: Lat deg: Lat min: Lat sec: Lat seccnd: Long deg: Long min: Long seccn: Key rem: The date: Type pl: Spec cond2: Remarks:	C Not Reported BPIF-840820DB THE REGENTS OF THE UNIVERSITY OF MI. MI 501 E. UNIVERSITY AVE. ADD BTW E 60563 Not Reported 421637 0834407 42 16 37 152197 83 44 7 301447 Not Reported Not Reported
Remarks: Edr id:	Not Reported TOW10000069619

This record is for a license, and it may or may not indicate a site which has been built.

Map ID Direction Distance Distance (ft.)		EDR ID Database
		Databado
15		DOF200000110471
ENE		NOAA_DOF
1/2-1 mi		
3676		
Obstacle n:	26-000516	
O or u:	0	
Country:	US	
State:	MI	
City:	ANN ARBOR	
Lat deg:	42	
Lat min:	16	
Lat sec:	43.00N	
Lon deg:	83	
Lon min:	44	
Lon sec:	07.00W	
Obstacle type:	TOWER	
Quantity:	1	
Agl ht:	163	
Amsl ht:	1052	
Lighting:	U	
Horiz acc:	9	
Vert acc:	I	
Marking:	U	
Faa num:	Not Reported	
Action:	Change	
Action Date:	1974050 22	
⊏ alu ial.	DOE00000440474	

DOF200000110471

Action Date: Edr id:

Map ID Direction Distance Distance (ft.)		EDR ID Database
16 East 1/2-1 mi 4121 Obstacle n: O or u: Country:	26-002915 U US	DOF200000110445 NOAA_DOF
State: City: Lat deg: Lat min: Lat sec: Lon deg: Lon min: Lon sec: Obstacle type:	MI ANN ARBOR 42 16 31.00N 83 44 00.00W TOWER	
Quantity: Agl ht: Amsl ht: Lighting: Horiz acc: Vert acc: Vert acc: Marking: Faa num: Action: Action Date: Edr id:	1 221 1104 N Not Reported Not Reported N 2002AGL03272OE Add 2002230 29 DOF200000110445	

TC3590219.1s Page 68 of 83

Map ID Direction Distance Distance (ft.)		EDR ID Database
17		DOF200000110493
ENE		NOAA_DOF
1/2-1 mi		
4189		
Obstacle n:	26-000797	
O or u:	0	
Country:	US	
State:	MI	
City:	ANN ARBOR	
Lat deg:	42	
Lat min:	16	
Lat sec:	52.00N	
Lon deg:	83	
Lon min:	44	
Lon sec:	04.00W	
Obstacle type:	STACK	
Quantity:	1	
Agl ht:	241	
Amsl ht:	1110	
Lighting:	U	
Horiz acc:	5	
Vert acc:	D	
Marking:	U	
Faa num:	Not Reported	
Action:	Change	
Action Date:	1981146 22	
E al a Lala	DOF200000140402	

DOF200000110493

Action Date: Edr id:

Map ID Direction Distance Distance (ft.)		EDR ID Database
18		DOF200000110516
NE		NOAA_DOF
1/2-1 mi		
4708		
Obstacle n:	26-001545	
O or u:	0	
Country:	US	
State:	MI	
City:	ANN ARBOR	
Lat deg:	42	
Lat min:	17	
Lat sec:	04.00N	
Lon deg:	83	
Lon min:	44	
Lon sec:	06.00W	
Obstacle type:	CRANE	
Quantity:	1	
Agl ht:	255	
Amsl ht:	1078	
Lighting:	R	
Horiz acc:	5	
Vert acc:	D	
Marking:	Ν	
Faa num:	1992AGL00161OE	
Action:	Change	
Action Date:	1992104 30	
📼 alas Sala	DOE00000110510	

DOF200000110516

Action Date: Edr id:

EDR ID Database

AIR08302 AIRPORTS

Rec type: Site number: Airport type: State: County: City: Facility: Owner type: Use: Owner: Owner address: City/State: Phone: Mgmt name: Mgmt address: Mgmt city: Mgmt phone: Latitude: Longitude: Latlong method: Elev ft: Elev method: Aero chart: Dist from Biz: Direc from Biz: Date Active: Date Certified: Fed agreements: Intl airport?: Customs airport?: Inspection Method: Inspected by: Last inspected: Attendance: Lighting: Atc tower?: Beacon color: Land fee: Single engine: Multi engine: Jet engines: Helicopters: Gliders: Military: Ulight air: Commercial: Air taxi: Local ops: Edr id: Rec type:

APT 09524.02*H HELIPORT MICHIGAN WASHTENAW ANN ARBOR SURVIVAL FLIGHT PR PR UNIVERSITY OF MI MEDICAL CTR 1500 EAST ANN STREET ANN ARBOR, MI 48109-0014 313-936-6035 E. MARSZALEK-GAUCHER 1405 EAST ANN STREET ANN ARBOR, MI 48109 313-936-5500 42-17-02.136N 083-43-40.786W Е 892 S DETROIT 00 Ν 02/1982 Not Reported Not Reported Not Reported Not Reported 2 Ν Not Reported ALL/ALL/ALL DUSK-DAWN Ν CGY Not Reported Not Reported 001 Not Reported 001 Not Reported Not Reported Not Reported Not Reported Not Reported Not Reported AIR08302

RWY

EDR ID Database

AIR08303 AIRPORTS

EDR ID Database

Direc from Biz: NE Date Active: 07/1989 Not Reported Date Certified: Fed agreements: Not Reported Intl airport?: Not Reported Customs airport?: Not Reported **Inspection Method:** 2 Inspected by: Ν Last inspected: Not Reported ALL/ALL/ALL Attendance: Lighting: Not Reported Atc tower?: Ν Beacon color: Not Reported Land fee: Not Reported Single engine: Not Reported Not Reported Multi engine: Jet engines: Not Reported Helicopters: 002 Not Reported Gliders: Military: Not Reported Not Reported Ulight air: Commercial: Not Reported Air taxi: Not Reported Local ops: Not Reported Edr id: AIR08303 Rec type: RWY 09524.03*H Lf site nu: Runway id: H1 Runway length: 60 Runway width: 60 CONC Surface: Lights intensity: Not Reported Base end id: H1 Markings: Not Reported Not Reported Latitude: Not Reported Longitude: Elevation: Not Reported Approach lights: Not Reported End lights: Not Reported Centerline lights: Not Reported Not Reported Touchdown lights: Recip end id: Not Reported Not Reported Recip markings: Recip lat: Not Reported Recip long: Not Reported Recip elev: Not Reported Reci app lights: Not Reported Recip end lights: Not Reported Reci center lights: Not Reported Recip td lights: Not Reported

EDR ID Database

AIR08304 AIRPORTS

Rec type: Site number: Airport type: State: County: City: Facility: Owner type: Use: Owner: Owner address: City/State: Phone: Mgmt name: Mgmt address: Mgmt city: Mgmt phone: Latitude: Longitude: Latlong method: Elev ft: Elev method: Aero chart: Dist from Biz: Direc from Biz: Date Active: Date Certified: Fed agreements: Intl airport?: Customs airport?: Inspection Method: Inspected by: Last inspected: Attendance: Lighting: Atc tower?: Beacon color: Land fee: Single engine: Multi engine: Jet engines: Helicopters: Gliders: Military: Ulight air: Commercial: Air taxi: Local ops: Edr id: Rec type:

APT 09524.04*H HELIPORT **MICHIGAN** WASHTENAW ANN ARBOR OVERFLOW PAD (LOWER PAD) PR PR UNIV OF MICHIGAN MEDICAL CTR 1500 E MEDICAL CENTER DR ANN ARBOR, MI 48109-0307 313-936-8928 DEAN A PODE 1500 E MEDICAL CENTER DR ANN ARBOR, MI 48109-0307 313-936-8928 42-17-20.136N 083-43-49.786W Е 780 Е DETROIT 00 Ν 03/1993 Not Reported Not Reported Not Reported Not Reported 2 Ν Not Reported ALL/ALL/ALL 24 HRS Ν CGY Not Reported AIR08304

RWY

EDR ID Database

Lf site nu: 09524.04*H Runway id: H1 Runway length: 60 Runway width: 60 Surface: CONC Lights intensity: Not Reported Base end id: H1 Not Reported Markings: Latitude: Not Reported Longitude: Not Reported Not Reported Not Reported Elevation: Approach lights: End lights: Not Reported Centerline lights: Not Reported Not Reported Not Reported Touchdown lights: Recip end id: Not Reported Recip markings: Recip lat: Not Reported Recip long: Not Reported Not Reported Not Reported Recip elev: Reci app lights: Recip end lights: Not Reported Reci center lights: Not Reported Recip td lights: Not Reported

EDR ID Database

No Sites Reported.

Various Federal laws and executive orders address specific environmental concerns. NEPA requires the responsible offices to integrate to the greatest practical extent the applicable procedures required by these laws and executive orders. EDR provides key contacts at agencies charged with implementing these laws and executive orders to supplement the information contained in this report.

NATURAL AREAS

Officially designated wilderness areas Government Records Searched in This Report

FED LAND: Federal Lands

Source: USGS Telephone: 703-648-5094 Federal data from Bureau of Land Management, National Park Service, Forest Service, and Fish and Wildlife Service. - National Parks - Forests - Monuments

- Wildlife Sanctuaries, Preserves, Refuges

- Federal Wilderness Areas.

Date of Government Version: 12/31/2005

Federal Contacts for Additional Information

USDA Forest Service, Eastern 310 West Wisconsin Avenue Milwaukee, WI 53203 414-297-3693

BLM - Eastern States Office 7450 Boston Blvd. Springfield, VA 22153 703-440-1713

Fish & Wildlife Service, Region 3 BHW Federal Building One Federal Drive Fort Snelling, MN 55111-4056 612-713-5230

Officially designated wildlife preserves, sanctuaries and refuges Government Records Searched in This Report

FED_LAND: Federal Lands
Source: USGS
Telephone: 703-648-5094
Federal data from Bureau of Land Management, National Park Service, Forest Service, and Fish and Wildlife
Service.

National Parks
Forests
Monuments
Wildlife Sanctuaries, Preserves, Refuges
Federal Wilderness Areas.
Date of Government Version: 12/31/2005

MI Park Facilities: Facilities Database Dept. of Natural Resources facilities for the state of Michigan. Facilities include: linear state parks, state parks, state game areas, wildlife research areas, state forest, and state fish hatcheries. Source: Department of Natural Resources. Telephone: 517-373-2534

Federal Contacts for Additional Information

Fish & Wildlife Service, Region 3 BHW Federal Building One Federal Drive Fort Snelling, MN 55111-4056 612-713-5230

State Contacts for Additional Information Dept. of Natural Resources 517-373-1280

Wild and scenic rivers

Government Records Searched in This Report FED_LAND: Federal Lands Source: USGS Telephone: 703-648-5094 Federal data from Bureau of Land Management, National Park Service, Forest Service, and Fish and Wildlife Service. - National Parks - Forests

- Monuments
- Wildlife Sanctuaries, Preserves, Refuges
- Federal Wilderness Areas.
- Date of Government Version: 12/31/2005

Federal Contacts for Additional Information Fish & Wildlife Service, Region 3 BHW Federal Building One Federal Drive Fort Snelling, MN 55111-4056 612-713-5230

Endangered Species

Government Records Searched in This Report

Endangered Species Protection Program Database A listing of endangered species by county. Source: Environmental Protection Agency Telephone: 703-305-5239

Federal Contacts for Additional Information Fish & Wildlife Service, Region 3 BHW Federal Building One Federal Drive Fort Snelling, MN 55111-4056 612-713-5230

State Contacts for Additional Information Natural Features Inventory 517-373-1552

LANDMARKS, HISTORICAL, AND ARCHEOLOGICAL SITES Historic Places

Government Records Searched in This Report

National Register of Historic Places:

The National Register of Historic Places is the official federal list of districts, sites, buildings, structures, and objects significant in American history, architecture, archeology, engineering, and culture. These contribute to an understanding of the historical and cultural foundations of the nation. The National Register includes:

- All prehistoric and historic units of the National Park System;

- National Historic Landmarks, which are properties recognized by the Secretary of the Interior as possessing national significance; and
- Properties significant in American, state, or local prehistory and history that have been nominated by State Historic Preservation Officers, federal agencies, and others, and have been approved for listing by the National Park Service.

Date of Government Version: 03/23/2006

MI Historic Sites: National Historic Landmarks National and State Register Listings Listing of historic sites included on the National and State Register. Source: State Historic Preservation Office. Michigan Historical Center Telephone: 517-373-1630

Federal Contacts for Additional Information Park Service; Advisory Council on Historic Preservation 1849 C Street NW Washington, DC 20240 Phone: (202) 208-6843

State Contacts for Additional Information State Historic Preservation Office 517-373-1630

Indian Religious Sites Government Records Searched in This Report

Indian Reservations: This map layer portrays Indian administrated lands of the United States that have any area equal to or greater than 640 acres. Source: USGS Phone: 888-275-8747 Date of Government Version: 12/31/2005

Federal Contacts for Additional Information Department of the Interior- Bureau of Indian Affairs Office of Public Affairs 1849 C Street, NW Washington, DC 20240-0001 Office: 202-208-3711 Fax: 202-501-1516

National Association of Tribal Historic Preservation Officers 1411 K Street NW, Suite 700 Washington, DC 20005 Phone: 202-628-8476 Fax: 202-628-2241

State Contacts for Additional Information A listing of local Tribal Leaders and Bureau of Indian Affairs Representatives can be found at: http://www.doi.gov/bia/areas/agency.html

Minneapolis Area Office, Bureau of Indian Affairs 331 S. Second Avenue Minneapolis, MN 55401 612-373-1000

Scenic Trails

State Contacts for Additional Information North County Trail Association 49 Monroe Center Suite 200B Grand Rapids, Michigan 49503 616-454-5506

FLOOD PLAIN, WETLANDS AND COASTAL ZONE

Flood Plain Management

Government Records Searched in This Report

Flood Zone Data: This data, available in select counties across the country, was obtained by EDR in 2003 & 2011 from the Federal Emergency Management Agency (FEMA). Data depicts 100-year and 500-year flood zones as defined by FEMA.

Federal Contacts for Additional Information Federal Emergency Management Agency 877-3362-627

State Contacts for Additional Information Dept. of State Police, Emergency Management Div. 517-333-5041

Wetlands Protection

Government Records Searched in This Report

NWI: National Wetlands Inventory. This data, available in select counties across the country, was obtained by EDR in 2004 from the U.S. Fish and Wildlife Service.

State Wetlands Data: Wetlands Inventory Source: Department of Natural Resources Telephone: 517-241-2254

Federal Contacts for Additional Information Fish & Wildlife Service 813-570-5412

State Contacts for Additional Information Dept. of Natural Resources 517-373-1280

Coastal Zone Management

Government Records Searched in This Report

CAMA Management Areas Dept. of Env., Health & Natural Resources 919-733-2293

Federal Contacts for Additional Information Office of Ocean and Coastal Resource Management N/ORM, SSMC4 1305 East-West Highway Silver Spring, Maryland 20910 301-713-3102

State Contacts for Additional Information Land & Water Management Division 517-373-1950

FCC & FAA SITES MAP

For NEPA actions that come under the authority of the FCC, the FCC requires evaluation of Antenna towers and/or supporting structures that are to be equipped with high intensity white lights which are to be located in residential neighborhoods, as defined by the applicable zoning law.

Government Records Searched in This Report

Cellular

Federal Communications Commission 445 12th Street, SW Washington, DC 20554 888-225-5322

4G Cellular

Federal Communications Commission 445 12th Street, SW Washington, DC 20554 888-225-5322

Antenna Structure Registration

Federal Communications Commission 445 12th Street, SW Washington, DC 20554 888-225-5322

Towers

Federal Communications Commission 445 12th Street, SW Washington, DC 20554 888-225-5322

AM Antenna

Federal Communications Commission 445 12th Street, SW Washington, DC 20554 888-225-5322

FM Antenna

Federal Communications Commission 445 12th Street, SW Washington, DC 20554 888-225-5322

FAA Digital Obstacle File

Federal Aviation Administration (FAA) 1305 East-West Highway, Station 5631 Silver Sprinng, MD 20910-3281 Telephone: 301-713-2817 Describes known obstacles of interest to aviation users in the US. Used by the Federal Aviation Administration (FAA) and the National Oceanic and Atmospheric Administration to manage the National Airspace System.

Airport Landing Facilities

Federal Aviation Administration Telephone (800) 457-6656 Private and public use landing facilities.

Electric Power Transmission Line Data

Rextag Strategies Corp. 14405 Walters Road, Suite 510 Houston, TX 77014 281-769-2247 U.S. Electric Transmission and Power Plants systems Digital GIS Data.

Excessive Radio Frequency Emission

For NEPA actions that come under the authority of the FCC, Commission actions granting construction permits, licenses to transmit or renewals thereof, equipment authorizations or modifications in existing facilities, require the determination of whether the particular facility, operation or transmitter would cause human exposure to levels of radio frequency in excess of certain limits.

Federal Contacts for Additional Information

Office of Engineering and Technology Federal Communications Commission 445 12th Street SW Washington, DC 20554 Phone: 202-418-2470

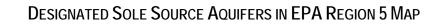
OTHER CONTACT SOURCES

NEPA Single Point of Contact

State Contacts for Additional Information Southeast Michigan Council of Governments 660 Plaza Drive Suite 1900 Detroit, MI 48226 313-961-4266

STREET AND ADDRESS INFORMATION

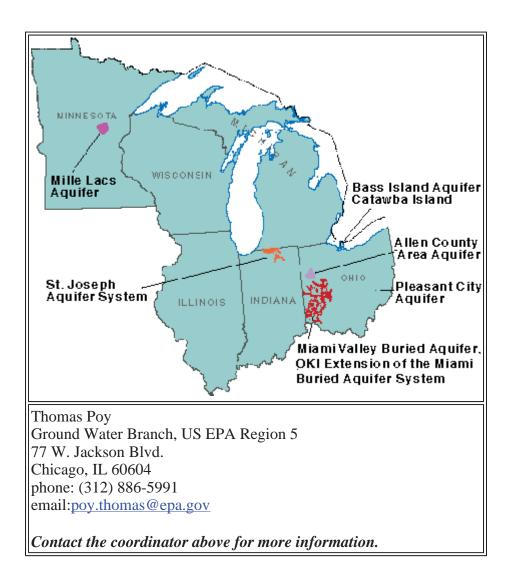
(c) 2010 Tele Atlas North America, Inc. All rights reserved. This material is proprietary and the subject of copyright protection and other intellectual property rights owned by or licensed to Tele Atlas North America, Inc. The use of this material is subject to the terms of a license agreement. You will be held liable for any unauthorized copying or disclosure of this material.





DESIGNATED SOLE SOURCE AQUIFERS IN EPA REGION V

Illinois, Indiana, Michigan, Minnesota, Ohio, Wisconsin



DESIGNATED SOLE SOURCE AQUIFERS IN REGION V:

State	Sole Source Aquifer Name	Federal Register Cit.	Public. Date	GIS map
IN	St. Joseph Aquifer System	53 FR 23682	06/23/88	no
MN	Mille Lacs Aquifer	55 FR 43407	10/29/90	no
OH	Pleasant City Aquifer	52 FR 32342	08/27/87	yes
OH	Bass Island Aq., Catawba Island	52 FR 37009	10/02/87	yes
OH	Miami Valley Buried Aquifer	53 FR 15876	05/04/88	yes
OH	OKI extension of the Miami Buried Valley Aquifer	53 FR 25670	07/08/88	yes
OH	Allan County Area Combined Aquifer System	57 FR 53111	11/06/92	yes







close print view

Coastal Zone Boundary Maps

The links listed below show Michigan's coastal zone boundaries.

Alcona

- Harrisville and Greenbush Townships
- Alcona and Haynes Township

Alger

- Burt Township
- Grand Island and Munising Townships, City of Munising
- Onota and Au Train Townships

Allegan

- Ganges and Casco Townships
- Laketown, Saugatuck and Manlius Townships and South Haven

Alpena

- Alpena and Sanborn Townships
- Alpena Township and City of Alpena

Antrim

- Banks and Torch Lake Townships
- Milton and Elk Rapids Townships

Arenac

- Standish, Arenac and Au Gres Townships
- · Whitney, Sims and Au GresTownships

Baraga

- <u>Arvon Township</u>
 <u>Baraga and L' Anse Townships</u>

Bay

- Bangor, Hampton, Merritt, Portsmouth and Frankenlust Townships and Bay City and Essexville
- Bangor, Kawkawlin and Fraser Townships
- Pinconning Township

Benzie

- Lake Township
- Crystal Lake, Gilmore and Blaine Townships and City of Frankfort

Berrien

- Hagar, Benton and St. Joseph Townships and Benton Harbor and St. Joseph
- Lincoln and Lake Townships and the city of Bridgman
- New Buffalo and Chikaming Townships and New Buffalo

Charlevoix

- Bay, Charlevoix and Hayes Townships
- Charlevoix County, Beaver Island Group
- Eveline, South Arm, East Jordan, Evangeline and Wilson Townships and Boyne City

Norwood Township

Cheboygan

- Benton Township and City of Cheboygan
- Mackinaw, Hebron and Beaugrand Townships

Chippewa

- Bay Mills, Superior and Soo Townships and Sault Ste. Marie
- Bay Mills Township
- Bruce and Soo (Nebbish Island) Townships
- Detour and Raber Townships
- Drummond Township
- Pickford and Raber Townships
- Sugar Island Township
- Whitefish Township

Delta

- Ford River Township
- Brampton, Escanaba and Wells Townships and the cities of Gladstone and Escanaba
- Ensign, Bay De Noc and Masonville Townships
- Fairbanks Township
- Garden and Nahma Townships

Emmet

- <u>Readmond and Friendship Townships</u>
- Wawatam, Bliss and Cross Village Townships
- West Traverse, Little Traverse, Bear Creek and Resort Townships and the cities of Petoskey and Harbor Springs

Gogebic

- Ironwood (East) and Wakefield Townships
- Ironwood (West) Township

Grand Traverse

- <u>Acme, East Bay and Garfield Townships and Traverse City</u>
- Peninsula Township

Houghton

- Hancock and Calumet Townships
- Portage, Chassell and South part of Torch Lake Townships
- Schoolcraft, Osceola, Franklin, Portage and North part of Torch Lake Townships
- <u>Stanton Township</u>

Huron

- Fair Haven and Sebewaing Townships
- Harbor Beach, Sand Beach and Sherman Townships
- Huron, Gore and Rubicon Townships
- Lake, Caseville and McKinley Townships
- Pte. Aux Barques, Port Austin and Hume Townships

losco

- Baldwin, Tawas, Alabaster Townships and East Tawas and Tawas City
- Oscoda and Au Sable Townships

Keweenaw

- Sherman Township
- <u>Allouez and Houghton Townships (Mainland)</u>
- Eagle Harbor Township (Mainland)
- Grant Township
- Isle Royal and Eagle Harbor Townships
- Isle Royal and Houghton Townships

Leelanau

- Bingham and Elmwood Townships
- Leland, Leelanau and Suttons Bay Townships
- <u>Cleveland, Glen Arbor and Empire Townships</u>

Luce

- McMillan Township (western part)
- McMillan Township (eastern part)

Mackinac

- Bois Blanc Township
- <u>Clark Township</u>
- Garfield Township
- Hendricks and Hudson Townships
- Marquette and St. Ignace Townships
- Moran Township
- <u>Newton Township</u>

Macomb

Chesterfield, Harrison, Clinton, and Lake Townships and the cities of Mt. Clemens and St. Clair Shores

Manistee

- <u>Arcadia and Onekama Townships</u>
- Filer, Manistee and Stonach Townships and the city of Manistee

Marquette

- Marquette, Sands and Chocolay Townships
- Powell Township

Mason

- Grant, Hamlin and Victory Townships
- Pere Marquette, Amber, Riverton and Summit Townships and Ludington

Menominee

- Menominee Township and the city of Menominee
- <u>Cedarville Township</u>
- Ingallston Township

Monroe

- Berlin, Frenchtown and Monroe Townships
- Erie, LaSalle and Monroe Townships

Muskegon

- Muskegon, Laketon and Fruitport Townships, the "Muskegons" and Norton Shores
- White River, Montague, Whitehall and Fruitland Townships and cities of Montague and Whitehall

Oceana

- Benoa and Clay Banks Townships
- Pentwater and Golden Townships

Ontonagon

- <u>Carp Lake Township</u>
- Bohemia and Ontonagon (east part) Townships
- Ontonagon (west part) Township

Ottawa

• Port Sheldon, Holland and Park Townships and the cities of Zeeland and Holland

Spring Lake and Grand Haven Townships and cities of Ferrysburg and Grand Haven

Presque Isle

- Bearinger and Ocqueoc Townships
- Presque Isle, Krakow and Pulawski Townships
- Rogers and Belknap Townships

Saginaw

Kochville, Zilwaukee, Carollton and Buena Vista Townships

Sanilac

- <u>Delaware, Forest and Sanilac Townships</u>
 <u>Sanilac, Lexington and Worth Townships</u>

Schoolcraft

- Manistique and Thompson Townships
- Mueller and Doyle Townships

St. Clair

- Burtchville and Fort Gratiot Townships and the city of Port Huron
- East China, Cottrelville, Clay and Ira Townships and the cities of Algonac and Marine-City
- St. Clair and East China Townships and the cities of Port Huron, Marysville and St. Clair

Tuscola

• Akron and Wisner Townships

Van Buren

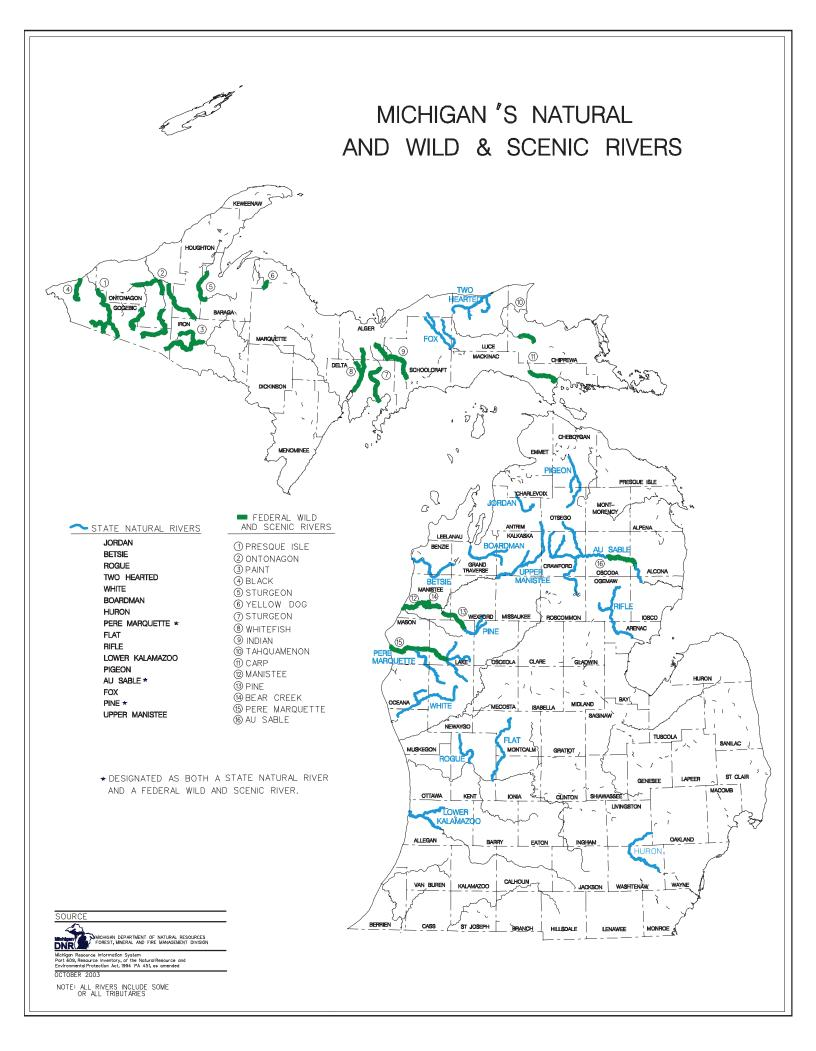
South Haven and Covert Townships and the city of South Haven

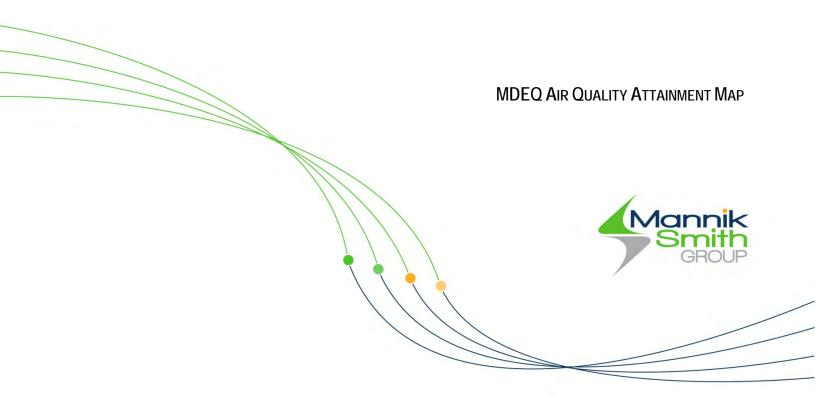
Wayne

- Brownstown Township and the cities of Ecorse, Lincoln Park, Wyandotte, Riverview, Trenton, Rockwood and Gibraltar
- The "Grosse Points", Detroit and River Rouge









MICHIGAN NAAQS ATTAINMENT STATUS

Attainment Areas:

The entire State of Michigan is currently designated "Attainment" with the National Ambient Air Quality Standards (NAAQS) for:

- Carbon Monoxide [CO]
- Nitrogen Dioxide [NO₂]
- Ozone [O₃]
- Sulfur Dioxide [SO₂]
- Particulate Matter Less Than 10 Microns [PM₁₀]

Nonattainment Areas:

Annual and 24-hour PM_{2.5} (fine particles)

DEQ has requested that EPA redesignate area to Attainment.

Detroit Metropolitan Area

- Livingston
- Macomb
- Monroe
- Oakland
- St. Clair
- Washtenaw
- Wayne




* Note that **compliance** and **attainment** are two separate issues. All Michigan counties meet (*are in compliance with*) current $PM_{2.5}$ Standards; but the EPA has not yet changed the attainment status. A single Wayne County monitor – located in an area heavily impacted by highway and industrial emissions – did not meet $PM_{2.5}$ NAAQS until 2010.

+ Lead [Pb]

All Michigan Counties meet the Lead (Pb) National Ambient Air Quality Standards except for a small area in Ionia County (*less than 1 square mile in Belding*).





Baker Commons

106 Packard Ann Arbor, MI 48104

Inquiry Number: 3598391.1s May 06, 2013

The EDR Radius Map[™] Report



440 Wheelers Farms Road Milford, CT 06461 Toll Free: 800.352.0050 www.edrnet.com

TABLE OF CONTENTS

SECTION

PAGE

Executive Summary	ES1
Overview Map	2
Detail Map	3
Map Findings Summary	4
Map Findings	7
Orphan Summary	72
Government Records Searched/Data Currency Tracking	GR-1

GEOCHECK ADDENDUM

GeoCheck - Not Requested

Thank you for your business. Please contact EDR at 1-800-352-0050 with any questions or comments.

Disclaimer - Copyright and Trademark Notice

This Report contains certain information obtained from a variety of public and other sources reasonably available to Environmental Data Resources, Inc. It cannot be concluded from this Report that coverage information for the target and surrounding properties does not exist from other sources. NO WARRANTY EXPRESSED OR IMPLIED, IS MADE WHATSOEVER IN CONNECTION WITH THIS REPORT. ENVIRONMENTAL DATA RESOURCES, INC. SPECIFICALLY DISCLAIMS THE MAKING OF ANY SUCH WARRANTIES, INCLUDING WITHOUT LIMITATION, MERCHANTABILITY OR FITNESS FOR A PARTICULAR USE OR PURPOSE. ALL RISK IS ASSUMED BY THE USER. IN NO EVENT SHALL ENVIRONMENTAL DATA RESOURCES, INC. BE LIABLE TO ANYONE, WHETHER ARISING OUT OF ERRORS OR OMISSIONS, NEGLIGENCE, ACCIDENT OR ANY OTHER CAUSE, FOR ANY LOSS OF DAMAGE, INCLUDING, WITHOUT LIMITATION, SPECIAL, INCIDENTAL, CONSEQUENTIAL, OR EXEMPLARY DAMAGES. ANY LIABILITY ON THE PART OF ENVIRONMENTAL DATA RESOURCES, INC. IS STRICTLY LIMITED TO A REFUND OF THE AMOUNT PAID FOR THIS REPORT. Purchaser accepts this Report "AS IS". Any analyses, estimates, ratings, environmental risk levels or risk codes provided in this Report are provided for illustrative purposes only, and are not intended to provide, nor should they be interpreted as providing any facts regarding, or prediction or forecast of, any environmental risk for any property. Only a Phase I Environmental St Assessment performed by an environmental professional can provide information regarding the environmental risk for any property. Additionally, the information provided in this Report is not to be construed as legal advice.

Copyright 2013 by Environmental Data Resources, Inc. All rights reserved. Reproduction in any media or format, in whole or in part, of any report or map of Environmental Data Resources, Inc., or its affiliates, is prohibited without prior written permission.

EDR and its logos (including Sanborn and Sanborn Map) are trademarks of Environmental Data Resources, Inc. or its affiliates. All other trademarks used herein are the property of their respective owners.

A search of available environmental records was conducted by Environmental Data Resources, Inc (EDR). The report was designed to assist parties seeking to meet the search requirements of EPA's Standards and Practices for All Appropriate Inquiries (40 CFR Part 312), the ASTM Standard Practice for Environmental Site Assessments (E 1527-05) or custom requirements developed for the evaluation of environmental risk associated with a parcel of real estate.

TARGET PROPERTY INFORMATION

ADDRESS

106 PACKARD ANN ARBOR, MI 48104

COORDINATES

Latitude (North):	42.2762000 - 42° 16' 34.32''
Longitude (West):	83.7485000 - 83° 44' 54.60"
Universal Tranverse Mercator:	Zone 17
UTM X (Meters):	273348.1
UTM Y (Meters):	4683887.5
Elevation:	838 ft. above sea level

USGS TOPOGRAPHIC MAP ASSOCIATED WITH TARGET PROPERTY

Target Property Map:	42083-C6 ANN ARBOR EAST, MI
Most Recent Revision:	1983
West Map:	42083-C7 ANN ARBOR WEST, MI
Most Recent Revision:	1983

AERIAL PHOTOGRAPHY IN THIS REPORT

Photo Year:	2012
Source:	USDA

TARGET PROPERTY SEARCH RESULTS

The target property was not listed in any of the databases searched by EDR.

DATABASES WITH NO MAPPED SITES

No mapped sites were found in EDR's search of available ("reasonably ascertainable ") government records either on the target property or within the search radius around the target property for the following databases:

STANDARD ENVIRONMENTAL RECORDS

Federal NPL site list

NPL..... National Priority List

Proposed NPL..... Proposed National Priority List Sites NPL LIENS...... Federal Superfund Liens

Federal Delisted NPL site list

Delisted NPL..... National Priority List Deletions

Federal CERCLIS list

FEDERAL FACILITY...... Federal Facility Site Information listing

Federal RCRA CORRACTS facilities list

CORRACTS..... Corrective Action Report

Federal RCRA non-CORRACTS TSD facilities list

RCRA-TSDF..... RCRA - Treatment, Storage and Disposal

Federal RCRA generators list

RCRA-LQG_____ RCRA - Large Quantity Generators

Federal institutional controls / engineering controls registries

US ENG CONTROLS	. Engineering Controls Sites List
US INST CONTROL	Sites with Institutional Controls
LUCIS	Land Use Control Information System

Federal ERNS list

ERNS..... Emergency Response Notification System

State and tribal landfill and/or solid waste disposal site lists

SWF/LF..... Solid Waste Facilities Database

State and tribal leaking storage tank lists

INDIAN LUST..... Leaking Underground Storage Tanks on Indian Land

State and tribal registered storage tank lists

AST..... Aboveground Tanks INDIAN UST..... Underground Storage Tanks on Indian Land FEMA UST..... Underground Storage Tank Listing

State and tribal voluntary cleanup sites

INDIAN VCP..... Voluntary Cleanup Priority Listing

ADDITIONAL ENVIRONMENTAL RECORDS

Local Brownfield lists

US BROWNFIELDS_____ A Listing of Brownfields Sites

Local Lists of Landfill / Solid Waste Disposal Sites

DEBRIS REGION 9	Torres Martinez Reservation Illegal Dump Site Locations
ODI	Open Dump Inventory
SWRCY	Recycling Facilities
HIST LF	Inactive Solid Waste Facilities
INDIAN ODI	Report on the Status of Open Dumps on Indian Lands

Local Lists of Hazardous waste / Contaminated Sites

US CDL	Clandestine Drug Labs
DEL SHWS	. Delisted List of Contaminated Sites
CDL	Clandestine Drug Lab Listing
US HIST CDL	National Clandestine Laboratory Register

Local Land Records

LIENS 2	CERCLA Lien Information
LIENS	Lien List

Records of Emergency Release Reports

HMIRS	Hazardous Materials Information Reporting System
SPILLS	Pollution Emergency Alerting System

Other Ascertainable Records

EDR HIGH RISK HISTORICAL RECORDS

EDR Exclusive Records

EDR MGP..... EDR Proprietary Manufactured Gas Plants

SURROUNDING SITES: SEARCH RESULTS

Surrounding sites were identified in the following databases.

Elevations have been determined from the USGS Digital Elevation Model and should be evaluated on a relative (not an absolute) basis. Relative elevation information between sites of close proximity should be field verified. Sites with an elevation equal to or higher than the target property have been differentiated below from sites with an elevation lower than the target property. Page numbers and map identification numbers refer to the EDR Radius Map report where detailed data on individual sites can be reviewed.

Sites listed in **bold italics** are in multiple databases.

Unmappable (orphan) sites are not considered in the foregoing analysis.

STANDARD ENVIRONMENTAL RECORDS

Federal CERCLIS list

CERCLIS: The Comprehensive Environmental Response, Compensation and Liability Information System contains data on potentially hazardous waste sites that have been reported to the USEPA by states, municipalities, private companies and private persons, pursuant to Section 103 of the Comprehensive Environmental Response, Compensation and Liability Act (CERCLA). CERCLIS contains sites which are either proposed to or on the National Priorities List (NPL) and sites which are in the screening and assessment phase for possible inclusion on the NPL.

A review of the CERCLIS list, as provided by EDR, and dated 02/04/2013 has revealed that there is 1 CERCLIS site within approximately 0.25 miles of the target property.

Lower Elevation	Address	Direction / Distance	Map ID	Page
ARMEN CLEANERS	603 S. ASHLEY STREET	SSW 1/8 - 1/4 (0.172 mi.)	F31	43

Federal CERCLIS NFRAP site List

CERC-NFRAP: Archived sites are sites that have been removed and archived from the inventory of CERCLIS sites. Archived status indicates that, to the best of EPA's knowledge, assessment at a site has been completed and that EPA has determined no further steps will be taken to list this site on the National Priorities List (NPL), unless information indicates this decision was not appropriate or other considerations require a recommendation for listing at a later time. This decision does not necessarily mean that there is no hazard associated with a given site; it only means that, based upon available information, the location is not judged to be a potential NPL site.

A review of the CERC-NFRAP list, as provided by EDR, and dated 02/05/2013 has revealed that there is

1 CERC-NFRAP site within approximately 0.25 miles of the target property.

Lower Elevation	Address	Direction / Distance	Map ID	Page
ARMEN'S CLEANERS	630 S ASHLEY	SSW 1/8 - 1/4 (0.194 mi.)	F45	52

Federal RCRA generators list

RCRA-SQG: RCRAInfo is EPA's comprehensive information system, providing access to data supporting the Resource Conservation and Recovery Act (RCRA) of 1976 and the Hazardous and Solid Waste Amendments (HSWA) of 1984. The database includes selective information on sites which generate, transport, store, treat and/or dispose of hazardous waste as defined by the Resource Conservation and Recovery Act (RCRA). Small quantity generators (SQGs) generate between 100 kg and 1,000 kg of hazardous waste per month.

A review of the RCRA-SQG list, as provided by EDR, and dated 02/12/2013 has revealed that there is 1 RCRA-SQG site within approximately 0.25 miles of the target property.

Equal/Higher Elevation	Address	Direction / Distance	Map ID	Page
CITY OF ANN ARBOR	350 S 5TH AVE	NE 1/8 - 1/4 (0.182 mi.)	140	49

RCRA-CESQG: RCRAInfo is EPA's comprehensive information system, providing access to data supporting the Resource Conservation and Recovery Act (RCRA) of 1976 and the Hazardous and Solid Waste Amendments (HSWA) of 1984. The database includes selective information on sites which generate, transport, store, treat and/or dispose of hazardous waste as defined by the Resource Conservation and Recovery Act (RCRA). Conditionally exempt small quantity generators (CESQGs) generate less than 100 kg of hazardous waste, or less than 1 kg of acutely hazardous waste per month.

A review of the RCRA-CESQG list, as provided by EDR, and dated 02/12/2013 has revealed that there are 7 RCRA-CESQG sites within approximately 0.25 miles of the target property.

Equal/Higher Elevation	Address	Direction / Distance	Map ID	Page
SIR SPEEDY UNIVERSITY OF MICHIGAN	350 S MAIN ST 330 PACKARD RD	N 1/8 - 1/4 (0.173 mi.) ESE 1/8 - 1/4 (0.216 mi.)	G32 K48	44 56
		· · · · · ·	-	
Lower Elevation	Address	Direction / Distance	Map ID	Page
DUSTYS COLLISION INC	521 S MAIN ST	SSW 0 - 1/8 (0.052 mi.)	A5	10
EMRE FUEL INC	402 S MAIN ST	N 0 - 1/8 (0.111 mi.)	C17	25
CLARK RETAIL ENTERPRISES INC	601 S MAIN ST	S 1/8 - 1/4 (0.152 mi.)	E25	35
MORNINGSIDE ANN ARBOR LLC	305 W LIBERTY ST	NW 1/8 - 1/4 (0.240 mi.)	L51	59
GT PRODUCTS INC	315 S. 1ST ST.	NNW 1/8 - 1/4 (0.241 mi.)	M58	64

State- and tribal - equivalent CERCLIS

SHWS: The State Hazardous Waste Sites records are the states' equivalent to CERCLIS. These sites may or may not already be listed on the federal CERCLIS list. Priority sites planned for cleanup using state funds (state equivalent of Superfund) are identified along with sites where cleanup will be paid for by potentially responsible parties. The data come from the Department of Environmental Quality's' Contaminated Sites List on Diskette With Address.

A review of the SHWS list, as provided by EDR, and dated 01/28/2013 has revealed that there are 2

SHWS sites within approximately 0.25 miles of the target property.

Lower Elevation	Address	Direction / Distance	Map ID	Page
EATON CORPORATION Facility Status: Interim Response	315 SOUTH FIRST STREET conducted	NW 1/8 - 1/4 (0.174 mi.)	34	46
ARMEN CLEANERS Facility Status: Interim Response	630 S ASHLEY in progress	SSW 1/8 - 1/4 (0.194 mi.)	F46	55

State and tribal leaking storage tank lists

LUST: The Leaking Underground Storage Tank Incident Reports contain an inventory of reported leaking underground storage tank incidents. The data come from the Department of Environmental Quality's Leaking Underground Storage Tank (LUST) Database.

A review of the LUST list, as provided by EDR, and dated 02/01/2013 has revealed that there are 7 LUST sites within approximately 0.25 miles of the target property.

Lower Elevation	Address	Direction / Distance	Map ID	Page
MAIN STREET GAS STATION Facility Status: Closed	428 SOUTH MAIN	NNW 0 - 1/8 (0.041 mi.)	2	7
A & L PARTS INC Facility Status: Closed	521 S ASHLEY	WSW 0 - 1/8 (0.084 mi.)	B15	23
EMRE FUEL INC Facility Status: Closed	402 S MAIN ST	N 0 - 1/8 (0.111 mi.)	C17	25
JAPANESE AUTO Facility Status: Open	563 S MAIN ST	S 0 - 1/8 (0.120 mi.)	D21	32
BRAUM FAMILY AGENCY Facility Status: Open	601 S MAIN ST	S 1/8 - 1/4 (0.152 mi.)	E27	38
FINGERLE LUMBER CO Facility Status: Closed	202 E MADISON	SSE 1/8 - 1/4 (0.153 mi.)	28	41
LIBERTY STREET Facility Status: Open	221 W LIBERTY	NNW 1/8 - 1/4 (0.249 mi.)	N62	70

State and tribal registered storage tank lists

UST: The Underground Storage Tank database contains registered USTs. USTs are regulated under Subtitle I of the Resource Conservation and Recovery Act (RCRA). The data come from the Department of Environmental Quality's Michigan UST database.

A review of the UST list, as provided by EDR, and dated 02/01/2013 has revealed that there are 7 UST sites within approximately 0.25 miles of the target property.

Lower Elevation	Address	Direction / Distance	Map ID	Page
MAIN STREET GAS STATION	428 SOUTH MAIN	NNW 0 - 1/8 (0.041 mi.)	2	7
A & L PARTS INC	521 S ASHLEY	WSW 0 - 1/8 (0.084 mi.)	B15	23
EMRE FUEL INC	402 S MAIN ST	N 0 - 1/8 (0.111 mi.)	C17	25
JAPANESE AUTO	563 S MAIN ST	S 0 - 1/8 (0.120 mi.)	D21	32
BRAUM FAMILY AGENCY	601 S MAIN ST	S 1/8 - 1/4 (0.152 mi.)	E27	38

Lower Elevation	Address	Direction / Distance	Map ID	Page
FINGERLE LUMBER CO	202 E MADISON	SSE 1/8 - 1/4 (0.153 mi.)		41
ARMEN'S CLEANERS	630 S ASHLEY	SSW 1/8 - 1/4 (0.194 mi.)		52

State and tribal institutional control / engineering control registries

AUL: A listing of sites with institutional and/or engineering controls in place.

A review of the AUL list, as provided by EDR, and dated 03/28/2012 has revealed that there is 1 AUL site within approximately 0.25 miles of the target property.

Lower Elevation	Address	Direction / Distance	Map ID	Page
FINGERLE LUMBER CO	617 SOUTH FIFTH AVENUE	SE 1/8 - 1/4 (0.191 mi.)	J42	51

State and tribal Brownfields sites

BROWNFIELDS: Brownfields and USTfield Site Database.

A review of the BROWNFIELDS list, as provided by EDR, and dated 07/27/2012 has revealed that there is 1 BROWNFIELDS site within approximately 0.25 miles of the target property.

Lower Elevation	Address	Direction / Distance	Map ID	Page
ARMEN CLEANERS	630 S ASHLEY	SSW 1/8 - 1/4 (0.194 mi.)	F46	55

ADDITIONAL ENVIRONMENTAL RECORDS

Other Ascertainable Records

RCRA NonGen / NLR: RCRAInfo is EPA's comprehensive information system, providing access to data supporting the Resource Conservation and Recovery Act (RCRA) of 1976 and the Hazardous and Solid Waste Amendments (HSWA) of 1984. The database includes selective information on sites which generate, transport, store, treat and/or dispose of hazardous waste as defined by the Resource Conservation and Recovery Act (RCRA). Non-Generators do not presently generate hazardous waste.

A review of the RCRA NonGen / NLR list, as provided by EDR, and dated 02/12/2013 has revealed that there are 5 RCRA NonGen / NLR sites within approximately 0.25 miles of the target property.

Lower Elevation	Address	Direction / Distance	Map ID	Page
A AND L PARTS INC	529 S MAIN ST	SSW 0 - 1/8 (0.070 mi.)	A8	17
ASHLEY AUTO SERVICE LLC	509 S ASHLEY ST	WSW 0 - 1/8 (0.078 mi.)	B11	19
D AND E COLLISION	629 S MAIN ST	S 1/8 - 1/4 (0.176 mi.)	H37	47
ARMEN'S CLEANERS	630 S ASHLEY	SSW 1/8 - 1/4 (0.194 mi.)	F45	52
PAINTERS SUPPLY AND EQUIPMENT	211 W LIBERTY ST	NNW 1/8 - 1/4 (0.246 mi.)	N60	68

FTTS: FTTS tracks administrative cases and pesticide enforcement actions and compliance activities related to FIFRA, TSCA and EPCRA (Emergency Planning and Community Right-to-Know Act) over the previous five years. To maintain currency, EDR contacts the Agency on a quarterly basis.

A review of the FTTS list, as provided by EDR, and dated 04/09/2009 has revealed that there is 1 FTTS site within approximately 0.25 miles of the target property.

Lower Elevation	Address	Direction / Distance	Map ID	Page
GT PRODUCTS INC	315 S FIRST ST	NNW 1/8 - 1/4 (0.241 mi.)	M56	63

HIST FTTS: A complete administrative case listing from the FIFRA/TSCA Tracking System (FTTS) for all ten EPA regions. The information was obtained from the National Compliance Database (NCDB). NCDB supports the implementation of FIFRA (Federal Insecticide, Fungicide, and Rodenticide Act) and TSCA (Toxic Substances Control Act). Some EPA regions are now closing out records. Because of that, and the fact that some EPA regions are not providing EPA Headquarters with updated records, it was decided to create a HIST FTTS database. It included records that may not be included in the newer FTTS database updates. This database is no longer updated.

A review of the HIST FTTS list, as provided by EDR, and dated 10/19/2006 has revealed that there is 1 HIST FTTS site within approximately 0.25 miles of the target property.

Lower Elevation	Address	Direction / Distance	Map ID	Page
GT PRODUCTS INC	315 S FIRST ST	NNW 1/8 - 1/4 (0.241 mi.)	M57	63

FINDS: The Facility Index System contains both facility information and "pointers" to other sources of information that contain more detail. These include: RCRIS; Permit Compliance System (PCS); Aerometric Information Retrieval System (AIRS); FATES (FIFRA [Federal Insecticide Fungicide Rodenticide Act] and TSCA Enforcement System, FTTS [FIFRA/TSCA Tracking System]; CERCLIS; DOCKET (Enforcement Docket used to manage and track information on civil judicial enforcement cases for all environmental statutes); Federal Underground Injection Control (FURS); Federal Reporting Data System (FRDS); Surface Impoundments (SIA); TSCA Chemicals in Commerce Information System (CICS); PADS; RCRA-J (medical waste transporters/disposers); TRIS; and TSCA. The source of this database is the U.S. EPA/NTIS.

A review of the FINDS list, as provided by EDR, and dated 10/23/2011 has revealed that there are 14 FINDS sites within approximately 0.25 miles of the target property.

Equal/Higher Elevation	Address	Direction / Distance	Map ID	Page
SIR SPEEDY	350 S MAIN ST	N 1/8 - 1/4 (0.173 mi.)	G32	44
CITY OF ANN ARBOR	350 S 5TH AVE	NE 1/8 - 1/4 (0.182 mi.)	l41	50
UNIVERSITY OF MICHIGAN	330 PACKARD RD	ESE 1/8 - 1/4 (0.216 mi.)	K48	56
Lower Elevation	Address	Direction / Distance	Map ID	Page
DUSTYS COLLISION INC	521 S MAIN ST	SSW 0 - 1/8 (0.052 mi.)	A3	9
A AND L PARTS INC	529 S MAIN ST	SSW 0 - 1/8 (0.070 mi.)	A8	17
ASHLEY AUTO SERVICE LLC	509 S ASHLEY ST	WSW 0 - 1/8 (0.078 mi.)	B11	19
EMRE FUEL INC	402 S MAIN ST	N 0 - 1/8 (0.111 mi.)	C17	25
CLARK RETAIL ENTERPRISES INC	601 S MAIN ST	S 1/8 - 1/4 (0.152 mi.)	E25	35
D AND E COLLISION	629 S MAIN ST	S 1/8 - 1/4 (0.176 mi.)	H37	47
ARMEN'S CLEANERS	630 S ASHLEY	SSW 1/8 - 1/4 (0.194 mi.)	F45	52
MORNINGSIDE ANN ARBOR LLC	305 W LIBERTY ST	NW 1/8 - 1/4 (0.240 mi.)	L52	60
GT PRODUCTS INC	315 S. 1ST ST.	NNW 1/8 - 1/4 (0.241 mi.)	M58	64
EATON CORPORATION-ANN ARBOR	315 SOUTH FIRST STREET	NNW 1/8 - 1/4 (0.241 mi.)	M59	68
PAINTERS SUPPLY AND EQUIPMENT	211 W LIBERTY ST	NNW 1/8 - 1/4 (0.246 mi.)	N60	68

DRYCLEANERS: A listing of drycleaning facilities in Michigan.

A review of the DRYCLEANERS list, as provided by EDR, and dated 10/22/2012 has revealed that there is 1 DRYCLEANERS site within approximately 0.25 miles of the target property.

Lower Elevation	Address	Direction / Distance	Map ID	Page
ARMEN CLEANERS	630 S ASHLEY	SSW 1/8 - 1/4 (0.194 mi.)	F46	55

AIRS: Permit and emissions inventory data.

A review of the AIRS list, as provided by EDR, and dated 01/09/2013 has revealed that there are 5 AIRS sites within approximately 0.25 miles of the target property.

Equal/Higher Elevation	Address	Direction / Distance	Map ID	Page
FUNERAL SERVICES	403 S 4TH AVENUE	NNE 0 - 1/8 (0.125 mi.)	23	34
Lower Elevation	Address	Direction / Distance	Map ID	Page
AUTOMOTIVE BODY AND PAINT ASHLEY AUTO SERVICE PLANT #1 G T PRODUCTS INC PLANT #1	521 S MAIN ST 509 S ASHLEY 315 SOUTH FIRST STR 315 S FIRST ST	SSW 0 - 1/8 (0.052 mi.) WSW 0 - 1/8 (0.078 mi.) NNW 1/8 - 1/4 (0.241 mi.) NNW 1/8 - 1/4 (0.241 mi.)	A6 B12 M53 M54	15 21 61 62

BEA: Baseline Environmental Assessment.

A review of the BEA list, as provided by EDR, and dated 02/25/2013 has revealed that there are 7 BEA sites within approximately 0.25 miles of the target property.

Lower Elevation	Address	Direction / Distance	Map ID	Page	
Not reported	502 S MAIN ST	WSW 0 - 1/8 (0.015 mi.)	1	7	
Not reported	507-511 S. ASHLEY	W 0 - 1/8 (0.078 mi.)	B9	18	
A & L PARTS INC	521 S ASHLEY	WSW 0 - 1/8 (0.084 mi.)	B15	23	
Not reported	551 S FOURTH	SSE 0 - 1/8 (0.090 mi.)	16	25	
MAIN MADISON PROPERTIES	552 - 564 S MAIN ST	S 0 - 1/8 (0.118 mi.)	D19	31	
Not reported	601 S MAIN	S 1/8 - 1/4 (0.152 mi.)	E26	38	
Not reported	221 W LIBERTY ST	NNW 1/8 - 1/4 (0.249 mi.)	N63	70	

WDS: The Waste Data System (WDS) tracks activities at facilities regulated by the Solid Waste, Scrap Tire, Hazardous Waste, and Liquid Industrial Waste programs.

A review of the WDS list, as provided by EDR, and dated 02/15/2013 has revealed that there are 21 WDS sites within approximately 0.25 miles of the target property.

Equal/Higher Elevation	Address	Direction / Distance	Map ID	Page	
CITY OF ANN ARBOR	410 S MAIN ST	N 0 - 1/8 (0.082 mi.)	14	23	
SIR SPEEDY	350 S MAIN ST	N 1/8 - 1/4 (0.173 mi.)	G33	46	
CITY OF ANN ARBOR	350 S 5TH AVE	NE 1/8 - 1/4 (0.182 mi.)	139	49	
UNIVERSITY OF MICHIGAN	330 PACKARD RD	ESE 1/8 - 1/4 (0.216 mi.)	K49	58	
Lower Elevation	Address	Direction / Distance	Map ID	Page	
AUTOMOTIVE BODY AND PAINT	521 S MAIN ST	SSW 0 - 1/8 (0.052 mi.)	A6	15	
A AND L PARTS INC	529 S MAIN ST	SSW 0 - 1/8 (0.070 mi.)	A7	16	

Lower Elevation	Address	Direction / Distance	Map ID	Page	
ASHLEY AUTO SERVICE	509 S ASHLEY	WSW 0 - 1/8 (0.078 mi.)	B12	21	
EMRE FUEL INC	402 S MAIN ST	N 0 - 1/8 (0.111 mi.)	C17	25	
JAPANESE AUTO	563 S MAIN ST	S 0 - 1/8 (0.120 mi.)	D21	32	
GREAT LAKES CYCLING CENTER	560 S MAIN ST	S 0 - 1/8 (0.123 mi.)	D22	34	
UNIVERSITY OF MICHIGAN	109 E MADISON ST	S 1/8 - 1/4 (0.146 mi.)	24	35	
BRAUM FAMILY AGENCY	601 S MAIN ST	S 1/8 - 1/4 (0.152 mi.)	E27	38	
IVORY PHOTO	606 S MAIN ST	S 1/8 - 1/4 (0.157 mi.)	E29	42	
REALCO DEVELOPMENT CO	609 S MAIN ST	S 1/8 - 1/4 (0.159 mi.)	E30	43	
D AND E COLLISION	629 S MAIN ST	S 1/8 - 1/4 (0.176 mi.)	H36	46	
DONS SOFT WASH	633 S MAIN ST	S 1/8 - 1/4 (0.180 mi.)	H38	48	
FINGERLE LUMBER CO	617 S 5TH AVE	SE 1/8 - 1/4 (0.191 mi.)	J43	52	
ARMEN CLEANERS	630 S ASHLEY	SSW 1/8 - 1/4 (0.194 mi.)	F46	55	
ROBERT HEROUX	522 2ND ST	WSW 1/8 - 1/4 (0.200 mi.)	47	56	
MORNINGSIDE ANN ARBOR COMMERCI	315 S 1ST ST	NNW 1/8 - 1/4 (0.241 mi.)	M55	63	
PAINTERS SUPPLY AND EQUIPMENT	211 W LIBERTY ST	NNW 1/8 - 1/4 (0.246 mi.)	N61	70	

EDR HIGH RISK HISTORICAL RECORDS

EDR Exclusive Records

EDR US Hist Auto Stat: EDR has searched selected national collections of business directories and has collected listings of potential gas station/filling station/service station sites that were available to EDR researchers. EDR's review was limited to those categories of sources that might, in EDR's opinion, include gas station/filling station/service station establishments. The categories reviewed included, but were not limited to gas, gas station, gasoline station, filling station, auto, automobile repair, auto service station, service station, etc. This database falls within a category of information EDR classifies as "High Risk Historical Records", or HRHR. EDR's HRHR effort presents unique and sometimes proprietary data about past sites and operations that typically create environmental concerns, but may not show up in current government records searches.

A review of the EDR US Hist Auto Stat list, as provided by EDR, has revealed that there are 7 EDR US Hist Auto Stat sites within approximately 0.25 miles of the target property.

Equal/Higher Elevation	Address	Direction / Distance	Map ID	Page	
Not reported	350 S MAIN ST	N 1/8 - 1/4 (0.175 mi.)	G35	46	
Lower Elevation	Address	Direction / Distance	Map ID	Page	
Not reported	521 S MAIN ST	SSW 0 - 1/8 (0.052 mi.)	A4	9	
Not reported	507 S ASHLEY ST	W 0 - 1/8 (0.078 mi.)	B10	19	
Not reported	509 S ASHLEY ST	WSW 0 - 1/8 (0.078 mi.)	B13	22	
Not reported	402 S MAIN ST	N 0 - 1/8 (0.111 mi.)	C18	30	
Not reported	563 S MAIN ST	S 0 - 1/8 (0.120 mi.)	D20	31	
Not reported	124 E MOSLEY ST	S 1/8 - 1/4 (0.238 mi.)	50	59	

EDR US Hist Cleaners: EDR has searched selected national collections of business directories and has collected listings of potential dry cleaner sites that were available to EDR researchers. EDR's review was limited to those categories of sources that might, in EDR's opinion, include dry cleaning establishments. The categories reviewed included, but were not limited to dry cleaners, cleaners, laundry, laundromat, cleaning/laundry, wash & dry etc. This database falls within a category of information EDR classifies as "High Risk Historical Records", or HRHR. EDR's HRHR effort presents unique and sometimes proprietary data about past sites and operations that typically create environmental concerns, but may not show up in current government records searches.

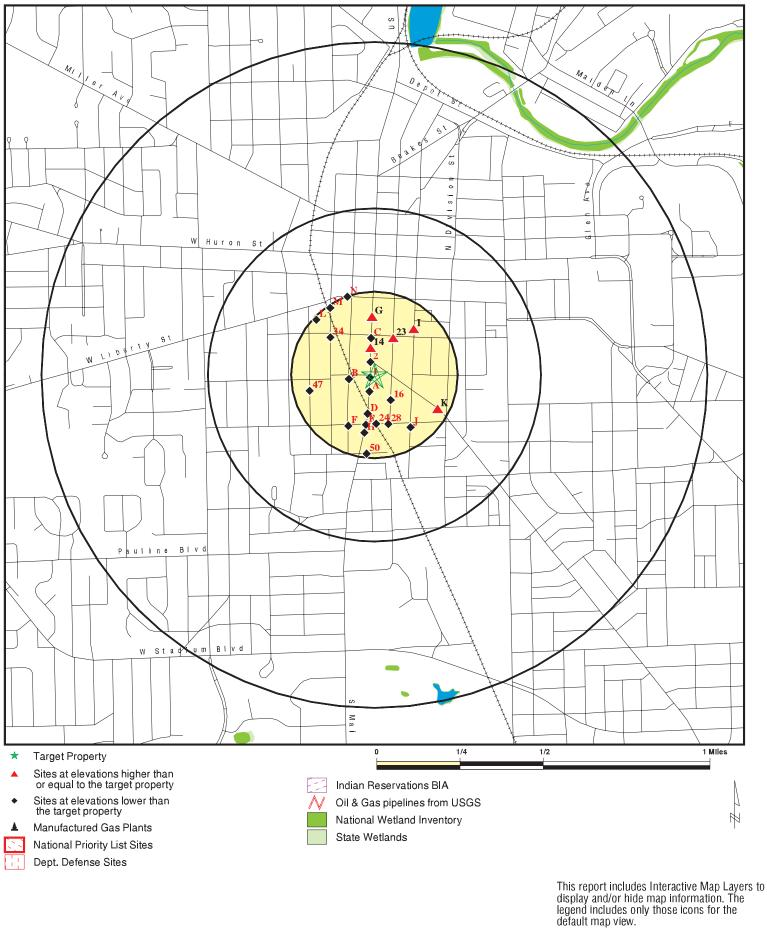
A review of the EDR US Hist Cleaners list, as provided by EDR, has revealed that there is 1 EDR US Hist Cleaners site within approximately 0.25 miles of the target property.

Lower Elevation	Address	Direction / Distance	Map ID	Page	
Not reported	630 S ASHLEY ST	SSW 1/8 - 1/4 (0.194 mi.)	F44	52	

Due to poor or inadequate address information, the following sites were not mapped. Count: 33 records.

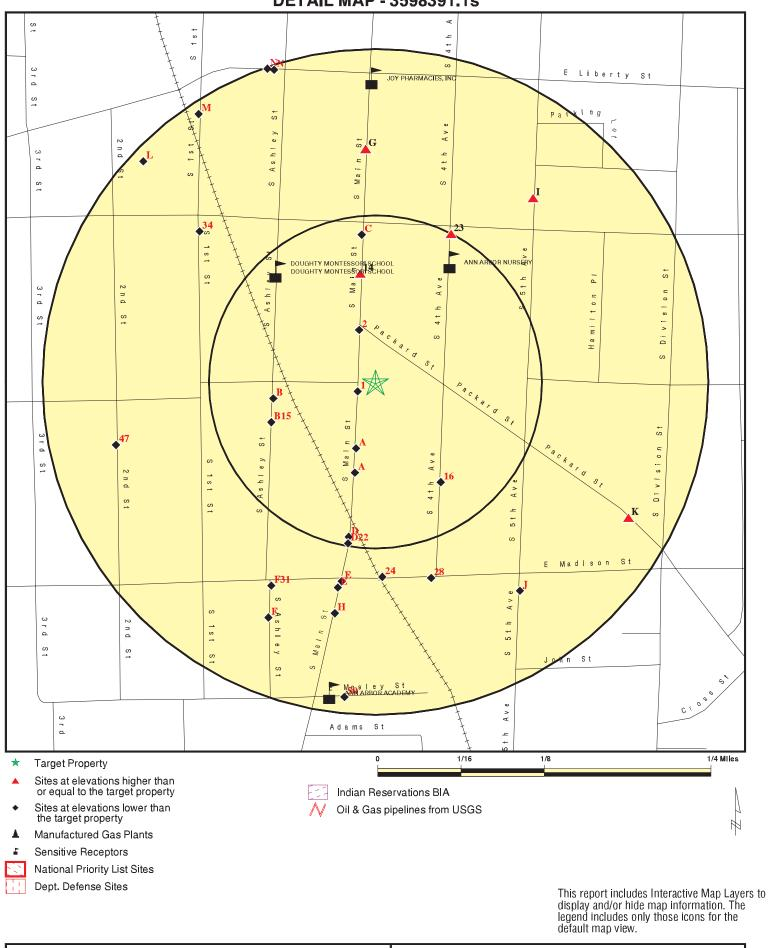
Site Name	Database(s)
KEN LUSSENDEN PAINTS	WDS
COUNTY OF WASHTENAW ROAD COMMISSIO	WDS
MICHIGAN BELL TELEPHONE COMPANY	WDS
PACKARD CAR WASH	WDS
MAX GOLDMAN PROPERTIES	WDS
MOUSON TRUCKING	WDS
EMORY TRANSPORT	WDS
BRIARWOOD SERVICE CENTER-AMOCO	AUL
HIDEAWAY LANE	SHWS
MICH CON BEAKES ST	SHWS
UNIV OF MICH HOSPITAL FULLER RD	SHWS
UM NORTH CAMPUS LANDFILL AREA	SHWS
	SHWS
UNIVERSITY OF MICH LF NO 1	SHWS
M14 ROLLOVER	CERCLIS
MADISON & MAIN STREETS ANN ARBOR PIPE & SUPPLY	BROWNFIELDS
LIBERTY STREET	LUST, UST UST
COUNTY OF WASHTENAW ROAD COMMISSI	RCRA NonGen / NLR
202 AND 212 SOUTH DIVISION	US BROWNFIELDS. FINDS
	BEA
	BEA
UNKNOWN	BEA
	BEA
EATON CORP - ANN ARBOR	BEA
	BEA
COMMUNITY HIGH SCHOOL	AIRS
BACH SCHOOL	AIRS
BACH SCHOOL	AIRS
SCHLENKER HARDWARE	AIRS
RETAIL STORE	AIRS
	AIRS
GOLF COURSE-DRIVING RANGE	NPDES

OVERVIEW MAP - 3598391.1s



SITE NAME: ADDRESS:	Baker Commons 106 Packard		The Mannik & Smith Group Michelle Henn
LAT/LONG:	Ann Arbor MI 48104 42.2762 / 83.7485	INQUIRY #: DATE:	3598391.1s May 06, 2013 4:08 pm

DETAIL MAP - 3598391.1s



SITE NAME:	Baker Commons	CLIENT:	The Mannik & Smith Group
ADDRESS:	106 Packard	CONTACT:	Michelle Henn
	Ann Arbor MI 48104	INQUIRY #:	3598391.1s
LAT/LONG:	42.2762 / 83.7485	DATE:	May 06, 2013 4:11 pm

MAP FINDINGS SUMMARY

Database	Search Distance (Miles)	Target Property	< 1/8	1/8 - 1/4	1/4 - 1/2	1/2 - 1	> 1	Total Plotted
STANDARD ENVIRONMEN	TAL RECORDS							
Federal NPL site list								
NPL Proposed NPL NPL LIENS	0.250 0.250 0.250		0 0 0	0 0 0	NR NR NR	NR NR NR	NR NR NR	0 0 0
Federal Delisted NPL si	te list							
Delisted NPL	0.250		0	0	NR	NR	NR	0
Federal CERCLIS list								
CERCLIS FEDERAL FACILITY	0.250 0.250		0 0	1 0	NR NR	NR NR	NR NR	1 0
Federal CERCLIS NFRA	P site List							
CERC-NFRAP	0.250		0	1	NR	NR	NR	1
Federal RCRA CORRAC	TS facilities li	ist						
CORRACTS	0.250		0	0	NR	NR	NR	0
Federal RCRA non-COR	RACTS TSD f	facilities list						
RCRA-TSDF	0.250		0	0	NR	NR	NR	0
Federal RCRA generato	rs list							
RCRA-LQG RCRA-SQG RCRA-CESQG	0.250 0.250 0.250		0 0 2	0 1 5	NR NR NR	NR NR NR	NR NR NR	0 1 7
Federal institutional cor engineering controls re								
US ENG CONTROLS US INST CONTROL LUCIS	0.250 0.250 0.250		0 0 0	0 0 0	NR NR NR	NR NR NR	NR NR NR	0 0 0
Federal ERNS list								
ERNS	0.250		0	0	NR	NR	NR	0
State- and tribal - equiva	alent CERCLIS	S						
SHWS	0.250		0	2	NR	NR	NR	2
State and tribal landfill a solid waste disposal site								
SWF/LF	0.250		0	0	NR	NR	NR	0
State and tribal leaking	storage tank l	lists						
LUST INDIAN LUST	0.250 0.250		4 0	3 0	NR NR	NR NR	NR NR	7 0
State and tribal register	ed storage tar	nk lists						
UST	0.250		4	3	NR	NR	NR	7

MAP FINDINGS SUMMARY

Database	Search Distance (Miles)	Target Property	< 1/8	1/8 - 1/4	1/4 - 1/2	1/2 - 1	> 1	Total Plotted
AST INDIAN UST FEMA UST	0.250 0.250 0.250		0 0 0	0 0 0	NR NR NR	NR NR NR	NR NR NR	0 0 0
State and tribal institution control / engineering co		S						
AUL	0.250		0	1	NR	NR	NR	1
State and tribal voluntar	y cleanup site	S						
INDIAN VCP	0.250		0	0	NR	NR	NR	0
State and tribal Brownfi	elds sites							
BROWNFIELDS	0.250		0	1	NR	NR	NR	1
ADDITIONAL ENVIRONMEN	NTAL RECORDS	;						
		•						
Local Brownfield lists								
US BROWNFIELDS	0.250		0	0	NR	NR	NR	0
Local Lists of Landfill / S Waste Disposal Sites	Solid							
DEBRIS REGION 9 ODI SWRCY HIST LF INDIAN ODI	0.250 0.250 0.250 0.250 0.250		0 0 0 0	0 0 0 0	NR NR NR NR NR	NR NR NR NR NR	NR NR NR NR NR	0 0 0 0 0
Local Lists of Hazardou Contaminated Sites	s waste /							
US CDL DEL SHWS CDL US HIST CDL	0.250 0.250 0.250 0.250		0 0 0 0	0 0 0 0	NR NR NR NR	NR NR NR NR	NR NR NR NR	0 0 0 0
Local Land Records								
LIENS 2 LIENS	0.250 0.250		0 0	0 0	NR NR	NR NR	NR NR	0 0
Records of Emergency	Release Repoi	rts						
HMIRS SPILLS	0.250 0.250		0 0	0 0	NR NR	NR NR	NR NR	0 0
Other Ascertainable Rec	cords							
RCRA NonGen / NLR DOT OPS DOD FUDS CONSENT ROD UMTRA	0.250 0.250 0.250 0.250 0.250 0.250 0.250 0.250		2 0 0 0 0 0 0	3 0 0 0 0 0 0	NR NR NR NR NR NR	NR NR NR NR NR NR	NR NR NR NR NR NR	5 0 0 0 0 0 0

MAP FINDINGS SUMMARY

	Search	Townst						Tatal
Database	Distance (Miles)	Target Property	< 1/8	1/8 - 1/4	1/4 - 1/2	1/2 - 1	> 1	Total Plotted
US MINES	0.250		0		NR	NR	NR	0
TRIS	0.250		0	0 0	NR	NR	NR	0
TSCA	0.250		0	0	NR	NR	NR	0
FTTS	0.250		0	1	NR	NR	NR	1
HIST FTTS	0.250		0	1	NR	NR	NR	1
SSTS	0.250		Ö	Ö	NR	NR	NR	0
ICIS	0.250		Ő	õ	NR	NR	NR	Ő
PADS	0.250		Õ	õ	NR	NR	NR	õ
MLTS	0.250		Õ	Õ	NR	NR	NR	Õ
RADINFO	0.250		Õ	Õ	NR	NR	NR	Õ
FINDS	0.250		4	10	NR	NR	NR	14
RAATS	0.250		0	0	NR	NR	NR	0
RMP	0.250		0	0	NR	NR	NR	0
UIC	0.250		0	0	NR	NR	NR	0
DRYCLEANERS	0.250		0	1	NR	NR	NR	1
NPDES	0.250		0	0	NR	NR	NR	0
AIRS	0.250		3	2	NR	NR	NR	5
BEA	0.250		5	2	NR	NR	NR	7
INDIAN RESERV	0.250		0	0	NR	NR	NR	0
SCRD DRYCLEANERS	0.250		0	0	NR	NR	NR	0
US AIRS	0.250		0	0	NR	NR	NR	0
PRP	0.250		0	0	NR	NR	NR	0
WDS	0.250		7	14	NR	NR	NR	21
EPA WATCH LIST	0.250		0	0	NR	NR	NR	0
US FIN ASSUR	0.250		0	0	NR	NR	NR	0
PCB TRANSFORMER	0.250		0	0	NR	NR	NR	0
2020 COR ACTION	0.250		0	0	NR	NR	NR	0
COAL ASH	0.250		0	0	NR	NR	NR	0
COAL ASH DOE	0.250		0	0	NR	NR	NR	0
COAL ASH EPA	0.250		0	0	NR	NR	NR	0
Financial Assurance	0.250		0	0	NR	NR	NR	0
EDR HIGH RISK HISTORICA	L RECORDS							
EDR Exclusive Records								
EDR MGP	0.250		0	0	NR	NR	NR	0
EDR US Hist Auto Stat	0.250		5	2	NR	NR	NR	7
EDR US Hist Cleaners	0.250		Ő	1	NR	NR	NR	1
			•	•				•

NOTES:

TP = Target Property

NR = Not Requested at this Search Distance

Sites may be listed in more than one database

Database(s)

EDR ID Number EPA ID Number

1 WSW < 1/8 0.015 mi. 79 ft.	502 S MAIN ST ANN ARBOR CITY, MI 4810	3	BEA	S106802581 N/A
Relative: Lower Actual: 833 ft.	BEA: Secondary Address: BEA Number: District: Date Received: Submitter Name: Petition Determination: Petition Disclosure: Category: Determination 20107A: Reviewer: Division Assigned:	1 No Hazardous Substance(s)		
2 NNW < 1/8 0.041 mi. 216 ft.	MAIN STREET GAS STATIC 428 SOUTH MAIN ANN ARBOR, MI 48107)N	LUST UST	U000266408 N/A
Relative: Lower	LUST: Facility ID:	00033752		
Actual: 837 ft.	Source: Owner Name: Owner Address: Owner City,St,Zip: Owner Contact: Owner Phone: Country: District: Site Name: Latitude: Longitude: Date of Collection: Method of Collection: Accuracy: Accuracy Value Unit: Horizontal Data: Point Line Area: Desc Category: Leak Number: Release Date: Substance Released: Release Status: Release Closed Date:	STATE OF MICHIGAN City of Ann Arbor PO Box 8647 100 N Fifth Ave Ann Arbor, MI 48107 Not reported (734) 794-6000 USA Jackson District Office Main Street Gas Station 42.27729 -83.74899 01/11/2001 Address Matching-House Number 100 FEET NAD83 POINT Plant Entrance (Freight) C-2113-91 10/18/1991 Unknown,Unknown Closed 09/21/1992		
	UST: Facility ID:	00033752		
	Facility Type: Owner Name: Owner Address: Owner City,St,Zip: Owner Country: Owner Contact:	CLOSED CITY OF ANN ARBOR PO BOX 8647 100 N FIFTH AVE ANN ARBOR, MI 48107 USA Not reported		

Database(s)

EDR ID Number **EPA ID Number**

MAIN STREET GAS STATION (Continued)

Owner Phone: Contact: Contact Phone: Date of Collection: Accuracy: Accuracy Value Unit: Horizontal Datum: Source: Point Line Area: Desc Category: Method of Collection: Latitude: Longitude:

Tank ID:

Capacity:

Product:

Install Date:

Remove Date:

Tank Status:

NAD83 STATE OF MICHIGAN POINT Plant Entrance (Freight) Address Matching-House Number 42.27729 -83.74899 1 **Removed from Ground** 5000 UNK Not reported 02/14/1992 Tank Release Detection: Not reported Pipe Realease Detection: Not reported Unknown Not reported

Asphalt Coated or Bare Steel

(734) 794-6000 DANIEL J. CULLEN

(734) 994-6696

01/11/2001

100

FEET

Piping Material: Piping Type: Construction Material: Impressed Device:

Tank ID: 2 **Removed from Ground** Tank Status: 1500 Capacity: Product: UNK Install Date: Not reported 02/14/1992 Remove Date: Tank Release Detection: Not reported Pipe Realease Detection: Not reported Piping Material: Unknown Piping Type: Not reported Construction Material: Asphalt Coated or Bare Steel Impressed Device: No

No

Tank ID:	3
Tank Status:	Removed from Ground
Capacity:	1500
Product:	UNKNOWN
Install Date:	Not reported
Remove Date:	02/14/1992
Tank Release Detection:	Not reported
Pipe Realease Detection	Not reported
Piping Material:	Unknown
Piping Type:	Not reported
Construction Material:	Unknown
Impressed Device:	No

4

Tank ID:

U000266408

Direction	Ļ			
Distance				EDR ID Number
Elevation	Site		Database(s)	EPA ID Number
		al (Continued)		U000266408
	MAIN STREET GAS STATION	, ,		0000200408
	Tank Status:	Removed from Ground		
	Capacity:	1500		
	Product:	UNKNOWN		
	Install Date:	Not reported		
	Remove Date:	02/14/1992		
	Tank Release Detection:	•		
	Pipe Realease Detection	•		
	Piping Material:	Unknown		
	Piping Type:	Not reported		
	Construction Material:	Unknown		
	Impressed Device:	No		
A3 SSW < 1/8	DUSTYS COLLISION INC 521 S MAIN ST		FINDS	1014731535 N/A
< 1/6 0.052 mi.	ANN ARBOR, MI 48104			
275 ft.	Site 1 of 6 in cluster A			
Relative: Lower	FINDS:			
Actual:	Registry ID:	110042280439		
824 ft.	Environmental Interest/In	formation System Info is a national information system that supports the Reso		
		rvation and Recovery Act (RCRA) program through the tracl		
		and activities related to facilities that generate, transport,		
		eat, store, or dispose of hazardous waste. RCRAInfo allows	RCRA	
		m staff to track the notification, permit, compliance, and		
		tive action activities required under RCRA.		
A4		EUD	US Hist Auto Stat	1015537940
SSW	521 S MAIN ST	EDR	So mar Auto otal	N/A
< 1/8	ANN ARBOR, MI 48104			
< 1/8 0.052 mi.	ANN ANDON, WIL TO IVT			
275 ft.	Site 2 of 6 in cluster A			

Relative: Lower Actual:	EDR Historical Auto Statio Name: Year: Address:	ons: STERLING AUTO BODY 1999 521 S MAIN ST
824 ft.	Name: Year: Address:	STERLING AUTO BODY 2000 521 S MAIN ST
	Name: Year: Address:	IDEAL AUTO BODY 2001 521 S MAIN ST
	Name: Year: Address:	STERLING AUTO BODY 2002 521 S MAIN ST
	Name: Year:	STERLING AUTO BODY 2003

Map ID

Database(s)

EDR ID Number EPA ID Number

(Continued)	
Address:	521 S MAIN ST
Name:	IDEAL COLLISION
Year:	2004
Address:	521 S MAIN ST
Name:	IDEAL COLLISION INC
Year:	2006
Address:	521 S MAIN ST
Name:	WHITNEYS COLLISION CTR
Year:	2010
Address:	521 S MAIN ST
Name:	WHITNEYS COLLISION CENTER
Year:	2011
Address:	521 S MAIN ST
Name:	WHITNEYS COLLISION CENTER
Year:	2012
Address:	521 S MAIN ST

A5 SSW < 1/8 0.052 mi.	DUSTYS COLLISION INC 521 S MAIN ST ANN ARBOR, MI 48104	RCRA-CESQG	1004722611 MID011099413
275 ft.	Site 3 of 6 in cluster A		
275 ff. Relative: Lower Actual: 824 ff.	Site 3 or 6 in cluster A RCRA-CESQG: Date form received by agence Facility name: Facility address: EPA ID: Contact: Contact address: Contact country: Contact telephone: Contact email: EPA Region: Land type: Classification: Description:	y: 12/31/2010 DUSTYS COLLISION INC 521 S MAIN ST ANN ARBOR, MI 48104 MID011099413 ALAN HUKKALA Not reported Not reported Not reported (734) 213-7727 Not reported 05 Other land type Conditionally Exempt Small Quantity Generator Handler: generates 100 kg or less of hazardous waste per calendar month, and accumulates 1000 kg or less of hazardous waste per calendar month, and accumulates 1000 kg or less of hazardous waste per calendar month, and accumulates 1000 kg or less of hazardous waste per calendar month, and accumulates at any time: 1 kg or less of acutely hazardous waste; or 100 kg or less of any residue or contaminated soil, waste or other debris resulting from the cleanup of a spill, into or on any land or water, of acutely hazardous waste; or generates 100 kg or less of any residue or contaminated soil, waste or other debris resulting from the cleanup of a spill, into or on any land or water, of acutely hazardous waste during any calendar month, and accumulates at any time: 1 kg or less of acutely hazardous waste; or 100 kg or less of any residue or contaminated soil, waste or other debris resulting from the cleanup of a spill, into or on any land or water, of acutely hazardous waste during any calendar month, and accumulates at any time: 1 kg or less of acutely hazardous waste; or 100 kg or less of any residue or contaminated soil, waste or other debris resulting from the cleanup of a spill, into or on any land or water, of acutely hazardous waste	

Database(s)

EDR ID Number EPA ID Number

DUSTYS COLLISION INC (Continued)

Owner/Operator Summary:		
Owner/operator name:	DUSTY WHITNEY	
Owner/operator address:	Not reported	
	Not reported	
Owner/operator country:	Not reported	
Owner/operator telephone:	Not reported	
Legal status:	Private	
Owner/Operator Type:	Owner	
Owner/Op start date:	07/13/2010	
Owner/Op end date:	Not reported	
Owner/Op end date.	Not reported	
Owner/operator name:	DUSTYS COLLISION INC	
Owner/operator address:	Not reported	
Owner/operator address.	Not reported	
Owner/operator country:	Not reported	
Owner/operator telephone:	Not reported	
Legal status:	Other	
Owner/Operator Type:	Operator	
Owner/Op start date:	07/13/2010	
Owner/Op end date:	Not reported	
Owner/operator name:	DUSTY WHITNEY	
Owner/operator address:	Not reported	
	Not reported	
Owner/operator country:	Not reported	
Owner/operator telephone:	Not reported	
Legal status:	Private	
Owner/Operator Type:	Operator	
Owner/Op start date:	07/13/2010	
Owner/Op end date:	Not reported	
Owner/operator name:	DUSTYS COLLISION INC	
Owner/operator address:	Not reported	
	Not reported	
Owner/operator country:	Not reported	
Owner/operator telephone:	Not reported	
Legal status:	Other	
Owner/Operator Type:	Owner	
Owner/Op start date:	07/13/2010	
Owner/Op end date:	Not reported	
Owner/Op end date.	Not reported	
Handler Activities Summary:		
U.S. importer of hazardous w		
Mixed waste (haz. and radioa		
Recycler of hazardous waste		
Transporter of hazardous was		
Treater, storer or disposer of		
Underground injection activity	r: No	
On-site burner exemption: No		
Furnace exemption:	No	
Used oil fuel burner: No		
Used oil processor:	No	
User oil refiner:	No	

Used oil fuel marketer to burner:

Used oil Specification marketer:

Used oil transfer facility:

No

No

No

1004722611

Database(s)

EDR ID Number EPA ID Number

Used oil transporter:	No	
Listoriaal Constatora		
Historical Generators:	.07/12/2010	
Date form received by agency		
Facility name:	DUSTYS COLLISION INC	
Classification:	Small Quantity Generator	
Date form received by agency		
Facility name:	DUSTYS COLLISION INC	
Classification:	Conditionally Exempt Small Quantity Generator	
Date form received by agency		
Facility name:	DUSTYS COLLISION INC	
Classification:	Small Quantity Generator	
Hazardous Waste Summary:		
Waste code:	D001	
Waste name:	IGNITABLE HAZARDOUS WASTES ARE THOSE WASTES WHICH HAVE A FLAS	SHPOI
	LESS THAN 140 DEGREES FAHRENHEIT AS DETERMINED BY A PENSKY-MAR	
	CLOSED CUP FLASH POINT TESTER. ANOTHER METHOD OF DETERMINING	
	FLASH POINT OF A WASTE IS TO REVIEW THE MATERIAL SAFETY DATA SHE	
	WHICH CAN BE OBTAINED FROM THE MANUFACTURER OR DISTRIBUTOR O	
	MATERIAL. LACQUER THINNER IS AN EXAMPLE OF A COMMONLY USED SO	
	WHICH WOULD BE CONSIDERED AS IGNITABLE HAZARDOUS WASTE.	
Facility Has Received Notices of	Violations:	
Regulation violated:	Not reported	
Area of violation:	Generators - General	
Date violation determined:	06/01/2011	
Date achieved compliance:	10/26/2011	
Violation lead agency:	State	
Enforcement action:	WRITTEN INFORMAL	
Enforcement action date:	08/16/2011	
Enf. disposition status:	Not reported	
Enf. disp. status date:	Not reported	
Enforcement lead agency:	State	
Proposed penalty amount:	Not reported	
Final penalty amount:	Not reported	
Paid penalty amount:	Not reported	
Regulation violated:	Not reported	
Area of violation:	State Statute or Regulation	
Date violation determined:	06/01/2011	
Date achieved compliance:	10/26/2011	
Violation lead agency:	State	
Enforcement action:	WRITTEN INFORMAL	
Enforcement action date:	06/20/2011	
Enf. disposition status:	Not reported	
Enf. disp. status date:	Not reported	
Enforcement lead agency:	State	
Proposed penalty amount:	Not reported	
Final penalty amount:	Not reported	
Paid penalty amount:	Not reported	
Regulation violated:	Not reported	
Area of violation:	Generators - Pre-transport	

Map ID Direction Distance Elevation Site

MAP FINDINGS

Database(s)

EDR ID Number EPA ID Number

DUSTYS COLLISION INC (Continued)

	ucu)
Date violation determined: Date achieved compliance: Violation lead agency: Enforcement action: Enforcement action date: Enf. disposition status: Enf. disp. status date: Enforcement lead agency: Proposed penalty amount: Final penalty amount: Paid penalty amount:	06/01/2011 08/16/2011 State WRITTEN INFORMAL 06/20/2011 Not reported Not reported State Not reported Not reported Not reported Not reported
Regulation violated: Area of violation: Date violation determined: Date achieved compliance: Violation lead agency: Enforcement action: Enforcement action date: Enf. disposition status: Enf. disp. status date: Enforcement lead agency: Proposed penalty amount: Final penalty amount: Paid penalty amount:	Not reported Used Oil - Generators 06/01/2011 08/16/2011 State WRITTEN INFORMAL 06/20/2011 Not reported Not reported State Not reported Not reported Not reported Not reported Not reported
Regulation violated: Area of violation: Date violation determined: Date achieved compliance: Violation lead agency: Enforcement action: Enforcement action date: Enf. disposition status: Enf. disp. status date: Enforcement lead agency: Proposed penalty amount: Final penalty amount: Paid penalty amount:	Not reported LDR - General 06/01/2011 10/26/2011 State WRITTEN INFORMAL 08/16/2011 Not reported Not reported State Not reported Not reported Not reported Not reported Not reported
Regulation violated: Area of violation: Date violation determined: Date achieved compliance: Violation lead agency: Enforcement action: Enforcement action date: Enf. disposition status: Enf. disp. status date: Enforcement lead agency: Proposed penalty amount: Final penalty amount: Paid penalty amount:	Not reported Generators - General 06/01/2011 10/26/2011 State WRITTEN INFORMAL 06/20/2011 Not reported Not reported State Not reported Not reported Not reported Not reported Not reported Not reported
Regulation violated: Area of violation: Date violation determined:	Not reported State Statute or Regulation 06/01/2011

1004722611

Map ID Direction Distance Elevation Site

MAP FINDINGS

Database(s)

EDR ID Number EPA ID Number

DUSTYS COLLISION INC (Continued)

	uouj
Date achieved compliance: Violation lead agency: Enforcement action: Enforcement action date: Enf. disposition status: Enf. disp. status date: Enforcement lead agency: Proposed penalty amount: Final penalty amount: Paid penalty amount:	08/16/2011 State WRITTEN INFORMAL 06/20/2011 Not reported Not reported State Not reported Not reported Not reported Not reported
Regulation violated: Area of violation: Date violation determined: Date achieved compliance: Violation lead agency: Enforcement action: Enforcement action date: Enf. disposition status: Enf. disp. status date: Enforcement lead agency: Proposed penalty amount: Final penalty amount: Paid penalty amount:	Not reported State Statute or Regulation 06/01/2011 10/26/2011 State WRITTEN INFORMAL 08/16/2011 Not reported Not reported State Not reported Not reported Not reported Not reported Not reported Not reported
Regulation violated: Area of violation: Date violation determined: Date achieved compliance: Violation lead agency: Enforcement action: Enforcement action date: Enf. disposition status: Enf. disp. status date: Enforcement lead agency: Proposed penalty amount: Final penalty amount: Paid penalty amount:	Not reported Generators - Records/Reporting 06/01/2011 08/16/2011 State WRITTEN INFORMAL 06/20/2011 Not reported Not reported State Not reported Not reported Not reported Not reported Not reported Not reported
Regulation violated: Area of violation: Date violation determined: Date achieved compliance: Violation lead agency: Enforcement action: Enforcement action date: Enf. disposition status: Enf. disp. status date: Enf. disp. status date: Enforcement lead agency: Proposed penalty amount: Final penalty amount: Paid penalty amount:	Not reported LDR - General 06/01/2011 10/26/2011 State WRITTEN INFORMAL 06/20/2011 Not reported Not reported State Not reported Not reported Not reported Not reported Not reported
Evaluation Action Summary: Evaluation date: Evaluation: Area of violation:	06/01/2011 COMPLIANCE EVALUATION INSPECTION ON-SITE Used Oil - Generators

1004722611

Database(s)

EDR ID Number EPA ID Number

1004722611

DUSTYS COLLISION INC (Continued)

AUTOMOTIVE BODY AND PAINT

A6

Date achieved compliance: 08/16/2011 Evaluation lead agency: State Evaluation date: 06/01/2011 Evaluation: COMPLIANCE EVALUATION INSPECTION ON-SITE Area of violation: Generators - Pre-transport Date achieved compliance: 08/16/2011 Evaluation lead agency: State Evaluation date: 06/01/2011 COMPLIANCE EVALUATION INSPECTION ON-SITE Evaluation: Area of violation: Generators - Records/Reporting Date achieved compliance: 08/16/2011 Evaluation lead agency: State Evaluation date: 06/01/2011 COMPLIANCE EVALUATION INSPECTION ON-SITE Evaluation: LDR - General Area of violation: Date achieved compliance: 10/26/2011 Evaluation lead agency: State Evaluation date: 06/01/2011 Evaluation: COMPLIANCE EVALUATION INSPECTION ON-SITE Area of violation: State Statute or Regulation Date achieved compliance: 10/26/2011 Evaluation lead agency: State Evaluation date: 06/01/2011 COMPLIANCE EVALUATION INSPECTION ON-SITE Evaluation: Area of violation: **Generators - General** Date achieved compliance: 10/26/2011 Evaluation lead agency: State Evaluation date: 06/01/2011 COMPLIANCE EVALUATION INSPECTION ON-SITE Evaluation: Area of violation: State Statute or Regulation 08/16/2011 Date achieved compliance: Evaluation lead agency: State

AIRS S110530878

WDS N/A

SSW < 1/8 0.052 mi. 275 ft.	521 S MAIN ST ANN ARBOR, MI 48103 Site 4 of 6 in cluster A		
Relative: Lower Actual: 824 ft.	AIRS: EI Year: State Registration Number: Naics Code: Contact Name: Contact Phone: Contact Address: Contact Address 2: Contact Address 2: Contact City,St,Zip: Permit Number: Date Received: State Registration Number: Country: Application Reason:	2012 N2770 Not reported MR. TERRY GUTHRIE Not reported IDEAL AUTO BODY INC. 504 S. MAIN ST. ANN ARBOR, MI 48103 1317-90 1990-12-28 00:00:00 N2770 Not reported PAINT SPRAY BOOTH	

TC3598391.1s Page 15

Database(s)

EDR ID Number EPA ID Number

AUTOMOTIVE BODY AND PAINT (Continued)

Record Type:		Not reported	
State County FIPS: Facility Category: SIC Primary:		Not reported	
		Not reported	
		Not reported	
Tribal Code:		Not reported	
Supplemental Location Tex	d:	Not reported	
Dun & Brad Street Number		Not reported	
Business Name:		Not reported	
Principal Product:		Not reported	
Principal Product Descripti		Not reported	
UTM Zone (Geo Coordinat	es Universal T	ransverse Mercator System):	Not reported
UTM Horizontal Coord:		Not reported	
UTM Vertical Coord:		Not reported	
Mailing Name:		Not reported	
Mailing Contact Person:		Not reported	
Mailing Street:		Not reported	
Mailing City:		Not reported	
Mailing State:		Not reported	
Mailing Zip:		Not reported	
Mailing Zip 4 Extension:		Not reported	
Compliance Person:		Not reported	
Compliance Area Code:		Not reported	
Compliance Phone Numbe	r:	Not reported	
Emission Inventory Contac	t Person:	Not reported	
El Contact Area Code:		Not reported	
EI Contact Phone Number		Not reported	
Permit Contact Person:		Not reported	
Permit Contact Person Are	a Code:	Not reported	
Permit Contact Person Pho	one Number:	Not reported	
Federal Employer Id Numb	er:	Not reported	
# Of Employees:		Not reported	
Reporting Year:		Not reported	
Date Record Was Created		Not reported	
WDS:			
Site Id:	MID01109	99413	
WMD Id:	394457	0410	
Site Specific Name:		S MAIN COLLISION	
Mailing Address:	521 S MA		
Mailing City/State/Zip:	48104		
Mailing County:	WASHTEI	NAW	

A7
CC/W

A7 SSW < 1/8 0.070 mi.	A AND L PARTS INC 529 S MAIN ST ANN ARBOR, MI 48104
369 ft.	Site 5 of 6 in cluster A
Relative: Lower	WDS: Site Id: WMD Id:

itelative.		
Lower	Site Id:	MID016708299
	WMD Id:	394495
Actual:	Site Specific Name:	A AND L PARTS INC
821 ft.	Mailing Address:	529 S MAIN ST
	Mailing City/State/Zip:	48104
	Mailing County:	WASHTENAW

WDS S111933988 N/A

S110530878

Database(s)

EDR ID Number EPA ID Number

A8 SSW	A AND L PARTS INC 529 S MAIN ST	RCRA NonGen / NLR FINDS	1000309441 MID016708299
< 1/8	ANN ARBOR, MI 48104		1112010100200
0.070 mi. 369 ft.	Site 6 of 6 in cluster A		
Relative:	RCRA NonGen / NLR:		
Lower	Date form received by agency		
Actual	Facility name:	A AND L PARTS INC	
Actual: 821 ft.	Facility address:	529 S MAIN ST	
	EPA ID:	ANN ARBOR, MI 48104 MID016708299	
	Contact:	ROBERT WINKLE	
	Contact address:	529 S MAIN ST	
		ANN ARBOR, MI 48104	
	Contact country:	US	
	Contact telephone:	(313) 665-4411	
	Contact email: EPA Region:	Not reported 05	
	Classification:	Non-Generator	
	Description:	Handler: Non-Generators do not presently generate hazardous waste	
	·	. ,,,	
	Owner/Operator Summary:		
	Owner/operator name:	NO ACTIVE O/OP AS NOT GENERATING WASTE	
	Owner/operator address:	Not reported	
	Ourper/energies	Not reported	
	Owner/operator country: Owner/operator telephone:	Not reported Not reported	
	Legal status:	Private	
	Owner/Operator Type:	Owner	
	Owner/Op start date:	01/01/2002	
	Owner/Op end date:	Not reported	
	Owner/operator name:	NO ACTIVE O/OP AS NOT GENERATING WASTE	
	Owner/operator address:	Not reported	
		Not reported	
	Owner/operator country:	Not reported	
	Owner/operator telephone:	Not reported	
	Legal status: Owner/Operator Type:	Private Operator	
	Owner/Op start date:	01/01/2002	
	Owner/Op end date:	Not reported	
	Handler Activities Summary:		
	U.S. importer of hazardous wa		
	Mixed waste (haz. and radioa Recycler of hazardous waste:		
	Transporter of hazardous waste.		
	Treater, storer or disposer of		
	Underground injection activity		
	On-site burner exemption:	No	
	Furnace exemption:	No	
	Used oil fuel burner:	No	
	Used oil processor:	No	
	User oil refiner: Used oil fuel marketer to burn	No er: No	
	Used oil Specification markete		
	Used oil transfer facility:	No	
	-		

Database(s)

EDR ID Number EPA ID Number

AND L PARTS INC (Contin		
Used oil transporter:	No	
Historical Generators:		
Date form received by ag	ency: 05/12/1987	
Facility name:	A AND L PARTS INC	
Classification:	Small Quantity Generator	
Hazardous Waste Summary		
Waste code:	D001	
Waste name:	IGNITABLE HAZARDOUS WASTES ARE THOSE N LESS THAN 140 DEGREES FAHRENHEIT AS DE CLOSED CUP FLASH POINT TESTER. ANOTHEF FLASH POINT OF A WASTE IS TO REVIEW THE I WHICH CAN BE OBTAINED FROM THE MANUFA MATERIAL. LACQUER THINNER IS AN EXAMPLE WHICH WOULD BE CONSIDERED AS IGNITABLE	TERMINED BY A PENSKY-MARTENS R METHOD OF DETERMINING THE MATERIAL SAFETY DATA SHEET, CTURER OR DISTRIBUTOR OF THE E OF A COMMONLY USED SOLVENT
Violation Status:	No violations found	
FINDS:		
Registry ID:	110003586094	
Conser events and tre program	ormation System nfo is a national information system that supports the Res vation and Recovery Act (RCRA) program through the tra and activities related to facilities that generate, transport, at, store, or dispose of hazardous waste. RCRAInfo allow n staff to track the notification, permit, compliance, and ve action activities required under RCRA.	acking of

B9 West < 1/8 0.078 mi. 410 ft.	507-511 S. ASHLEY ANN ARBOR CITY, MI 48103 Site 1 of 6 in cluster B	
Relative: Lower Actual: 820 ft.	BEA: Secondary Address: BEA Number: District: Date Received: Submitter Name: Petition Determination: Petition Disclosure: Category: Determination 20107A: Reviewer: Division Assigned:	Not reported 1186 Jackson 07/30/2012 AQRE529, LLC No Request 0 Not reported No Request hisket RD

BEA S112087712 N/A

Database(s)

EDR ID Number EPA ID Number

B10 West < 1/8 0.078 mi.	507 S ASHLEY ST ANN ARBOR, MI 48103		EDR US Hist Auto Stat	1015528883 N/A
410 ft.	Site 2 of 6 in cluster B			
Relative:	EDR Historical Auto Stati	ons:		
Lower	Name:	CARTERS AUTO SERVICE INCORPORATED		
Actual:	Year:			
820 ft.	Address:	507 S ASHLEY ST		
	Name:	CARTERS AUTO SERVICE INCORPORATED		
	Year:	2000		
	Address:	507 S ASHLEY ST		
	Name:	CARTERS AUTO SERVICE INC		
	Year:	2001		
	Address:	507 S ASHLEY ST		
	Maria			
	Name: Year:	TC AUTO SERVICE LLC 2004		
	Address:	507 S ASHLEY ST		
	Name:	TC AUTO SERVICE LLC		
	Year: Address:	2005 507 S A SUN EX ST		
	Address.	507 S ASHLEY ST		
	Name:	TC AUTO SERVICE LLC		
	Year:	2009		
	Address:	507 S ASHLEY ST		
B11 WSW < 1/8	ASHLEY AUTO SERVICE I 509 S ASHLEY ST ANN ARBOR, MI 48103	LC	RCRA NonGen / NLR FINDS	1000282878 MID016708968
0.078 mi. 413 ft.	Site 3 of 6 in cluster B			
Relative:	RCRA NonGen / NLR: Date form received by	2222210/10/2012		
Lower	Facility name:	ASHLEY AUTO SERVICE LLC		
Actual:	Facility address:	509 S ASHLEY ST		
819 ft.		ANN ARBOR, MI 48103		
	EPA ID:	MID016708968		
	Contact: Contact address:	RICK LYONS Not reported		
	contact address.	Not reported		
	Contact country:	Not reported		
	Contact telephone:	(734) 878-1474		
	Contact email: EPA Region:	Not reported 05		
	Classification:	Non-Generator		
	Description:	Handler: Non-Generators do not presently gen	erate hazardous waste	
	Owner/Operator Summar	V:		
	Owner/Operator Summar Owner/operator name		ASTE	
		NO ACTIVE O/OP AS NOT GENERATING W/ ss: Not reported	ASTE	
	Owner/operator name Owner/operator addre	NO ACTIVE O/OP AS NOT GENERATING W/ ss: Not reported Not reported	ASTE	
	Owner/operator name	NO ACTIVE O/OP AS NOT GENERATING W/ ss: Not reported Not reported y: Not reported	ASTE	

Database(s)

EDR ID Number EPA ID Number

ASHLEY AUTO SERVICE LLC (Continued)

ASITELT ACTO SERVICE LEC (C	(ontinueu)	1000202070
Legal status:	Private	
Owner/Operator Type:	Owner	
Owner/Op start date:	07/21/2012	
Owner/Op end date:	Not reported	
e mien op end date.		
Owner/operator name:	NO ACTIVE O/OP AS NOT GENERATING WASTE	
Owner/operator address:	Not reported	
Owner/operator address.	Not reported	
Owner/operator country:	Not reported	
	•	
Owner/operator telephone:	Not reported	
Legal status:	Private	
Owner/Operator Type:	Operator	
Owner/Op start date:	07/21/2012	
Owner/Op end date:	Not reported	
Handler Activities Summary:		
U.S. importer of hazardous w	aste: No	
Mixed waste (haz. and radioa		
Recycler of hazardous waste		
Transporter of hazardous was		
Treater, storer or disposer of		
Underground injection activity		
On-site burner exemption:	No	
Furnace exemption:	No	
Used oil fuel burner:	No	
Used oil processor:	No	
User oil refiner:	No	
Used oil fuel marketer to burr		
Used oil Specification market		
Used oil transfer facility:	No	
Used oil transporter:	No	
Historical Generators:		
Date form received by agence	y:06/05/2012	
Facility name:	ASHLEY AUTO SERVICE LLC	
Classification:	Not a generator, verified	
	5	
Date form received by agenc	v:07/12/2011	
Facility name:	ASHLEY AUTO SERVICE LLC	
Classification:	Not a generator, verified	
Date form received by agenc	v: 04/11/2009	
Facility name:	ASHLEY AUTO SERVICE LLC	
Classification:	Not a generator, verified	
Classification.	Not a generator, vernica	
Date form received by agenc	v: 08/19/2002	
Facility name:	ASHLEY AUTO SERVICE LLC	
Classification:	Not a generator, verified	
Classification.	Not a generator, vermed	
Date form received by agenc	(* 05/12/1097	
Facility name:	ASHLEY AUTO SERVICE LLC	
Classification:		
Classification.	Small Quantity Generator	
Hazardous Waste Summary:		
Waste code:	D001	
Waste name:	IGNITABLE HAZARDOUS WASTES ARE THOSE WASTES WHICH HAV	E A FLASHPOINT OF

Map ID Direction	MAP FINDINGS		
Distance			EDR ID Number
Elevation Site		Database(s)	EPA ID Number

ASHLEY AUTO SERVICE LLC (Continued)

LESS THAN 140 DEGREES FAHRENHEIT AS DETERMINED BY A PENSKY-MARTENS CLOSED CUP FLASH POINT TESTER. ANOTHER METHOD OF DETERMINING THE FLASH POINT OF A WASTE IS TO REVIEW THE MATERIAL SAFETY DATA SHEET, WHICH CAN BE OBTAINED FROM THE MANUFACTURER OR DISTRIBUTOR OF THE MATERIAL. LACQUER THINNER IS AN EXAMPLE OF A COMMONLY USED SOLVENT WHICH WOULD BE CONSIDERED AS IGNITABLE HAZARDOUS WASTE.

Violation Status:

FINDS:

Registry ID: 110001844443

Environmental Interest/Information System

RCRAInfo is a national information system that supports the Resource Conservation and Recovery Act (RCRA) program through the tracking of events and activities related to facilities that generate, transport, and treat, store, or dispose of hazardous waste. RCRAInfo allows RCRA program staff to track the notification, permit, compliance, and corrective action activities required under RCRA.

No violations found

ed	
	ted

1000282878

Database(s)

EDR ID Number EPA ID Number

ASHLEY AUTO SERVICE (Continued)

Mailing City:	Not reported
Mailing State:	Not reported
Mailing Zip:	Not reported
Mailing Zip 4 Extension:	Not reported
Compliance Person:	Not reported
Compliance Area Code:	Not reported
Compliance Phone Number:	Not reported
Emission Inventory Contact Person:	Not reported
El Contact Area Code:	Not reported
EI Contact Phone Number:	Not reported
Permit Contact Person:	Not reported
Permit Contact Person Area Code:	Not reported
Permit Contact Person Phone Number:	Not reported
Federal Employer Id Number:	Not reported
# Of Employees:	Not reported
Reporting Year:	Not reported
Date Record Was Created:	Not reported

WDS:

B13

B13 WSW < 1/8 0.078 mi.	509 S ASHLEY ST ANN ARBOR, MI 48103	
413 ft.	Site 5 of 6 in cluster B	
Relative: Lower	EDR Historical Auto Static Name: Year:	ns: TC AUTO SERVICE 2001
Actual: 819 ft.	Address:	509 S ASHLEY ST
	Name: Year: Address:	TC AUTO SERVICE 2002 509 S ASHLEY ST
	Name: Year: Address:	TC AUTO SERVICE 2003 509 S ASHLEY ST
	Name: Year: Address:	T C AUTO SERVICE 2005 509 S ASHLEY ST
	Name: Year: Address:	CARTERS AUTO SERVICE INC 2006 509 S ASHLEY ST
	Name: Year: Address:	ASHLEY AUTO SERVICE 2007 509 S ASHLEY ST

S107700925

EDR US Hist Auto Stat	1015529849
	N/A

14

CITY OF ANN ARBOR

Accuracy:

MAP FINDINGS

Database(s)

EDR ID Number **EPA ID Number**

(Continued)	
Name:	ASHLEY AUTO SERVICE
Year:	2008
Address:	509 S ASHLEY ST
Name:	CARTERS AUTO SERVICE INC
Year:	2009
Address:	509 S ASHLEY ST
Name:	T C AUTO SVC LLC
Year:	2010
Address:	509 S ASHLEY ST
Name:	TC AUTO SERVICE LLC
Year:	2011
Address:	509 S ASHLEY ST
Name:	TC AUTO SERVICE LLC
Year:	2012
Address:	509 S ASHLEY ST

North 410 S MAIN ST ANN ARBOR, MI 48107 < 1/8 0.082 mi. 434 ft. WDS: **Relative:** Higher Site Id: MIG000029068 WMD Id: 448370 Actual: Site Specific Name: CITY OF ANN ARBOR 838 ft. Mailing Address: 410 S MAIN ST Mailing City/State/Zip: 48107 Mailing County: WASHTENAW LUST B15 A & L PARTS INC wsw **521 S ASHLEY** UST ANN ARBOR, MI 48104 BEA < 1/8 0.084 mi. 443 ft. Site 6 of 6 in cluster B LUST: **Relative:** Facility ID: 00015177 Lower Source: STATE OF MICHIGAN Actual: Owner Name: A & L Parts Inc 819 ft. Owner Address: 529 S Main St Ann Arbor, MI 48104-2920 Owner City,St,Zip: Owner Contact: Not reported Owner Phone: (734) 665-4411 Country: USA District: Jackson District Office Site Name: A&I Parts 42.27567 Latitude: Lonaitude: -83.74987 Date of Collection: 01/11/2001 Method of Collection: Address Matching-House Number

100

WDS S111963424 N/A

U000714612 N/A

Database(s)

EDR ID Number EPA ID Number

A & L PARTS INC (Continued)

Piping Material: Piping Type:

Construction Material:

	nacaj
Accuracy Value Unit:	FEET
Horizontal Data:	NAD83
Point Line Area:	POINT
	-
Desc Category:	Plant Entrance (Freight)
	0.000
Leak Number:	C-0564-92
Release Date:	04/08/1992
Substance Released	: Not reported
Release Status:	Closed
Release Closed Date	e: 11/12/1992
1107	
UST:	
Facility ID:	00015177
Facility Type:	CLOSED
Owner Name:	A & L PARTS INC
Owner Address:	529 S MAIN ST
Owner City,St,Zip:	ANN ARBOR, MI 48104-2920
Owner Country:	USA
Owner Contact:	Not reported
Owner Phone:	(734) 665-4411
Contact:	ROBERT WINKLE
Contact Phone:	(734) 665-4411
Date of Collection:	01/11/2001
Accuracy:	
Accuracy Value Unit:	
Horizontal Datum:	NAD83
Source:	STATE OF MICHIGAN
Point Line Area:	POINT
Desc Category:	Plant Entrance (Freight)
Method of Collection:	Address Matching-House Number
Latitude:	42.27567
Longitude:	-83.74987
Tank ID:	1
Tank Status:	Removed from Ground
Capacity:	6000
Product:	Gasoline
Install Date:	04/07/1976
Remove Date:	04/08/1992
Tank Release Detect	
Pipe Realease Detec	•
Piping Material:	Galvanized Steel
Piping Type:	Not reported
Construction Materia	
Impressed Device:	No
Tank ID:	2
	∠ Removed from Ground
Tank Status:	
Capacity:	6000
Product:	Gasoline
Install Date:	04/07/1976
Remove Date:	04/08/1992
Tank Release Detect	ion: Not reported
Pipe Realease Detec	tion: Not reported
Piping Material:	Galvanized Steel
Dining Type:	Not reported

Not reported

Asphalt Coated or Bare Steel, Cathodically Protected Steel

U000714612

Database(s)

EDR ID Number EPA ID Number

U000714612

Impressed Device: No

BEA:

AL
Not reported
577
Jackson
09/29/2004
Morningside Ann Arbor LLC
Affirmed
1
No Hazardous Substance(s)
No Request
katkov
Environmental Response Division

16

474 ft.

Relative: Lower	BEA: Secondary Address: BEA Number:	Not reported 1020
Actual: 833 ft.	District: Date Received: Submitter Name: Petition Determination: Petition Disclosure: Category: Determination 20107A: Reviewer: Division Assigned:	Jackson 03/17/2010 Prestige Properties Ann Arbor LLC Affirmed 1 No Hazardous Substance(s) No Request katkov RRD

BEA S110300723

N/A

C17 North < 1/8 0.111 mi. 586 ft.	EMRE FUEL INC 402 S MAIN ST ANN ARBOR, MI 48104 Site 1 of 2 in cluster C	RCRA-C	ESQG FINDS LUST UST WDS	1000466046 MID985607720
Relative:	RCRA-CESQG:	4.0/04/0004		
Lower	Date form received by agen	•		
	Facility name:	EMRE FUEL INC		
Actual:	Facility address:	402 S MAIN ST		
837 ft.		ANN ARBOR, MI 48104		
	EPA ID:	MID985607720		
	Contact:	NABIL HASSAN		
	Contact address:	402 S MAIN ST		
		ANN ARBOR, MI 48104		
	Contact country:	US		
	Contact telephone:	(313) 761-1170		
	Contact email:	Not reported		
	EPA Region:	05		
	Classification:	Conditionally Exempt Small Quantity Generator		
	Description:	Handler: generates 100 kg or less of hazardous waste per calenda	ar	
		month, and accumulates 1000 kg or less of hazardous waste at an		

Database(s)

EDR ID Number EPA ID Number

EMRE FUEL INC (Continued)

Owner/Operator Summary:

1000466046

or generates 1 kg or less of acutely hazardous waste per calendar month, and accumulates at any time: 1 kg or less of acutely hazardous waste; or 100 kg or less of any residue or contaminated soil, waste or other debris resulting from the cleanup of a spill, into or on any land or water, of acutely hazardous waste; or generates 100 kg or less of any residue or contaminated soil, waste or other debris resulting from the cleanup of a spill, into or on any land or water, of acutely hazardous waste during any calendar month, and accumulates at any time: 1 kg or less of acutely hazardous waste; or 100 kg or less of any residue or contaminated soil, waste or other debris resulting from the cleanup of a spill, into or on any land or water, of acutely hazardous waste

Owner/Operator Summary:	
Owner/operator name:	AMOCO OIL CO
Owner/operator address:	Not reported
	Not reported
Owner/operator country:	Not reported
Owner/operator telephone:	Not reported
Legal status:	Private
Owner/Operator Type:	Operator
Owner/Op start date:	06/07/2001
Owner/Op end date:	Not reported
Owner/operator name:	AMOCO OIL CO
Owner/operator address:	Not reported
	Not reported
Owner/operator country:	Not reported
Owner/operator telephone:	Not reported
Legal status:	Private
Owner/Operator Type:	Owner
Owner/Op start date:	06/07/2001
Owner/Op end date:	Not reported
Handler Activities Summary:	
U.S. importer of hazardous w	aste: No
Mixed waste (haz. and radioa	
Recycler of hazardous waste	
Transporter of hazardous was	
Treater, storer or disposer of	HW: No
Underground injection activity	r: No
On-site burner exemption:	No
Furnace exemption:	No
Used oil fuel burner:	No
Used oil processor:	No
User oil refiner:	No
Used oil fuel marketer to burr	
Used oil Specification market	er: No
Used oil transfer facility:	No
Used oil transporter:	No

Historical Generators:

Date form received by ager	ncy:08/08/2001
Facility name:	EMRE FUEL INC
Classification:	Small Quantity Generator

Database(s)

EDR ID Number EPA ID Number

IRE FUEL INC (Continued	d) 1000466046
Date form received by a	gency: 03/05/1991
Facility name:	EMRE FUEL INC
Classification:	Small Quantity Generator
Date form received by a	gency:01/01/1980
Facility name:	EMRE FUEL INC
Classification:	Not a generator, verified
Llazardava Maata Summar	
Hazardous Waste Summar Waste code:	•
Waste name:	IGNITABLE HAZARDOUS WASTES ARE THOSE WASTES WHICH HAVE A FLASHPOINT LESS THAN 140 DEGREES FAHRENHEIT AS DETERMINED BY A PENSKY-MARTENS CLOSED CUP FLASH POINT TESTER. ANOTHER METHOD OF DETERMINING THE FLASH POINT OF A WASTE IS TO REVIEW THE MATERIAL SAFETY DATA SHEET, WHICH CAN BE OBTAINED FROM THE MANUFACTURER OR DISTRIBUTOR OF THE MATERIAL. LACQUER THINNER IS AN EXAMPLE OF A COMMONLY USED SOLVENT WHICH WOULD BE CONSIDERED AS IGNITABLE HAZARDOUS WASTE.
Violation Status:	No violations found
FINDS:	
Registry ID:	110003653877
Environmental Interest/Ir	nformation System
Conse	Anfo is a national information system that supports the Resource ervation and Recovery Act (RCRA) program through the tracking of
RCRA Conse events and tri progra	Alnfo is a national information system that supports the Resource
RCRA Conse events and tr progra correc	Alnfo is a national information system that supports the Resource ervation and Recovery Act (RCRA) program through the tracking of s and activities related to facilities that generate, transport, eat, store, or dispose of hazardous waste. RCRAInfo allows RCRA am staff to track the notification, permit, compliance, and
RCRA Conse events and tr progra correc	Alnfo is a national information system that supports the Resource ervation and Recovery Act (RCRA) program through the tracking of s and activities related to facilities that generate, transport, eat, store, or dispose of hazardous waste. RCRAInfo allows RCRA am staff to track the notification, permit, compliance, and trive action activities required under RCRA.
RCRA Conse events and tr progra correc LUST: Facility ID:	Alnfo is a national information system that supports the Resource ervation and Recovery Act (RCRA) program through the tracking of s and activities related to facilities that generate, transport, eat, store, or dispose of hazardous waste. RCRAInfo allows RCRA am staff to track the notification, permit, compliance, and ctive action activities required under RCRA. 00005811
RCRA Conse events and tr progra correc LUST: Facility ID: Source:	Alnfo is a national information system that supports the Resource ervation and Recovery Act (RCRA) program through the tracking of s and activities related to facilities that generate, transport, eat, store, or dispose of hazardous waste. RCRAInfo allows RCRA am staff to track the notification, permit, compliance, and ctive action activities required under RCRA. 00005811 STATE OF MICHIGAN
RCRA Conse events and tr progra correc LUST: Facility ID: Source: Owner Name:	Alnfo is a national information system that supports the Resource ervation and Recovery Act (RCRA) program through the tracking of s and activities related to facilities that generate, transport, eat, store, or dispose of hazardous waste. RCRAInfo allows RCRA am staff to track the notification, permit, compliance, and ctive action activities required under RCRA. 00005811 STATE OF MICHIGAN Emre Fuel Inc
RCRA Conse events and tr progra correc LUST: Facility ID: Source: Owner Name: Owner Address:	Alnfo is a national information system that supports the Resource ervation and Recovery Act (RCRA) program through the tracking of s and activities related to facilities that generate, transport, eat, store, or dispose of hazardous waste. RCRAInfo allows RCRA am staff to track the notification, permit, compliance, and ctive action activities required under RCRA. 00005811 STATE OF MICHIGAN Emre Fuel Inc 402 S Main St
RCRA Conse events and tr progra correc LUST: Facility ID: Source: Owner Name: Owner Address: Owner City,St,Zip:	Alnfo is a national information system that supports the Resource ervation and Recovery Act (RCRA) program through the tracking of s and activities related to facilities that generate, transport, eat, store, or dispose of hazardous waste. RCRAInfo allows RCRA am staff to track the notification, permit, compliance, and ctive action activities required under RCRA. 00005811 STATE OF MICHIGAN Emre Fuel Inc 402 S Main St Ann Arbor, MI 48104
RCRA Conse events and tru progra correc LUST: Facility ID: Source: Owner Name: Owner Name: Owner Address: Owner City,St,Zip: Owner Contact:	Alnfo is a national information system that supports the Resource ervation and Recovery Act (RCRA) program through the tracking of s and activities related to facilities that generate, transport, eat, store, or dispose of hazardous waste. RCRAInfo allows RCRA am staff to track the notification, permit, compliance, and ctive action activities required under RCRA. 00005811 STATE OF MICHIGAN Emre Fuel Inc 402 S Main St Ann Arbor, MI 48104 Not reported
RCRA Conse events and tr progra correct LUST: Facility ID: Source: Owner Name: Owner Name: Owner Address: Owner City,St,Zip: Owner Contact: Owner Phone:	Alnfo is a national information system that supports the Resource ervation and Recovery Act (RCRA) program through the tracking of s and activities related to facilities that generate, transport, eat, store, or dispose of hazardous waste. RCRAInfo allows RCRA am staff to track the notification, permit, compliance, and ctive action activities required under RCRA. 00005811 STATE OF MICHIGAN Emre Fuel Inc 402 S Main St Ann Arbor, MI 48104 Not reported (734) 766-1170
RCRA Conse events and tru progra correct LUST: Facility ID: Source: Owner Name: Owner Name: Owner Address: Owner Cottact: Owner Contact: Owner Phone: Country:	Allifo is a national information system that supports the Resource ervation and Recovery Act (RCRA) program through the tracking of s and activities related to facilities that generate, transport, eat, store, or dispose of hazardous waste. RCRAInfo allows RCRA am staff to track the notification, permit, compliance, and ctive action activities required under RCRA. 00005811 STATE OF MICHIGAN Emre Fuel Inc 402 S Main St Ann Arbor, MI 48104 Not reported (734) 766-1170 USA
RCRA Conse events and tri progra correc UUST: Facility ID: Source: Owner Name: Owner Name: Owner Address: Owner Cottact: Owner Contact: Owner Phone: Country: District:	Alnfo is a national information system that supports the Resource ervation and Recovery Act (RCRA) program through the tracking of s and activities related to facilities that generate, transport, eat, store, or dispose of hazardous waste. RCRAInfo allows RCRA am staff to track the notification, permit, compliance, and ctive action activities required under RCRA. 00005811 STATE OF MICHIGAN Emre Fuel Inc 402 S Main St Ann Arbor, MI 48104 Not reported (734) 766-1170 USA Jackson District Office
RCRA Conse events and tri progra correct LUST: Facility ID: Source: Owner Name: Owner Name: Owner Address: Owner Cottact: Owner Contact: Owner Phone: Country: District: Site Name:	Alnfo is a national information system that supports the Resource ervation and Recovery Act (RCRA) program through the tracking of s and activities related to facilities that generate, transport, eat, store, or dispose of hazardous waste. RCRAInfo allows RCRA am staff to track the notification, permit, compliance, and ctive action activities required under RCRA. 00005811 STATE OF MICHIGAN Emre Fuel Inc 402 S Main St Ann Arbor, MI 48104 Not reported (734) 766-1170 USA Jackson District Office Amoco SS #5447
RCRA Conse events and tri progra correct UUST: Facility ID: Source: Owner Name: Owner Address: Owner Cottact: Owner Contact: Owner Contact: Owner Phone: Country: District: Site Name: Latitude:	Allifo is a national information system that supports the Resource ervation and Recovery Act (RCRA) program through the tracking of is and activities related to facilities that generate, transport, eat, store, or dispose of hazardous waste. RCRAInfo allows RCRA am staff to track the notification, permit, compliance, and ctive action activities required under RCRA.
LUST: Facility ID: Source: Owner Name: Owner Address: Owner City,St,Zip: Owner Contact: Owner Phone: Country: District: Site Name: Latitude: Longitude:	Anfo is a national information system that supports the Resource ervation and Recovery Act (RCRA) program through the tracking of s and activities related to facilities that generate, transport, eat, store, or dispose of hazardous waste. RCRAInfo allows RCRA am staff to track the notification, permit, compliance, and ctive action activities required under RCRA.
LUST: Facility ID: Source: Owner Name: Owner Address: Owner Contact: Owner Phone: Country: District: Site Name: Latitude: Longitude: Date of Collection:	Anfo is a national information system that supports the Resource ervation and Recovery Act (RCRA) program through the tracking of s and activities related to facilities that generate, transport, eat, store, or dispose of hazardous waste. RCRAInfo allows RCRA am staff to track the notification, permit, compliance, and ctive action activities required under RCRA. 00005811 STATE OF MICHIGAN Emre Fuel Inc 402 S Main St Ann Arbor, MI 48104 Not reported (734) 766-1170 USA Jackson District Office Amoco SS #5447 42.27782 -83.74921 05/03/2002
LUST: Facility ID: Source: Owner Name: Owner Address: Owner City,St,Zip: Owner Contact: Owner Phone: Country: District: Site Name: Latitude: Longitude:	Anfo is a national information system that supports the Resource ervation and Recovery Act (RCRA) program through the tracking of s and activities related to facilities that generate, transport, eat, store, or dispose of hazardous waste. RCRAInfo allows RCRA am staff to track the notification, permit, compliance, and ctive action activities required under RCRA.
LUST: Facility ID: Source: Owner Name: Owner Address: Owner City,St,Zip: Owner Contact: Owner Phone: Country: District: Site Name: Latitude: Longitude: Date of Collection: Method of Collection: Accuracy:	Anfo is a national information system that supports the Resource ervation and Recovery Act (RCRA) program through the tracking of s and activities related to facilities that generate, transport, eat, store, or dispose of hazardous waste. RCRAInfo allows RCRA am staff to track the notification, permit, compliance, and ctive action activities required under RCRA. 00005811 STATE OF MICHIGAN Emre Fuel Inc 402 S Main St Ann Arbor, MI 48104 Not reported (734) 766-1170 USA Jackson District Office Amoco SS #5447 42.27782 -83.74921 05/03/2002 GPS Code Meas. Standard Positioning Service SA Off 10
LUST: Facility ID: Source: Owner Name: Owner Address: Owner City,St,Zip: Owner Contact: Owner Contact: Owner Phone: Country: District: Site Name: Latitude: Longitude: Date of Collection: Method of Collection: Accuracy: Accuracy Value Unit:	Anfo is a national information system that supports the Resource ervation and Recovery Act (RCRA) program through the tracking of s and activities related to facilities that generate, transport, eat, store, or dispose of hazardous waste. RCRAInfo allows RCRA am staff to track the notification, permit, compliance, and trive action activities required under RCRA.
LUST: Facility ID: Source: Owner Name: Owner Address: Owner City,St,Zip: Owner Contact: Owner Phone: Country: District: Site Name: Latitude: Longitude: Date of Collection: Method of Collection: Accuracy:	Anfo is a national information system that supports the Resource ervation and Recovery Act (RCRA) program through the tracking of s and activities related to facilities that generate, transport, eat, store, or dispose of hazardous waste. RCRAInfo allows RCRA am staff to track the notification, permit, compliance, and ctive action activities required under RCRA. 00005811 STATE OF MICHIGAN Emre Fuel Inc 402 S Main St Ann Arbor, MI 48104 Not reported (734) 766-1170 USA Jackson District Office Amoco SS #5447 42.27782 -83.74921 05/03/2002 GPS Code Meas. Standard Positioning Service SA Off 10
LUST: Facility ID: Source: Owner Name: Owner Address: Owner City,St,Zip: Owner Contact: Owner Contact: Owner Phone: Country: District: Site Name: Latitude: Longitude: Date of Collection: Method of Collection: Accuracy: Accuracy Value Unit:	Anfo is a national information system that supports the Resource ervation and Recovery Act (RCRA) program through the tracking of s and activities related to facilities that generate, transport, eat, store, or dispose of hazardous waste. RCRAInfo allows RCRA am staff to track the notification, permit, compliance, and ctive action activities required under RCRA. 00005811 STATE OF MICHIGAN Emre Fuel Inc 402 S Main St Ann Arbor, MI 48104 Not reported (734) 766-1170 USA Jackson District Office Amoco SS #5447 42.27782 -83.74921 05/03/2002 GPS Code Meas. Standard Positioning Service SA Off 10 METERS
LUST: Facility ID: Source: Owner Name: Owner Address: Owner City,St,Zip: Owner Contact: Owner Contact: Owner Phone: Country: District: Site Name: Latitude: Longitude: Date of Collection: Method of Collection: Accuracy: Accuracy Value Unit: Horizontal Data:	Anfo is a national information system that supports the Resource ervation and Recovery Act (RCRA) program through the tracking of s and activities related to facilities that generate, transport, eat, store, or dispose of hazardous waste. RCRAInfo allows RCRA am staff to track the notification, permit, compliance, and titive action activities required under RCRA. 00005811 STATE OF MICHIGAN Emre Fuel Inc 402 S Main St Ann Arbor, MI 48104 Not reported (734) 766-1170 USA Jackson District Office Amoco SS #5447 42.27782 -83.74921 05/03/2002 GPS Code Meas. Standard Positioning Service SA Off 10 METERS NAD83
LUST: Facility ID: Source: Owner Name: Owner Name: Owner Address: Owner Cottact: Owner Contact: Owner Phone: Country: District: Site Name: Latitude: Longitude: Date of Collection: Method of Collection: Accuracy: Accuracy Value Unit: Horizontal Data: Point Line Area: Desc Category: Leak Number:	Nufo is a national information system that supports the Resource ervation and Recovery Act (RCRA) program through the tracking of s and activities related to facilities that generate, transport, eat, store, or dispose of hazardous waste. RCRAInfo allows RCRA am staff to track the notification, permit, compliance, and trive action activities required under RCRA.
LUST: Facility ID: Source: Owner Name: Owner Name: Owner Address: Owner City,St,Zip: Owner Contact: Owner Contact: Owner Phone: Country: District: Site Name: Latitude: Longitude: Date of Collection: Method of Collection: Accuracy: Accuracy Value Unit: Horizontal Data: Point Line Area: Desc Category:	Anfo is a national information system that supports the Resource ervation and Recovery Act (RCRA) program through the tracking of s and activities related to facilities that generate, transport, eat, store, or dispose of hazardous waste. RCRAInfo allows RCRA am staff to track the notification, permit, compliance, and trive action activities required under RCRA.

Database(s)

EDR ID Number EPA ID Number

EMRE FUEL INC (Continued) Release Status: Closed Release Closed Date: 05/30/2003 Leak Number: C-2274-91 Release Date: 10/25/1991 Substance Released: Unknown **Release Status:** Closed Release Closed Date: 01/10/1995 UST: Facility ID: 00005811 Facility Type: ACTIVE **Owner Name:** EMRE FUEL INC **Owner Address:** 402 S MAIN ST Owner City, St, Zip: ANN ARBOR, MI 48104 Owner Country: USA **Owner Contact:** Not reported Owner Phone: (734) 766-1170 Contact: John Abed Contact Phone: (734) 761-1170 05/03/2002 Date of Collection: Accuracy: 10 Accuracy Value Unit: METERS Horizontal Datum: NAD83 STATE OF MICHIGAN Source: Point Line Area: POINT Plant Entrance (Freight) Desc Category: Method of Collection: GPS Code Meas. Standard Positioning Service SA Off Latitude: 42.27782 Longitude: -83.74921 Tank ID: 1 Tank Status: **Removed from Ground** Capacity: 550 Product: Used Oil 04/28/1970 Install Date: 10/25/1991 Remove Date: Tank Release Detection: Not reported Pipe Realease Detection: Not reported Piping Material: **Galvanized Steel** Not reported Piping Type: Asphalt Coated or Bare Steel Construction Material: Impressed Device: No Tank ID: 2 Tank Status: **Removed from Ground** Capacity: 8000 Product: Gasoline 04/28/1970 Install Date: Remove Date: 10/25/1991

Tank Release Detection: Not reported Pipe Realease Detection: Not reported

Galvanized Steel

Asphalt Coated or Bare Steel

Not reported

No

Piping Material:

Construction Material:

Impressed Device:

Piping Type:

1000466046

Database(s)

EDR ID Number EPA ID Number

EMRE FUEL INC (Continued)

Tank ID:	3
Tank Status:	Removed from Ground
Capacity:	12000
Product:	Gasoline
Install Date:	04/28/1970
Remove Date:	10/25/1991
Tank Release Detection:	Not reported
Pipe Realease Detection	Not reported
Piping Material:	Galvanized Steel
Piping Type:	Not reported
Construction Material:	Asphalt Coated or Bare Steel
Impressed Device:	No

Tank ID:	4
Tank Status:	Removed from Ground
Capacity:	12000
Product:	Gasoline
Install Date:	04/28/1970
Remove Date:	10/25/1991
Tank Release Detection:	Not reported
Pipe Realease Detection	Not reported
Piping Material:	Galvanized Steel
Piping Type:	Not reported
Construction Material:	Asphalt Coated or Bare Steel
Impressed Device:	No

Tank ID:	5
Tank Status:	Currently In Use
Capacity:	12000
Product:	Gasoline
Install Date:	10/25/1991
Remove Date:	Not reported
Tank Release Detection:	Automatic Tank Gauging
Pipe Realease Detection:	Automatic Line Leak Detectors, Line Tightness Testing
Piping Material:	Fiberglass Reinforced Plastic
Piping Type:	Pressure
Construction Material:	Cathodically Protected Steel
Impressed Device:	No

Tank ID:	6	
Tank Status:	Currently In Use	
Capacity:	12000	
Product:	Gasoline	
Install Date:	10/25/1991	
Remove Date:	Not reported	
Tank Release Detection:	Automatic Tank Gauging	
Pipe Realease Detection: Automatic Line Leak Detectors, Line Tightness Testing		
Piping Material:	Fiberglass reinforced plastic	
Piping Type:	Pressure	
Construction Material:	Cathodically Protected Steel	
Impressed Device:	No	

7

Tank ID:

1000466046

Database(s)

EDR ID Number EPA ID Number

1000466046

EMRE FUEL INC (Continued)				
Tank Status:	Currently In Use			
Capacity:	12000			
Product:	Gasoline			
Install Date:	10/25/1991			
Remove Date:	Not reported			
Tank Release Detection:	Automatic Tank Gauging			
Pipe Realease Detection	Line Tightness Testing			
Piping Material:	Fiberglass reinforced plastic			
Piping Type:	Pressure			
Construction Material:	Cathodically Protected Steel			
Impressed Device:	No			

Tank ID:	8	
Tank Status:	Removed from Ground	
Capacity:	560	
Product:	Used Oil	
Install Date:	10/25/1991	
Remove Date:	05/31/2008	
Tank Release Detection:	Automatic Tank Gauging, Inventory Control, Manual Tank Gauging, Tank	
	Tightness Testing	
Pipe Realease Detection: Automatic Line Leak Detectors, Line Tightness Testing		
Piping Material:	Fiberglass reinforced plastic	
Piping Type:	Pressure	
Construction Material:	Cathodically Protected Steel	
Impressed Device:	No	

WDS:

100.	
Site Id:	MID985607720
WMD Id:	404664
Site Specific Name:	SOUTH MAIN BP
Mailing Address:	402 S MAIN ST
Mailing City/State/Zip:	48104
Mailing County:	WASHTENAW

C1	8

C18 North < 1/8 0.111 mi. 586 ft.	402 S MAIN ST ANN ARBOR, MI 48104 Site 2 of 2 in cluster C	
Relative: Lower	EDR Historical Auto Static Name: Year:	ons: SOUTH MAIN AMOCO 1999
Actual: 837 ft.	Address:	402 S MAIN ST
	Name:	AMOCO SOUTH MAIN CERTICARE
	Year:	2000
	Address:	402 S MAIN ST
	Name:	SOUTH MAIN AMOCO
	Year:	2001
	Address:	402 S MAIN ST
	Name: Year: Address:	EMRE FUEL INC 2003 402 S MAIN ST

EDR US Hist Auto Stat 1015472332 N/A

Database(s)

	(Continued)		1015472332
	Name:	SOUTH MAIN AMOCO	
	Year: Address:	2006 402 S MAIN ST	
	Name:	SOUTH MAIN AMOCO	
	Year: Address:	2010 402 S MAIN ST	
D19	MAIN MADISON PROPERTI	ES BEA	
South < 1/8	552 - 564 S MAIN ST ANN ARBOR CITY, MI 4810	14	N/A
0.118 mi.			
623 ft.	Site 1 of 4 in cluster D		
Relative:	BEA:		
Lower	Secondary Address: BEA Number:	Not reported 487	
Actual:	District:	Jackson	
819 ft.	Date Received:	09/19/2003	
	Submitter Name: Petition Determination:	Main Madison Center LLC No Request	
	Petition Disclosure:	0	
	Category: Determination 20107A:	No Hazardous Substance(s)	
	Reviewer:	hisket	
	Division Assigned:	Storage Tank Division	
D20 South	563 S MAIN ST	EDR US Hist Auto Sta	
D20 South < 1/8	563 S MAIN ST ANN ARBOR, MI 48104	EDR US Hist Auto Sta	t 1015554919 N/A
South < 1/8 0.120 mi.	ANN ARBOR, MI 48104	EDR US Hist Auto Sta	
South < 1/8	ANN ARBOR, MI 48104 Site 2 of 4 in cluster D		
South < 1/8 0.120 mi. 634 ft. Relative:	ANN ARBOR, MI 48104 Site 2 of 4 in cluster D EDR Historical Auto Statio	ns:	
South < 1/8 0.120 mi. 634 ft. Relative: Lower	ANN ARBOR, MI 48104 Site 2 of 4 in cluster D		
South < 1/8 0.120 mi. 634 ft. Relative: Lower Actual:	ANN ARBOR, MI 48104 Site 2 of 4 in cluster D EDR Historical Auto Statio Name:	ns: JAPANESE AUTO PROFESSIONAL SERVICE LIMITED	
South < 1/8 0.120 mi. 634 ft. Relative: Lower	ANN ARBOR, MI 48104 Site 2 of 4 in cluster D EDR Historical Auto Statio Name: Year:	ns: JAPANESE AUTO PROFESSIONAL SERVICE LIMITED 1999 563 S MAIN ST	
South < 1/8 0.120 mi. 634 ft. Relative: Lower Actual:	ANN ARBOR, MI 48104 Site 2 of 4 in cluster D EDR Historical Auto Statio Name: Year: Address: Name: Year:	ns: JAPANESE AUTO PROFESSIONAL SERVICE LIMITED 1999 563 S MAIN ST JAPANESE AUTO PROFESSIONAL SERVICE LIMITED 2000	
South < 1/8 0.120 mi. 634 ft. Relative: Lower Actual:	ANN ARBOR, MI 48104 Site 2 of 4 in cluster D EDR Historical Auto Statio Name: Year: Address: Name:	ns: JAPANESE AUTO PROFESSIONAL SERVICE LIMITED 1999 563 S MAIN ST JAPANESE AUTO PROFESSIONAL SERVICE LIMITED	
South < 1/8 0.120 mi. 634 ft. Relative: Lower Actual:	ANN ARBOR, MI 48104 Site 2 of 4 in cluster D EDR Historical Auto Statio Name: Year: Address: Name: Year:	ns: JAPANESE AUTO PROFESSIONAL SERVICE LIMITED 1999 563 S MAIN ST JAPANESE AUTO PROFESSIONAL SERVICE LIMITED 2000	
South < 1/8 0.120 mi. 634 ft. Relative: Lower Actual:	ANN ARBOR, MI 48104 Site 2 of 4 in cluster D EDR Historical Auto Statio Name: Year: Address: Name: Year: Address: Name: Year: Address:	ns: JAPANESE AUTO PROFESSIONAL SERVICE LIMITED 1999 563 S MAIN ST JAPANESE AUTO PROFESSIONAL SERVICE LIMITED 2000 563 S MAIN ST JAPANESE AUTO PRFSNL SRVC 2001	
South < 1/8 0.120 mi. 634 ft. Relative: Lower Actual:	ANN ARBOR, MI 48104 Site 2 of 4 in cluster D EDR Historical Auto Statio Name: Year: Address: Name: Year: Address: Name: Name:	ns: JAPANESE AUTO PROFESSIONAL SERVICE LIMITED 1999 563 S MAIN ST JAPANESE AUTO PROFESSIONAL SERVICE LIMITED 2000 563 S MAIN ST JAPANESE AUTO PRFSNL SRVC	
South < 1/8 0.120 mi. 634 ft. Relative: Lower Actual:	ANN ARBOR, MI 48104 Site 2 of 4 in cluster D EDR Historical Auto Statio Name: Year: Address: Name: Year: Address: Name: Year: Address: Name: Year: Address:	ns: JAPANESE AUTO PROFESSIONAL SERVICE LIMITED 1999 563 S MAIN ST JAPANESE AUTO PROFESSIONAL SERVICE LIMITED 2000 563 S MAIN ST JAPANESE AUTO PRFSNL SRVC 2001 563 S MAIN ST JAPANESE AUTO PRFSNL SRVC LTD	
South < 1/8 0.120 mi. 634 ft. Relative: Lower Actual:	ANN ARBOR, MI 48104 Site 2 of 4 in cluster D EDR Historical Auto Statio Name: Year: Address: Name: Year: Address: Name: Year: Address: Name: Year: Address:	ns: JAPANESE AUTO PROFESSIONAL SERVICE LIMITED 1999 563 S MAIN ST JAPANESE AUTO PROFESSIONAL SERVICE LIMITED 2000 563 S MAIN ST JAPANESE AUTO PRFSNL SRVC 2001 563 S MAIN ST JAPANESE AUTO PRFSNL SRVC LTD 2002	
South < 1/8 0.120 mi. 634 ft. Relative: Lower Actual:	ANN ARBOR, MI 48104 Site 2 of 4 in cluster D EDR Historical Auto Statio Name: Year: Address: Name: Year: Address: Name: Year: Address: Name: Year: Address:	ns: JAPANESE AUTO PROFESSIONAL SERVICE LIMITED 1999 563 S MAIN ST JAPANESE AUTO PROFESSIONAL SERVICE LIMITED 2000 563 S MAIN ST JAPANESE AUTO PRFSNL SRVC 2001 563 S MAIN ST JAPANESE AUTO PRFSNL SRVC LTD	
South < 1/8 0.120 mi. 634 ft. Relative: Lower Actual:	ANN ARBOR, MI 48104 Site 2 of 4 in cluster D EDR Historical Auto Statio Name: Year: Address: Name: Year: Address: Name: Year: Address: Name: Year: Address: Name: Year: Address:	nS: JAPANESE AUTO PROFESSIONAL SERVICE LIMITED 1999 563 S MAIN ST JAPANESE AUTO PROFESSIONAL SERVICE LIMITED 2000 563 S MAIN ST JAPANESE AUTO PRFSNL SRVC 2001 563 S MAIN ST JAPANESE AUTO PRFSNL SRVC LTD 2002 563 S MAIN ST JAPANESE AUTO PRFSNL SRVC LTD	
South < 1/8 0.120 mi. 634 ft. Relative: Lower Actual:	ANN ARBOR, MI 48104 Site 2 of 4 in cluster D EDR Historical Auto Statio Name: Year: Address: Name: Year: Address: Name: Year: Address: Name: Year: Address: Name: Year: Address:	nS: JAPANESE AUTO PROFESSIONAL SERVICE LIMITED 1999 563 S MAIN ST JAPANESE AUTO PROFESSIONAL SERVICE LIMITED 2000 563 S MAIN ST JAPANESE AUTO PRFSNL SRVC 2001 563 S MAIN ST JAPANESE AUTO PRFSNL SRVC LTD 2002 563 S MAIN ST JAPANESE AUTO PRFSNL SRVC LTD 2003	
South < 1/8 0.120 mi. 634 ft. Relative: Lower Actual:	ANN ARBOR, MI 48104 Site 2 of 4 in cluster D EDR Historical Auto Statio Name: Year: Address: Name: Year: Address: Name: Year: Address: Name: Year: Address: Name: Year: Address:	nS: JAPANESE AUTO PROFESSIONAL SERVICE LIMITED 1999 563 S MAIN ST JAPANESE AUTO PROFESSIONAL SERVICE LIMITED 2000 563 S MAIN ST JAPANESE AUTO PRFSNL SRVC 2001 563 S MAIN ST JAPANESE AUTO PRFSNL SRVC LTD 2002 563 S MAIN ST JAPANESE AUTO PRFSNL SRVC LTD	
South < 1/8 0.120 mi. 634 ft. Relative: Lower Actual:	ANN ARBOR, MI 48104 Site 2 of 4 in cluster D EDR Historical Auto Statio Name: Year: Address: Name: Year: Address: Name: Year: Address: Name: Year: Address: Name: Year: Address:	nS: JAPANESE AUTO PROFESSIONAL SERVICE LIMITED 1999 563 S MAIN ST JAPANESE AUTO PROFESSIONAL SERVICE LIMITED 2000 563 S MAIN ST JAPANESE AUTO PRFSNL SRVC 2001 563 S MAIN ST JAPANESE AUTO PRFSNL SRVC LTD 2002 563 S MAIN ST JAPANESE AUTO PRFSNL SRVC LTD 2003	

Database(s)

EDR ID Number EPA ID Number

1015554919

(Continued)		
Address:	563 S MAIN ST	
Name:	JAPANESE AUTO PROFESSIONAL SERVICE L	
Year:	2005	
Address:	563 S MAIN ST	
Name:	JAPANESE AUTO PROFESSIONAL SERVICE L	
Year:	2006	
Address:	563 S MAIN ST	
Name:	JAPANESE AUTO PROFESSIONAL SERVICE L	
Year:	2007	
Address:	563 S MAIN ST	
Name:	JAPANESE AUTO PROFESSIONAL SERVICE	
Year:	2008	
Address:	563 S MAIN ST	
Name:	JAPANESE AUTO PROFESSIONAL SERVICE L	
Year:	2009	
Address:	563 S MAIN ST	
Name:	JAPANESE AUTO PROFESSIONAL SVC	
Year:	2010	
Address:	563 S MAIN ST	
Name:	JAPANESE AUTO PROFESSIONAL SERVICE	
Year:	2011	
Address:	563 S MAIN ST	
Name:	JAPANESE AUTO PROFESSIONAL SERVICE	
Year:	2012	
Address:	563 S MAIN ST	

D21 JAPANESE AUTO South 563 S MAIN ST ANN ARBOR, MI 48104 < 1/8 0.120 mi. 634 ft. Site 3 of 4 in cluster D LUST: Relative: Lower Facility ID: 00040309 STATE OF MICHIGAN Source: Owner Name: Actual: City of Ann Arbor 819 ft. Owner Address: PO Box 8647 100 N Fifth Ave Owner City,St,Zip: Ann Arbor, MI 48107 Owner Contact: Not reported . (734) 794-6000 Owner Phone: Country: **ÙS**A Jackson District Office District: Site Name: Japanese Auto Latitude: 42.27446 Longitude: -83.74882 Date of Collection: 01/11/2001 Method of Collection: Address Matching-House Number Accuracy: 100

FEET

NAD83

Accuracy Value Unit:

Horizontal Data:

LUST	U003758793
UST	N/A
WDS	

Database(s)

EDR ID Number EPA ID Number

JAPANESE AUTO (Continued)

Mailing Address: Mailing City/State/Zip:

Mailing County:

AFANESE AUTO (Continue	u)
Point Line Area:	POINT
Desc Category:	Plant Entrance (Freight)
0, 1	
Leak Number:	C-1301-99
Release Date:	01/04/2000
Substance Released:	Unknown,Unknown
Release Status:	Open
Release Closed Date:	Not reported
UST:	
Facility ID:	00040309
Facility Type:	CLOSED
Owner Name:	CITY OF ANN ARBOR
Owner Address:	PO BOX 8647 100 N FIFTH AVE
Owner City,St,Zip:	ANN ARBOR, MI 48107
Owner Country:	USA
Owner Contact:	Not reported
Owner Phone:	(734) 794-6000
Contact:	JANINE MUELLER
Contact Phone:	(734) 994-6095
Date of Collection:	01/11/2001
Accuracy:	100
Accuracy Value Unit:	FEET
Horizontal Datum:	NAD83
Source:	STATE OF MICHIGAN
Point Line Area:	POINT
Desc Category:	Plant Entrance (Freight)
Method of Collection:	Address Matching-House Number
Latitude:	42.27446
Longitude:	-83.74882
Longitude.	00.74002
Tank ID:	1
Tank Status:	Removed from Ground
Capacity:	2000
Product:	Used Oil
Install Date:	Not reported
Remove Date:	12/15/1999
Tank Release Detection:	Not reported
Pipe Realease Detection:	Not reported
Piping Material:	Unknown
Piping Type:	Not reported
Construction Material:	Asphalt Coated or Bare Steel
Impressed Device:	No
WDC.	
WDS:	MIC000016014
Site Id:	MIG000016014
WMD Id:	
Site Specific Name:	JAPANESE AUTO PRO SERVICE

563 S MAIN ST 48104

WASHTENAW

U003758793

Database(s)

D22 South < 1/8 0.123 mi.	GREAT LAKES CYCLING CENTER 560 S MAIN ST ANN ARBOR, MI 48104		WDS	S111968964 N/A	
649 ft.	Site 4 of 4 in cluster D				
Relative: Lower Actual: 819 ft.	WDS: Site Id: WMD Id: Site Specific Name: Mailing Address: Mailing City/State/Zip: Mailing County:	MIG000011770 456343 GREAT LAKES CYCLING CENTER 560 S MAIN ST 48104 WASHTENAW			
23 NNE < 1/8 0.125 mi. 659 ft.	FUNERAL SERVICES 403 S 4TH AVENUE ANN ARBOR, MI 48104			AIRS	S111130370 N/A
Relative:	AIRS:				
Higher	El Year:	1990			
	State Registration Number:	H5676			
Actual: 847 ft.	Naics Code:	Not reported			
047 IL.	Contact Name:	Not reported			
	Contact Phone: Contact Address:	Not reported Not reported			
	Contact City,St,Zip:	Not reported			
	Permit Number:	Not reported			
	Date Received:	Not reported			
	State Registration Number:	H5676			
	Country:	Not reported			
	Application Reason:	Not reported			
	Record Type:	Not reported			
	State County FIPS:	Not reported			
	Facility Category:	Not reported			
	SIC Primary:	7261			
	Tribal Code:	Not reported			
	Supplemental Location Text:	Not reported			
	Dun & Brad Street Number:	Not reported			
	Business Name:	MUEHLIG F J FUNERAL			
	Principal Product:	Not reported			
	Principal Product Description:				
		Universal Transverse Mercator System):	Not reported		
	UTM Horizontal Coord:	Not reported			
	UTM Vertical Coord:	Not reported			
	Mailing Name: Mailing Contact Person:	Not reported Not reported			
	Mailing Street:	Not reported			
	Mailing City:	Not reported			
	Mailing State:	Not reported			
	Mailing Zip:	Not reported			
	Mailing Zip 4 Extension:	Not reported			
	Compliance Person:	Not reported			
	Compliance Area Code:	Not reported			
	Compliance Phone Number:	Not reported			
	Emission Inventory Contact Pe				
	El Contact Area Code:	313			
	El Contact Phone Number:	6633375			
	Permit Contact Person:	Not reported			

Map ID		MAP FINDINGS		
Direction Distance Elevation	Site		 Database(s)	EDR ID Number EPA ID Number
24 South 1/8-1/4 0.146 mi.	FUNERAL SERVICES (Continued Permit Contact Person Area (Permit Contact Person Phone Federal Employer Id Number: # Of Employees: Reporting Year: Date Record Was Created: UNIVERSITY OF MICHIGAN 109 E MADISON ST ANN ARBOR, MI 48104	Code: Not reported	WDS	S111130370 S111953697 N/A
773 ft. Relative: Lower Actual: 819 ft.	WDS: Site Id: WMD Id: Site Specific Name: Mailing Address: Mailing City/State/Zip: Mailing County:	MIG0000555549 428569 UNIVERSITY OF MICHIGAN 109 E MADISON ST 48104 WASHTENAW		
E25 South 1/8-1/4 0.152 mi. 801 ft.	CLARK RETAIL ENTERPRISES II 601 S MAIN ST ANN ARBOR, MI 48104	IC	RCRA-CESQG FINDS	1000529630 MID985620996
Relative: Lower Actual: 819 ft.	Site 1 of 5 in cluster E			

Database(s)

EDR ID Number EPA ID Number

CLARK RETAIL ENTERPRISES INC (Continued)

hazardous waste

Owner/Operator Summary:	
Owner/operator name:	CLARK RETAIL ENTERPRISES INC
Owner/operator address:	Not reported Not reported
Owner/operator country:	Not reported
Owner/operator telephone:	Not reported
Legal status:	Private
Owner/Operator Type:	Owner
Owner/Op start date:	10/03/2002
Owner/Op end date:	Not reported
Owner/operator name:	ROBERT & ALMA BRAUN TRUST (PROP OWNER)
Owner/operator address:	Not reported
	Not reported
Owner/operator country:	Not reported
Owner/operator telephone:	Not reported
Legal status:	Private
Owner/Operator Type:	Owner
Owner/Op start date:	01/02/1997
Owner/Op end date:	Not reported
Owner/operator name:	ROBERT & ALMA BRAUN TRUST (PROP OWNER)
Owner/operator address:	Not reported
	Not reported
Owner/operator country:	Not reported
Owner/operator telephone:	Not reported
Legal status:	Private
Owner/Operator Type:	Operator
Owner/Op start date:	01/02/1997
Owner/Op end date:	Not reported
Owner/operator name:	CLARK REFINING & MARKETING INC
Owner/operator address:	Not reported
·	Not reported
Owner/operator country:	Not reported
Owner/operator telephone:	Not reported
Legal status:	Private
Owner/Operator Type:	Owner
Owner/Op start date:	01/02/1997
Owner/Op end date:	Not reported
Owner/operator name:	CLARK RETAIL ENTERPRISES INC
Owner/operator address:	Not reported
	Not reported
Owner/operator country:	Not reported
Owner/operator telephone:	Not reported
Legal status:	Private
Owner/Operator Type:	Operator
Owner/Op start date:	10/03/2002
Owner/Op end date:	Not reported
Owner/operator name:	CLARK REFINING & MARKETING INC
Owner/operator address:	Not reported
	Not reported
Owner/operator country:	Not reported

1000529630

Database(s)

EDR ID Number EPA ID Number

1000529630

CLARK RETAIL ENTERPRISES INC (Continued)

Owner/energian tolenhone	Not reported
Owner/operator telephone:	Not reported
Legal status:	Private
Owner/Operator Type:	Operator
Owner/Op start date:	01/02/1997
Owner/Op end date:	Not reported

Handler Activities Summary: U.S. importer of hazardous waste: No Mixed waste (haz. and radioactive): No Recycler of hazardous waste: No Transporter of hazardous waste: No Treater, storer or disposer of HW: No Underground injection activity: No On-site burner exemption: No Furnace exemption: No Used oil fuel burner: Used oil processor: User oil refiner:

Used oil fuel burner:NoUsed oil processor:NoUser oil refiner:NoUsed oil fuel marketer to burner:NoUsed oil Specification marketer:NoUsed oil transfer facility:NoUsed oil transporter:No

Historical Generators:

Date form received by agency: 08/12/1991			
Facility name:	CLARK RETAIL ENTERPRISES INC		
Classification:	Small Quantity Generator		

Hazardous Waste Summary: Waste code:

Waste code:	D001
Waste name:	IGNITABLE HAZARDOUS WASTES ARE THOSE WASTES WHICH HAVE A FLASHPOINT OF
	LESS THAN 140 DEGREES FAHRENHEIT AS DETERMINED BY A PENSKY-MARTENS
	CLOSED CUP FLASH POINT TESTER. ANOTHER METHOD OF DETERMINING THE
	FLASH POINT OF A WASTE IS TO REVIEW THE MATERIAL SAFETY DATA SHEET,
	WHICH CAN BE OBTAINED FROM THE MANUFACTURER OR DISTRIBUTOR OF THE
	MATERIAL. LACQUER THINNER IS AN EXAMPLE OF A COMMONLY USED SOLVENT
	WHICH WOULD BE CONSIDERED AS IGNITABLE HAZARDOUS WASTE.

Violation Status:

No violations found

FINDS:

Registry ID: 110003662091

Environmental Interest/Information System

RCRAInfo is a national information system that supports the Resource Conservation and Recovery Act (RCRA) program through the tracking of events and activities related to facilities that generate, transport, and treat, store, or dispose of hazardous waste. RCRAInfo allows RCRA program staff to track the notification, permit, compliance, and corrective action activities required under RCRA. E26

MAP FINDINGS

Database(s)

EDR ID Number EPA ID Number

BEA U003561510 N/A

E20 South 1/8-1/4 0.152 mi. 801 ft.	601 S MAIN ANN ARBOR CITY, MI Site 2 of 5 in cluster E		BEA	N/A
Relative: Lower Actual: 819 ft.	BEA: Secondary Address: BEA Number: District: Date Received: Submitter Name: Petition Determination: Petition Disclosure: Category: Determination 20107A: Reviewer: Division Assigned:	Not reported 627 Jackson 05/25/2005 Krishna Associates LLC No Request 0 Same Hazardous Substance(s) No Request hisket Storage Tank Division		
E27 South 1/8-1/4 0.152 mi.	BRAUM FAMILY AGENCY 601 S MAIN ST ANN ARBOR, MI 48104		LUST UST WDS	U003561591 N/A
801 ft. Relative: Lower Actual: 819 ft.	Site 3 of 5 in cluster E LUST: Facility ID: Source: Owner Name: Owner Address: Owner City,St,Zip: Owner Contact: Owner Phone: Country: District: Site Name: Latitude: Longitude: Date of Collection: Method of Collection: Accuracy: Accuracy Value Unit: Horizontal Data: Point Line Area: Desc Category: Leak Number: Release Date: Substance Released: Release Status: Release Closed Date: UST: Facility ID: Facility Type: Owner Name: Owner Address: Owner Country: Owner Country: Owner Country: Owner Contact:	00009879 STATE OF MICHIGAN Krishna Associates LLC 5640 Haggerty Rd Canton, MI 48187 Not reported (734) 981-4626 USA Jackson District Office Hop In #505 42.27370 -83.74888 10/21/2003 GPS Code Meas. Standard Positioning Service SA Off 100 FEET NAD83 POINT Plant Entrance (Freight) C-0381-94 04/26/1994 Gasoline Open Not reported 00009879 ACTIVE KRISHNA ASSOCIATES LLC 5640 HAGGERTY RD CANTON, MI 48187 USA Not reported		

Database(s)

EDR ID Number EPA ID Number

U003561591

BRAUM FAMILY AGENCY (Continued)

•	Sin FAMELAGENOT (G	(ontinaca)
	Owner Phone: Contact: Contact Phone: Date of Collection: Accuracy: Accuracy Value Unit: Horizontal Datum: Source: Point Line Area: Desc Category: Method of Collection: Latitude: Longitude:	(734) 981-4626 Ras Anghan (734) 330-1028 10/21/2003 100 FEET NAD83 STATE OF MICHIGAN POINT Plant Entrance (Freight) GPS Code Meas. Standard Positioning Service SA Off 42.27370 -83.74888
	Tank ID: Tank Status: Capacity: Product: Install Date: Remove Date: Tank Release Detection: Pipe Realease Detection: Piping Material: Piping Type: Construction Material: Impressed Device:	•
	Tank ID: Tank Status: Capacity: Product: Install Date: Remove Date: Tank Release Detection: Pipe Realease Detection: Piping Material: Piping Type: Construction Material: Impressed Device:	•
	Tank ID: Tank Status: Capacity: Product: Install Date:	3 Removed from Ground 3000 Gasoline 04/28/1960

Tank Status:	Removed from Ground
Capacity:	3000
Product:	Gasoline
Install Date:	04/28/1960
Remove Date:	09/01/1996
Tank Release Detection:	Not reported
Pipe Realease Detection	Not reported
Piping Material:	Fiberglass reinforced plastic
Piping Type:	Pressure
Construction Material:	Asphalt Coated or Bare Steel, Lined Interier
Impressed Device:	No

4

Tank ID:

Database(s)

EDR ID Number EPA ID Number

U003561591

BRAUM FAMILY AGENCY (Continued)				
Tank Status: Capacity: Product: Install Date: Remove Date: Tank Release Detection: Pipe Realease Detection Piping Material: Piping Type: Construction Material: Impressed Device:	•			
Tank ID: Tank Status: Capacity: Product: Install Date: Remove Date: Tank Release Detection: Pipe Realease Detection: Piping Material: Piping Type: Construction Material: Impressed Device:	•			
Tank ID: Tank Status: Capacity: Product: Install Date: Remove Date:	6 Currently In Use 6000 Gasoline 09/20/1996 Not reported			

Product:	Gasoline
Install Date:	09/20/1996
Remove Date:	Not reported
Tank Release Detection:	Automatic Tank Gauging, Inventory Control, Tank Tightness Testing
Pipe Realease Detection	a: Automatic Line Leak Detectors, Interstitial Monitoring Double Walled
	Piping
Piping Material:	Double Walled, Fiberglass reinforced plastic
Piping Type:	Pressure
Construction Material:	Composite(Steel w/Fiberglass), Double Walled, Epoxy Coated Steel
Impressed Device:	No

Tank ID:	7
Tank Status:	Currently In Use
Capacity:	12000
Product:	Gasoline
Install Date:	09/20/1996
Remove Date:	Not reported
Tank Release Detection:	Automatic Tank Gauging, Inter Monitoring Double Walled Tank, Inventory
	Control
Pipe Realease Detection	: Automatic Line Leak Detectors, Interstitial Monitoring Double Walled
	Piping
Piping Material:	Double Walled, Fiberglass reinforced plastic
Piping Type:	Pressure
Construction Material:	Composite(Steel w/Fiberglass), Double Walled, Epoxy Coated Steel
Impressed Device:	No

Database(s)

EDR ID Number EPA ID Number

U003561591

BRAUM FAMILY AGENCY (Continued)

Tank ID:	1
Tank Status:	Closed in Ground
Capacity:	550
Product:	Used Oil
Install Date:	Not reported
Remove Date:	10/09/1996
Tank Release Detection:	Not reported
Pipe Realease Detection	Not reported
Piping Material:	Not reported
Piping Type:	Not reported
Construction Material:	Asphalt Coated or Bare Steel
Impressed Device:	No

WDS:

Site Id:	MID985620996
WMD Id:	405952
Site Specific Name:	CLARK # 2119
Mailing Address:	3003 BUTTERFIELD RD
Mailing City/State/Zip:	60523
Mailing County:	Not reported

28 FINGERLE LUMBER CO SSE 202 E MADISON 1/8-1/4 ANN ARBOR, MI 48104 0.153 mi. 808 ft.

LUST: Relative: Facility ID: 00021201 Lower Source: STATE OF MICHIGAN Actual: Owner Name: Fingerle Lumber Co 819 ft. Owner Address: 617 South 5th Avenue Ann Arbor, MI 48104-2905 Owner City,St,Zip: **Owner Contact:** Not reported Owner Phone: (734) 663-5771 Country: USA Jackson District Office District: Site Name: **Fingerle Lumber** 42.27394 Latitude: Longitude: -83.74704 Date of Collection: 01/11/2001 Method of Collection: Address Matching-House Number Accuracy: 100 Accuracy Value Unit: FEET Horizontal Data: NAD83 Point Line Area: POINT Desc Category: Plant Entrance (Freight) Leak Number: C-2746-90 Release Date: 12/19/1990 Not reported Substance Released: **Release Status:** Closed 03/19/1997 Release Closed Date: UST: Facility ID: 00021201 Facility Type: ACTIVE Owner Name: FINGERLE LUMBER CO

LUST U000266241 UST N/A

Database(s)

EDR ID Number **EPA ID Number**

FINGERLE LUMBER CO (Continued)

Owner Address: 617 SOUTH 5TH AVENUE ANN ARBOR, MI 48104-2905 Owner City, St, Zip: USA Owner Country: Owner Contact: Not reported Owner Phone: (734) 663-5771 Lawrence J Fingerle Contact: Contact Phone: (734) 663-5771 Date of Collection: 01/11/2001 100 Accuracy: Accuracy Value Unit: FEET Horizontal Datum: NAD83 Source: STATE OF MICHIGAN Point Line Area: POINT Desc Category: Plant Entrance (Freight) Method of Collection: Address Matching-House Number Latitude: 42.27394 Longitude: -83.74704 Tank ID: **Removed from Ground** Tank Status: 1000 Capacity: Product: Diesel Install Date: 03/18/1967 Remove Date: 12/19/1990 Tank Release Detection: Not reported Pipe Realease Detection: Not reported Piping Material: Galvanized Steel Piping Type: Not reported Construction Material: Asphalt Coated or Bare Steel Impressed Device: No Tank ID: 2 **Tank Status: Currently In Use** Capacity: 3000 Product: Diesel Install Date: 12/21/1990 Remove Date: Not reported Tank Release Detection: Inventory Control, Interstitial Monitoring Double Walled Tank Pipe Realease Detection: Automatic Line Leak Detectors Piping Material: Fiberglass Reinforced Plastic

Suction: Valve at Tank

No

Cathodically Protected Steel, Double Walled

E29	IVORY PHOTO
South	606 S MAIN ST
1/8-1/4	ANN ARBOR, MI 48104

819 ft.

0.157 mi. 829 ft. Site 4 of 5 in cluster E WDS: **Relative:** Site Id: Lower WMD Id: Actual: Site Specific Name:

Mailing Address:

Mailing County:

Piping Type: Construction Material:

Impressed Device:

453375 **IVORY PHOTO** 606 S MAIN ST Mailing City/State/Zip: 48104 WASHTENAW

MIG000020134

WDS S111966949 N/A

U000266241

Database(s)

E30 South 1/8-1/4 0.159 mi. 838 ft.	REALCO DEVELOPMENT CO 609 S MAIN ST ANN ARBOR, MI 48104 Site 5 of 5 in cluster E		WDS	S111964284 N/A
Relative: Lower Actual: 819 ft.	WDS: Site Id: WMD Id: Site Specific Name: Mailing Address: Mailing City/State/Zip: Mailing County:	MIG000027032 449555 REALCO DEVELOPMENT CO 609 S MAIN ST 48104 WASHTENAW		
F31 SSW 1/8-1/4 0.172 mi. 907 ft.	ARMEN CLEANERS 603 S. ASHLEY STREET ANN ARBOR, MI 48103 Site 1 of 4 in cluster F		CERCLIS	1006812544 MIN000508741
Relative:	CERCLIS:			
Lower Actual:	Site ID: EPA ID: Facility County:	0508741 MIN000508741 WASHTENAW		
821 ft.	Short Name: Congressional District: IFMS ID: SMSA Number: USGC Hydro Unit: Federal Facility: DMNSN Number: Site Orphan Flag: RCRA ID: USGS Quadrangle: Site Init By Prog: NFRAP Flag: Parent ID: RST Code: EPA Region: Classification: Site Settings Code: NPL Status: DMNSN Unit Code: RBRAC Code: RResp Fed Agency Code: Non NPL Status Date: Site Fips Code: CC Concurrence Date: CC Concurrence Date: CC Concurrence FY: Alias EPA ID: Site FUDS Flag: CERCLIS Site Contact Name(s Contact ID: Contact Tel: Contact Tel: Contact Title: Contact Email:	ARMEN CLEANERS 15 B56K Not reported Not a Federal Facility 0.00000 Not reported Not reported		

Database(s)

	ARMEN CLEANERS (Continued)		1006812544	
	Alias Comments: Not reported Site Description: Michigan Department of Environmental Quality (MDEQ) asked for assistance in performing a Site Assessment and possible Time Critical Removal. The site is an active commercial laundry facility that uses Tetracholoroethylene. MDEQ has conducted emergency response actions to mitigate indoor levels of PERC that are evaporating out of the groundwater beneath several houses.			
G32 North 1/8-1/4 0.173 mi. 912 ft.	SIR SPEEDY 350 S MAIN ST ANN ARBOR, MI 48104 Site 1 of 3 in cluster G	RCRA-CESQG FINDS	1004724989 MIR000022152	
Relative:	RCRA-CESQG:			
Higher	Date form received by agency	<i>y</i> : 03/10/1997		
Actual:	Facility name:	SIR SPEEDY		
838 ft.	Facility address:	350 S MAIN ST ANN ARBOR, MI 48104		
	EPA ID:	MIR000022152		
	Contact:	BASSEM KHAFAGI		
	Contact address:	350 S MAIN ST ANN ARBOR, MI 48104		
	Contact country:	US		
	Contact telephone:	(313) 997-9100		
	Contact email:	Not reported		
	EPA Region:	05 Conditionally Exempt Small Quantity Generator		
	Classification: Description:	Conditionally Exempt Small Quantity Generator Handler: generates 100 kg or less of hazardous waste per calendar month, and accumulates 1000 kg or less of hazardous waste at any time; or generates 1 kg or less of acutely hazardous waste per calendar month, and accumulates at any time: 1 kg or less of acutely hazardous waste; or 100 kg or less of any residue or contaminated soil, waste or other debris resulting from the cleanup of a spill, into or on any land or water, of acutely hazardous waste; or generates 100 kg or less of any residue or contaminated soil, waste or other debris resulting from the cleanup of a spill, into or on any land or water, of acutely hazardous waste during any calendar month, and accumulates at any time: 1 kg or less of acutely hazardous waste; or 100 kg or less of any residue or contaminated soil, waste or other debris resulting from the cleanup of a spill, into or on any land or water, of acutely hazardous waste during any calendar month, and accumulates at any time: 1 kg or less of acutely hazardous waste; or 100 kg or less of any residue or contaminated soil, waste or other debris resulting from the cleanup of a spill, into or on any land or water, of acutely hazardous waste		
	Owner/Operator Summary: Owner/operator name:	KHAFAGI BASSEM		
	Owner/operator address:	Not reported		
	·	Not reported		
	Owner/operator country:	Not reported		
	Owner/operator telephone: Legal status:	Not reported Private		
	Owner/Operator Type:	Owner		
	Owner/Op start date:	01/01/1970		
	Owner/Op end date:	Not reported		
	Owner/operator name:	KHAFAGI BASSEM		
	Owner/operator address:	Not reported		
	Owner/operator country:	Not reported Not reported		

Database(s)

EDR ID Number **EPA ID Number**

1004724989

SIR SPEEDY (Continued)

Owner/operator telephone:	Not reported
Legal status:	Private
Owner/Operator Type:	Operator
Owner/Op start date:	01/01/1970
Owner/Op end date:	Not reported

Handler Activities Summary: U.S. importer of hazardous waste: No Mixed waste (haz. and radioactive): No Recycler of hazardous waste: No Transporter of hazardous waste: No Treater, storer or disposer of HW: No Underground injection activity: No On-site burner exemption: No Furnace exemption: No Used oil fuel burner: No Used oil processor: User oil refiner: Used oil fuel marketer to burner:

No No No Used oil Specification marketer: No Used oil transfer facility: No Used oil transporter: No

Hazardous Waste Summary:

Waste code: Waste name:

D001 IGNITABLE HAZARDOUS WASTES ARE THOSE WASTES WHICH HAVE A FLASHPOINT OF LESS THAN 140 DEGREES FAHRENHEIT AS DETERMINED BY A PENSKY-MARTENS CLOSED CUP FLASH POINT TESTER. ANOTHER METHOD OF DETERMINING THE FLASH POINT OF A WASTE IS TO REVIEW THE MATERIAL SAFETY DATA SHEET, WHICH CAN BE OBTAINED FROM THE MANUFACTURER OR DISTRIBUTOR OF THE MATERIAL. LACQUER THINNER IS AN EXAMPLE OF A COMMONLY USED SOLVENT WHICH WOULD BE CONSIDERED AS IGNITABLE HAZARDOUS WASTE.

Violation Status:

No violations found

FINDS:

Registry ID: 110003700184

Environmental Interest/Information System

RCRAInfo is a national information system that supports the Resource Conservation and Recovery Act (RCRA) program through the tracking of events and activities related to facilities that generate, transport, and treat, store, or dispose of hazardous waste. RCRAInfo allows RCRA program staff to track the notification, permit, compliance, and corrective action activities required under RCRA.

Man ID	MAP FINDINGS	٦	
Map ID Direction			
Distance Elevation	Site	Database(s)	EDR ID Number EPA ID Number
G33 North 1/8-1/4 0.173 mi. 912 ft.	SIR SPEEDY 350 S MAIN ST ANN ARBOR, MI 48104 Site 2 of 3 in cluster G	WDS	S111943499 N/A
Relative:	WDS:		
Higher	Site Id: MIR000022152 WMD Id: 411390		
Actual: 838 ft.	Site Specific Name:SIR SPEEDYMailing Address:350 S MAIN STMailing City/State/Zip:48104Mailing County:WASHTENAW		
34 NW 1/8-1/4 0.174 mi. 917 ft.	EATON CORPORATION 315 SOUTH FIRST STREET ANN ARBOR, MI 48103	SHWS	S108632632 N/A
Relative: Lower	SHWS: Facility ID: 81000540		
Actual:	Facility Status: Interim Response conducted Source: Not reported		
820 ft.	Source:Not reportedSAM Score:35SAM Score Date:03/27/2007Township:02SRange:06ESection:29Quarter:Not reportedQuarter/Quarter:Not reportedPollutants:Not reported		
G35	F	DR US Hist Auto Stat	1015442454
North 1/8-1/4 0.175 mi. 925 ft.	350 S MAIN ST ANN ARBOR, MI 48104 Site 3 of 3 in cluster G		N/A
Relative:	EDR Historical Auto Stations:		
Higher	Name: ESG AUTOMOTIVE INC Year: 2008		
Actual: 838 ft.	Address: 350 S MAIN ST		
H36 South 1/8-1/4 0.176 mi. 931 ft.	D AND E COLLISION 629 S MAIN ST ANN ARBOR, MI 48104 Site 1 of 3 in cluster H	WDS	S111934570 N/A
Relative:	WDS:		
Lower	Site Id: MID044973758 WMD Id: 395678		
Actual: 821 ft.	Site Specific Name:D AND E COLLISIONMailing Address:629 S MAIN STMailing City/State/Zip:48104Mailing County:WASHTENAW		

Database(s) E

H37 South 1/8-1/4	D AND E COLLISION 629 S MAIN ST ANN ARBOR, MI 48104	RCRA NonGen / NLR FINDS	1000309034 MID044973758
0.176 mi. 931 ft.	Site 2 of 3 in cluster H		
Actual: 821 ft.	RCRA NonGen / NLR: Date form received by agency: Facility name: Facility address: EPA ID: Contact: Contact address: Contact country: Contact telephone: Contact telephone: Contact email: EPA Region: Classification: Description:	12/31/2001 D AND E COLLISION 629 S MAIN ST ANN ARBOR, MI 48104 MID044973758 ROBERT JONES 629 S MAIN ST ANN ARBOR, MI 48104 US (313) 665-5841 Not reported 05 Non-Generator Handler: Non-Generators do not presently generate hazardous waste	
	Owner/operator address: Owner/operator country: Owner/operator telephone: Legal status: Owner/Operator Type: Owner/Op start date:	NO ACTIVE O/OP AS NOT GENERATING WASTE Not reported Not reported Not reported Not reported Private Owner 01/01/2002 Not reported	
	Owner/operator address: Owner/operator country: Owner/operator telephone: Legal status: Owner/Operator Type: Owner/Op start date:	NO ACTIVE O/OP AS NOT GENERATING WASTE Not reported Not reported Not reported Not reported Private Operator 01/01/2002 Not reported	
	Handler Activities Summary: U.S. importer of hazardous was Mixed waste (haz. and radioact Recycler of hazardous waste: Transporter of hazardous waste Treater, storer or disposer of H Underground injection activity: On-site burner exemption: Furnace exemption: Used oil fuel burner: Used oil fuel burner: Used oil processor: User oil refiner: Used oil fuel marketer to burne Used oil Specification marketer Used oil transfer facility:	tive): No No e: No W: No No No No No No No No No	

EDR ID Number EPA ID Number

AND E COLLISION (Continu	ea)	1000309034
Used oil transporter:	No	
Historical Generators:		
Date form received by age	ncy: 04/20/1987	
Facility name:	D AND E COLLISION	
Classification:	Small Quantity Generator	
Hazardous Waste Summary:		
Waste code:	D001	
Waste name:	IGNITABLE HAZARDOUS WASTES ARE TH LESS THAN 140 DEGREES FAHRENHEIT A CLOSED CUP FLASH POINT TESTER. ANC FLASH POINT OF A WASTE IS TO REVIEW WHICH CAN BE OBTAINED FROM THE MAI MATERIAL. LACQUER THINNER IS AN EXA WHICH WOULD BE CONSIDERED AS IGNIT	OTHER METHOD OF DETERMINING THE THE MATERIAL SAFETY DATA SHEET, NUFACTURER OR DISTRIBUTOR OF THE AMPLE OF A COMMONLY USED SOLVENT
Violation Status:	No violations found	
FINDS:		
Registry ID:	110003594209	
Conserverts a events a and treat program	rmation System to is a national information system that supports th ation and Recovery Act (RCRA) program through and activities related to facilities that generate, trans to store, or dispose of hazardous waste. RCRAInfo staff to track the notification, permit, compliance, a e action activities required under RCRA.	the tracking of sport, o allows RCRA

H38 South 1/8-1/4 0.180 mi. 949 ft.	DONS SOFT WASH 633 S MAIN ST ANN ARBOR, MI 48104 Site 3 of 3 in cluster H	
Relative: Lower Actual: 821 ft.	WDS: Site Id: WMD Id: Site Specific Name: Mailing Address: Mailing City/State/Zip: Mailing County:	MIG000025887 450073 DONS SOFT WASH 633 S MAIN ST 48104 WASHTENAW

WDS S111964650 N/A

Map ID Direction		MAP FINDINGS		
Distance				EDR ID Number
Elevation	Site		Database(s)	EPA ID Number
139 NE			WDS	S111980407
NE 1/8-1/4	350 S 5TH AVE ANN ARBOR, MI 48104			N/A
0.182 mi.				
960 ft.	Site 1 of 3 in cluster I			
Relative:	WDS:			
Higher	Site Id:	MIK153212360		
Actual	WMD Id:	484002		
Actual: 854 ft.	Site Specific Name:			
00410	Mailing Address: Mailing City/State/Zip:	350 S 5TH AVE 48104		
	Mailing County:	WASHTENAW		
140	CITY OF ANN ARBOR		RCRA-SQG	1010784675
NE	350 S 5TH AVE			MIK153212360
1/8-1/4	ANN ARBOR, MI 48104			
0.182 mi.				
960 ft.	Site 2 of 3 in cluster I			
Relative:	RCRA-SQG:			
Higher	Date form received by agen	•		
Actual	Facility name:			
Actual: 854 ft.	Facility address:	350 S 5TH AVE ANN ARBOR, MI 48104		
001111	EPA ID:	MIK153212360		
	Contact:	ADRIAN IRAOLA		
	Contact address:	350 S 5TH AVE		
		ANN ARBOR, MI 48104		
	Contact country:	US		
	Contact telephone:	(734) 649-0415		
	Contact email:	Not reported		
	EPA Region: Classification:	05 Small Small Quantity Generator		
	Description:	Handler: generates more than 100 and less than 1000 kg c	of hazardous	
	Decemption	waste during any calendar month and accumulates less that		
		hazardous waste at any time; or generates 100 kg or less of	-	
		waste during any calendar month, and accumulates more t		
		hazardous waste at any time		
	Owner/Operator Summary:	NO ACTIVE O/OP AS NOT GENERATING WASTE		
	Owner/operator name:	NO ACTIVE O/OF AS NOT GENERATING WASTE		

U	when/Operator Summary:	
	Owner/operator name:	NO ACTIVE O/OP AS NOT GENERATING WASTE
	Owner/operator address:	Not reported
		Not reported
	Owner/operator country:	Not reported
	Owner/operator telephone:	Not reported
	Legal status:	Private
	Owner/Operator Type:	Operator
	Owner/Op start date:	01/01/2009
	Owner/Op end date:	Not reported
	Owner/operator name:	NO ACTIVE O/OP AS NOT GENERATING WASTE
	Owner/operator address:	Not reported
		Not reported
	Owner/operator country:	Not reported
	Owner/operator telephone:	Not reported
	Legal status:	Private
	Owner/Operator Type:	Owner
	Owner/Op start date:	01/01/2009

Database(s)

EDR ID Number EPA ID Number

	CITY OF ANN ARBOR (Continue			1010784675
	Owner/Op end date:	Not reported		
	Handler Activities Summary: U.S. importer of hazardous wa Mixed waste (haz. and radioar Recycler of hazardous waste: Transporter of hazardous wass Treater, storer or disposer of I Underground injection activity On-site burner exemption: Furnace exemption: Used oil fuel burner: Used oil fuel burner: Used oil processor: User oil refiner: Used oil fuel marketer to burn Used oil fuel marketer to burn	aste: No ctive): No No ste: No HW: No : No No No No No No No No No		
	Used oil transfer facility:	No		
	Used oil transporter:	No		
	Hazardous Waste Summary: Waste code: Waste name: Violation Status:	D001 IGNITABLE HAZARDOUS WASTES ARE THOSE WASTES W LESS THAN 140 DEGREES FAHRENHEIT AS DETERMINED CLOSED CUP FLASH POINT TESTER. ANOTHER METHOD FLASH POINT OF A WASTE IS TO REVIEW THE MATERIAL WHICH CAN BE OBTAINED FROM THE MANUFACTURER OF MATERIAL. LACQUER THINNER IS AN EXAMPLE OF A CO WHICH WOULD BE CONSIDERED AS IGNITABLE HAZARDO No violations found	D BY A PEN D OF DETE SAFETY D DR DISTRIE MMONLY U	ISKY-MARTENS RMINING THE DATA SHEET, BUTOR OF THE JSED SOLVENT
l41 NE 1/8-1/4 0.182 mi.	CITY OF ANN ARBOR 350 S 5TH AVE ANN ARBOR, MI 48104		FINDS	1011920810 N/A
0.182 ml. 960 ft.	Site 3 of 3 in cluster I			
Relative: FINDS: Higher				
Actual:	Registry ID:	110037409569		
854 ft.	Conservation events and and treat, s program sta	ation System s a national information system that supports the Resource on and Recovery Act (RCRA) program through the tracking of activities related to facilities that generate, transport, tore, or dispose of hazardous waste. RCRAInfo allows RCRA aff to track the notification, permit, compliance, and water production activities required under RCRA		

corrective action activities required under RCRA.

Database(s)

J42 SE 1/8-1/4 0.191 mi. 1007 ft.	FINGERLE LUMBER CO 617 SOUTH FIFTH AVENUE ANN ARBOR CITY, MI 48104 Site 1 of 2 in cluster J			AUL	S109846094 N/A
Relative:	AUL:	_			
Lower	Status: Site Name:	Recorded Not reported			
Actual:	Property:	Fingerle Lumber	Со		
824 ft.	Land Use Restriction Type:	RC			
	Program Type:	Part 213			
	Program Support Assigned User:	Nicholas Ekel			
	Program Support Assigned Date: Legal Description Of Property:	1/6/2011 09:45:5 Migrated	52.313		
	Based On The Deg Ref #:	11121304550			
	MDEQ Reference Number:	RC-RRD-213-04	-550		
	Property Or Description Restricted Area:	Migrated			
	Lead Division:	STD			
	File Name Of Hyperlinked Legal Doc:	U:\\KERMIT\\111			
	Mapped Polygons Area In Acres:	1.260699999999	99999		
	Mapped Polygons Area In Square Miles: Date Data Entry Started:	3/18/2011 00:00	.00		
	Date Data Entry Finished:	3/18/2011 00:00			
	Individual Or Staff Assoc With The Mapp	ing:	Nicholas Ekel		
	Program Used To Map Restricted Featur	es:	ArcINFO 9.3 & IcoMAP 4.2		
	Map Comments:		20110106 - LRUR is NOT mapped in H	KERMIT	- Nick Ekel 20110318 - LRUR is
	Comment		mapped in KERMIT - Nick Ekel		
	Comment: Date Legal Paperwork Stamped/Filed/Re	aister Of Deeds	Request received on 7/16/2004 2/26/1997 00:00:00		
	Commercial I Land Use Restriction:	0	2/20/1001/00:00		
	Commercial li Land Use Restriction:	0			
	Commercial lii Land Use Restriction:	0			
	Commercial Iv Land Use Restriction:	0			
	Industrial Land Use Restriction:	0			
	Residential Land Use Restriction: Recreational Land Use Restriction:	0 0			
	Multiple Land-Use Restrictions:	0			
	Site Specific Restrictions:	1			
	Groundwater Consumption Restrictions:	1			
	Groundwater Contact Restrictions:	0			
	Special Well Construction Requirements	:0			
	Special Building Restrictions: Excavation And Soil Movement Restriction	•	0		
	Soil Movement Requirements:		0		
	There Is A Restriction On All Constructio	n:	0		
	Monitoring Well Protected, No Tampering	g Or Removal:	0		
	There Is An Exposure Barrier In Place:		0		
	There Is A Health And Safety Plan: There Is A Permanent Marker On The Si	to	0 0		
		IC.	0		

Database(s)

EDR ID Number EPA ID Number

J43 SE 1/8-1/4 0.191 mi.	FINGERLE LUMBER CO 617 S 5TH AVE ANN ARBOR, MI 48104		WDS	S111968977 N/A
1007 ft.	Site 2 of 2 in cluster J			
Relative: Lower	WDS: Site Id: WMD Id:	MIG000011810 456362		
Actual: 824 ft.	Millo Id. Site Specific Name: Mailing Address: Mailing City/State/Zip: Mailing County:	FINGERLE LUMBER CO 617 S 5TH AVE 48104 WASHTENAW		
F44 SSW 1/8-1/4 0.194 mi.	630 S ASHLEY ST ANN ARBOR, MI 48103		EDR US Hist Cleaners	1015082974 N/A
1026 ft.	Site 2 of 4 in cluster F			
Relative: Lower	EDR Historical Cleaners: Name: Year:	ARMEN CLEANERS 2005		
Actual: 823 ft.	Address:	630 S ASHLEY ST		
	Name: Year: Address:	ARMEN CLEANERS 2006 630 S ASHLEY ST		
	Name: Year: Address:	ARMEN CLEANERS 2010 630 S ASHLEY ST		
	Name: Year: Address:	ARMEN CLEANERS 2011 630 S ASHLEY ST		
	Name: Year: Address:	ARMEN CLEANERS 2012 630 S ASHLEY ST		
F45	ARMEN'S CLEANERS		CERC-NFRAP	1000206972

F45 SSW 1/8-1/4 0.194 mi.	ARMEN'S CLEANERS 630 S ASHLEY ANN ARBOR, MI 48103	CERC-NFRAP 1000206972 RCRA NonGen / NLR MID016708935 FINDS UST
1026 ft.	Site 3 of 4 in cluster F	
Relative: Lower Actual: 823 ft.	CERC-NFRAP: Site ID: Federal Facility: NPL Status: Non NPL Status:	0502410 Not a Federal Facility Not on the NPL NFRAP-Site does not qualify for the NPL based on existing information
	Program Priority: Description:	Great Lakes

CERCLIS-NFRAP Assessment History:

ARMEN'S CLEANERS (Continued)

Action:

MAP FINDINGS

SITE INSPECTION

EDR ID Number Database(s) EPA ID Number

Date Started: 11 Date Completed: 03/16/90 Priority Level: NFRAP-Site does not qualify for the NPL based on existing information ARCHIVE SITE Action: Date Started: 11 Date Completed: 03/16/90 Priority Level: Not reported PRELIMINARY ASSESSMENT Action: Date Started: 11 03/31/86 Date Completed: Priority Level: Higher priority for further assessment Action: DISCOVERY Date Started: 11 12/31/85 Date Completed: Priority Level: Not reported RCRA NonGen / NLR: Date form received by agency: 12/29/2011 Facility name: ARMEN CLEANERS Facility address: 630 S ASHLEY ANN ARBOR, MI 48103 EPA ID: MID016708935 Mailing address: 630 S ASHLEY ST ANN ARBOR, MI 48103 Contact: FRED AMARSI Contact address: Not reported Not reported Contact country: Not reported Contact telephone: (313) 663-4131 Contact email: Not reported EPA Region: 05 Classification: Non-Generator Description: Handler: Non-Generators do not presently generate hazardous waste Owner/Operator Summary: NO ACTIVE O/OP AS NOT GENERATING WASTE Owner/operator name: Owner/operator address: Not reported Not reported Not reported Owner/operator country: Owner/operator telephone: Not reported Private Legal status: Owner/Operator Type: Owner Owner/Op start date: 05/02/2009 Owner/Op end date: Not reported NO ACTIVE O/OP AS NOT GENERATING WASTE Owner/operator name: Owner/operator address: Not reported Not reported Owner/operator country: Not reported Owner/operator telephone: Not reported Legal status: Private Owner/Operator Type: Operator

1000206972

Database(s)

RMEN'S CLEANERS (Contin	ied)	1000206972
Owner/Op start date: Owner/Op end date:	05/02/2009 Not reported	
Handler Activities Summary: U.S. importer of hazardous Mixed waste (haz. and radi Recycler of hazardous was Transporter of hazardous w Treater, storer or disposer of Underground injection activ On-site burner exemption: Furnace exemption: Used oil fuel burner: Used oil fuel burner: User oil refiner:	bactive): No e: No aste: No f HW: No ty: No No No No No No No	
Used oil fuel marketer to bu Used oil Specification mark		
Used oil transfer facility: Used oil transporter:	No No	
Historical Generators: Date form received by ager Facility name: Classification:	cy: 10/03/1986 ARMEN CLEANERS Small Quantity Generator	
Hazardous Waste Summary: Waste code: Waste name:	LESS THAN 140 DEGREES FAHR CLOSED CUP FLASH POINT TES FLASH POINT OF A WASTE IS TO WHICH CAN BE OBTAINED FROM MATERIAL. LACQUER THINNER	S ARE THOSE WASTES WHICH HAVE A FLASHPOINT OF ENHEIT AS DETERMINED BY A PENSKY-MARTENS TER. ANOTHER METHOD OF DETERMINING THE O REVIEW THE MATERIAL SAFETY DATA SHEET, A THE MANUFACTURER OR DISTRIBUTOR OF THE IS AN EXAMPLE OF A COMMONLY USED SOLVENT O AS IGNITABLE HAZARDOUS WASTE.
Violation Status:	No violations found	
FINDS:		
Registry ID:	110003586129	
Conserva events a and treat program correctiv CERCLIS Liability I to suppo system c including	mation System b is a national information system that s ition and Recovery Act (RCRA) program d activities related to facilities that gen store, or dispose of hazardous waste. staff to track the notification, permit, co e action activities required under RCRA c (Comprehensive Environmental Resp normation System) is the Superfund da t management in all phases of the Sup pontains information on all aspects of ha an inventory of sites, planned and actu- cial information.	m through the tracking of erate, transport, RCRAInfo allows RCRA mpliance, and toonse, Compensation, and atabase that is used perfund program. The uzardous waste sites,

Database(s)

EDR ID Number EPA ID Number

1000206972

ARMEN'S CLEANERS (Continued)

UST:

ST:	
Facility ID:	00012850
Facility Type:	ACTIVE
Owner Name:	ARMEN CLEANERS INC
Owner Address:	630 S ASHLEY ST
Owner City,St,Zip:	ANN ARBOR, MI 48103-4908
Owner Country:	USA
Owner Contact:	Not reported
Owner Phone:	(734) 663-4131
Contact:	FRED AMARSI
Contact Phone:	(734) 663-4131
Date of Collection:	01/11/2001
Accuracy:	100
Accuracy Value Unit:	FEET
Horizontal Datum:	NAD83
Source:	STATE OF MICHIGAN
Point Line Area:	POINT
Desc Category:	Plant Entrance (Freight)
Method of Collection:	Address Matching-House Number
Latitude:	42.27358
Longitude:	-83.75020
Tank ID:	1
Tank Status:	Temporarily out of Use
Capacity:	1000
Product:	Hazardous Substance
Install Date:	Not reported
	•• • • •

Capacity:	1000
Product:	Hazardous Substance
Install Date:	Not reported
Remove Date:	Not reported
Tank Release Detection:	Not reported
Pipe Realease Detection:	Not reported
Piping Material:	Bare Steel, COPPER OUTLET
Piping Type:	Not reported
Construction Material:	Asphalt Coated or Bare Steel
Impressed Device:	No

F46 ARMEN CLEANERS

SSW 630 S ASHLEY 1/8-1/4 ANN ARBOR, MI 48103 0.194 mi.

1026 ft. Site 4 of 4 in cluster F

Relative:	SHWS:	
Lower	Facility ID:	81000005
	Facility Status:	Interim Response in progress
Actual:	Source:	Not reported
823 ft.	SAM Score:	48
	SAM Score Date:	08/18/2004
	Township:	02S
	Range:	06E
	Section:	29
	Quarter:	SW
	Quarter/Quarter:	SE
	Pollutants:	PCE

DRYCLEANERS:

Establishment#:	8100025
DCM #:	1

SHWS S108228925 DRYCLEANERS N/A BROWNFIELDS WDS

Database(s)

	ARMEN CLEANERS (Continued)	1		S108228925
	DCM Type:	Perc		
	Total lb:	35		
	Establishment#:	8100025		
	DCM #:	2		
	DCM Type:	Petro		
	Total lb:	95		
	BROWNFIELD:			
	Facility ID:	Not reported		
	Region:	1		
	Status:	Not reported		
	Properry Use:	Not reported		
	Use at Time of Listing:	Not reported		
	BEA:	No		
	Ernie Id Number:	81000005		
	WDS:			
	Site Id:	MID016708935		
	WMD Id:			
	Site Specific Name:			
	Mailing Address:	630 S ASHLEY ST		
	Mailing City/State/Zip: Mailing County:	48103 WASHTENAW		
	Maning County.	WASHTENAW		
47 WSW 1/8-1/4 0.200 mi. 1058 ft.	ROBERT HEROUX 522 2ND ST ANN ARBOR, MI 48103		WDS	S111953391 N/A
Relative: Lower	WDS: Site Id:	MIG000056071		
Lower	WMD Id:	427894		
Actual:	Site Specific Name:	ROBERT HEROUX		
823 ft.	Mailing Address:	522 2ND ST		
	Mailing City/State/Zip:	48103		
	Mailing County:	WASHTENAW		
K48 ESE 1/8-1/4 0.216 mi.	UNIVERSITY OF MICHIGAN 330 PACKARD RD ANN ARBOR, MI 48104		RCRA-CESQG FINDS	1004725196 MIR000033894
1139 ft.	Site 1 of 2 in cluster K			
Relative:	RCRA-CESQG:			
Higher	Date form received by agency			
-	Facility name:	UNIVERSITY OF MICHIGAN		
Actual:	Facility address:	330 PACKARD RD		
860 ft.		ANN ARBOR, MI 48104		
	EPA ID:	MIR000033894		
	Mailing address:	1655 DEAN RD		
	Contocti	ANN ARBOR, MI 48109		
	Contact: Contact address:	TIMOTHY CULLEN 330 PACKARD RD		
	Contact addless.			

Database(s)

EDR ID Number EPA ID Number

1004725196

UNIVERSITY OF MICHIGAN (Continued)

Used oil fuel marketer to burner:

Used oil Specification marketer:

No

No

ANN ARBOR, MI 48104 Contact country: US (734) 763-4568 Contact telephone: Contact email: Not reported EPA Region: 05 Conditionally Exempt Small Quantity Generator Classification: Description: Handler: generates 100 kg or less of hazardous waste per calendar month, and accumulates 1000 kg or less of hazardous waste at any time; or generates 1 kg or less of acutely hazardous waste per calendar month, and accumulates at any time: 1 kg or less of acutely hazardous waste; or 100 kg or less of any residue or contaminated soil, waste or other debris resulting from the cleanup of a spill, into or on any land or water, of acutely hazardous waste; or generates 100 kg or less of any residue or contaminated soil, waste or other debris resulting from the cleanup of a spill, into or on any land or water, of acutely hazardous waste during any calendar month, and accumulates at any time: 1 kg or less of acutely hazardous waste; or 100 kg or less of any residue or contaminated soil, waste or other debris resulting from the cleanup of a spill, into or on any land or water, of acutely hazardous waste **Owner/Operator Summary:** Owner/operator name: THE REGENTS OF THE UNIV OF MI Owner/operator address: Not reported Not reported Owner/operator country: Not reported Owner/operator telephone: Not reported Legal status: State Owner/Operator Type: Operator Owner/Op start date: 01/01/1970 Owner/Op end date: Not reported THE REGENTS OF THE UNIV OF MI Owner/operator name: Owner/operator address: Not reported Not reported Owner/operator country: Not reported Owner/operator telephone: Not reported Legal status: State Owner/Operator Type: Owner Owner/Op start date: 01/01/1970 Owner/Op end date: Not reported Handler Activities Summary: U.S. importer of hazardous waste: No Mixed waste (haz. and radioactive): No Recycler of hazardous waste: No Transporter of hazardous waste: No Treater, storer or disposer of HW: No Underground injection activity: No On-site burner exemption: No Furnace exemption: No Used oil fuel burner: No Used oil processor: No User oil refiner: No

Database(s)

EDR ID Number EPA ID Number

UNIVERSITY OF MICHIG	AN (Continued)	1004725196
Used oil transfer faci	lity: No	
Used oil transporter:	No	
Historical Generators:		
Date form received b	y agency:01/01/1980	
Facility name:	UNIVERSITY OF MICHIGAN	
Classification:	Not a generator, verified	
Hazardous Waste Sum	mary:	
Waste code:	D001	
Waste name:	LESS THAN 140 DEGREES FA CLOSED CUP FLASH POINT T FLASH POINT OF A WASTE IS WHICH CAN BE OBTAINED FR MATERIAL. LACQUER THINN	TES ARE THOSE WASTES WHICH HAVE A FLASHPOINT OF HRENHEIT AS DETERMINED BY A PENSKY-MARTENS ESTER. ANOTHER METHOD OF DETERMINING THE TO REVIEW THE MATERIAL SAFETY DATA SHEET, OM THE MANUFACTURER OR DISTRIBUTOR OF THE ER IS AN EXAMPLE OF A COMMONLY USED SOLVENT RED AS IGNITABLE HAZARDOUS WASTE.
Violation Status:	No violations found	
FINDS:		
Registry ID:	110003706981	
R(C(ev ar pr	st/Information System CRAInfo is a national information system th onservation and Recovery Act (RCRA) pro- ents and activities related to facilities that g d treat, store, or dispose of hazardous was ogram staff to track the notification, permit, rrective action activities required under RC	gram through the tracking of generate, transport, ste. RCRAInfo allows RCRA compliance, and

K49 ESE 1/8-1/4 0.216 mi.	UNIVERSITY OF MICHIGAN 330 PACKARD RD ANN ARBOR, MI 48104	
1139 ft.	Site 2 of 2 in cluster K	
Relative: Higher Actual: 860 ft.	WDS: Site Id: WMD Id: Site Specific Name: Mailing Address: Mailing City/State/Zip: Mailing County:	MIR000033894 412541 PERRY BUILDING 1655 DEAN RD 48109 WASHTENAW

WDS S111944348 N/A

Map ID Direction		MAP FINDINGS		
Distance				EDR ID Number
Elevation	Site		Database(s)	EPA ID Number

50 South 1/8-1/4 0.238 mi. 1255 ft.	124 E MOSLEY ST ANN ARBOR, MI 48104	EDR US Hist Auto Stat	1015190764 N/A
Relative: Lower	EDR Historical Auto Statio Name: Year:	ns: ORION AUTOMOTIVE SERVICES 1999	
Actual: 825 ft.	Address:	124 E MOSLEY ST	
	Name: Year: Address:	ORION AUTOMOTIVE SERVICES 2000 124 E MOSLEY ST	
L51 NW 1/8-1/4 0.240 mi.	MORNINGSIDE ANN ARBO 305 W LIBERTY ST ANN ARBOR, MI 48103	R LLC RCRA-CESQG	1010564624 MIK784869687
1269 ft.	Site 1 of 2 in cluster L		
Relative: Lower	RCRA-CESQG: Date form received by a Facility name:	agency: 04/06/2007 MORNINGSIDE ANN ARBOR LLC	
Actual: 819 ft.	Facility address:	305 W LIBERTY ST ANN ARBOR, MI 48103	
	EPA ID:	MIK784869687	
	Mailing address:	202 E WASHINGTON ST ANN ARBOR, MI 48104	
	Contact:		
	Contact address:	305 W LIBERTY ST ANN ARBOR, MI 48103	
	Contact country:	US	
	Contact telephone: Contact email:	(734) 761-8449 Not reported	
	EPA Region:	05	
	Classification: Description:	Conditionally Exempt Small Quantity Generator Handler: generates 100 kg or less of hazardous waste per calendar	
	Description.	month, and accumulates 100 kg or less of hazardous waste per calendar month, and accumulates 1000 kg or less of hazardous waste at any time;	
		or generates 1 kg or less of acutely hazardous waste per calendar	
		month, and accumulates at any time: 1 kg or less of acutely hazardous waste; or 100 kg or less of any residue or contaminated soil, waste or	
		other debris resulting from the cleanup of a spill, into or on any	
		land or water, of acutely hazardous waste; or generates 100 kg or less of any residue or contaminated soil, waste or other debris resulting	
		from the cleanup of a spill, into or on any land or water, of acutely	
		hazardous waste during any calendar month, and accumulates at any time: 1 kg or less of acutely hazardous waste; or 100 kg or less of	
		any residue or contaminated soil, waste or other debris resulting from	
		the cleanup of a spill, into or on any land or water, of acutely hazardous waste	
	Owner/Operator Summary		
	Owner/operator name: Owner/operator address	MORNINGSIDE ANN ARBOR LLC s: Not reported	
		Not reported	
	Owner/operator country	•	
	Owner/operator telepho Legal status:	ne: Not reported Private	

Database(s)

EDR ID Number EPA ID Number

MORNINGSIDE ANN ARBOR LLC (Continued)

Operator 12/01/2004 Not reported
MORNINGSIDE ANN ARBOR LLC
Not reported
Not reported
Not reported
Not reported
Private
Owner
12/01/2004
Not reported

Handler Activities Summary:

U.S. importer of hazardous waste:	No
Mixed waste (haz. and radioactive):	No
Recycler of hazardous waste:	No
Transporter of hazardous waste:	No
Treater, storer or disposer of HW:	No
Underground injection activity:	No
On-site burner exemption:	No
Furnace exemption:	No
Used oil fuel burner:	No
Used oil processor:	No
User oil refiner:	No
Used oil fuel marketer to burner:	No
Used oil Specification marketer:	No
Used oil transfer facility:	No
Used oil transporter:	No

Hazardous Waste Summary:

Waste code:

Waste name:

D001 IGNITABLE HAZARDOUS WASTES ARE THOSE WASTES WHICH HAVE A FLASHPOINT OF LESS THAN 140 DEGREES FAHRENHEIT AS DETERMINED BY A PENSKY-MARTENS CLOSED CUP FLASH POINT TESTER. ANOTHER METHOD OF DETERMINING THE FLASH POINT OF A WASTE IS TO REVIEW THE MATERIAL SAFETY DATA SHEET, WHICH CAN BE OBTAINED FROM THE MANUFACTURER OR DISTRIBUTOR OF THE MATERIAL. LACQUER THINNER IS AN EXAMPLE OF A COMMONLY USED SOLVENT WHICH WOULD BE CONSIDERED AS IGNITABLE HAZARDOUS WASTE.

Violation Status:

No violations found

L52 NW	MORNINGSIDE ANN ARBOR LLO 305 W LIBERTY ST		FINDS	1010506424 N/A
1/8-1/4 0.240 mi.	ANN ARBOR, MI 48103			
1269 ft.	Site 2 of 2 in cluster L			
Relative: Lower	FINDS:			
Actual:	Registry ID:	110032636486		
819 ft.	Conservati	nation System is a national information system that supports the Resource on and Recovery Act (RCRA) program through the tracking of I activities related to facilities that generate, transport,		

and treat, store, or dispose of hazardous waste. RCRAInfo allows RCRA

Map ID Direction Distance Elevation Site

MAP FINDINGS

Database(s) EPA

EDR ID Number EPA ID Number

MORNINGSIDE ANN ARBOR LLC (Continued)

program staff to track the notification, permit, compliance, and corrective action activities required under RCRA.

M53 NNW 1/8-1/4 0.241 mi.	PLANT #1 315 SOUTH FIRST STR ANN ARBOR, MI 48104		AIRS	S111137562 N/A
1272 ft.	Site 1 of 7 in cluster M			
NNW 1/8-1/4 0.241 mi.	315 SOUTH FIRST STR ANN ARBOR, MI 48104	1990 B2794 Not reported Not reported		
	Emission Inventory Contact Person: El Contact Area Code: El Contact Phone Number: Permit Contact Person: Permit Contact Person Area Code: Permit Contact Person Phone Number: Federal Employer Id Number: # Of Employees:	JE HARTFORD 313 7617666 Not reported Not reported Not reported 382396680 150		
	Reporting Year: Date Record Was Created:	91 Not reported		

Database(s)

M54 NNW 1/8-1/4 0.241 mi.	G T PRODUCTS INC PLANT #1 315 S FIRST ST ANN ARBOR, MI 48104			AIRS	S111130415 N/A
1272 ft.	Site 2 of 7 in cluster M				
NNW 1/8-1/4 0.241 mi.	315 S FIRST ST ANN ARBOR, MI 48104 Site 2 of 7 in cluster M AIRS: El Year: State Registration Number: Naics Code: Contact Name: Contact Phone: Contact Address: Contact City,St,Zip: Permit Number: Date Received: State Registration Number: Country: Application Reason: Record Type: State County FIPS: Facility Category: SIC Primary: Tribal Code: Supplemental Location Text: Dun & Brad Street Number: Business Name: Principal Product: Principal Product Description: UTM Zone (Geo Coordinates Universal Tr UTM Horizontal Coord: UTM Vertical Coord: Mailing Name: Mailing Contact Person: Mailing Street: Mailing Street: Mailing State: Mailing Zip: Mailing Zip 4 Extension:	273072 4684164 G T PRODUCTS PLANT #1 P O BOX 1404 ANN ARBOR MI 48106 Not reported	17	AIKS	
	Compliance Person: Compliance Area Code: Compliance Phone Number: Emission Inventory Contact Person:	DA SIEKMEIER 313 7617666 JE HARTFORD			
	El Contact Area Code: El Contact Phone Number: Permit Contact Person: Permit Contact Person Area Code: Permit Contact Person Phone Number: Federal Employer Id Number: # Of Employees: Reporting Year: Date Record Was Created:	313 7617666 DA SIEKMEIER 313 7617666 382396680 150 1995 Not reported			

Database(s)

M55 NNW 1/8-1/4 0.241 mi. 1272 ft. Relative: Lower Actual: 820 ft.	MORNINGSIDE ANN ARBO 315 S 1ST ST ANN ARBOR, MI 48104 Site 3 of 7 in cluster M WDS: Site Id: WMD Id: Site Specific Name: Mailing Address: Mailing City/State/Zip: Mailing County:	R COMMERCIAL LLC MID044256089 395626 LIBERTY LOFTS 223 W ERIE ST 60610 Not reported	WDS	S111934547 N/A
M56 NNW 1/8-1/4 0.241 mi. 1272 ft.	GT PRODUCTS INC 315 S FIRST ST ANN ARBOR, MI 48104 Site 4 of 7 in cluster M		FTTS	1010004847 N/A
Relative: Lower Actual: 820 ft.	FTTS INSP: Inspection Number: Region: Inspection Date: Inspector: Violation occurred: Investigation Type: Investigation Reason: Legislation Code: Facility Function:	19890822MI017 1 05 08/22/89 SPITZLEY Yes Section 6 PCB State Conducted Neutral Scheme, State TSCA User		
M57 NNW 1/8-1/4 0.241 mi. 1272 ft. Relative: Lower Actual: 820 ft.	GT PRODUCTS INC 315 S FIRST ST ANN ARBOR, MI 48104 Site 5 of 7 in cluster M HIST FTTS INSP: Inspection Number: Region: Inspector Date: Inspector: Violation occurred: Investigation Type: Investigation Reason: Legislation Code: Facility Function:	19890822MI017 1 05 Not reported SPITZLEY Yes Section 6 PCB State Conducted Neutral Scheme, State TSCA User	HIST FTTS	1008181341 N/A

Database(s)

M58 NNW 1/8-1/4 0.241 mi.	GT PRODUCTS INC 315 S. 1ST ST. ANN ARBOR, MI 48104	RCRA-CESQG FINDS	1000128636 MID044256089
1272 ft.	Site 6 of 7 in cluster M		
1272 ft. Relative: Lower Actual: 820 ft.	Site 6 of 7 in cluster M RCRA-CESQG: Date form received by agency Facility name: Facility address: EPA ID: Mailing address: Contact: Contact address: Contact country: Contact country: Contact telephone: Contact email: EPA Region: Land type: Classification: Description:	r: 06/06/2006 MORNINGSIDE ANN ARBOR COMMERCIAL LLC 315 S 1ST ST ANN ARBOR, MI 48104 MID044256089 223 W ERIE ST CHICAGO, IL 60610 RONALD MUCHA 315 S 1ST ST ANN ARBOR, MI 48104 US (312) 280-7770 Not reported 05 Private Conditionally Exempt Small Quantity Generator Handler: generates 100 kg or less of hazardous waste per calendar month, and accumulates 1000 kg or less of hazardous waste at any time;	
		or generates 1 kg or less of acutely hazardous waste per calendar month, and accumulates at any time: 1 kg or less of acutely hazardous waste; or 100 kg or less of any residue or contaminated soil, waste or other debris resulting from the cleanup of a spill, into or on any land or water, of acutely hazardous waste; or generates 100 kg or less of any residue or contaminated soil, waste or other debris resulting from the cleanup of a spill, into or on any land or water, of acutely hazardous waste during any calendar month, and accumulates at any time: 1 kg or less of acutely hazardous waste; or 100 kg or less of any residue or contaminated soil, waste or other debris resulting from the cleanup of a spill, into or on any land or water, of acutely hazardous waste during any calendar month, and accumulates at any time: 1 kg or less of acutely hazardous waste; or 100 kg or less of any residue or contaminated soil, waste or other debris resulting from the cleanup of a spill, into or on any land or water, of acutely hazardous waste	
	Owner/Operator Summary: Owner/operator name: Owner/operator address: Owner/operator country: Owner/operator telephone: Legal status: Owner/Operator Type: Owner/Op start date: Owner/Op end date: Owner/Op end date:	MORNINGSIDE ANN ARBOR COMMERCIAL LLC Not reported Not reported Not reported Private Operator 12/01/2004 Not reported MORNINGSIDE ANN ARBOR COMMERCIAL LLC	
	Owner/operator address: Owner/operator country: Owner/operator telephone: Legal status: Owner/Operator Type: Owner/Op start date: Owner/Op end date:	Not reported Not reported Not reported Private Owner 12/01/2004 Not reported	

Database(s)

EDR ID Number EPA ID Number

GT PRODUCTS INC (Continued)

Handler Activities Summary: U.S. importer of hazardous waste: No Mixed waste (haz. and radioactive): No Recycler of hazardous waste: No Transporter of hazardous waste: No Treater, storer or disposer of HW: No Underground injection activity: No On-site burner exemption: No Furnace exemption: No Used oil fuel burner: No Used oil processor: No User oil refiner: No Used oil fuel marketer to burner: No Used oil Specification marketer: No Used oil transfer facility: No Used oil transporter: No Historical Generators: Date form received by agency: 03/01/2006 Facility name: MORNINGSIDE ANN ARBOR COMMERCIAL LLC Site name: EATON CORPORATION Classification: Not a generator, verified Date form received by agency: 06/15/2005 MORNINGSIDE ANN ARBOR COMMERCIAL LLC Facility name: Classification: Not a generator, verified Date form received by agency: 05/06/2004 MORNINGSIDE ANN ARBOR COMMERCIAL LLC Facility name: Classification: Large Quantity Generator Date form received by agency: 03/01/2004 MORNINGSIDE ANN ARBOR COMMERCIAL LLC Facility name: EATON CORPORATION Site name: Classification: Large Quantity Generator Date form received by agency: 06/10/2003 MORNINGSIDE ANN ARBOR COMMERCIAL LLC Facility name: Classification: Large Quantity Generator Date form received by agency: 05/15/2002 Facility name: MORNINGSIDE ANN ARBOR COMMERCIAL LLC Classification: Large Quantity Generator Date form received by agency: 03/01/2002 Facility name: MORNINGSIDE ANN ARBOR COMMERCIAL LLC Site name: EATON CORPORATION Classification: Large Quantity Generator Date form received by agency: 03/05/2001 Facility name: MORNINGSIDE ANN ARBOR COMMERCIAL LLC Large Quantity Generator Classification: Date form received by agency: 03/23/1998 MORNINGSIDE ANN ARBOR COMMERCIAL LLC Facility name: Classification: Small Quantity Generator

Database(s)

Date form received by agency	11/19/1980
Facility name:	MORNINGSIDE ANN ARBOR COMMERCIAL LLC
Classification:	Not a generator, verified
Date form received by agency	:08/18/1980
Facility name:	MORNINGSIDE ANN ARBOR COMMERCIAL LLC
Classification:	Large Quantity Generator
Hazardous Waste Summary:	
Waste code:	D001
Waste name:	IGNITABLE HAZARDOUS WASTES ARE THOSE WASTES WHICH HAVE A FLASHPO LESS THAN 140 DEGREES FAHRENHEIT AS DETERMINED BY A PENSKY-MARTEN CLOSED CUP FLASH POINT TESTER. ANOTHER METHOD OF DETERMINING THE FLASH POINT OF A WASTE IS TO REVIEW THE MATERIAL SAFETY DATA SHEET, WHICH CAN BE OBTAINED FROM THE MANUFACTURER OR DISTRIBUTOR OF THE MATERIAL. LACQUER THINNER IS AN EXAMPLE OF A COMMONLY USED SOLVEN
	WHICH WOULD BE CONSIDERED AS IGNITABLE HAZARDOUS WASTE.
Facility Has Received Notices of	Violations:
Regulation violated:	FR - 265.54(d)
Area of violation:	Generators - General
Date violation determined:	08/20/2003
Date achieved compliance:	01/29/2004
Violation lead agency:	EPA
Enforcement action:	WRITTEN INFORMAL
Enforcement action date:	12/17/2003
Enf. disposition status:	Not reported
Enf. disp. status date:	Not reported
Enforcement lead agency:	•
Proposed penalty amount:	
Final penalty amount:	Not reported
Paid penalty amount:	Not reported
Regulation violated:	Not reported
Area of violation:	Generators - Pre-transport
Date violation determined:	03/04/1998
Date achieved compliance:	04/08/1999
Violation lead agency:	State
Enforcement action:	WRITTEN INFORMAL
Enforcement action date:	03/04/1998
Enf. disposition status:	Not reported
Enf. disp. status date:	Not reported
Enforcement lead agency:	State
Proposed penalty amount:	Not reported
Final penalty amount:	Not reported
Paid penalty amount:	Not reported
Regulation violated:	Not reported
Area of violation:	LDR - General
Date violation determined:	02/27/1998
Date achieved compliance:	04/08/1999
Violation lead agency:	EPA
Enforcement action:	WRITTEN INFORMAL
Enforcement action date:	03/04/1998
Enf. disposition status:	Not reported
Enf. disp. status date:	Not reported

Database(s)

EDR ID Number EPA ID Number

GT PRODUCTS INC (Continued)

1000128636

Enforcement lead agency: Proposed penalty amount: Final penalty amount: Paid penalty amount:	State Not reported Not reported Not reported		
Evaluation Action Summary: Evaluation date: Evaluation: Area of violation: Date achieved compliance: Evaluation lead agency:	08/20/2003 COMPLIANCE EVALUATION INSPECTION ON-SITE Generators - General 01/29/2004 EPA		
Evaluation date: Evaluation: Area of violation: Date achieved compliance: Evaluation lead agency:	02/27/1998 COMPLIANCE EVALUATION INSPECTION ON-SITE LDR - General 04/08/1999 EPA		
Evaluation date: Evaluation: Area of violation: Date achieved compliance: Evaluation lead agency:	02/27/1998 COMPLIANCE EVALUATION INSPECTION ON-SITE Generators - Pre-transport 04/08/1999 State		
FINDS:			
Registry ID:	110002117245		
Environmental Interest/Information System NCDB (National Compliance Data Base) supports implementation of the Federal Insecticide, Fungicide, and Rodenticide Act (FIFRA) and the Toxic Substances Control Act (TSCA). The system tracks inspections in regions and states with cooperative agreements, enforcement actions, and settlements.			
US EPA TRIS (Toxics Release Inventory System) contains information from facilities on the amounts of over 300 listed toxic chemicals that these facilities release directly to air, water, land, or that are transported off-site.			
RCRAInfo is a national information system that supports the Resource Conservation and Recovery Act (RCRA) program through the tracking events and activities related to facilities that generate, transport, and treat, store, or dispose of hazardous waste. RCRAInfo allows RCF program staff to track the notification, permit, compliance, and corrective action activities required under RCRA.			

HAZARDOUS WASTE BIENNIAL REPORTER

Map ID		MAP FINDINGS		
Direction Distance	Ц			EDR ID Number
Elevation	Site		Database(s)	EPA ID Number
M59 NNW 1/8-1/4 0.241 mi.	EATON CORPORATION-ANN AR 315 SOUTH FIRST STREET ANN ARBOR, MI 48104	BOR	FINDS	1014733411 N/A
1272 ft.	Site 7 of 7 in cluster M			
Relative: Lower	FINDS:			
Actual:	Registry ID:	110042382524		
820 ft.	the Compli issued und discharge States are limits on w requiremen	nation System al Pollutant Discharge Elimination System (NPDES) modul ance Information System (ICIS) tracks surface water perm ler the Clean Water Act. Under NPDES, all facilities that pollutants from any point source into waters of the United required to obtain a permit. The permit will likely contain that can be discharged, impose monitoring and reporting hts, and include other provisions to ensure that the does not adversely affect water quality.		
N60 NNW 1/8-1/4 0.246 mi. 1301 ft.	PAINTERS SUPPLY AND EQUIP 211 W LIBERTY ST ANN ARBOR, MI 48104 Site 1 of 4 in cluster N	MENT CO RCRA	NonGen / NLR FINDS	1004724985 MIR000022046
Relative:	RCRA NonGen / NLR:			
Lower	Date form received by agenc Facility name:	y:06/09/2003 PAINTERS SUPPLY AND EQUIPMENT CO		
Actual: 828 ft.	Facility address:	211 W LIBERTY ST ANN ARBOR, MI 48104 MIR000022046		
	Mailing address:	PO BOX 1477 TAYLOR, MI 48180		
	Contact: Contact address:	DONALD WITT 211 W LIBERTY ST ANN ARBOR, MI 48104		
	Contact country:	US		
	Contact telephone: Contact email:	(313) 946-1282 Not reported		
	EPA Region:	05		
	Classification: Description:	Non-Generator Handler: Non-Generators do not presently generate haz	ardous waste	
	Owner/Operator Summary:			
	Owner/operator name:	NO ACTIVE O/OP AS NOT GENERATING WASTE		
	Owner/operator address:	Not reported Not reported		
	Owner/operator country:	Not reported		
	Owner/operator telephone: Legal status:	Not reported Private		
	Owner/Operator Type:	Owner		
	Owner/Op start date:	06/10/2003		
	Owner/Op end date:	Not reported		
	Owner/operator name: Owner/operator address:	NO ACTIVE O/OP AS NOT GENERATING WASTE Not reported Not reported		

MAP FINDINGS

PAINTERS SUPPLY AND EQUIPMENT CO (Continued)

Database(s)

EDR ID Number EPA ID Number

1004724985

Owner/operator country:	Not reported
Owner/operator telephone:	Not reported
Legal status:	Private
Owner/Operator Type:	Operator
Owner/Op start date:	06/10/2003
Owner/Op end date:	Not reported
Handler Activities Summary:	
U.S. importer of hazardous	waste: No
Mixed waste (haz. and radio	
Recycler of hazardous wast	
Transporter of hazardous wa	
Treater, storer or disposer o	
Underground injection activi	
On-site burner exemption:	No
Furnace exemption:	No
Used oil fuel burner:	No
Used oil processor:	No
User oil refiner:	No
Used oil fuel marketer to bu	rner: No
Used oil Specification marke	eter: No
Used oil transfer facility:	No
Used oil transporter:	No
Historical Generators: Date form received by agen Facility name: Classification:	cy: 03/03/1997 PAINTERS SUPPLY AND EQUIPMENT CO Conditionally Exempt Small Quantity Generator
Hazardous Wasta Summary	
Hazardous Waste Summary: Waste code:	D001
Waste name:	IGNITABLE HAZARDOUS WASTES ARE THOSE WASTES WHICH HAVE A FLASHPOINT OF
waste hame.	LESS THAN 140 DEGREES FAHRENHEIT AS DETERMINED BY A PENSKY-MARTENS CLOSED CUP FLASH POINT TESTER. ANOTHER METHOD OF DETERMINING THE
	FLASH POINT OF A WASTE IS TO REVIEW THE MATERIAL SAFETY DATA SHEET.
	WHICH CAN BE OBTAINED FROM THE MANUFACTURER OR DISTRIBUTOR OF THE
	MATERIAL. LACQUER THINNER IS AN EXAMPLE OF A COMMONLY USED SOLVENT
	WHICH WOULD BE CONSIDERED AS IGNITABLE HAZARDOUS WASTE.
Violation Status:	No violations found
FINDS:	
Registry ID:	110003700086
Environmental Interest/Infor	
	o is a national information system that supports the Resource
	tion and Recovery Act (RCRA) program through the tracking of
	nd activities related to facilities that generate, transport,
	store, or dispose of hazardous waste. RCRAInfo allows RCRA
	staff to track the notification, permit, compliance, and

corrective action activities required under RCRA.

MAP FINDINGS

Database(s)

EDR ID Number EPA ID Number

N61 NNW 1/8-1/4	PAINTERS SUPPLY AND E 211 W LIBERTY ST ANN ARBOR, MI 48104	QUIPMENT CO	WDS	S111943493 N/A
0.246 mi. 1301 ft.	Site 2 of 4 in cluster N			
Relative: Lower Actual: 828 ft.	WDS: Site Id: WMD Id: Site Specific Name: Mailing Address: Mailing City/State/Zip: Mailing County:	MIR000022046 411379 PAINTERS SUPPLY & EQUIP CO PO BOX 1477 48180 WAYNE		
N62 NNW 1/8-1/4 0.249 mi. 1313 ft.	LIBERTY STREET 221 W LIBERTY ANN ARBOR, MI 99999 Site 3 of 4 in cluster N		LUST	S108986888 N/A
Relative: Lower	LUST: Facility ID: Source:	50005381 STATE OF MICHIGAN		
Actual: 827 ft.	Source: Owner Name: Owner Address: Owner City,St,Zip: Owner Contact: Owner Phone: Country: District: Site Name: Latitude: Longitude: Date of Collection: Method of Collection: Accuracy: Accuracy Value Unit: Horizontal Data: Point Line Area: Desc Category: Leak Number: Release Date: Substance Released: Release Closed Date:	STATE OF MICHIGAN OWNER ADDRESS UNKNOWN Not Recorded Not Recorded, XX 99999 Not reported USA Jackson District Office Liberty Street 42.27939 -83.75013 Not reported Interpolation-Map 15 METERS NAD83 POINT Not reported C-0534-04 07/13/2004 Not reported Open Not reported	_	
N63 NNW 1/8-1/4 0.249 mi.	221 W LIBERTY ST ANN ARBOR CITY, MI 481	03	BEA	S106521766 N/A
1313 ft.	Site 4 of 4 in cluster N			
Relative: Lower Actual: 827 ft.	BEA: Secondary Address: BEA Number: District:	Not reported 564 Jackson		
021 IL.	Date Received:	08/04/2004		

221 West Liberty, L.L.C.

Submitter Name:

MAP FINDINGS

Database(s)

EDR ID Number EPA ID Number

S106521766

(Continued)

Petition Determination:	Affirmed
Petition Disclosure:	1
Category:	No Hazardous Substance(s)
Determination 20107A:	Pending
Reviewer:	englishc
Division Assigned:	Storage Tank Division

Count: 33 records.

ORPHAN SUMMARY

City	EDR ID	Site Name	Site Address	Zip	Database(s)
ANN ARBOR	S110126793	HIDEAWAY LANE	2000TH & 2018 TRAVER RD	48104	SHWS
ANN ARBOR	S109094187		202ND & S DIVISION	48104	BEA
ANN ARBOR	S107812200		2235TH & S STATE	48104	BEA
ANN ARBOR	S112241521	UNKNOWN	2565TH & S 2601ST STATE ST	48104	BEA
ANN ARBOR	S111951593	KEN LUSSENDEN PAINTS	2ND & 2ND JEFFERSON CT	48103	WDS
ANN ARBOR	S107031682		S 331ST & S 5TH	48104	BEA
ANN ARBOR	1011854970	202 AND 212 SOUTH DIVISION	202 AND 212 SOUTH DIVISION	48104	US BROWNFIELDS, FINDS
ANN ARBOR	S103086285	MICH CON BEAKES ST	BEAKES & SUMMIT STS	48104	SHWS
ANN ARBOR	1015731350	M14 ROLLOVER	S BOUND RAMP	48103	CERCLIS
ANN ARBOR	S107031683	EATON CORP - ANN ARBOR	SW COR OF FIRST S & W LIBERTY	48103	BEA
ANN ARBOR	S111127682	COMMUNITY HIGH SCHOOL	N DIVISION S	48104	AIRS
ANN ARBOR	S103595056	UNIV OF MICH HOSPITAL FULLER RD	FULLER RD	48103	SHWS
ANN ARBOR	S103095426	UM NORTH CAMPUS LANDFILL AREA	HURON PKWY	48104	SHWS
ANN ARBOR	S111125336	BACH SCHOOL	W JEFFERSON	48104	AIRS
ANN ARBOR	S111125337	BACH SCHOOL	W JEFFERSON	48104	AIRS
ANN ARBOR	S111980937	COUNTY OF WASHTENAW ROAD COMMISSIO	LIBERTY ROAD NEAR HONEY RUN	48103	WDS
ANN ARBOR	S111139818	SCHLENKER HARDWARE	LIBERTY ST	48103	AIRS
ANN ARBOR	S111138794	RETAIL STORE	LIBERTY ST	48103	AIRS
ANN ARBOR	1011862613	COUNTY OF WASHTENAW ROAD COMMISSI	LIBERTY ROAD NEAR HONEY RUN	48103	RCRA NonGen / NLR
ANN ARBOR	U004182007	LIBERTY STREET	221 W LIBERTY	48103	UST
ANN ARBOR	S110532133	MADISON & MAIN STREETS	MADISON & MAIN STS		BROWNFIELDS
ANN ARBOR	S111122884		5295 N MAIN ST	48104	AIRS
ANN ARBOR	S110364341	GOLF COURSE-DRIVING RANGE	S MAIN ST	48103	NPDES
ANN ARBOR	S110482796		626 N MAIN	48103	BEA
ANN ARBOR	S111935883	MICHIGAN BELL TELEPHONE COMPANY	3939 PACKARD ST	48104	WDS
ANN ARBOR	S111965340	PACKARD CAR WASH	PACKARD & PLATTE	48104	WDS
ANN ARBOR	S111959432	MAX GOLDMAN PROPERTIES	212 STATE ST	48104	WDS
ANN ARBOR	U003758877	ANN ARBOR PIPE & SUPPLY	20295 STATE		LUST, UST
ANN ARBOR	S103595047	AVFUEL BULK FACILITY	STATE AND ELLSWORTH RDS	48104	SHWS
ANN ARBOR	S109845799	BRIARWOOD SERVICE CENTER-AMOCO	3230 S STATE ST	48104	AUL
ANN ARBOR	S111958717	MOUSON TRUCKING	USHY 12 OFCLINTON E	48103	WDS
ANN ARBOR	S111953444	EMORY TRANSPORT	USHY 23 & PLYMOUTH	48103	WDS
ANN ARBOR	S103595057	UNIVERSITY OF MICH LF NO 1	WASHINGTON HTS	48104	SHWS

_

To maintain currency of the following federal and state databases, EDR contacts the appropriate governmental agency on a monthly or quarterly basis, as required.

Number of Days to Update: Provides confirmation that EDR is reporting records that have been updated within 90 days from the date the government agency made the information available to the public.

STANDARD ENVIRONMENTAL RECORDS

Federal NPL site list

NPL: National Priority List

National Priorities List (Superfund). The NPL is a subset of CERCLIS and identifies over 1,200 sites for priority cleanup under the Superfund Program. NPL sites may encompass relatively large areas. As such, EDR provides polygon coverage for over 1,000 NPL site boundaries produced by EPA's Environmental Photographic Interpretation Center (EPIC) and regional EPA offices.

Date of Government Version: 02/01/2013 Date Data Arrived at EDR: 03/01/2013 Date Made Active in Reports: 03/13/2013 Number of Days to Update: 12 Source: EPA Telephone: N/A Last EDR Contact: 04/10/2013 Next Scheduled EDR Contact: 07/22/2013 Data Release Frequency: Quarterly

NPL Site Boundaries

Sources:

EPA's Environmental Photographic Interpretation Center (EPIC) Telephone: 202-564-7333

EPA Region 1 Telephone 617-918-1143

EPA Region 3 Telephone 215-814-5418

EPA Region 4 Telephone 404-562-8033

EPA Region 5 Telephone 312-886-6686

EPA Region 10 Telephone 206-553-8665

Proposed NPL: Proposed National Priority List Sites

A site that has been proposed for listing on the National Priorities List through the issuance of a proposed rule in the Federal Register. EPA then accepts public comments on the site, responds to the comments, and places on the NPL those sites that continue to meet the requirements for listing.

EPA Region 6

EPA Region 7

EPA Region 8

EPA Region 9

Telephone: 214-655-6659

Telephone: 913-551-7247

Telephone: 303-312-6774

Telephone: 415-947-4246

Date of Government Version: 02/01/2013 Date Data Arrived at EDR: 03/01/2013 Date Made Active in Reports: 03/13/2013 Number of Days to Update: 12

Source: EPA Telephone: N/A Last EDR Contact: 04/10/2013 Next Scheduled EDR Contact: 07/22/2013 Data Release Frequency: Quarterly

NPL LIENS: Federal Superfund Liens

Federal Superfund Liens. Under the authority granted the USEPA by CERCLA of 1980, the USEPA has the authority to file liens against real property in order to recover remedial action expenditures or when the property owner received notification of potential liability. USEPA compiles a listing of filed notices of Superfund Liens.

Date of Government Version: 10/15/1991 Date Data Arrived at EDR: 02/02/1994 Date Made Active in Reports: 03/30/1994 Number of Days to Update: 56 Source: EPA Telephone: 202-564-4267 Last EDR Contact: 08/15/2011 Next Scheduled EDR Contact: 11/28/2011 Data Release Frequency: No Update Planned

Federal Delisted NPL site list

DELISTED NPL: National Priority List Deletions

The National Oil and Hazardous Substances Pollution Contingency Plan (NCP) establishes the criteria that the EPA uses to delete sites from the NPL. In accordance with 40 CFR 300.425.(e), sites may be deleted from the NPL where no further response is appropriate.

Date of Government Version: 02/01/2013 Date Data Arrived at EDR: 03/01/2013 Date Made Active in Reports: 03/13/2013 Number of Days to Update: 12 Source: EPA Telephone: N/A Last EDR Contact: 04/10/2013 Next Scheduled EDR Contact: 07/22/2013 Data Release Frequency: Quarterly

Federal CERCLIS list

CERCLIS: Comprehensive Environmental Response, Compensation, and Liability Information System CERCLIS contains data on potentially hazardous waste sites that have been reported to the USEPA by states, municipalities, private companies and private persons, pursuant to Section 103 of the Comprehensive Environmental Response, Compensation, and Liability Act (CERCLA). CERCLIS contains sites which are either proposed to or on the National Priorities List (NPL) and sites which are in the screening and assessment phase for possible inclusion on the NPL.

Date of Government Version: 02/04/2013 Date Data Arrived at EDR: 03/01/2013 Date Made Active in Reports: 03/13/2013 Number of Days to Update: 12 Source: EPA Telephone: 703-412-9810 Last EDR Contact: 04/05/2013 Next Scheduled EDR Contact: 06/10/2013 Data Release Frequency: Quarterly

FEDERAL FACILITY: Federal Facility Site Information listing

A listing of National Priority List (NPL) and Base Realignment and Closure (BRAC) sites found in the Comprehensive Environmental Response, Compensation and Liability Information System (CERCLIS) Database where EPA Federal Facilities Restoration and Reuse Office is involved in cleanup activities.

Date of Government Version: 07/31/2012 Date Data Arrived at EDR: 10/09/2012 Date Made Active in Reports: 12/20/2012 Number of Days to Update: 72 Source: Environmental Protection Agency Telephone: 703-603-8704 Last EDR Contact: 04/10/2013 Next Scheduled EDR Contact: 07/22/2013 Data Release Frequency: Varies

Federal CERCLIS NFRAP site List

CERCLIS-NFRAP: CERCLIS No Further Remedial Action Planned

Archived sites are sites that have been removed and archived from the inventory of CERCLIS sites. Archived status indicates that, to the best of EPA's knowledge, assessment at a site has been completed and that EPA has determined no further steps will be taken to list this site on the National Priorities List (NPL), unless information indicates this decision was not appropriate or other considerations require a recommendation for listing at a later time. This decision does not necessarily mean that there is no hazard associated with a given site; it only means that, based upon available information, the location is not judged to be a potential NPL site.

Date of Government Version: 02/05/2013 Date Data Arrived at EDR: 03/01/2013 Date Made Active in Reports: 03/13/2013 Number of Days to Update: 12 Source: EPA Telephone: 703-412-9810 Last EDR Contact: 04/05/2013 Next Scheduled EDR Contact: 03/11/2013 Data Release Frequency: Quarterly

Federal RCRA CORRACTS facilities list

CORRACTS: Corrective Action Report

CORRACTS identifies hazardous waste handlers with RCRA corrective action activity.

Date of Government Version: 02/12/2013 Date Data Arrived at EDR: 02/21/2013 Date Made Active in Reports: 02/27/2013 Number of Days to Update: 6 Source: EPA Telephone: 800-424-9346 Last EDR Contact: 05/02/2013 Next Scheduled EDR Contact: 07/15/2013 Data Release Frequency: Quarterly

Federal RCRA non-CORRACTS TSD facilities list

RCRA-TSDF: RCRA - Treatment, Storage and Disposal

RCRAInfo is EPA's comprehensive information system, providing access to data supporting the Resource Conservation and Recovery Act (RCRA) of 1976 and the Hazardous and Solid Waste Amendments (HSWA) of 1984. The database includes selective information on sites which generate, transport, store, treat and/or dispose of hazardous waste as defined by the Resource Conservation and Recovery Act (RCRA). Transporters are individuals or entities that move hazardous waste from the generator offsite to a facility that can recycle, treat, store, or dispose of the waste. TSDFs treat, store, or dispose of the waste.

Date of Government Version: 02/12/2013 Date Data Arrived at EDR: 02/15/2013 Date Made Active in Reports: 02/27/2013 Number of Days to Update: 12 Source: Environmental Protection Agency Telephone: 312-886-6186 Last EDR Contact: 05/02/2013 Next Scheduled EDR Contact: 07/15/2013 Data Release Frequency: Quarterly

Federal RCRA generators list

RCRA-LQG: RCRA - Large Quantity Generators

RCRAInfo is EPA's comprehensive information system, providing access to data supporting the Resource Conservation and Recovery Act (RCRA) of 1976 and the Hazardous and Solid Waste Amendments (HSWA) of 1984. The database includes selective information on sites which generate, transport, store, treat and/or dispose of hazardous waste as defined by the Resource Conservation and Recovery Act (RCRA). Large quantity generators (LQGs) generate over 1,000 kilograms (kg) of hazardous waste, or over 1 kg of acutely hazardous waste per month.

Date of Government Version: 02/12/2013 Date Data Arrived at EDR: 02/15/2013 Date Made Active in Reports: 02/27/2013 Number of Days to Update: 12 Source: Environmental Protection Agency Telephone: 312-886-6186 Last EDR Contact: 05/02/2013 Next Scheduled EDR Contact: 07/15/2013 Data Release Frequency: Quarterly

RCRA-SQG: RCRA - Small Quantity Generators

RCRAInfo is EPA's comprehensive information system, providing access to data supporting the Resource Conservation and Recovery Act (RCRA) of 1976 and the Hazardous and Solid Waste Amendments (HSWA) of 1984. The database includes selective information on sites which generate, transport, store, treat and/or dispose of hazardous waste as defined by the Resource Conservation and Recovery Act (RCRA). Small quantity generators (SQGs) generate between 100 kg and 1,000 kg of hazardous waste per month.

Date of Government Version: 02/12/2013 Date Data Arrived at EDR: 02/15/2013 Date Made Active in Reports: 02/27/2013 Number of Days to Update: 12 Source: Environmental Protection Agency Telephone: 312-886-6186 Last EDR Contact: 05/02/2013 Next Scheduled EDR Contact: 07/15/2013 Data Release Frequency: Quarterly

RCRA-CESQG: RCRA - Conditionally Exempt Small Quantity Generators

RCRAInfo is EPA's comprehensive information system, providing access to data supporting the Resource Conservation and Recovery Act (RCRA) of 1976 and the Hazardous and Solid Waste Amendments (HSWA) of 1984. The database includes selective information on sites which generate, transport, store, treat and/or dispose of hazardous waste as defined by the Resource Conservation and Recovery Act (RCRA). Conditionally exempt small quantity generators (CESQGs) generate less than 100 kg of hazardous waste, or less than 1 kg of acutely hazardous waste per month.

Date of Government Version: 02/12/2013 Date Data Arrived at EDR: 02/15/2013 Date Made Active in Reports: 02/27/2013 Number of Days to Update: 12 Source: Environmental Protection Agency Telephone: 312-886-6186 Last EDR Contact: 05/02/2013 Next Scheduled EDR Contact: 07/15/2013 Data Release Frequency: Varies

Federal institutional controls / engineering controls registries

US ENG CONTROLS: Engineering Controls Sites List

A listing of sites with engineering controls in place. Engineering controls include various forms of caps, building foundations, liners, and treatment methods to create pathway elimination for regulated substances to enter environmental media or effect human health.

Date of Government Version: 12/19/2012	Source: Environmental Protection Agency
Date Data Arrived at EDR: 12/26/2012	Telephone: 703-603-0695
Date Made Active in Reports: 02/27/2013	Last EDR Contact: 03/11/2013
Number of Days to Update: 63	Next Scheduled EDR Contact: 06/24/2013
	Data Release Frequency: Varies

US INST CONTROL: Sites with Institutional Controls

A listing of sites with institutional controls in place. Institutional controls include administrative measures, such as groundwater use restrictions, construction restrictions, property use restrictions, and post remediation care requirements intended to prevent exposure to contaminants remaining on site. Deed restrictions are generally required as part of the institutional controls.

Date of Government Version: 12/19/2012 Date Data Arrived at EDR: 12/26/2012 Date Made Active in Reports: 02/27/2013 Number of Days to Update: 63 Source: Environmental Protection Agency Telephone: 703-603-0695 Last EDR Contact: 03/11/2013 Next Scheduled EDR Contact: 06/24/2013 Data Release Frequency: Varies

LUCIS: Land Use Control Information System

LUCIS contains records of land use control information pertaining to the former Navy Base Realignment and Closure properties.

Date of Government Version: 12/09/2005 Date Data Arrived at EDR: 12/11/2006 Date Made Active in Reports: 01/11/2007 Number of Days to Update: 31 Source: Department of the Navy Telephone: 843-820-7326 Last EDR Contact: 02/18/2013 Next Scheduled EDR Contact: 06/03/2013 Data Release Frequency: Varies

Federal ERNS list

ERNS: Emergency Response Notification System

Emergency Response Notification System. ERNS records and stores information on reported releases of oil and hazardous substances.

Date of Government Version: 12/31/2012 Date Data Arrived at EDR: 01/17/2013 Date Made Active in Reports: 02/15/2013 Number of Days to Update: 29 Source: National Response Center, United States Coast Guard Telephone: 202-267-2180 Last EDR Contact: 04/02/2013 Next Scheduled EDR Contact: 07/15/2013 Data Release Frequency: Annually

State- and tribal - equivalent CERCLIS

SHWS: Contaminated Sites

State Hazardous Waste Sites. State hazardous waste site records are the states' equivalent to CERCLIS. These sites may or may not already be listed on the federal CERCLIS list. Priority sites planned for cleanup using state funds (state equivalent of Superfund) are identified along with sites where cleanup will be paid for by potentially responsible parties. Available information varies by state.

Date of Government Version: 01/28/2013	Source: Department of Natural Resources & Environment
Date Data Arrived at EDR: 01/30/2013	Telephone: 517-373-9541
Date Made Active in Reports: 02/28/2013	Last EDR Contact: 01/30/2013
Number of Days to Update: 29	Next Scheduled EDR Contact: 05/13/2013
	Data Release Frequency: Semi-Annually

State and tribal landfill and/or solid waste disposal site lists

SWF/LF: Solid Waste Facilities Database

Solid Waste Facilities/Landfill Sites. SWF/LF type records typically contain an inventory of solid waste disposal facilities or landfills in a particular state. Depending on the state, these may be active or inactive facilities or open dumps that failed to meet RCRA Subtitle D Section 4004 criteria for solid waste landfills or disposal sites.

Date of Government Version: 01/03/2013	Source: Department of Natural Resources & Environment
Date Data Arrived at EDR: 01/03/2013	Telephone: 517-335-4035
Date Made Active in Reports: 01/14/2013	Last EDR Contact: 04/02/2013
Number of Days to Update: 11	Next Scheduled EDR Contact: 07/15/2013
	Data Release Frequency: Semi-Annually

State and tribal leaking storage tank lists

LUST: Leaking Underground Storage Tank Sites Leaking Underground Storage Tank Incident Reports. LUST records contain an inventory of reported leaking underground storage tank incidents. Not all states maintain these records, and the information stored varies by state.

Date of Government Version: 02/01/2013	Source: Department of Natural Resources & Environment
Date Data Arrived at EDR: 02/19/2013	Telephone: 517-373-9837
Date Made Active in Reports: 03/29/2013	Last EDR Contact: 02/19/2013
Number of Days to Update: 38	Next Scheduled EDR Contact: 06/03/2013
	Data Release Frequency: Annually

INDIAN LUST R9: Leaking Underground Storage Tanks on Indian Land LUSTs on Indian land in Arizona, California, New Mexico and Nevada

Date of Government Version: 03/01/2013 Date Data Arrived at EDR: 03/01/2013 Date Made Active in Reports: 04/12/2013 Number of Days to Update: 42 Source: Environmental Protection Agency Telephone: 415-972-3372 Last EDR Contact: 04/29/2013 Next Scheduled EDR Contact: 08/12/2013 Data Release Frequency: Quarterly

INDIAN LUST R7: Leaking Underground Storage Tanks on Indian Land LUSTs on Indian land in Iowa, Kansas, and Nebraska

Date of Government Version: 12/31/2012	Source: EPA Region 7
Date Data Arrived at EDR: 02/28/2013	Telephone: 913-551-7003
Date Made Active in Reports: 04/12/2013	Last EDR Contact: 04/29/2013
Number of Days to Update: 43	Next Scheduled EDR Contact: 08/12/2013
	Data Release Frequency: Varies

INDIAN LUST R6: Leaking Underground Storage Tanks on Indian Land LUSTs on Indian land in New Mexico and Oklahoma.

Date of Government Version: 09/12/2011	
Date Data Arrived at EDR: 09/13/2011	
Date Made Active in Reports: 11/11/2011	
Number of Days to Update: 59	

Source: EPA Region 6 Telephone: 214-665-6597 Last EDR Contact: 04/29/2013 Next Scheduled EDR Contact: 08/12/2013 Data Release Frequency: Varies

INDIAN LUST R10: Leaking Underground Storage Tanks on Indian Land LUSTs on Indian land in Alaska, Idaho, Oregon and Washington.

Date of Government Version: 02/05/2013	Source: EPA Region 10
Date Data Arrived at EDR: 02/06/2013	Telephone: 206-553-2857
Date Made Active in Reports: 04/12/2013	Last EDR Contact: 04/29/2013
Number of Days to Update: 65	Next Scheduled EDR Contact: 08/12/2013
	Data Release Frequency: Quarterly

INDIAN LUST R8: Leaking Underground Storage Tanks on Indian Land LUSTs on Indian land in Colorado, Montana, North Dakota, South Dakota, Utah and Wyoming.		
Date of Government Version: 08/27/2012 Date Data Arrived at EDR: 08/28/2012 Date Made Active in Reports: 10/16/2012 Number of Days to Update: 49	Source: EPA Region 8 Telephone: 303-312-6271 Last EDR Contact: 04/29/2013 Next Scheduled EDR Contact: 08/12/2013 Data Release Frequency: Quarterly	
INDIAN LUST R1: Leaking Underground Storage Tanks on Indian Land A listing of leaking underground storage tank locations on Indian Land.		
Date of Government Version: 09/28/2012 Date Data Arrived at EDR: 11/01/2012 Date Made Active in Reports: 04/12/2013 Number of Days to Update: 162	Source: EPA Region 1 Telephone: 617-918-1313 Last EDR Contact: 05/01/2013 Next Scheduled EDR Contact: 08/12/2013 Data Release Frequency: Varies	
INDIAN LUST R4: Leaking Underground Storage Tanks on Indian Land LUSTs on Indian land in Florida, Mississippi and North Carolina.		
Date of Government Version: 02/06/2013 Date Data Arrived at EDR: 02/08/2013 Date Made Active in Reports: 04/12/2013 Number of Days to Update: 63	Source: EPA Region 4 Telephone: 404-562-8677 Last EDR Contact: 04/29/2013 Next Scheduled EDR Contact: 08/12/2013 Data Release Frequency: Semi-Annually	
State and tribal registered storage tank lists		
UST 2: Underground Storage Tank Listing A listing of underground storage tank site locations that have unknown owner information.		
Date of Government Version: 02/07/2013 Date Data Arrived at EDR: 02/08/2013 Date Made Active in Reports: 03/04/2013 Number of Days to Update: 24	Source: Department of Environmental Quality Telephone: 517-335-7211 Last EDR Contact: 04/23/2013 Next Scheduled EDR Contact: 08/05/2013 Data Release Frequency: Annually	
UST: Underground Storage Tank Facility List Registered Underground Storage Tanks. UST's are regulated under Subtitle I of the Resource Conservation and Recovery Act (RCRA) and must be registered with the state department responsible for administering the UST program. Available information varies by state program.		

Date of Government Version: 02/01/2013	Source: Department of Natural Resources & Environment
Date Data Arrived at EDR: 02/19/2013	Telephone: 517-335-4035
Date Made Active in Reports: 03/29/2013	Last EDR Contact: 02/19/2013
Number of Days to Update: 38	Next Scheduled EDR Contact: 06/03/2013
	Data Release Frequency: Annually
AST: Aboveground Tanks	
Registered Aboveground Storage Tanks.	

Date of Government Version: 02/21/2013 Date Data Arrived at EDR: 02/26/2013 Date Made Active in Reports: 03/29/2013 Number of Days to Update: 31 Source: Department of Natural Resources & Environment Telephone: 517-373-8168 Last EDR Contact: 02/18/2013 Next Scheduled EDR Contact: 06/03/2013 Data Release Frequency: No Update Planned

INDIAN UST R1: Underground Storage Tanks on Indian Land

The Indian Underground Storage Tank (UST) database provides information about underground storage tanks on Indian land in EPA Region 1 (Connecticut, Maine, Massachusetts, New Hampshire, Rhode Island, Vermont and ten Tribal Nations).

Date of Government Version: 09/28/2012 Date Data Arrived at EDR: 11/07/2012 Date Made Active in Reports: 04/12/2013 Number of Days to Update: 156	Source: EPA, Region 1 Telephone: 617-918-1313 Last EDR Contact: 04/29/2013 Next Scheduled EDR Contact: 08/12/2013 Data Release Frequency: Varies
	Indian Land) database provides information about underground storage tanks on Indian orgia, Kentucky, Mississippi, North Carolina, South Carolina, Tennessee
Date of Government Version: 02/06/2013 Date Data Arrived at EDR: 02/08/2013 Date Made Active in Reports: 04/12/2013 Number of Days to Update: 63	Source: EPA Region 4 Telephone: 404-562-9424 Last EDR Contact: 04/29/2013 Next Scheduled EDR Contact: 08/12/2013 Data Release Frequency: Semi-Annually
INDIAN UST R5: Underground Storage Tanks on The Indian Underground Storage Tank (UST land in EPA Region 5 (Michigan, Minnesota a) database provides information about underground storage tanks on Indian
Date of Government Version: 08/02/2012 Date Data Arrived at EDR: 08/03/2012 Date Made Active in Reports: 11/05/2012 Number of Days to Update: 94	Source: EPA Region 5 Telephone: 312-886-6136 Last EDR Contact: 04/29/2013 Next Scheduled EDR Contact: 08/12/2013 Data Release Frequency: Varies
	Indian Land) database provides information about underground storage tanks on Indian Oklahoma, New Mexico, Texas and 65 Tribes).
Date of Government Version: 05/10/2011 Date Data Arrived at EDR: 05/11/2011 Date Made Active in Reports: 06/14/2011 Number of Days to Update: 34	Source: EPA Region 6 Telephone: 214-665-7591 Last EDR Contact: 04/29/2013 Next Scheduled EDR Contact: 08/12/2013 Data Release Frequency: Semi-Annually
INDIAN UST R7: Underground Storage Tanks on The Indian Underground Storage Tank (UST land in EPA Region 7 (Iowa, Kansas, Missou) database provides information about underground storage tanks on Indian
Date of Government Version: 12/31/2012 Date Data Arrived at EDR: 02/28/2013 Date Made Active in Reports: 04/12/2013 Number of Days to Update: 43	Source: EPA Region 7 Telephone: 913-551-7003 Last EDR Contact: 04/29/2013 Next Scheduled EDR Contact: 08/12/2013 Data Release Frequency: Varies
	Indian Land) database provides information about underground storage tanks on Indian Jorth Dakota, South Dakota, Utah, Wyoming and 27 Tribal Nations).
Date of Government Version: 08/27/2012 Date Data Arrived at EDR: 08/28/2012 Date Made Active in Reports: 10/16/2012 Number of Days to Update: 49	Source: EPA Region 8 Telephone: 303-312-6137 Last EDR Contact: 04/29/2013 Next Scheduled EDR Contact: 08/12/2013 Data Release Frequency: Quarterly
Date Data Arrived at EDR: 08/28/2012 Date Made Active in Reports: 10/16/2012 Number of Days to Update: 49 INDIAN UST R10: Underground Storage Tanks or	Telephone: 303-312-6137 Last EDR Contact: 04/29/2013 Next Scheduled EDR Contact: 08/12/2013 Data Release Frequency: Quarterly n Indian Land

The Indian Underground Storage Tank (UST) database provides information about underground storage tanks on Indian land in EPA Region 10 (Alaska, Idaho, Oregon, Washington, and Tribal Nations).

Date of Government Version: 02/05/2013 Date Data Arrived at EDR: 02/06/2013 Date Made Active in Reports: 04/12/2013 Number of Days to Update: 65 Source: EPA Region 10 Telephone: 206-553-2857 Last EDR Contact: 04/29/2013 Next Scheduled EDR Contact: 08/12/2013 Data Release Frequency: Quarterly

INDIAN UST R9: Underground Storage Tanks on Indian Land

The Indian Underground Storage Tank (UST) database provides information about underground storage tanks on Indian land in EPA Region 9 (Arizona, California, Hawaii, Nevada, the Pacific Islands, and Tribal Nations).

Date of Government Version: 02/21/2013 Date Data Arrived at EDR: 02/26/2013 Date Made Active in Reports: 04/12/2013 Number of Days to Update: 45 Source: EPA Region 9 Telephone: 415-972-3368 Last EDR Contact: 04/29/2013 Next Scheduled EDR Contact: 08/12/2013 Data Release Frequency: Quarterly

FEMA UST: Underground Storage Tank Listing A listing of all FEMA owned underground storage tanks.

Date of Government Version: 01/01/2010 Date Data Arrived at EDR: 02/16/2010 Date Made Active in Reports: 04/12/2010 Number of Days to Update: 55

Source: FEMA Telephone: 202-646-5797 Last EDR Contact: 04/18/2013 Next Scheduled EDR Contact: 07/29/2013 Data Release Frequency: Varies

State and tribal institutional control / engineering control registries

AUL: Engineering and Institutional Controls

A listing of sites with institutional and/or engineering controls in place.

Date of Government Version: 03/28/2012	Source: Department of Natural Resources & Environment
Date Data Arrived at EDR: 03/28/2012	Telephone: 517-373-4828
Date Made Active in Reports: 04/20/2012	Last EDR Contact: 03/04/2013
Number of Days to Update: 23	Next Scheduled EDR Contact: 06/17/2013
	Data Release Frequency: Varies

State and tribal voluntary cleanup sites

INDIAN VCP R1: Voluntary Cleanup Priority Listing

A listing of voluntary cleanup priority sites located on Indian Land located in Region 1.

Date of Government Version: 09/28/2012	Source: EPA, Region 1
Date Data Arrived at EDR: 10/02/2012	Telephone: 617-918-1102
Date Made Active in Reports: 10/16/2012	Last EDR Contact: 04/05/2013
Number of Days to Update: 14	Next Scheduled EDR Contact: 07/15/2013
	Data Release Frequency: Varies

INDIAN VCP R7: Voluntary Cleanup Priority Lisitng

A listing of voluntary cleanup priority sites located on Indian Land located in Region 7.

Date of Government Version: 03/20/2008 Date Data Arrived at EDR: 04/22/2008 Date Made Active in Reports: 05/19/2008 Number of Days to Update: 27 Source: EPA, Region 7 Telephone: 913-551-7365 Last EDR Contact: 04/20/2009 Next Scheduled EDR Contact: 07/20/2009 Data Release Frequency: Varies

State and tribal Brownfields sites

BROWNFIELDS: Brownfields and USTfield Site Database

All state funded Part 201 and 213 sites, as well as LUST sites that have been redeveloped by private entities using the BEA process. Be aware that this is not a list of all of the potential brownfield sites in Michigan.

Date of Government Version: 07/27/2012 Date Data Arrived at EDR: 07/31/2012 Date Made Active in Reports: 09/20/2012 Number of Days to Update: 51 Source: Department of Natural Resources & Environment Telephone: 517-373-4805 Last EDR Contact: 04/29/2013 Next Scheduled EDR Contact: 08/12/2013 Data Release Frequency: Varies

BROWNFIELDS 2: Brownfields Building and Land Site Locations

A listing of brownfield building and land site locations. The listing is a collaborative effort of Michigan Economic Development Corporation, Michigan Economic Developers Association, Detrot Edison, Detroit Area Commercial Board of Realtors

Date of Government Version: 04/09/2007 Date Data Arrived at EDR: 04/10/2007 Date Made Active in Reports: 05/01/2007 Number of Days to Update: 21 Source: Economic Development Corporation Telephone: 888-522-0103 Last EDR Contact: 03/04/2013 Next Scheduled EDR Contact: 06/17/2013 Data Release Frequency: Varies

ADDITIONAL ENVIRONMENTAL RECORDS

Local Brownfield lists

US BROWNFIELDS: A Listing of Brownfields Sites

Brownfields are real property, the expansion, redevelopment, or reuse of which may be complicated by the presence or potential presence of a hazardous substance, pollutant, or contaminant. Cleaning up and reinvesting in these properties takes development pressures off of undeveloped, open land, and both improves and protects the environment. Assessment, Cleanup and Redevelopment Exchange System (ACRES) stores information reported by EPA Brownfields grant recipients on brownfields properties assessed or cleaned up with grant funding as well as information on Targeted Brownfields Assessments performed by EPA Regions. A listing of ACRES Brownfield sites is obtained from Cleanups in My Community. Cleanups in My Community provides information on Brownfields properties for which information is reported back to EPA, as well as areas served by Brownfields grant programs.

Date of Government Version: 12/10/2012 Date Data Arrived at EDR: 12/11/2012 Date Made Active in Reports: 12/20/2012 Number of Days to Update: 9 Source: Environmental Protection Agency Telephone: 202-566-2777 Last EDR Contact: 03/26/2013 Next Scheduled EDR Contact: 07/08/2013 Data Release Frequency: Semi-Annually

Local Lists of Landfill / Solid Waste Disposal Sites

DEBRIS REGION 9: Torres Martinez Reservation Illegal Dump Site Locations A listing of illegal dump sites location on the Torres Martinez Indian Reservation located in eastern Riverside County and northern Imperial County, California.

Date of Government Version: 01/12/2009	Source: EPA, Region 9
Date Data Arrived at EDR: 05/07/2009	Telephone: 415-947-4219
Date Made Active in Reports: 09/21/2009	Last EDR Contact: 04/29/2013
Number of Days to Update: 137	Next Scheduled EDR Contact: 08/12/2013
	Data Release Frequency: No Update Planned

ODI: Open Dump Inventory

An open dump is defined as a disposal facility that does not comply with one or more of the Part 257 or Part 258 Subtitle D Criteria.

Source: Environmental Protection Agency Telephone: 800-424-9346
Last EDR Contact: 06/09/2004
 Next Scheduled EDR Contact: N/A Data Release Frequency: No Update Planned

SW	RCY: Recycling Facilities A listing of recycling center locations.	
	Date of Government Version: 11/24/2009 Date Data Arrived at EDR: 09/30/2010 Date Made Active in Reports: 10/28/2010 Number of Days to Update: 28	Source: Department of Natural Resources & Environment Telephone: 517-241-5719 Last EDR Contact: 04/05/2013 Next Scheduled EDR Contact: 07/15/2013 Data Release Frequency: Varies
HIST LF: Inactive Solid Waste Facilities The database contains historical information and is no longer updated.		
	Date of Government Version: 03/01/1997 Date Data Arrived at EDR: 02/28/2003 Date Made Active in Reports: 03/06/2003 Number of Days to Update: 6	Source: Department of Natural Resources & Environment Telephone: 517-335-4034 Last EDR Contact: 02/28/2003 Next Scheduled EDR Contact: N/A Data Release Frequency: No Update Planned
INDIAN ODI: Report on the Status of Open Dumps on Indian Lands Location of open dumps on Indian land.		
	Date of Government Version: 12/31/1998 Date Data Arrived at EDR: 12/03/2007 Date Made Active in Reports: 01/24/2008 Number of Days to Update: 52	Source: Environmental Protection Agency Telephone: 703-308-8245 Last EDR Contact: 05/03/2013 Next Scheduled EDR Contact: 08/19/2013 Data Release Frequency: Varies
Local Lists of Hazardous waste / Contaminated Sites		
US CDL: Clandestine Drug Labs A listing of clandestine drug lab locations. The U.S. Department of Justice ("the Department") provides this web site as a public service. It contains addresses of some locations where law enforcement agencies reported they found chemicals or other items that indicated the presence of either clandestine drug laboratories or dumpsites. In most cases, the source of the entries is not the Department, and the Department has not verified the entry and does not guarantee its accuracy. Members of the public must verify the accuracy of all entries by, for example, contacting local law enforcement and local health departments.		

Date of Government Version: 11/14/2012	Source: Drug Enforcement Administration
Date Data Arrived at EDR: 12/11/2012	Telephone: 202-307-1000
Date Made Active in Reports: 02/15/2013	Last EDR Contact: 03/04/2013
Number of Days to Update: 66	Next Scheduled EDR Contact: 06/17/2013
	Data Release Frequency: Quarterly

DEL SHWS: Delisted List of Contaminated Sites

Sites that have been delisted or deleted from the List of Contaminated Sites. The available documentation for the site does not support it's listing or the site no longer meets criteria specified in rules.

Date of Government Version: 02/01/2013 Date Data Arrived at EDR: 02/01/2013 Date Made Active in Reports: 02/28/2013 Number of Days to Update: 27 Source: Department of Natural Resources & Environment Telephone: 517-373-9541 Last EDR Contact: 04/29/2013 Next Scheduled EDR Contact: 08/12/2013 Data Release Frequency: Varies

CDL: Clandestine Drug Lab Listing A listing of clandestine drug lab locations.

Date of Government Version: 10/20/2008 Date Data Arrived at EDR: 11/18/2008 Date Made Active in Reports: 11/21/2008 Number of Days to Update: 3 Source: Department of Community Health Telephone: 517-373-3740 Last EDR Contact: 04/29/2013 Next Scheduled EDR Contact: 08/12/2013 Data Release Frequency: Varies

US HIST CDL: National Clandestine Laboratory Register

A listing of clandestine drug lab locations. The U.S. Department of Justice ("the Department") provides this web site as a public service. It contains addresses of some locations where law enforcement agencies reported they found chemicals or other items that indicated the presence of either clandestine drug laboratories or dumpsites. In most cases, the source of the entries is not the Department, and the Department has not verified the entry and does not guarantee its accuracy. Members of the public must verify the accuracy of all entries by, for example, contacting local law enforcement and local health departments.

Date of Government Version: 09/01/2007 Date Data Arrived at EDR: 11/19/2008 Date Made Active in Reports: 03/30/2009 Number of Days to Update: 131

Source: Drug Enforcement Administration Telephone: 202-307-1000 Last EDR Contact: 03/23/2009 Next Scheduled EDR Contact: 06/22/2009 Data Release Frequency: No Update Planned

Local Land Records

LIENS 2: CERCLA Lien Information

A Federal CERCLA ('Superfund') lien can exist by operation of law at any site or property at which EPA has spent Superfund monies. These monies are spent to investigate and address releases and threatened releases of contamination. CERCLIS provides information as to the identity of these sites and properties.

Date of Government Version: 02/16/2012 Date Data Arrived at EDR: 03/26/2012 Date Made Active in Reports: 06/14/2012 Number of Days to Update: 80

Source: Environmental Protection Agency Telephone: 202-564-6023 Last EDR Contact: 04/29/2013 Next Scheduled EDR Contact: 08/12/2013 Data Release Frequency: Varies

LIENS: Lien List

An Environmental Lien is a charge, security, or encumbrance upon title to a property to secure the payment of a cost, damage, debt, obligation, or duty arising out of response actions, cleanup, or other remediation of hazardous substances or petroleum products upon a property, including (but not limited to) liens imposed pursuant to CERCLA 42 USC * 9607(1) and similar state or local laws. In other words: a lien placed upon a property's title due to an environmental condition

Date of Government Version: 12/03/2012 Date Data Arrived at EDR: 01/23/2013 Date Made Active in Reports: 02/28/2013 Number of Days to Update: 36

Source: Department of Natural Resources & Environment Telephone: 517-373-9837 Last EDR Contact: 04/26/2013 Next Scheduled EDR Contact: 08/05/2013 Data Release Frequency: Varies

Records of Emergency Release Reports

HMIRS: Hazardous Materials Information Reporting System

Hazardous Materials Incident Report System. HMIRS contains hazardous material spill incidents reported to DOT.

Date of Government Version: 12/31/2012	Source: U.S. Department of Transportation
Date Data Arrived at EDR: 01/03/2013	Telephone: 202-366-4555
Date Made Active in Reports: 02/27/2013	Last EDR Contact: 04/02/2013
Number of Days to Update: 55	Next Scheduled EDR Contact: 07/15/2013
	Data Release Frequency: Annually

PEAS: Pollution Emergency Alerting System

Environmental pollution emergencies reported to the Department of Environmental Quality such as tanker accidents, pipeline breaks, and release of reportable quantities of hazardous substances.

Date of Government Version: 12/31/2012	Source: Department of Natural Resources & Environment
Date Data Arrived at EDR: 01/10/2013	Telephone: 517-373-8427
Date Made Active in Reports: 02/28/2013	Last EDR Contact: 03/11/2013
Number of Days to Update: 49	Next Scheduled EDR Contact: 06/24/2013
	Data Release Frequency: Quarterly

Other Ascertainable Records

RCRA NonGen / NLR: RCRA - Non Generators

RCRAInfo is EPA's comprehensive information system, providing access to data supporting the Resource Conservation and Recovery Act (RCRA) of 1976 and the Hazardous and Solid Waste Amendments (HSWA) of 1984. The database includes selective information on sites which generate, transport, store, treat and/or dispose of hazardous waste as defined by the Resource Conservation and Recovery Act (RCRA). Non-Generators do not presently generate hazardous waste.

Date of Government Version: 02/12/2013	Source: Environmental Protection Agency
Date Data Arrived at EDR: 02/15/2013	Telephone: 312-886-6186
Date Made Active in Reports: 02/27/2013	Last EDR Contact: 05/02/2013
Number of Days to Update: 12	Next Scheduled EDR Contact: 07/15/2013
	Data Release Frequency: Varies

DOT OPS: Incident and Accident Data

Department of Transporation, Office of Pipeline Safety Incident and Accident data.

Date of Government Version: 07/31/2012	Source: Department of Transporation, Office of Pipeline Safety
Date Data Arrived at EDR: 08/07/2012	Telephone: 202-366-4595
Date Made Active in Reports: 09/18/2012	Last EDR Contact: 02/05/2013
Number of Days to Update: 42	Next Scheduled EDR Contact: 05/20/2013
	Data Release Frequency: Varies

DOD: Department of Defense Sites

This data set consists of federally owned or administered lands, administered by the Department of Defense, that have any area equal to or greater than 640 acres of the United States, Puerto Rico, and the U.S. Virgin Islands.

Date of Government Version: 12/31/2005 Date Data Arrived at EDR: 11/10/2006 Date Made Active in Reports: 01/11/2007 Number of Days to Update: 62 Source: USGS Telephone: 888-275-8747 Last EDR Contact: 04/19/2013 Next Scheduled EDR Contact: 07/29/2013 Data Release Frequency: Semi-Annually

FUDS: Formerly Used Defense Sites

The listing includes locations of Formerly Used Defense Sites properties where the US Army Corps of Engineers is actively working or will take necessary cleanup actions.

Date of Government Version: 12/31/2011
Date Data Arrived at EDR: 02/26/2013
Date Made Active in Reports: 03/13/2013
Number of Days to Update: 15

Source: U.S. Army Corps of Engineers Telephone: 202-528-4285 Last EDR Contact: 03/11/2013 Next Scheduled EDR Contact: 06/24/2013 Data Release Frequency: Varies

CONSENT: Superfund (CERCLA) Consent Decrees

Major legal settlements that establish responsibility and standards for cleanup at NPL (Superfund) sites. Released periodically by United States District Courts after settlement by parties to litigation matters.

Date of Government Version: 12/31/2011	Source: Department of Justice, Consent Decree Library
Date Data Arrived at EDR: 01/15/2013	Telephone: Varies
Date Made Active in Reports: 03/13/2013	Last EDR Contact: 04/01/2013
Number of Days to Update: 57	Next Scheduled EDR Contact: 07/15/2013
	Data Release Frequency: Varies

ROD: Records Of Decision

Record of Decision. ROD documents mandate a permanent remedy at an NPL (Superfund) site containing technical and health information to aid in the cleanup.

Date of Government Version: 12/18/2012 Date Data Arrived at EDR: 03/13/2013 Date Made Active in Reports: 04/12/2013 Number of Days to Update: 30 Source: EPA Telephone: 703-416-0223 Last EDR Contact: 03/13/2013 Next Scheduled EDR Contact: 06/24/2013 Data Release Frequency: Annually

UMTRA: Uranium Mill Tailings Sites

Uranium ore was mined by private companies for federal government use in national defense programs. When the mills shut down, large piles of the sand-like material (mill tailings) remain after uranium has been extracted from the ore. Levels of human exposure to radioactive materials from the piles are low; however, in some cases tailings were used as construction materials before the potential health hazards of the tailings were recognized.

Date of Government Version: 09/14/2010 Date Data Arrived at EDR: 10/07/2011 Date Made Active in Reports: 03/01/2012 Number of Days to Update: 146	Source: Department of Energy Telephone: 505-845-0011 Last EDR Contact: 02/25/2013 Next Scheduled EDR Contact: 06/10/2013 Data Release Frequency: Varies
US MINES: Mines Master Index File Contains all mine identification numbers issue violation information.	ed for mines active or opened since 1971. The data also includes
Date of Government Version: 08/18/2011 Date Data Arrived at EDR: 09/08/2011 Date Made Active in Reports: 09/29/2011 Number of Days to Update: 21	Source: Department of Labor, Mine Safety and Health Administration Telephone: 303-231-5959 Last EDR Contact: 03/06/2013 Next Scheduled EDR Contact: 06/17/2013 Data Release Frequency: Semi-Annually
TRIS: Toxic Chemical Release Inventory System Toxic Release Inventory System. TRIS identi Iand in reportable quantities under SARA Title	fies facilities which release toxic chemicals to the air, water and e III Section 313.
Date of Government Version: 12/31/2009 Date Data Arrived at EDR: 09/01/2011 Date Made Active in Reports: 01/10/2012 Number of Days to Update: 131	Source: EPA Telephone: 202-566-0250 Last EDR Contact: 02/26/2013 Next Scheduled EDR Contact: 06/10/2013 Data Release Frequency: Annually
	es manufacturers and importers of chemical substances included on the includes data on the production volume of these substances by plant
Date of Government Version: 12/31/2006 Date Data Arrived at EDR: 09/29/2010 Date Made Active in Reports: 12/02/2010 Number of Days to Update: 64	Source: EPA Telephone: 202-260-5521 Last EDR Contact: 03/28/2013 Next Scheduled EDR Contact: 07/08/2013 Data Release Frequency: Every 4 Years
FTTS tracks administrative cases and pestici	ederal Insecticide, Fungicide, & Rodenticide Act)/TSCA (Toxic Substances Control Act) de enforcement actions and compliance activities related to FIFRA, d Community Right-to-Know Act). To maintain currency, EDR contacts the
Date of Government Version: 04/09/2009 Date Data Arrived at EDR: 04/16/2009 Date Made Active in Reports: 05/11/2009 Number of Days to Update: 25	Source: EPA/Office of Prevention, Pesticides and Toxic Substances Telephone: 202-566-1667 Last EDR Contact: 02/25/2013 Next Scheduled EDR Contact: 06/10/2013 Data Release Frequency: Quarterly
FTTS INSP: FIFRA/ TSCA Tracking System - FIF A listing of FIFRA/TSCA Tracking System (F	RA (Federal Insecticide, Fungicide, & Rodenticide Act)/TSCA (Toxic Substances Control Act) TTS) inspections and enforcements.
Date of Government Version: 04/09/2009 Date Data Arrived at EDR: 04/16/2009 Date Made Active in Reports: 05/11/2009 Number of Days to Update: 25	Source: EPA Telephone: 202-566-1667 Last EDR Contact: 02/25/2013 Next Scheduled EDR Contact: 06/10/2013 Data Release Frequency: Quarterly

HIST FTTS: FIFRA/TSCA Tracking System Administrative Case Listing

A complete administrative case listing from the FIFRA/TSCA Tracking System (FTTS) for all ten EPA regions. The information was obtained from the National Compliance Database (NCDB). NCDB supports the implementation of FIFRA (Federal Insecticide, Fungicide, and Rodenticide Act) and TSCA (Toxic Substances Control Act). Some EPA regions are now closing out records. Because of that, and the fact that some EPA regions are not providing EPA Headquarters with updated records, it was decided to create a HIST FTTS database. It included records that may not be included in the newer FTTS database updates. This database is no longer updated.

Date of Government Version: 10/19/2006	Source: Environmental Protection Agency
Date Data Arrived at EDR: 03/01/2007	Telephone: 202-564-2501
Date Made Active in Reports: 04/10/2007	Last EDR Contact: 12/17/2007
Number of Days to Update: 40	Next Scheduled EDR Contact: 03/17/2008
	Data Release Frequency: No Update Planned

HIST FTTS INSP: FIFRA/TSCA Tracking System Inspection & Enforcement Case Listing

A complete inspection and enforcement case listing from the FIFRA/TSCA Tracking System (FTTS) for all ten EPA regions. The information was obtained from the National Compliance Database (NCDB). NCDB supports the implementation of FIFRA (Federal Insecticide, Fungicide, and Rodenticide Act) and TSCA (Toxic Substances Control Act). Some EPA regions are now closing out records. Because of that, and the fact that some EPA regions are not providing EPA Headquarters with updated records, it was decided to create a HIST FTTS database. It included records that may not be included in the newer FTTS database updates. This database is no longer updated.

Date of Government Version: 10/19/2006	Source: Environmental Protection Agency
Date Data Arrived at EDR: 03/01/2007	Telephone: 202-564-2501
Date Made Active in Reports: 04/10/2007	Last EDR Contact: 12/17/2008
Number of Days to Update: 40	Next Scheduled EDR Contact: 03/17/2008
	Data Release Frequency: No Update Planned

SSTS: Section 7 Tracking Systems

Section 7 of the Federal Insecticide, Fungicide and Rodenticide Act, as amended (92 Stat. 829) requires all registered pesticide-producing establishments to submit a report to the Environmental Protection Agency by March 1st each year. Each establishment must report the types and amounts of pesticides, active ingredients and devices being produced, and those having been produced and sold or distributed in the past year.

Date of Government Version: 12/31/2009 Date Data Arrived at EDR: 12/10/2010 Date Made Active in Reports: 02/25/2011 Number of Days to Update: 77 Source: EPA Telephone: 202-564-4203 Last EDR Contact: 04/29/2013 Next Scheduled EDR Contact: 08/12/2013 Data Release Frequency: Annually

ICIS: Integrated Compliance Information System

The Integrated Compliance Information System (ICIS) supports the information needs of the national enforcement and compliance program as well as the unique needs of the National Pollutant Discharge Elimination System (NPDES) program.

Date of Government Version: 07/20/2011 Date Data Arrived at EDR: 11/10/2011 Date Made Active in Reports: 01/10/2012 Number of Days to Update: 61 Source: Environmental Protection Agency Telephone: 202-564-5088 Last EDR Contact: 04/15/2013 Next Scheduled EDR Contact: 07/29/2013 Data Release Frequency: Quarterly

PADS: PCB Activity Database System

PCB Activity Database. PADS Identifies generators, transporters, commercial storers and/or brokers and disposers of PCB's who are required to notify the EPA of such activities.

Date of Government Version: 11/01/2010	Source: EPA
Date Data Arrived at EDR: 11/10/2010	Telephone: 202-566-0500
Date Made Active in Reports: 02/16/2011	Last EDR Contact: 04/19/2013
Number of Days to Update: 98	Next Scheduled EDR Contact: 07/29/2013
	Data Release Frequency: Annually

MLTS: Material Licensing Tracking System

MLTS is maintained by the Nuclear Regulatory Commission and contains a list of approximately 8,100 sites which possess or use radioactive materials and which are subject to NRC licensing requirements. To maintain currency, EDR contacts the Agency on a quarterly basis.

Date of Government Version: 06/21/2011	Source: Nuclear Regulatory Commission
Date Data Arrived at EDR: 07/15/2011	Telephone: 301-415-7169
Date Made Active in Reports: 09/13/2011	Last EDR Contact: 03/11/2013
Number of Days to Update: 60	Next Scheduled EDR Contact: 06/24/2013
	Data Release Frequency: Quarterly

RADINFO: Radiation Information Database

The Radiation Information Database (RADINFO) contains information about facilities that are regulated by U.S. Environmental Protection Agency (EPA) regulations for radiation and radioactivity.

Date of Government Version: 01/08/2013
Date Data Arrived at EDR: 01/09/2013
Date Made Active in Reports: 04/12/2013
Number of Days to Update: 93

Source: Environmental Protection Agency Telephone: 202-343-9775 Last EDR Contact: 04/11/2013 Next Scheduled EDR Contact: 07/22/2013 Data Release Frequency: Quarterly

FINDS: Facility Index System/Facility Registry System

Facility Index System. FINDS contains both facility information and 'pointers' to other sources that contain more detail. EDR includes the following FINDS databases in this report: PCS (Permit Compliance System), AIRS (Aerometric Information Retrieval System), DOCKET (Enforcement Docket used to manage and track information on civil judicial enforcement cases for all environmental statutes), FURS (Federal Underground Injection Control), C-DOCKET (Criminal Docket System used to track criminal enforcement actions for all environmental statutes), FFIS (Federal Facilities Information System), STATE (State Environmental Laws and Statutes), and PADS (PCB Activity Data System).

Date of Government Version: 10/23/2011 Date Data Arrived at EDR: 12/13/2011 Date Made Active in Reports: 03/01/2012 Number of Days to Update: 79

Source: EPA Telephone: (312) 353-2000 Last EDR Contact: 03/12/2013 Next Scheduled EDR Contact: 06/24/2013 Data Release Frequency: Quarterly

RAATS: RCRA Administrative Action Tracking System

RCRA Administration Action Tracking System. RAATS contains records based on enforcement actions issued under RCRA pertaining to major violators and includes administrative and civil actions brought by the EPA. For administration actions after September 30, 1995, data entry in the RAATS database was discontinued. EPA will retain a copy of the database for historical records. It was necessary to terminate RAATS because a decrease in agency resources made it impossible to continue to update the information contained in the database.

Date of Government Version: 04/17/1995 Date Data Arrived at EDR: 07/03/1995 Date Made Active in Reports: 08/07/1995 Number of Days to Update: 35

Source: EPA Telephone: 202-564-4104 Last EDR Contact: 06/02/2008 Next Scheduled EDR Contact: 09/01/2008 Data Release Frequency: No Update Planned

RMP: Risk Management Plans

When Congress passed the Clean Air Act Amendments of 1990, it required EPA to publish regulations and guidance for chemical accident prevention at facilities using extremely hazardous substances. The Risk Management Program Rule (RMP Rule) was written to implement Section 112(r) of these amendments. The rule, which built upon existing industry codes and standards, requires companies of all sizes that use certain flammable and toxic substances to develop a Risk Management Program, which includes a(n): Hazard assessment that details the potential effects of an accidental release, an accident history of the last five years, and an evaluation of worst-case and alternative accidental releases; Prevention program that includes safety precautions and maintenance, monitoring, and employee training measures; and Emergency response program that spells out emergency health care, employee training measures and procedures for informing the public and response agencies (e.g the fire department) should an accident occur.

Date of Government Version: 05/08/2012 Date Data Arrived at EDR: 05/25/2012 Date Made Active in Reports: 07/10/2012 Number of Days to Update: 46 Source: Environmental Protection Agency Telephone: 202-564-8600 Last EDR Contact: 04/29/2013 Next Scheduled EDR Contact: 08/12/2013 Data Release Frequency: Varies

BRS: Biennial Reporting System

The Biennial Reporting System is a national system administered by the EPA that collects data on the generation and management of hazardous waste. BRS captures detailed data from two groups: Large Quantity Generators (LQG) and Treatment, Storage, and Disposal Facilities.

Date of Government Version: 12/31/2011	Source: EPA/NTIS
Date Data Arrived at EDR: 02/26/2013	Telephone: 800-424-9346
Date Made Active in Reports: 04/19/2013	Last EDR Contact: 02/26/2013
Number of Days to Update: 52	Next Scheduled EDR Contact: 06/10/2013
	Data Release Frequency: Biennially

UIC: Underground Injection Wells Database

A listing of underground injection well locations. The UIC Program is responsible for regulating the construction, operation, permitting, and closure of injection wells that place fluids underground for storage or disposal.

Date of Government Version: 01/30/2013 Date Data Arrived at EDR: 01/31/2013 Date Made Active in Reports: 02/28/2013 Number of Days to Update: 28 Source: Department of Natural Resources & Environment Telephone: 517-241-1515 Last EDR Contact: 04/29/2013 Next Scheduled EDR Contact: 08/12/2013 Data Release Frequency: Varies

DRYCLEANERS: Drycleaning Establishments A listing of drycleaning facilities in Michigan.

> Date of Government Version: 10/22/2012 Date Data Arrived at EDR: 10/24/2012 Date Made Active in Reports: 11/28/2012 Number of Days to Update: 35

Source: Department of Natural Resources & Environment Telephone: 517-335-4586 Last EDR Contact: 04/19/2013 Next Scheduled EDR Contact: 08/05/2013 Data Release Frequency: Annually

NPDES: List of Active NPDES Permits

General information regarding NPDES (National Pollutant Discharge Elimination System) permits and NPDES Storm Water permits.

Date of Government Version: 01/08/2013 Date Data Arrived at EDR: 01/09/2013 Date Made Active in Reports: 02/28/2013 Number of Days to Update: 50 Source: Department of Natural Resources & Environment Telephone: 517-241-1300 Last EDR Contact: 04/10/2013 Next Scheduled EDR Contact: 07/22/2013 Data Release Frequency: Varies

AIRS: Permit and Emissions Inventory Data Permit and emissions inventory data.

Date of Government Version: 01/09/2013 Date Data Arrived at EDR: 01/10/2013 Date Made Active in Reports: 03/05/2013 Number of Days to Update: 54 Source: Department of Natural Resources & Environment Telephone: 517-373-7074 Last EDR Contact: 03/25/2013 Next Scheduled EDR Contact: 07/08/2013 Data Release Frequency: Varies

BEA: BASELINE ENVIRONMENTAL ASSESSMENT DATABASE

A Baseline Environmental Assessment (BEA) allows people to purchase or begin operating at a facility without being held liable for existing contamination. BEAs are used to gather enough information about the property being transferred so that existing contamination can be distinguished from any new releases that might occur after the new owner or operator takes over the property.

Date of Government Version: 02/25/2013SourDate Data Arrived at EDR: 02/26/2013TeleDate Made Active in Reports: 04/02/2013LastNumber of Days to Update: 35Next

Source: Department of Natural Resources & Environment Telephone: 517-373-9541 Last EDR Contact: 02/18/2013 Next Scheduled EDR Contact: 06/03/2013 Data Release Frequency: Semi-Annually

INDIAN RESERV: Indian Reservations

This map layer portrays Indian administered lands of the United States that have any area equal to or greater than 640 acres.

Date of Government Version: 12/31/2005	Source: USGS
Date Data Arrived at EDR: 12/08/2006	Telephone: 202-208-3710
Date Made Active in Reports: 01/11/2007	Last EDR Contact: 04/19/2013
Number of Days to Update: 34	Next Scheduled EDR Contact: 07/29/2013
	Data Release Frequency: Semi-Annually

SCRD DRYCLEANERS: State Coalition for Remediation of Drycleaners Listing

The State Coalition for Remediation of Drycleaners was established in 1998, with support from the U.S. EPA Office of Superfund Remediation and Technology Innovation. It is comprised of representatives of states with established drycleaner remediation programs. Currently the member states are Alabama, Connecticut, Florida, Illinois, Kansas, Minnesota, Missouri, North Carolina, Oregon, South Carolina, Tennessee, Texas, and Wisconsin.

Date of Government Version: 03/07/2011 Date Data Arrived at EDR: 03/09/2011 Date Made Active in Reports: 05/02/2011 Number of Days to Update: 54 Source: Environmental Protection Agency Telephone: 615-532-8599 Last EDR Contact: 05/06/2013 Next Scheduled EDR Contact: 08/05/2013 Data Release Frequency: Varies

US AIRS MINOR: Air Facility System Data A listing of minor source facilities.

> Date of Government Version: 11/15/2012 Date Data Arrived at EDR: 11/16/2012 Date Made Active in Reports: 02/15/2013 Number of Days to Update: 91

Source: EPA Telephone: 202-564-5962 Last EDR Contact: 04/01/2013 Next Scheduled EDR Contact: 07/15/2013 Data Release Frequency: Annually

EPA WATCH LIST: EPA WATCH LIST

EPA maintains a "Watch List" to facilitate dialogue between EPA, state and local environmental agencies on enforcement matters relating to facilities with alleged violations identified as either significant or high priority. Being on the Watch List does not mean that the facility has actually violated the law only that an investigation by EPA or a state or local environmental agency has led those organizations to allege that an unproven violation has in fact occurred. Being on the Watch List does not represent a higher level of concern regarding the alleged violations that were detected, but instead indicates cases requiring additional dialogue between EPA, state and local agencies - primarily because of the length of time the alleged violation has gone unaddressed or unresolved.

Date of Government Version: 07/31/2012 Date Data Arrived at EDR: 08/13/2012 Date Made Active in Reports: 09/18/2012 Number of Days to Update: 36 Source: Environmental Protection Agency Telephone: 617-520-3000 Last EDR Contact: 02/12/2013 Next Scheduled EDR Contact: 05/27/2013 Data Release Frequency: Quarterly

US FIN ASSUR: Financial Assurance Information

All owners and operators of facilities that treat, store, or dispose of hazardous waste are required to provide proof that they will have sufficient funds to pay for the clean up, closure, and post-closure care of their facilities.

Date of Government Version: 11/20/2012 Date Data Arrived at EDR: 11/30/2012 Date Made Active in Reports: 02/27/2013 Number of Days to Update: 89	Source: Environmental Protection Agency Telephone: 202-566-1917 Last EDR Contact: 02/19/2013 Next Scheduled EDR Contact: 06/03/2013 Data Release Frequency: Quarterly
PCB TRANSFORMER: PCB Transformer Registra The database of PCB transformer registration	tion Database s that includes all PCB registration submittals.
Date of Government Version: 02/01/2011 Date Data Arrived at EDR: 10/19/2011 Date Made Active in Reports: 01/10/2012 Number of Days to Update: 83	Source: Environmental Protection Agency Telephone: 202-566-0517 Last EDR Contact: 05/03/2013 Next Scheduled EDR Contact: 08/12/2013 Data Release Frequency: Varies

COAL ASH: Coal Ash Disposal Sites

Coal fired power plants in Southeast Michigan that have coal ash handling on site.

Date of Government Version: 04/21/2011	Source: Department of Natural Resources & Environment
Date Data Arrived at EDR: 04/21/2011	Telephone: 586-753-3754
Date Made Active in Reports: 05/13/2011	Last EDR Contact: 04/08/2013
Number of Days to Update: 22	Next Scheduled EDR Contact: 07/22/2013
	Data Release Frequency: Varies

COAL ASH DOE: Sleam-Electric Plan Operation Data

A listing of power plants that store ash in surface ponds.

Date of Government Version: 12/31/2005	
Date Data Arrived at EDR: 08/07/2009	
Date Made Active in Reports: 10/22/2009	
Number of Days to Update: 76	

Source: Department of Energy Telephone: 202-586-8719 Last EDR Contact: 04/18/2013 Next Scheduled EDR Contact: 07/29/2013 Data Release Frequency: Varies

COAL ASH EPA: Coal Combustion Residues Surface Impoundments List

A listing of coal combustion residues surface impoundments with high hazard potential ratings.

Date of Government Version: 08/17/2010	Source: Environmental Protection Agency
Date Data Arrived at EDR: 01/03/2011	Telephone: N/A
Date Made Active in Reports: 03/21/2011	Last EDR Contact: 03/15/2013
Number of Days to Update: 77	Next Scheduled EDR Contact: 06/24/2013
	Data Release Frequency: Varies

Financial Assurance 1: Financial Assurance Information Listing Financial assurance information.

Date of Government Version: 01/08/2013	Source: Department of Natural Resources & Environment
Date Data Arrived at EDR: 01/10/2013	Telephone: 517-335-6610
Date Made Active in Reports: 02/28/2013	Last EDR Contact: 04/08/2013
Number of Days to Update: 49	Next Scheduled EDR Contact: 07/22/2013
	Data Release Frequency: Varies

WDS: Waste Data System

The Waste Data System (WDS) tracks activities at facilities regulated by the Solid Waste, Scrap Tire, Hazardous Waste, and Liquid Industrial Waste programs.

Date of Government Version: 02/15/2013 Date Data Arrived at EDR: 02/15/2013 Date Made Active in Reports: 02/28/2013 Number of Days to Update: 13 Source: Department oF Natural Resources & Environment Telephone: 517-373-9875 Last EDR Contact: 02/15/2013 Next Scheduled EDR Contact: 06/10/2013 Data Release Frequency: Quarterly

US AIRS (AFS): Aerometric Information Retrieval System Facility Subsystem (AFS)

The database is a sub-system of Aerometric Information Retrieval System (AIRS). AFS contains compliance data on air pollution point sources regulated by the U.S. EPA and/or state and local air regulatory agencies. This information comes from source reports by various stationary sources of air pollution, such as electric power plants, steel mills, factories, and universities, and provides information about the air pollutants they produce. Action, air program, air program pollutant, and general level plant data. It is used to track emissions and compliance data from industrial plants.

Date of Government Version: 11/15/2012 Date Data Arrived at EDR: 11/16/2012 Date Made Active in Reports: 02/15/2013 Number of Days to Update: 91 Source: EPA Telephone: 202-564-5962 Last EDR Contact: 04/01/2013 Next Scheduled EDR Contact: 07/15/2013 Data Release Frequency: Annually

2020 COR ACTION: 2020 Corrective Action Program List

The EPA has set ambitious goals for the RCRA Corrective Action program by creating the 2020 Corrective Action Universe. This RCRA cleanup baseline includes facilities expected to need corrective action. The 2020 universe contains a wide variety of sites. Some properties are heavily contaminated while others were contaminated but have since been cleaned up. Still others have not been fully investigated yet, and may require little or no remediation. Inclusion in the 2020 Universe does not necessarily imply failure on the part of a facility to meet its RCRA obligations.

Date of Government Version: 11/11/2011 Date Data Arrived at EDR: 05/18/2012 Date Made Active in Reports: 05/25/2012 Number of Days to Update: 7 Source: Environmental Protection Agency Telephone: 703-308-4044 Last EDR Contact: 02/15/2013 Next Scheduled EDR Contact: 05/27/2013 Data Release Frequency: Varies

Financial Assurance 2: Financial Assurance Information Listing

A listing of financial assurance information for solid waste facilities. Financial assurance is intended to ensure that resources are available to pay for the cost of closure, post-closure care, and corrective measures if the owner or operator of a regulated facility is unable or unwilling to pay.

Date of Government Version: 01/05/2011Source: Department of Natural Resources & EnvironmentDate Data Arrived at EDR: 01/07/2011Telephone: 517-335-4034Date Made Active in Reports: 02/14/2011Last EDR Contact: 04/01/2013Number of Days to Update: 38Next Scheduled EDR Contact: 07/15/2013Data Release Frequency: Varies

PRP: Potentially Responsible Parties

A listing of verified Potentially Responsible Parties

Date of Government Version: 12/02/2012	Source: EPA
Date Data Arrived at EDR: 01/03/2013	Telephone: 202-564-6023
Date Made Active in Reports: 03/13/2013	Last EDR Contact: 04/04/2013
Number of Days to Update: 69	Next Scheduled EDR Contact: 07/15/2013
	Data Release Frequency: Quarterly

FEDLAND: Federal and Indian Lands

Federally and Indian administrated lands of the United States. Lands included are administrated by: Army Corps of Engineers, Bureau of Reclamation, National Wild and Scenic River, National Wildlife Refuge, Public Domain Land, Wilderness, Wilderness Study Area, Wildlife Management Area, Bureau of Indian Affairs, Bureau of Land Management, Department of Justice, Forest Service, Fish and Wildlife Service, National Park Service.

Date of Government Version: 12/31/2005 Date Data Arrived at EDR: 02/06/2006 Date Made Active in Reports: 01/11/2007 Number of Days to Update: 339 Source: U.S. Geological Survey Telephone: 888-275-8747 Last EDR Contact: 04/19/2013 Next Scheduled EDR Contact: 07/29/2013 Data Release Frequency: N/A

EDR HIGH RISK HISTORICAL RECORDS

EDR Exclusive Records

EDR MGP: EDR Proprietary Manufactured Gas Plants

The EDR Proprietary Manufactured Gas Plant Database includes records of coal gas plants (manufactured gas plants) compiled by EDR's researchers. Manufactured gas sites were used in the United States from the 1800's to 1950's to produce a gas that could be distributed and used as fuel. These plants used whale oil, rosin, coal, or a mixture of coal, oil, and water that also produced a significant amount of waste. Many of the byproducts of the gas production, such as coal tar (oily waste containing volatile and non-volatile chemicals), sludges, oils and other compounds are potentially hazardous to human health and the environment. The byproduct from this process was frequently disposed of directly at the plant site and can remain or spread slowly, serving as a continuous source of soil and groundwater contamination.

Date of Government Version: N/A Date Data Arrived at EDR: N/A Date Made Active in Reports: N/A Number of Days to Update: N/A Source: EDR, Inc. Telephone: N/A Last EDR Contact: N/A Next Scheduled EDR Contact: N/A Data Release Frequency: No Update Planned

EDR US Hist Auto Stat: EDR Exclusive Historic Gas Stations

EDR has searched selected national collections of business directories and has collected listings of potential gas station/filling station/service station sites that were available to EDR researchers. EDR's review was limited to those categories of sources that might, in EDR's opinion, include gas station/filling station/service station establishments. The categories reviewed included, but were not limited to gas, gas station, gasoline station, filling station, auto, automobile repair, auto service station, service station, etc. This database falls within a category of information EDR classifies as "High Risk Historical Records", or HRHR. EDR's HRHR effort presents unique and sometimes proprietary data about past sites and operations that typically create environmental concerns, but may not show up in current government records searches.

Date of Government Version: N/A Date Data Arrived at EDR: N/A Date Made Active in Reports: N/A Number of Days to Update: N/A Source: EDR, Inc. Telephone: N/A Last EDR Contact: N/A Next Scheduled EDR Contact: N/A Data Release Frequency: Varies

EDR US Hist Cleaners: EDR Exclusive Historic Dry Cleaners

EDR has searched selected national collections of business directories and has collected listings of potential dry cleaner sites that were available to EDR researchers. EDR's review was limited to those categories of sources that might, in EDR's opinion, include dry cleaning establishments. The categories reviewed included, but were not limited to dry cleaners, cleaners, laundry, laundromat, cleaning/laundry, wash & dry etc. This database falls within a category of information EDR classifies as "High Risk Historical Records", or HRHR. EDR's HRHR effort presents unique and sometimes proprietary data about past sites and operations that typically create environmental concerns, but may not show up in current government records searches.

Date of Government Version: N/A Date Data Arrived at EDR: N/A Date Made Active in Reports: N/A Number of Days to Update: N/A Source: EDR, Inc. Telephone: N/A Last EDR Contact: N/A Next Scheduled EDR Contact: N/A Data Release Frequency: Varies

EDR US Hist Auto Stat: EDR Proprietary Historic Gas Stations - Cole

Date of Government Version: N/A Date Data Arrived at EDR: N/A Date Made Active in Reports: N/A Number of Days to Update: N/A Source: N/A Telephone: N/A Last EDR Contact: N/A Next Scheduled EDR Contact: N/A Data Release Frequency: Varies

EDR US Hist Cleaners: EDR Proprietary Historic Dry Cleaners - Cole

Date of Government Version: N/A Date Data Arrived at EDR: N/A Date Made Active in Reports: N/A Number of Days to Update: N/A Source: N/A Telephone: N/A Last EDR Contact: N/A Next Scheduled EDR Contact: N/A Data Release Frequency: Varies

OTHER DATABASE(S)

Depending on the geographic area covered by this report, the data provided in these specialty databases may or may not be complete. For example, the existence of wetlands information data in a specific report does not mean that all wetlands in the area covered by the report are included. Moreover, the absence of any reported wetlands information does not necessarily mean that wetlands do not exist in the area covered by the report.

CT MANIFEST: Hazardous Waste Manifest Data Facility and manifest data. Manifest is a document that lists and tracks hazardous waste from the generator through transporters to a tsd facility. Date of Government Version: 02/18/2013 Source: Department of Energy & Environmental Protection Date Data Arrived at EDR: 02/18/2013 Telephone: 860-424-3375 Date Made Active in Reports: 03/21/2013 Last EDR Contact: 02/18/2013 Number of Days to Update: 31 Next Scheduled EDR Contact: 06/03/2013 Data Release Frequency: Annually NJ MANIFEST: Manifest Information Hazardous waste manifest information. Date of Government Version: 12/31/2011 Source: Department of Environmental Protection Date Data Arrived at EDR: 07/19/2012 Telephone: N/A Date Made Active in Reports: 08/28/2012 Last EDR Contact: 04/19/2013 Number of Days to Update: 40 Next Scheduled EDR Contact: 07/29/2013 Data Release Frequency: Annually NY MANIFEST: Facility and Manifest Data Manifest is a document that lists and tracks hazardous waste from the generator through transporters to a TSD facility. Date of Government Version: 02/01/2013 Source: Department of Environmental Conservation Date Data Arrived at EDR: 02/07/2013 Telephone: 518-402-8651 Date Made Active in Reports: 03/15/2013 Last EDR Contact: 02/07/2013 Number of Days to Update: 36 Next Scheduled EDR Contact: 05/20/2013 Data Release Frequency: Annually PA MANIFEST: Manifest Information Hazardous waste manifest information. Date of Government Version: 12/31/2011 Source: Department of Environmental Protection Date Data Arrived at EDR: 07/23/2012 Telephone: 717-783-8990 Date Made Active in Reports: 09/18/2012 Last EDR Contact: 04/23/2013 Next Scheduled EDR Contact: 08/05/2013 Number of Days to Update: 57 Data Release Frequency: Annually **RI MANIFEST: Manifest information** Hazardous waste manifest information Date of Government Version: 12/31/2011 Source: Department of Environmental Management Date Data Arrived at EDR: 06/22/2012 Telephone: 401-222-2797 Date Made Active in Reports: 07/31/2012 Last EDR Contact: 02/25/2013 Number of Days to Update: 39 Next Scheduled EDR Contact: 06/10/2013 Data Release Frequency: Annually

WI MANIFEST: Manifest Information Hazardous waste manifest information.

> Date of Government Version: 12/31/2011 Date Data Arrived at EDR: 07/19/2012 Date Made Active in Reports: 09/27/2012 Number of Days to Update: 70

Source: Department of Natural Resources Telephone: N/A Last EDR Contact: 03/18/2013 Next Scheduled EDR Contact: 07/01/2013 Data Release Frequency: Annually

Oil/Gas Pipelines: This data was obtained by EDR from the USGS in 1994. It is referred to by USGS as GeoData Digital Line Graphs from 1:100,000-Scale Maps. It was extracted from the transportation category including some oil, but primarily gas pipelines.

Electric Power Transmission Line Data Source: Rextag Strategies Corp. Telephone: (281) 769-2247

U.S. Electric Transmission and Power Plants Systems Digital GIS Data

Sensitive Receptors: There are individuals deemed sensitive receptors due to their fragile immune systems and special sensitivity to environmental discharges. These sensitive receptors typically include the elderly, the sick, and children. While the location of all sensitive receptors cannot be determined, EDR indicates those buildings and facilities - schools, daycares, hospitals, medical centers, and nursing homes - where individuals who are sensitive receptors are likely to be located.

AHA Hospitals: Source: American Hospital Association, Inc. Telephone: 312-280-5991 The database includes a listing of hospitals based on the American Hospital Association's annual survey of hospitals. Medical Centers: Provider of Services Listing Source: Centers for Medicare & Medicaid Services Telephone: 410-786-3000 A listing of hospitals with Medicare provider number, produced by Centers of Medicare & Medicaid Services, a federal agency within the U.S. Department of Health and Human Services. Nursing Homes Source: National Institutes of Health Telephone: 301-594-6248 Information on Medicare and Medicaid certified nursing homes in the United States. **Public Schools** Source: National Center for Education Statistics Telephone: 202-502-7300 The National Center for Education Statistics' primary database on elementary and secondary public education in the United States. It is a comprehensive, annual, national statistical database of all public elementary and secondary schools and school districts, which contains data that are comparable across all states. **Private Schools** Source: National Center for Education Statistics Telephone: 202-502-7300 The National Center for Education Statistics' primary database on private school locations in the United States. Daycare Centers: Day Care Centers, Group & Family Homes Source: Bureau of REgulatory Services Telephone: 517-373-8300

Flood Zone Data: This data, available in select counties across the country, was obtained by EDR in 2003 & 2011 from the Federal Emergency Management Agency (FEMA). Data depicts 100-year and 500-year flood zones as defined by FEMA.

NWI: National Wetlands Inventory. This data, available in select counties across the country, was obtained by EDR in 2002 and 2005 from the U.S. Fish and Wildlife Service.

State Wetlands Data: Wetlands Inventory

Source: Department of Natural Resources Telephone: 517-241-2254

Scanned Digital USGS 7.5' Topographic Map (DRG)

Source: United States Geologic Survey

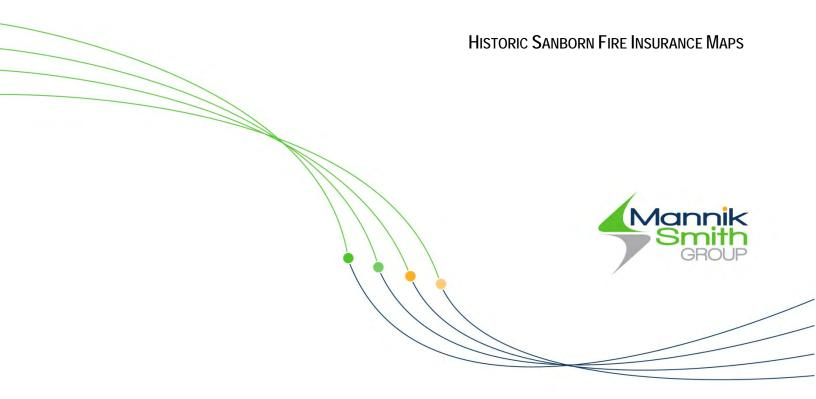
A digital raster graphic (DRG) is a scanned image of a U.S. Geological Survey topographic map. The map images

are made by scanning published paper maps on high-resolution scanners. The raster image

is georeferenced and fit to the Universal Transverse Mercator (UTM) projection.

STREET AND ADDRESS INFORMATION

© 2010 Tele Atlas North America, Inc. All rights reserved. This material is proprietary and the subject of copyright protection and other intellectual property rights owned by or licensed to Tele Atlas North America, Inc. The use of this material is subject to the terms of a license agreement. You will be held liable for any unauthorized copying or disclosure of this material.



Baker Commons

106 Packard Ann Arbor, MI 48104

Inquiry Number: 3598391.2 May 07, 2013

Certified Sanborn® Map Report



440 Wheelers Farms Road Milford, CT 06461 800.352.0050 www.edrnet.com

Certified Sanborn® Map Report

Site Name: Baker Commons 106 Packard Ann Arbor, MI 48104	Client Name: The Mannik & Smith Group 2365 Haggerty Road South Canton, MI 48188	EDR® Environmental Data Resources Inc
EDR Inquiry # 3598391.2	Contact: Michelle Henn	

The complete Sanborn Library collection has been searched by EDR, and fire insurance maps covering the target property location provided by The Mannik & Smith Group were identified for the years listed below. The certified Sanborn Library search results in this report can be authenticated by visiting www.edrnet.com/sanborn and entering the certification number. Only Environmental Data Resources Inc. (EDR) is authorized to grant rights for commercial reproduction of maps by Sanborn Library LLC, the copyright holder for the collection.

Certified Sanborn Results:

Site Name:	Baker Commons
Address:	106 Packard
City, State, Zip:	Ann Arbor, MI 48104
Cross Street:	
P.O. #	NA
Project:	E1720001 - Baker
Certification #	7926-414A-8DEE

Mans Provided

Maps Provided:	The Sanborn Library includes more than 1.2 million
1972	Sanborn fire insurance maps, which track historical property usage in approximately 12,000 American
1948	cities and towns. Collections searched:
1931	_
1925	Library of Congress
1916	University Publications of America
1908	EDR Private Collection
	The Sanborn Library LLC Since 1866™

Limited Permission To Make Copies

The Mannik & Smith Group (the client) is permitted to make up to THREE photocopies of this Sanborn Map transmittal and each fire insurance map accompanying this report solely for the limited use of its customer. No one other than the client is authorized to make copies. Upon request made directly to an EDR Account Executive, the client may be permitted to make a limited number of additional photocopies. This permission is conditioned upon compliance by the client, its customer and their agents with EDR's copyright policy; a copy of which is available upon request.

Disclaimer - Copyright and Trademark notice

This Report contains certain information obtained from a variety of public and other sources reasonably available to Environmental Data Resources, Inc. It cannot be concluded from this Report that coverage information for the target and surrounding properties does not exist from other sources. NO WARRANTY EXPRESSED OR IMPLIED, IS MADE WHATSOEVER IN CONNECTION WITH THIS REPORT. ENVIRONMENTAL DATA RESOURCES, INC. SPECIFICALLY DISCLAIMS THE MAKING OF ANY SUCH WARRANTIES, INCLUDING WITHOUT LIMITATION, MERCHANTABILITY OR FITNESS FOR A PARTICULAR USE OR PURPOSE. ALL RISK IS ASSUMED BY THE USER. IN NO EVENT SHALL ENVIRONMENTAL DATA RESOURCES, INC. BE LIABLE TO ANYONE, WHETHER ARISING OUT OF ERRORS OR OMISSIONS, NEGLIGENCE, ACCIDENT OR ANY OTHER CAUSE, FOR ANY LOSS OF DAMAGE, INCLUDING, WITHOUT LIMITATION, SPECIAL, INCIDENTAL CONSEQUENTIAL, OR EXEMPLARY DAMAGES. ANY LIABILITY ON THE PART OF ENVIRONMENTAL DATA RESOURCES, INC. IS STRICTLY LIMITED TO A REFUND OF THE AMOUNT PAID FOR THIS REPORT. Purchaser accepts this Report "AS IS". Any analyses, estimates, ratings, environmental risk levels or risk codes provided in this Report are provided for illustrative purposes only, and are not intended to provide, nor should they be interpreted as providing any facts regarding, or prediction or forecast of, any environmental risk for any property. Only a Phase I Environmental Site Assessment performed by an environmental professional can provide information regarding the environmental risk for any property. Additionally, the information provided in this Report is not to be construed as legal advice.

Copyright 2013 by Environmental Data Resources, Inc. All rights reserved. Reproduction in any media or format, in whole or in part, of any report or map of Environmental Data Resources, Inc., or its affiliates, is prohibited without prior written permission.

EDR and its logos (including Sanborn and Sanborn Map) are trademarks of Environmental Data Resources, Inc. or its affiliates. All other trademarks used herein are the property of their respective owners.

5/07/13

Sanborn® Library search results Certification # 7926-414A-8DEE

Sanborn Sheet Thumbnails

This Certified Sanborn Map Report is based upon the following Sanborn Fire Insurance map sheets.



1972 Source Sheets



Volume 1, Sheet 25

Volume 1, Sheet 26

Volume 1, Sheet 30









Volume 1, Sheet 25

Volume 1, Sheet 26

Volume 1, Sheet 30

1931 Source Sheets

Volume 1, Sheet 26

Volume 1, Sheet 30

Volume 1, Sheet 25

1925 Source Sheets








Volume 1, Sheet 23

Volume 1, Sheet 24

```
Volume 1, Sheet 27
```

1916 Source Sheets



Volume 1, Sheet 16

Volume 1, Sheet 17

1908 Source Sheets

Volume 1, Sheet 15





with

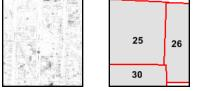
Volume 1, Sheet 13

Volume 1, Sheet 14

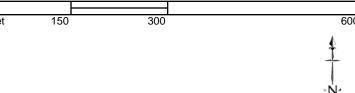
Volume 1, Sheet 15

1972 Certified Sanborn Map

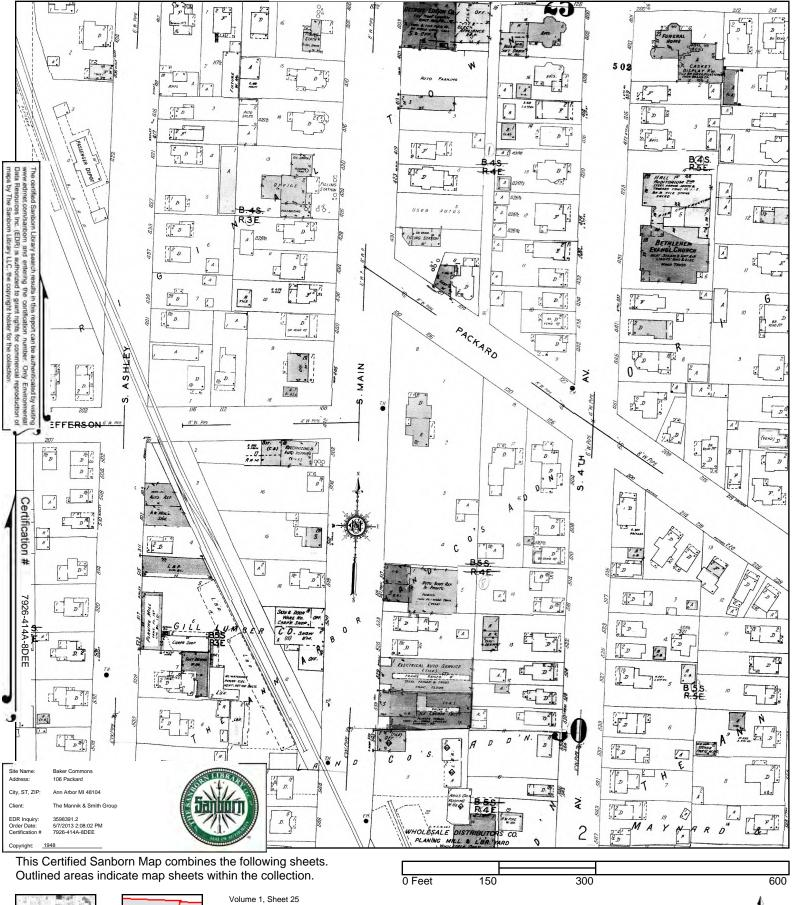










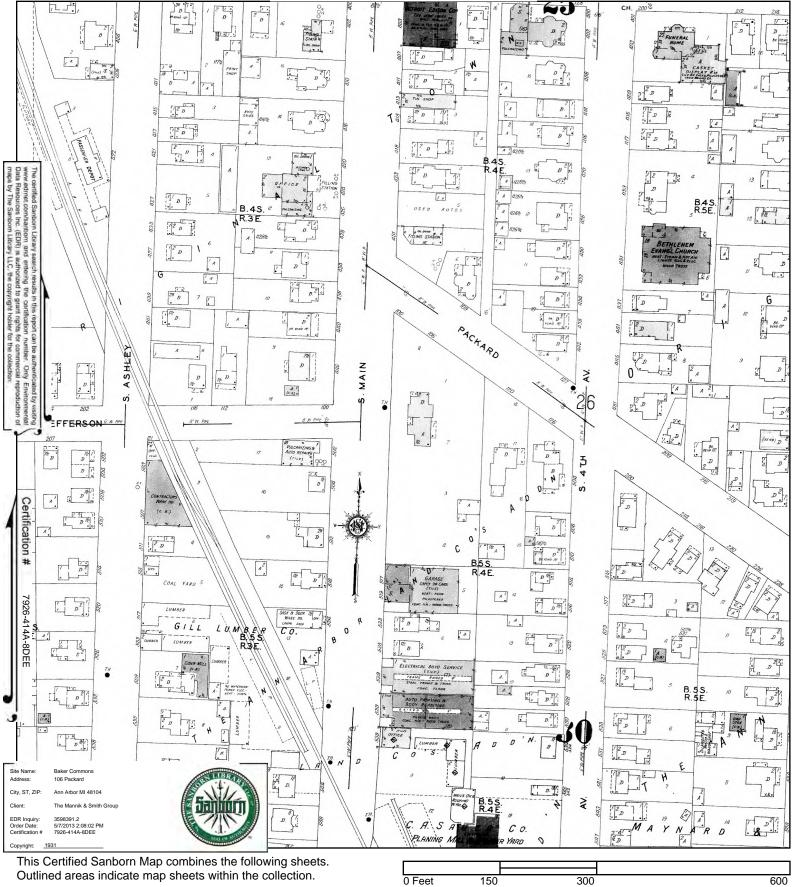
1948 Certified Sanborn Map






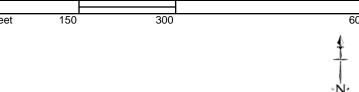


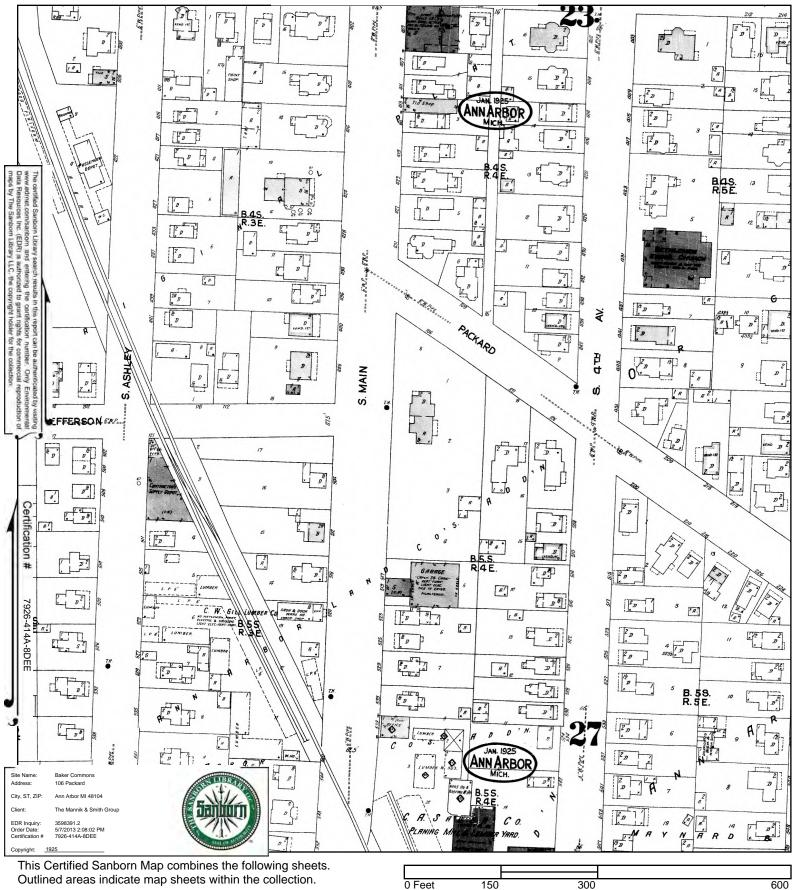







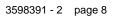













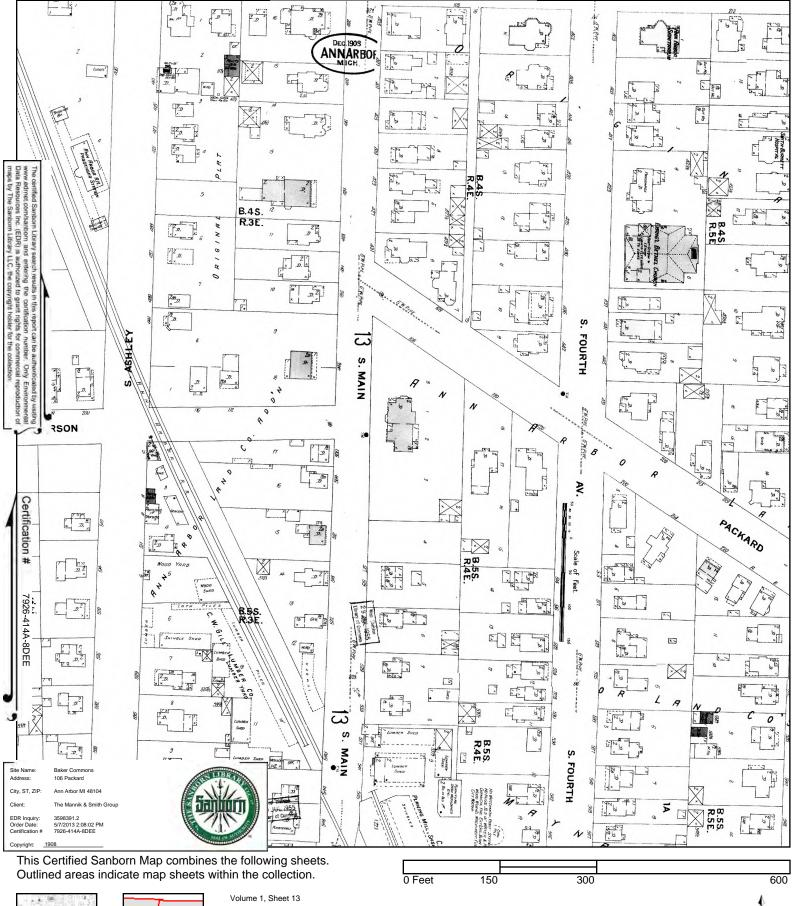
Ň










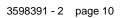






14

15



۰Ň

SECTION 10.8

Environmental Professional Profiles



ANDREW J. FOERG, C.P.G. SENIOR PROJECT MANAGER

EDUCATION

B.S., Geology, Wayne State University, 1984

CERTIFICATIONS

Certified Professional Geologist (CPG), American Institute of Professional Geologists (AIPG), #9977 Certified Professional Geologist (CPG), State of Kentucky, #1958 Registered Professional Geologist (RPG), State of Indiana, #1428 Certified Underground Storage Tank Professional (CP), State of Michigan, #613 Certified Lead Inspector/Risk Assessor, State of Michigan, MDCH, #P-04659 Licensed Lead Risk Assessor, State of Ohio, #LA-008582 Accredited Asbestos Inspector, State of Michigan, LARA, #A40959

PROFESSIONAL EDUCATION COURSES

Sampling Strategies and Statistics Training for Part 201 Cleanup Criteria, Michigan Department of Environmental Quality (MDEQ)
Risk Based Corrective Action, Foster Wheeler
40-Hour HAZWOPER Initial Health and Safety Training
8-Hour HAZWOPER Supervisor Health and Safety Training
8-Hour HAZWOPER Health and Safety Refresher
Management & Unions Serving Together (MUST) Safety Training Certified

PROFESSIONAL EXPERIENCE

DUE DILIGENCE

Environmental Due Diligence, National Automotive Dealership Program— Lead technical resource and client contact for Big 3 automotive manufacturer national dealership program. Managed National Dealership Program which involved expeditious evaluation (Phase I and II ESAs and environmental compliance surveys) of environmental due diligence issues at dealerships throughout the US. Also acted as project manager for numerous commercial and industrial investigation/remediation projects throughout the country.

Preliminary Site Investigations, Ohio Department of Transportation – Provided pre-construction investigation services for ODOT on I-75 interchange improvement project in northeastern Ohio. The investigations involved evaluation of potential environmental concerns that could affect proposed construction activities and subsurface evaluation of soils along proposed interchange improvement areas for the purpose of determining soil and groundwater handling procedures during construction. Activities included assessment of properties suspected of environmental impact along the corridor, selection of target areas for subsurface investigation and locating soil borings, collection of soil and groundwater samples in target areas and a comprehensive report of the results, including recommendations of soil and groundwater handling

Property Transactions, Environmental Due Diligence — Provided due diligence and property consulting for national housing developer. Projects ranged in size from 40 to 150 acres and included both brownfield and greenfield sites. Services included environmental assessments, remediation, geotechnical studies, groundwater

monitoring, UST removals/closures, construction testing, pre-demolition hazardous material surveys and abatement, demolition oversight and various engineering tasks.

Multi-Site Property Transactions, Environmental Due Diligence — Provided expedited due diligence and property consulting for an entity seeking to purchase a portfolio of high end sea food restaurants located in the eastern US from Michigan to Florida. The due diligence had to be completed within a six week timeframe. Activities included Phase Is at each of the sites and Phase IIs at approximately half of the sites. Significant challenges included a short (six weeks) due diligence period and access issues associated with assessing luxury establishments.

Site Acquisition, Environmental Due Diligence, — Provided Phase I and Phase II ESAs on multiple brownfield sites for urban school district in southeast Michigan. District is located in an area that has been developed since the late 1800's and several of the properties were formerly utilized for industrial purposes. Duties included Phase I ESAs, soil and groundwater sampling, Baseline Environmental Assessments/Due Care Plans, remediation and UST removal/closures.

LUST/UST

Multisite Project Management, Michigan — Certified UST professional, senior technical review and program manager for more than 350 retail petroleum facilities owned and operated by three major oil companies. Responsibilities included client communication, technical report review and signoff as Certified US professional. Project work included UST removals, initial abatement measures, site assessments, site investigations, corrective actions, and remediation.

Risk Based Site Closures, Michigan — Involved with the implementation of RBCA for commercial, industrial, municipal and educational clients to include risk assessment, exposure pathway determination, reporting, and closure. Supervised closures of more than 60 sites under RBCA. Attended MDEQ and ASTM training courses on RBCA.

REMEDIATION/BROWNFIELDS

Former Southfield Downs/Landfill Brownfield Redevelopment, Spring Haven, Southfield, Michigan — Performed due diligence and remediation services for the Brownfield redevelopment of a 50 acre mobile home park (Southfield Downs) that had been constructed over a former unregulated landfill. The redevelopment was performed by a leading national residential home builder. Due diligence and site characterization activities were complicated by access issues associated with the operating mobile home park. This project also involved a comprehensive hazardous material survey, the removal and closure of two underground storage tanks and the abandonment of three water supply wells. Remediation activities included asbestos abatement, hazardous material removal (miscellaneous paints, cleaners, fuel containers, refrigerant containing devices etc.), removal of over 50 fuel oil ASTs and sampling/characterization/disposal of eight electrical transformers. In addition, over 45,000 tons of waste materials were removed from 17 separate disposal cells and over 500,000 gallons of water entrained within the waste was removed. The redevelopment involved the construction of residential condominiums and for-sale homes.

UAW-GM Center for Human Resources, Detroit, Michigan - Designed and implemented remedial investigation of former industrial property on the banks of the Detroit River and negotiated MDEQ approved limited closure. Implemented and managed full time environmental health and safety monitoring program during the redevelopment of property into the UAW-GM Center for Human Resources. Program length exceeded two years and involved full time staff member monitoring of environmental conditions, rapid response to discovery of environmental issues, and a fugitive dust-monitoring network.

Roosevelt Refinery, Mount Pleasant, Michigan - Co-authored an Interim Remedial Action Plan for the former Roosevelt (Total) refinery located in Mt. Pleasant, Michigan. The site had been ranked as the second highest scoring Act 307 (Pre Act 451) site in Michigan. The IRAP involved a combination of deed restrictions, bioremediation, soil vapor extraction, excavation, engineered exposure barriers, sediment dredging and sheet pile barriers.

Former Herman Gardens Public Housing Development, Detroit, Michigan - Designed and implemented HUD Environmental Assessment and Construction Readiness Assessment for the former Herman Gardens Public Housing Development in Detroit, Michigan. The project site encompasses 139 acres and was demolished in the 1990s. The redevelopment of the site is considered the largest and most significant public housing project in the City. Project included focused geophysical, geotechnical and environmental characterization, Brownfield Support, MDEQ negotiations, remedial cost estimates and MSHDA financing support.

ASBESTOS/LEAD BASED PAINT

Detroit Housing Commission - Professional Services Contract for Industrial Hygiene and Environmental Services - Services consisted primarily of expedited Agency-Wide Asbestos Surveys andLead Based Paint Inspections/Risk Assessments on numerous multi-family (typically high rise buildings) developments and hundreds of scattered single family homes throughout Detroit. Subsequent to the abatement of identified regulated asbestos containing materials and/or lead based paint hazards, clearance testing was performed.

Confidential Redevelopment of 125 Unit Apartment Building in Detroit, Michigan –The building, located in the New Center area was originally constructed in the early 1900's and had been vacant for approximately 10 years. Due Diligence activities included Phase I and Phase II ESAs in accordance with MSHDA and HUD requirements. Asbestos and lead based paint activities included a comprehensive pre-renovation asbestos survey in accordance with NESHAP and a lead based paint inspection based on HUD's random statistical protocol. The work was complicated by the poor condition of the building's interior components and because it was determined that the building had actually been constructed in 2 separate phases.

Miscellaneous Residential, Commercial, Industrial and Educational Projects in Michigan and Ohio- Managed numerous asbestos and lead based paint projects for various clients in Michigan and Ohio. Projects were often associated with other due diligence activities and included one or more of the following services: asbestos surveys in accordance with NESHAP and or AHERA protocols; preparation of Operation and Maintenance or AHERA Management plans; lead based paint inspections and risk assessments in accordance with Michigan, Ohio, HUD and/or MSHDA protocols; development of abatement specifications; contractor procurement; abatement oversight/air sampling; and, clearance sampling.

EMPLOYMENT

PM Environmental, Inc. (Senior Project Manager), 2011 to 2012 The Mannik & Smith Group, Inc. (Senior Project Manager), 2008 to 2011 Testing Engineers & Consultants, Inc. (Senior Geologist), 2000 to 2008 EnecoTech Midwest, Inc. (Senior Geoscientist), 1995-2000 Testing Engineers & Consultants, Inc. (Project Geologist), 1990 to 1995 Wayne County Environmental Health Dept., Solid Waste Division (Sanitarian), 1987 to 1990

Andrew J. Foerg Page 4

PROFESSIONAL AFFILIATIONS

American Institute of Professional Geologists MDEQ UST Stakeholders Workgroup - AIPG Representative MDEQ Landfill Redevelopment Guidance Peer Review Committee MDEQ Groundwater Evaluation Guidance Peer Review Committee



EDUCATION

B.S., Environmental Engineering, Michigan Technological University, 1997

PROFESSIONAL EDUCATION COURSES

40-Hour HAZWOPER Initial Health and Safety Training 8-Hour HAZWOPER Health and Safety Refresher Management & Unions Serving Together (MUST) Safety Training Certified

PROFESSIONAL EXPERIENCE

DUE DILIGENCE

Property Transactions, Environmental Due Diligence — Conducted, managed, and reviewed over 1,000 Phase I Environmental Site Assessments (ESAs), Phase II ESAs, Baseline Environmental Assessments (BEAs), and Due Care Plans of residential and commercial properties as part of environmental due diligence activities required to procure financing through public (HUD/MSHDA) and private financial institutions. Phase I ESAs were conducted in accordance with applicable ASTM International Standards (E1527, E1528), financial institution requirements, and HUD and MSHDA requirements (24CFR Part 50 and 24CFR Part 58, NEPA, noise).

Gardenview Estates, Environmental Due Diligence — Environmental engineer and project manager for the environmental aspects of the redevelopment of the 139-acre former Herman Gardens Public Housing Development in Detroit, Michigan. The property is currently being developed in the Gardenview Estates housing development. Worked closely with the Detroit Housing Commission (DHC) and multiple developers since 2004 to support the redevelopment activities. Activities at Gardenview Estates included Phase I ESAs, Phase II ESAs, a post-demolition construction readiness assessment, HUD EAs, MSHDA Phase I ESAs, BEAs, Due Care Plan preparation and implementation, and a MSHDA industrial hygiene clearance assessment for occupancy. Environmental activities were conducted to meet the requirements of the MDNRE, public (HUD/MSHDA) and private financial institutions to ensure that environmental requirements were met and funding of the project was not delayed.

Woodbridge and Cornerstone Estates, Environmental Due Diligence — Worked with DHC and developers for over 10 years to comply with HUD/MSHDA and financial institution requirements for multiple Phase I ESAs, Phase II ESAs, HUD EAs, and MSHDA Phase I ESAs of the Jeffries East and Jeffries West multi-tenant residential developments in Detroit, Michigan in support of redevelopment activities (Woodbridge and Cornerstone Estates).

ENVIRONMENTAL COMPLIANCE

City of Auburn Hills, Environmental Compliance — Project Manager for the City of Auburn Hills as the City's representative during ongoing monitoring of the Oakland Heights Landfill located within the city limits. Duties include the review and summarizing of sampling conducted by the landfill and presenting the information to the City of Auburn Hills Council during regular public city council meetings.

Grand Ledge Public Schools, Environmental Compliance — Project Manager for Grand Ledge Public Schools, conducting environmental, health, and safety reviews throughout the school system to ensure compliance with OSHA, MIOSHA, MDNRE, and EPA regulations. Developed and/or reviewed compliance plans for drinking water wells, storm water management, spill prevention and countermeasures, confined space, hazard assessment, hazard communication, and playground safety. Personally conducted training on various environmental, health, and safety topics for school district employees.

Grand Ledge Public Schools, Storm Water Permit Compliance — Developed NPDES Phase II storm water management plans for two large school districts in southeast Michigan to achieve compliance with the NPDES and MDNRE rules and regulations. Compliance activities included mapping of district storm water outfalls, dryweather screening, and annual reporting to the MDNRE with summaries of completed activities, upcoming activities, and compliance achieved.

EMPLOYMENT

The Mannik & Smith Group, Inc. (Environmental Scientist), 2011 to 2012 Testing Engineers & Consultants, Inc. (Staff Engineer), 1999 to 2010 Giffels-Webster Engineers, Inc. (Staff Engineer), 1997-1999 Michigan Department of Transportation (Student co-op), 1995 SECTION 10.9

MSHDA Reliance Letter



LETTER OF RELIANCE

July 26, 2013

PRIVILEGED AND CONFIDENTIAL

Mr. Dan Lince, Environmental Manager Rental Development Division Michigan State Housing Development Authority 735 East Michigan Avenue Lansing, Michigan 48912

Re: Phase I Environmental Site Assessment Baker Commons 106 Packard Street, Ann Arbor, Michigan Environmental Resources Group, LLC Project 1125.001 Dated: July 26, 2013

Dear Mr. Lince:

Please find enclosed the Phase I Environmental Site Assessment for the subject property dated July 26, 2013 to the Michigan State Housing Development Authority.

It is our understanding that the information contained in the Phase I Environmental Site Assessment will be used by the Authority in considering proposed financing of residential development of the subject property and, furthermore, that the Authority may rely upon the Phase I Environmental Site Assessment as if it were issued to the Authority.

We **represent** that the attached is a true, correct and complete copy of the Phase I Environmental Site Assessment for the above captioned property and that the report represents our professional opinion of the site as of this date and that we meet the definition of an Environmental Professional as defined in Section 312.10 of 40 CFR 312. We also **represent** that the Phase I Environmental Site Assessment including the evaluation, recommendations, and conclusions as of this date has been performed in conformance with the scope and limitations of the ASTM Practice E1527-05, ASTM Practice E 2600-10 and MSHDA'S Environmental Review Requirements for 2013.

Sincerely, Environmental Resources Group, LLC

Kenny M. Shoenen

Penny M. Dwoinen Project Engineer

lub T. For

Andrew J. Foerg, CPG Senior Project Manager

SECTION 10.10

Professional Liability Insurance Certificates Signed Proposal

Ą	ć	DRD	CERT	ΊFI		ΔTE	OF	LIA	BIL	ITY II	NSUR/	ANCE	DATE	(MM/DD/YYYY) 28/2013
THIS CERTIFICATE IS ISSUED AS A MATTER OF INFORMATION ONLY AND CONFERS NO RIGHTS UPON THE CERTIFICATE HOLDER. THIS CERTIFICATE DOES NOT AFFIRMATIVELY OR NEGATIVELY AMEND, EXTEND OR ALTER THE COVERAGE AFFORDED BY THE POLICIES BELOW. THIS CERTIFICATE OF INSURANCE DOES NOT CONSTITUTE A CONTRACT BETWEEN THE ISSUING INSURER(S), AUTHORIZED REPRESENTATIVE OR PRODUCER, AND THE CERTIFICATE HOLDER.														
IMPORTANT: If the certificate holder is an ADDITIONAL INSURED, the policy(ies) must be endorsed. If SUBROGATION IS WAIVED, subject to the terms and conditions of the policy, certain policies may require an endorsement. A statement on this certificate does not confer rights to the certificate holder in lieu of such endorsement(s).														
PROD	UCER	Eric A. Moo	re, CIC,	, LI	C				CONTAC NAME:	Cynai A	Armstrong			
Mod	ore	Insurance Se	rvices,	Inc	•					o, Ext): (517) 439-934	5 FAX (A/C, N	o):(517)4	39-5536
67	N.	Howell							E-MAIL ADDRES	0.	ooreinsur	anceservices.com	L	
P.0	э.	Box 207							PRODUCER CUSTOMER ID #:					
		dale,	MI 49	242	-				INSURER(S) AFFORDING COVERAGE NAIC #					
INSUF		onmental Reso	urges Gr		тт	r c			INSURER A :CNA					
		Center Oaks		_	, 11				INSURER B :					
20	505	Center Oaks	DIIVE #1	.00					INSURER					
									INSURER D :					
Wi	kom	ı	MI 48	393	_				INSURER					
<u> </u>	/FR	AGES	CER	TIFIC	ΔTF	NUMBE	R.		INSUKEN	. г .		REVISION NUMBER:		
			-	-		-		OW HAV	/E BEEI	N ISSUED TO) THE INSURE	ED NAMED ABOVE FOR	THE POL	ICY PERIOD
CI	ERTI		D OR MAY	PERT	AIN, T	HE INSU	RANCE A	FFORDE	D BY	THE POLICIE	S DESCRIBED	DOCUMENT WITH RESP HEREIN IS SUBJECT 1		
INSR LTR		TYPE OF INSURAN		ADDL	SUBR			UMBER	DEEN	POLICY EFF (MM/DD/YYYY)	POLICY EXP (MM/DD/YYYY)	LIM	ITS	
A	GEN	ERAL LIABILITY		INSK		10176909		OMBER			09/01/2013	EACH OCCURRENCE	\$	1,000,000
	x	COMMERCIAL GENERAL L	IABILITY							1 1	1 1	DAMAGE TO RENTED PREMISES (Ea occurrence)	\$	300,000
		CLAIMS-MADE X								1 1	1 1	MED EXP (Any one person)	\$	10,000
	x	Contractural Lia								1 1	1 1	PERSONAL & ADV INJURY	\$	1,000,000
										/ /	1 1	GENERAL AGGREGATE	\$	2,000,000
	GEN	N'L AGGREGATE LIMIT APPL	IES PER:							/ /	1 1	PRODUCTS - COMP/OP AGO	G\$	1,000,000
		POLICY PRO- JECT	LOC							/ /	1 1		\$	
A	AUT				4	10176909	71				09/01/2013	COMBINED SINGLE LIMIT (Ea accident)	\$	1,000,000
		ANY AUTO								/ /		BODILY INJURY (Per person)	\$	
		ALL OWNED AUTOS										BODILY INJURY (Per accider	nt) \$	
	x	SCHEDULED AUTOS										PROPERTY DAMAGE	\$	
	X	HIRED AUTOS										(Per accident)	\$	
		NON-OWNED AUTOS								1 1	1 1		\$	
A	x	UMBRELLA LIAB X	OCCUR		5	50912238	07			05/01/2013	09/01/2013	EACH OCCURRENCE	\$	2,000,000
1		EXCESS LIAB	CLAIMS-MADE							1 1	1 1	AGGREGATE	\$	2,000,000
										1 1	1 1		\$	
		RETENTION \$								1 1	1 1		\$	
A	WOF AND	KERS COMPENSATION			4	10176911	20			09/01/2012	09/01/2013	X WC STATU- TORY LIMITS EF	H- 2	
	ANY	PROPRIETOR/PARTNER/E	EXECUTIVE N	N/A						/ /	1 1	E.L. EACH ACCIDENT	\$	500,000
	(Ma	ICER/MEMBER EXCLUDED? ndatory in NH)	N	N/A						/ /	1 1	E.L. DISEASE - EA EMPLOY	EE \$	500,000
	If ye DES	es, describe under SCRIPTION OF OPERATIONS	S below							/ /	1 1	E.L. DISEASE - POLICY LIMI	т \$	500,000
A	Pr	ofessional Liab	ility w/		E	EEH28831	3861			09/01/2012	09/01/2013	Per Occurrence		1,000,000
	Co	ntr. Pollution	Liab							/ /	/ /	Aggregate		3,000,000
		ON OF OPERATIONS / LOCA									is required)			
	Thirty (30) Notice of Cancellation in favor of the certificate holder. Michigan State Housing Development Authority is listed as additional insured with respect to general liability only.													
CERTIFICATE HOLDER CANCELLATION														
(517) 373-8370 (517) 335-4797 SHOULD ANY OF THE ABOVE D														
							THE EXPIRATION DATE THEREOF, NOTICE WILL BE DELIVERED IN ACCORDANCE WITH THE POLICY PROVISIONS.							
Michigan State Housing														
1	Development Authority					AUTHORIZED REPRESENTATIVE								
		735 E Michiga	an Ave						// / M					
Lansing MI 48909-					Enie A Mare									



March 27, 2012

Ms. Lori Harris Norstar Development USA, L.P. 733 Broadway Albany, New York 12207

Re: MSHDA Compliant Environmental Services Phase I ESA/Asbestos Survey/LBP Insp-RA/Radon/NEPA Ann Arbor Housing Commission – Baker Commons 106 Packard Street, Ann Arbor, Michigan ERG Proposal #1125r.001p

Dear Ms. Harris,

Environmental Resources Group, LLC (ERG) is pleased to present this proposal to provide MSHDA Compliant Environmental Services for the referenced property in Ann Arbor, Michigan. ERG understands that the subject property is scheduled for renovation and that MSHDA financing is proposed. Our proposed scope of services is described below:

Scope of Work

Phase I ESA - ERG will complete a Phase I ESA for the subject property and provide a written report summarizing the work performed, results, and conclusions. This ESA will be performed in general accordance with the All Appropriate Inquiry (AAI) rules, ASTM E 1527-05 protocol for Phase I ESAs and MSHDA Environmental Review Requirements For 2013. If out-of-scope considerations are requested, ERG will provide an additional fee estimate to assess these at the subject property.

Asbestos Survey – The asbestos survey will be performed by accredited Asbestos Inspectors in general accordance with NESHAP Guidelines. The survey will encompass visually accessible building materials and include the collection of bulk samples, which will be submitted for laboratory analysis by the PLM method. Please note that the proposed level of effort is based on the understanding that the subject building(s) is occupied, and that destructive methods to access areas/materials that are not readily observable (i.e. within wall/ceiling cavities, below finished flooring etc.) will not be performed. Therefore, it is possible that additional suspect materials may be encountered during renovation activities, and if so, additional sampling costs will be incurred. In addition, in an effort to avoid damage to the building envelope (and the potential to void warranties), roofing materials will not be sampled and will be assumed to be asbestos containing. If specifically requested, ERG can perform sampling of suspect roofing materials; however Client will be solely responsible for repairing the sampled areas. Sample analysis will be performed on a standard (5 business day) turnaround basis.

Lori Harris — Norstar Development USA, L.P. March 27, 2013 Page 2

The proposed scope includes the collection and PLM analysis of suspect asbestos containing building materials. Certain materials may have more than one layer (i.e. floor tile typically has 2 layers – tile and mastic). It is estimated that 225-275 sample layers will require analysis. Actual analytical costs will be based on the number of sample layers analyzed. The unit cost for each sample layer analyzed is \$11.00.

Lead Based Paint Inspection and Risk Assessment – A LBP Inspection and Risk Assessment will be performed in accordance with HUD's "Guidelines for the Evaluation and Control of Lead-Based Paint in Housing". The number of units to be evaluated (23) is based on the HUD approved "random method" and the actual units to be evaluated will be determined using a random number generator. The inspection will be performed with an XRF meter. Reasonable efforts will be made to inspect and assess building components; however there may be cases where occupant furnishings limit access. The risk assessment will include the collection and analysis of lead dust wipe and soil samples. Analysis of the samples will be performed on a standard (5 business day) turnaround basis.

The proposed scope includes the collection and laboratory analysis of dust wipe and soil samples. It is estimated that 255-300 samples will require analysis. Actual analytical costs will be based on the number of sample layers analyzed. The unit cost for each sample analyzed is \$8.00.

Radon Testing – MSHDA requires radon testing for all developments located in Washtenaw County. MSHDA radon testing requirements follow MDEQ recommendations for multifamily housing which are that the lowest livable level of each <u>unit</u> in contact with the ground be tested. It is assumed that a maximum of 13 units will require radon testing, therefore up to 13 radon samples will be collected for analysis. Analysis of the samples will be performed on a standard (5 business day) turnaround basis. The unit cost for the collection and laboratory analysis of radon samples is \$50.00.

NEPA Review – MSHDA guidance requires that "categorically excluded projects" (which include the majority of initial submissions to MSHDA Rental Development), must demonstrate compliance with certain federal laws and related authorities through completion of the NEPA statutory checklist. ERG assumes that the proposed redevelopment of the subject property is a categorically excluded project.

The NEPA statutory checklist will be completed by a subcontracted environmental professional listed on MSHDA's Qualified Consultant List.

COMMENTS

In order to complete the proposed project tasks in an efficient manner, cooperation between team members (Client, ERG and the Housing Commission) is crucial. The proposed scope of work and costs are based on the assumption that significant access issues will not be encountered. In the event that additional mobilizations are required due to lack of access, additional costs will be incurred.

Lori Harris – Norstar Development USA, L.P. March 27, 2013 Page 3

ERG's General Conditions and Fee and Rate Schedule are attached and made part of this proposal. This proposal will expire in 60 days. If this proposal meets with your approval, please sign in the space provided on the attached Professional Services Authorization and return a copy to us.

Thank you for the opportunity to provide this proposal to you. If you have any questions, please contact us at 248-763-3639.

Sincerely,

ENVIRONMENTAL RESOURCES GROUP, INC.

Awer J. Fory

Andrew J. Foerg, CPG Senior Project Manager

Enclosures

PROFESSIONAL SERVICES AUTHORIZATION

Fee Estimate Prepared For:	Ms. Lori Harris Norstar Development USA, L.P. 733 Broadway Albany, New York 12207	Site Address:	Baker Commons 106 Packard Street Ann Arbor, MI
Type of Project:	MSHDA Compliant Environmental Services	Proposal #: 1125r.001p	
Project Description	MSHDA Compliant Environmental Serv	ices, Baker Commons	
Fee Estimate:			

Phase I ESA	\$3,300	Lump Sum
ACM Survey*	\$4,650	Labor/Materials
Lead Based Paint**	\$4,400	Labor/Materials
Radon***	\$650	13 samples
NEPA	\$1,200	Lump Sum

*Fee Estimate includes labor and materials only. Unit rate per sample layer analyzed is \$11.00.

** Fee Estimate includes labor and materials only. Unit rate per sample analyzed is \$8.00. NOTE - A Lead Based Paint Inspection and Risk Assessment will be required **only** if the building permit was issued before January 1, 1979.

*** Fee Estimate includes labor, materials and sample analysis at unit rate per sample of \$50.00.

Attached and made part of this Fee Estimate are ERG's General Conditions. Invoice payments are due within 30 days of receipt. Client agrees to pay a finance charge of one and one-half percent (1-1/2%) per month on past due accounts.

Date: March 27, 2013

Offered by:

Accepted by: _____ Date: _____

Lori Harris – Norstar Development USA, L.P. March 27, 2013 Page 4

Fee Estimate Prepared For:

Ms. Lori Harris Norstar Development USA, L.P. 733 Broadway Albany, New York 12207 Site Address:

Baker Commons 106 Packard Street Ann Arbor, MI

 Type of Project:
 MSHDA Compliant Environmental
 Proposal #: 1125r.001p

 Services
 Services

 Project
 MSHDA Compliant Environmental Services, Baker Commons

 Description
 Project

Fee Estimate:

Phase i ESA	\$3,300	Lump Sum
ACM Survey*	\$4,650	Labor/Materials
Lead Based Paint**	\$4,400	Labor/Materials
Radon***	\$650	13 samples
NEPA	\$1,200	Lump Sum

*Fee Estimate includes labor and materials only. Unit rate per sample layer analyzed is \$11.00.

** Fee Estimate includes labor and materials only. Unit rate per sample analyzed is \$8.00. NOTE - A Lead Based Paint Inspection and Risk Assessment will be required only if the building permit was issued before January 1, 1979.

*** Fee Estimate includes labor, materials and sample analysis at unit rate per sample of \$50.00.

Attached and made part of this Fee Estimate are ERG's General Conditions. Invoice payments are due within 30 days of receipt. Client agrees to pay a finance charge of one and one-half percent (1-1/2%) per month on past due accounts.

Awh T. Forg	
Offered by:	Date: <u>March 27, 2013</u>
Accepted by:	Date: 4/3/13

General Terms and Conditions for Environmental Resources Group, LLC

- Environmental Resources Group, LLC. (ERG) shall invoice Client periodically for the services performed under this Agreement based on ERG's current fee schedule of charges. Client shall pay such invoices upon receipt. The invoice amounts shall be presumed to be correct unless the client notifies ERG in writing with in fourteen (14) days of receipt. The Client agrees to pay actual attorney fees and costs necessary to collect on past due accounts.
- If Client fails to pay an invoice when due, ERG may suspend all services until invoice is paid in full. If payment in full is not made within sixty (6o) days of invoice date, ERG may treat such nonpayment as a material breach of this agreement by the client and may terminate this agreement.
- 3. ERG shall perform its services in a manner consistent with the standard of care and skills ordinarily exercised by members of the profession practicing under similar conditions in the geographical vicinity and at the time the services were performed. This agreement neither makes nor intends a warranty or guarantee, express or implied, nor does it create a fiduciary responsibility to the Client by ERG. ALL EXPRESS OR IMPLIED CONDITIONS, REPRESENTATIONS, AND WARRANTIES, INCLUDING WITHOUT LIMITATION, ANY IMPLIED WARRANTIES OF MERCHANTIBILITY, FITNESS FOR A PARTICULAR PURPOSE, OR ARISING FROM A COURSE OF DEALING, USAGE, OR TRADE PRACTICE ARE HEREBY EXCLUDED TO THE EXTENT ALLOWED BY APPLICABLE LAW.
- Services provided under this agreement, 4. including all reports, information, recommendations prepared or issued by ERG, are for the exclusive use of the client for the project specified. No other use is authorized under this agreement. Client will not distribute or convey ERG's reports or recommendations to any person or organization other than those identified in the project description without ERG's written authorization. Client releases ERG from liability and agrees to defend, indemnify, protect and hold harmless ERG from any and all claims, liabilities, damages, or expenses arising, in whole or in part, from such unauthorized distribution.
- 5. ERG shall sign certifications only if ERG approves the form of such certification prior to the commencement of services, and provided such certification is limited to a statement of professional opinion and does not constitute a warranty or guarantee, express or implied.
- 6. ERG's reports, boring logs, maps, field data, drawings, test results, and other similar documents are instruments of professional service, not products. ERG reserves the right to copyright such documents; however, such copy right is not intended to limit the client's use of the services provided under this agreement other than described in paragraph 4.
- than described in paragraph 4.
 Client will make available to ERG all known and available information regarding existing conditions, including the existence of hazardous or dangerous materials, and proposed uses of the project site. Client will transmit immediately to ERG any information that becomes available or any change in plans. Client agrees to defend, indemnify protect, and hold harmless ERG from any and claims, liabilities, damages, or expenses arising, in whole or in part, from such information.

- Client shall secure the permission necessary to allow ERG personnel and equipment to access to the Project Site at no cost to ERG.
- 9. The Client shall be responsible for correctly designating the location of all property lines of the project site and all subsurface installations, such as pipes, tanks, cable, electrical lines, telephone line and utilities within the project site unless otherwise agreed in writing.
- 10. ERG is not responsible for the completion or quality of work that is dependent upon or performed by the Client or third parties not under the direct control of ERG, nor is ERG responsible for their acts or omissions or for any damages resulting there from.
- 11. Neither Client nor any other person may change or modify ERG's work product without ERG's written authorization. Client releases ERG from liability and agrees to defend, indemnify, protect, and hold harmless ERG from any and all claims, liability, damages, or expenses arising, in whole or in part, from such unauthorized changes or modifications.
- 12. Client waives any claim against ERG and agrees to defend, indemnify, protect and hold harmless ERG from any and all claims, liabilities, damages or expenses, including but not limited to reduction of property value, fear of or actual exposure to or release of toxic or hazardous substances, which may arise directly or in directly as a result of the service provided by ERG under this agreement, unless such injury is caused by the sole negligence or willful misconduct of ERG. IN NO EVENT SHALL EITHER PARTY BE LIABLE FOR ANY SPECIAL, PUNITIVE OR CONSEQUENTIAL DAMAGES, LOST PROFITS OR ANY INDIRECT DAMAGES, HOWEVER CAUSED AND ON ANY THEORY OF LIABILITY WHETHER BASED ON BREACH OF CONTRACT, BREACH OF WARRANTY OR TORT (INCLUDING NEGLIGENCE).
- 13. Client agrees to limit ERG's liability due to professional negligence and to any liability arising out or relating to this agreement to fifty thousand dollars (\$50,000) or the amount of ERG's fee, whichever is less. This limit applies to all services on this project, whether provided under this or subsequent agreements, unless modified in writing, agreed to and signed by authorized representatives of the parties.
- 14. Client agrees to require that its contractors and subcontractors engaged on the project will include identical limitation as described in paragraph 13 reducing ERG's liability in their agreement for work on this project.
- 15. Client agrees that if any dispute arising out of or relating to this agreement, or its breach, is not settled through direct discussions, then before initiating litigation, the parties will endeavor for 30-days following written notice by either the client or ERG to the other of a dispute or breach, to settle the dispute by mediation with the assistance of a neutral mediator.
- 16. ERG is protected by Workers' Compensation Insurance; Professional errors and omissions and Contractors pollution liability insurance with a combined single coverage of \$1,000,000; Commercial automobile liability insurance with a combined single coverage of \$1,000,000. if requested in writing, the client will be listed as additionally insured for this work.
- Client will be responsible for jobsite safety, except for ERG's employees, subcontractors and subconsultants.
- 18. All samples shall remain the property of the Client, and Client shall be responsible for and

promptly pay for the removal and lawful disposal of samples, cuttings, and hazardous materials, unless otherwise agreed in writing. 19. Client solely shall be responsible for notifying all

- 19. Client solely shall be responsible for notifying all appropriate municipal, regional, state, or federal agencies and prospective buyers of the existence of any hazardous or dangerous material located on or in the project site, or discovered during the performance of this agreement, as may be required by such agencies, unless otherwise agreed in writing.
- 20. In the event ERG's work is interrupted due to delays other than delays caused by ERG, ERG may be compensated equitably (based on ERG's current fee schedule of charges) for the additional labor or other charges associated with maintaining its work force for Client's benefit during the delay or at the option of the Client, for charges incurred by ERG for demobilization and subsequent remobilization.
- 21. If, during the course of performance of this agreement, conditions or circumstances are discovered which were not contemplated by either the client or ERG at the commencement of this agreement, either the client or ERG should notify in writing of the newly discovered condition or circumstance and the Client and ERG shall renegotiate, in good faith, the terms and conditions of this agreement. If amended terms and conditions cannot be agreed upon within thirty (30) days after notice, ERG may terminate this agreement and be compensated under paragraph 22 in this agreement.
- 22. This agreement may be terminated by either party upon ten (10) days written notice sent by certified mail, return receipt requested. In the event of a termination, Client shall pay for all work performed and demobilization by ERG though the tenth (10th) day after mailing the notice of termination based on ERG's current fee schedule of charges. The limitation of liability and indemnity obligation of this agreement shall be binding notwithstanding any termination of this agreement.
- 23. Except for actions, such as for enforcement of Mechanic's liens, which are required by statute to be brought in a specific venue, in the event that litigation is instituted und the terms of this agreement, the same is to be brought and tried in the judicial jurisdiction of the State of Michigan. Client waives the right to have the suite brought, or tried in, or removed to, any other State and in all cases this agreement shall be governed by Michigan law.
- 24. Neither the Client nor ERG shall assign its interest in this agreement without the written consent of the other.
- 25. ERG's services are performed as an independent consultant and not as the Client's agent, partner, or joint venture.
- 26. This agreement, including ERG's written proposal, change orders and Fee Schedule incorporated herein by reference, represent the entire agreement and supersede any prior or subsequent communication, representations or oral agreements, of the parties. The terms of this agreement will prevail over any different or additional terms in the Clients purchase order or other forms unless agreed in writing by ERG. Any modifications to this agreement shall be in writing and signed by an authorized representative of both parties. In the event any provision of this agreement is held invalid or unenforceable, the other provisions will remain in full force and effect, and binding upon the parties.



Personnel Functions:

The following expenses will be incurred on a time-and-materials basis. Personnel will be charged based on their function to the project.

Principal	\$150/hour
Senior Project Manager	\$125/hour
Project Manager	\$100/hour
Senior Engineer/Scientist	\$95/hour
Staff Engineer/Scientist	\$90/hour
Senior Technician	\$75/hour
Environmental Technician	\$6o/hour
Administrative/CADD	\$55/hour

Services for expert witness testimony at depositions or court appearances will be charged at two times the standard fee rate given above.

Reimbursable Expenses:

The following expenses, when incurred in direct connection with a project, will be charged at the rates given.

Vehicle Usage	
4 x 4 Vehicle	\$1.10/mile
Passenger Vehicle	\$.75/mile
Out of Town Travel	Cost
Field Equipment	Daily Rental Rate*
Field Supplies	Usage Rate*
Subcontractor Services	Cost + 15%
Sustenance	Cost

*For specific information, refer to ERG's Field Supply and Equipment Usage Form.

Invoices: Payment terms are "Net 30 Days." Client agrees to pay a finance charge of one and one-half percent (1-1/2%) per month on past due accounts.